

Malia Chow Sanctuary Superintendent Hawaii OCS Renewable Task Force Dec. 5, 2012



## What Are National Marine Sanctuaries?



"Areas of the marine environment with special conservation, recreational, ecological, historical, cultural, archeological, or esthetic qualities..."



**National Marine Sanctuaries Act (Sec. 301)** 

## What Are National Marine Sanctuaries?

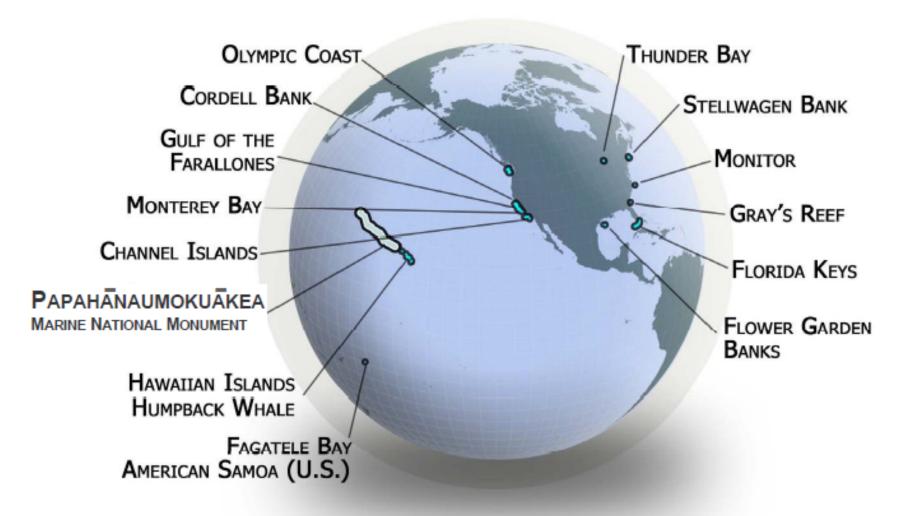


"To facilitate all private and public uses to the extent compatible with the primary purpose of resource protection..."



**National Marine Sanctuaries Act (Sec. 301)** 

### National Marine Sanctuary System



<sup>&</sup>quot;Responsible for More U.S. Territory than U.S. Park Service and FWS Refuges Combined."

## Offshore Development and National Marine Sanctuaries



### Overall, ONMS supports:

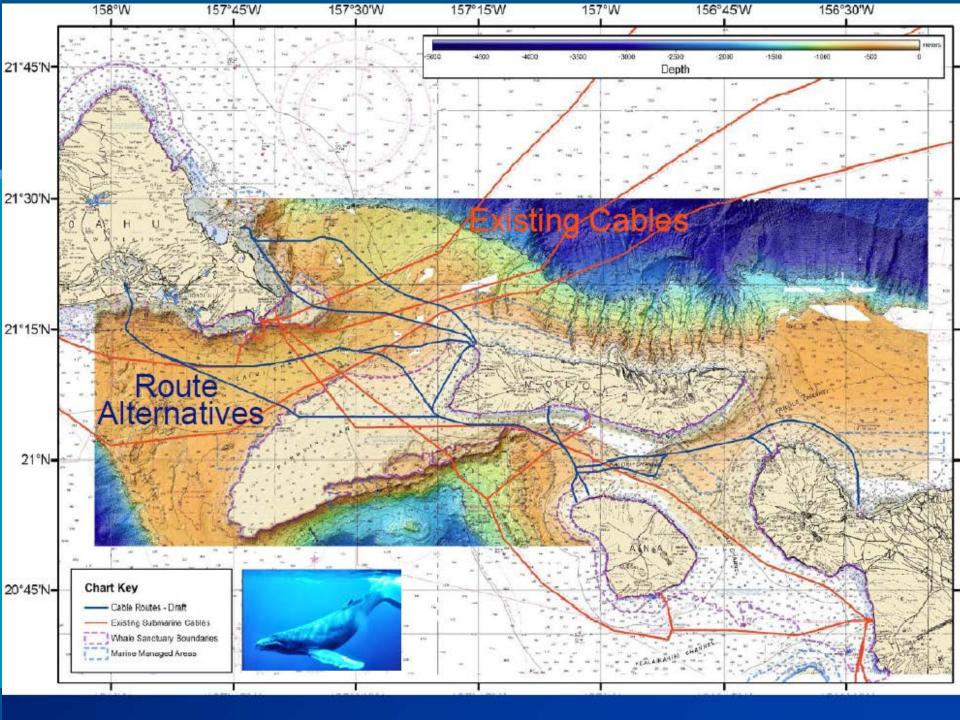
Energy independence and development of renewable and green resources to the extent they are consistent with the policies and objectives of the National Marine Sanctuaries Act



## Offshore Development and National Marine Sanctuaries



- Under the Energy Policy Act of 2005, BOEM cannot issue a lease, easement or right-of-way for any alternative energy project within a national marine sanctuary
- Federal agencies are required to consult with ONMS for any proposed lease, easement, or right-of-way outside a sanctuary that is likely to destroy or injure sanctuary resources.
  - Section 304(d) of the National Marine Sanctuaries Act



# Submarine cables and National Marine Sanctuaries



- In most national marine sanctuaries, it is unlawful to alter or place material on the seabed or submerged lands unless conducted pursuant to a sanctuary permit or other authorization.
- HIHWNMS does not currently prohibit disturbances to the seafloor, activities involving alteration of the seabed or placement of material on it are lawful if conducted pursuant to a valid federal or state permit.

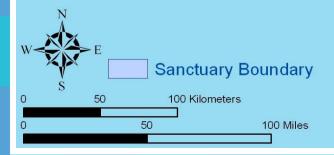
#### Hawaiian Islands Humpback Whale

NATIONAL MARINE SANCTUARY





- Five separate protected areas
- From shoreline to depth of 100 fathoms (600 feet)
- 1,370 square miles of federal and state waters











## Sanctuary Management Plan Review



- Determine the future direction and scope of the sanctuary
- Address current and emerging issues
- Consider additional protections for marine and cultural resources of national significance



### Sanctuary Review Timeline



### NEPA/HEPA process

- 2010 NOAA Issued Notice of Intent
  Statewide public scoping meetings
- 2011 Priority Issues Identified
- 2012 Sanctuary Citizen Advisory Council management recommendations
  - State becomes a Joint Lead Agency
- 2013 draft management plan/EIS
- 2014 final management plan

http://hawaiihumpbackwhale.noaa.gov

### Mahalo!



