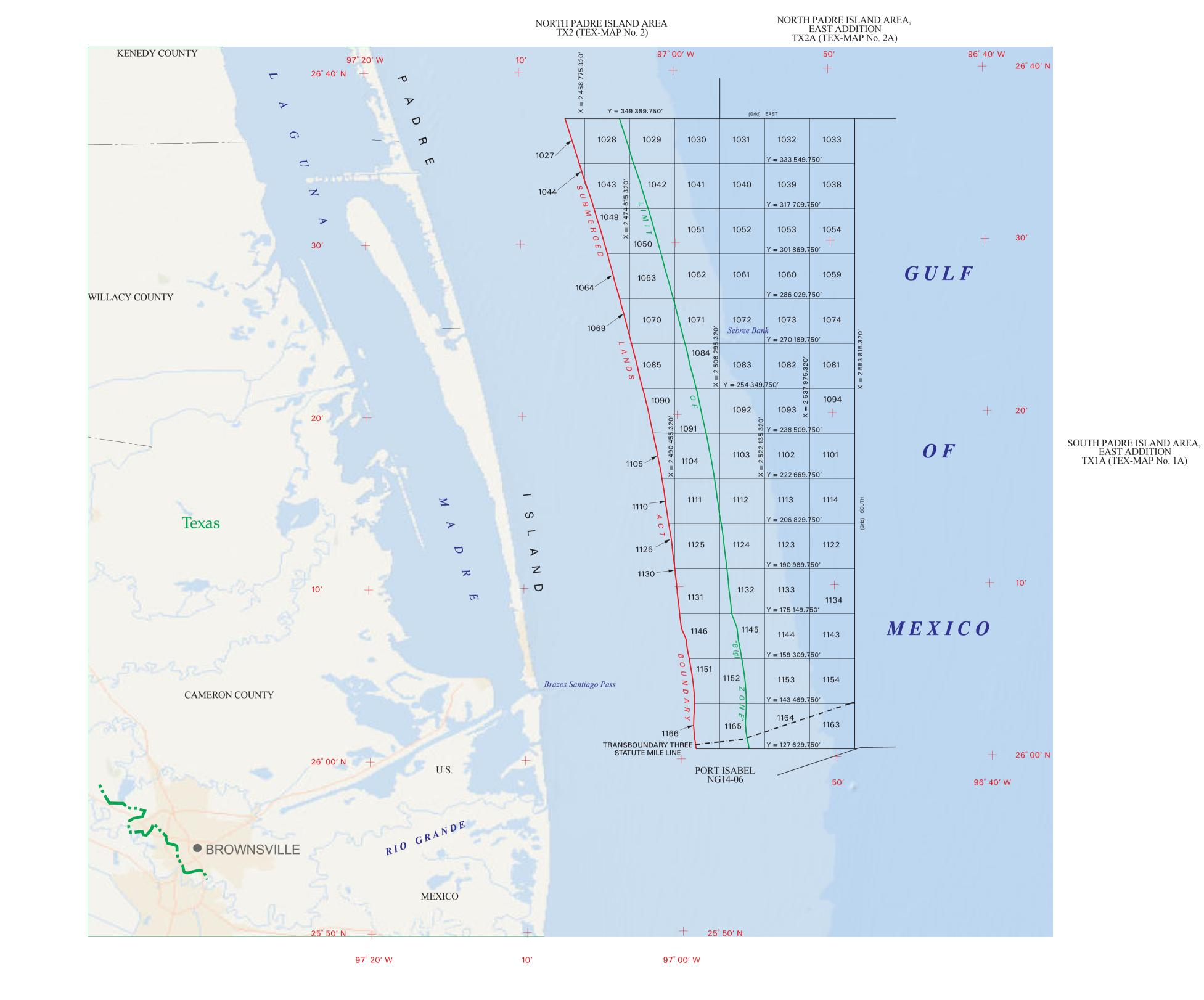
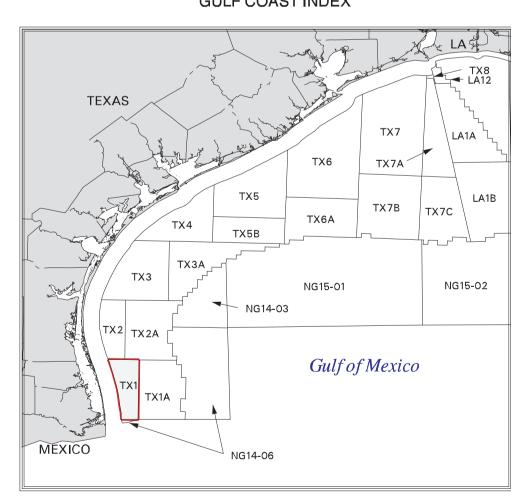
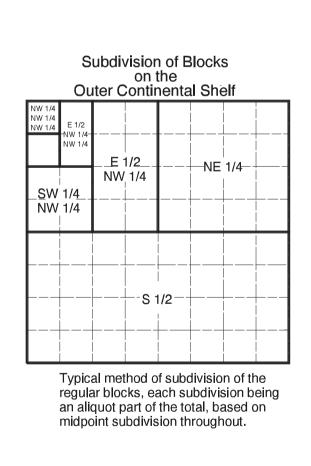
SOUTH PADRE ISLAND AREA



TEXAS GULF COAST INDEX





All blocks are based on the Texas (Lambert) Plane Coordinate System, South Zone, with X origin = 2,000,000 feet at 93° 30' West, and Y origin = 0.00 feet at 25° 40' North.

Regular blocks are 15,840 feet on a side and contain 5,760 acres.

Basemap from the Esri Oceans layer, accessed September 2014.

This revised diagram supercedes Leasing Map SOUTH PADRE ISLAND AREA, TX-MAP No. 1, approved 16-JUL-1954, and TX1 revised 01-SEP-1999, and revised 01-NOV-2000.

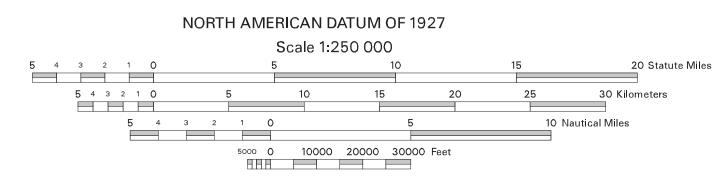
The Submerged Lands Act Boundary and Limit of "8(g) Zone" lines depicted hereon reflect the official federal position for Submerged Lands Act and OCS Lands Act purposes. The areas of the fractional blocks abutting these lines have been determined and are as depicted on the Supplemental Official OCS Block Diagrams (SOBDs). Consult the SOBDs for official descriptions and approval dates.

Copies of these diagrams and other information may be obtained at the appropriate BOEM OCS region or from http://www.boem.gov/Maps-and-GIS-Data/

UNITED STATES DEPARTMENT OF THE INTERIOR BUREAU OF OCEAN ENERGY MANAGEMENT

OUTER CONTINENTAL SHELF LEASING MAP





This diagram is prepared in accordance with 30 CFR 556.8

For the Director

Douglas L. Vandegraft
Chief, Mapping and Boundary Branch, Leasing Division
Herndon, Virginia Date 01-OCT-2014

irginia Date 01-OCT-2014
REVISED