



SEMI-ANNUAL PROGRESS REPORT

May 1, 2023 – October 31, 2023

Lease Area OCS-A 0537

Bluepoint Wind, LLC

BOEM Company No. 15096 November 1, 2023

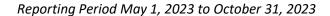
Bluepoint Wind Semi-Annual Progress Report to BOEM on Lease OCS-A 0537



Reporting Period May 1, 2023 to October 31, 2023

Contents

Ex	ecut	ive Summary	5
1.	Pι	urpose and Background	6
	1.1.	Purpose	6
	1.2.	Lessee Information and Description	6
2.	Tr	ibal Engagement	8
	2.1.	Overall Engagement Progress Since Last Report	8
	2.2.	Identification of Potential Project Effects Related to Tribal Interests	9
	2.3.	Tribal Feedback on Transmission Planning	10
	2.4.	Anticipated or Scheduled Tribal Engagement Activities	10
3.	Er	ngagement with Potentially Affected Parties	11
	3.1.	Overall Engagement Progress Since Last Report	11
	3.2.	Identification of Potential Project Effects Related to Parties	18
	3.3.	Feedback from Parties on Transmission Planning	19
4.	Α	nticipated or Scheduled Engagement Activities	20
5.	Sı	urvey Plan Activities	22
Αŗ	pen	dix A: Tribes and Other Parties Relevant to the Project	24
		dix B: Lessee and Liaison Contact Information	
Αŗ	pen	dix C: Communications Plans	28
Li	st c	of Figures	
Fig	gure	1 Bluepoint Wind Lease Area (OCS-A 0537)	7
Li	st c	of Tables	
Та	ble 1	1 Tribal Engagement During Reporting Period	8
Ta	ble 2	2 Potential Effects and Tribal Input on Project Design or Implementation	9
		3 Anticipated Tribal Engagement Activities for the Next Reporting Period	
		4 Engagement with Parties During Reporting Period	
		5 Potential Effects and Input from Parties on Project Design or Implementation	
		5 Anticipated Engagement with Parties for the Next Reporting Period	
		7 Survey Plan Activities Under BOEM Review or Underway	
ıа	oie 8	B Anticipated or Modified Survey Plan Activities	23





Acronyms and Abbreviations

ACHP Advisory Council on Historic Preservation

Bluepoint Wind Bluepoint Wind, LLC.

BOEM Bureau of Ocean Energy Management

COP Construction and Operations Plan

EDPR EDP Renewable

eTWG Environmental Technical Working Group

FCP Fisheries Communication Plan

fTWG Fisheries Technical Working Group

ft feet

IHA Incidental Harassment Authorization

km kilometers

Lease Area Lease Area OCS-A 0537

MAFMC Mid-Atlantic Fisheries Management Council

m meters

NEFMC New England Fisheries Management Council

nm nautical miles

NJDEP New Jersey Department of Environmental Protection

NYDEC New York State Department of Environmental Conservation

NYSDOS New York State Department of State

NYSOGS New York State Office of General Services

NYSERDA New York State Energy Research and Development Authority

NOAA National Oceanic and Atmospheric Administration

NOAA Fisheries National Marine Fisheries Service

OW Ocean Winds

ROSA Responsible Offshore Science Alliance
RWSC Regional Wildlife Science Collaborative
USACE United States Army Corps. Of Engineers

USCG United States Coast Guard

USFWS United States Fish and Wildlife Service



Executive Summary

Since the last progress report, Bluepoint Wind has continued to make strides in outreach and thoughtful planning with regards to community stakeholders, fisheries, and agencies. Through consistent meetings and both providing and attending bidirectional information sessions, Bluepoint Wind has endeavoured to remain a transparent resource for external parties as the Project has progressed and evolved.

Bluepoint Wind has been working closely with the New York Bight (NY Bight) Lessees to draft the Native American Communication Plan to guide its communication with Tribes/Tribal Nations. Bluepoint Wind is committed to being deliberate and thoughtful of all Tribes/Tribal Nation outreach and engagement to address concerns and questions.

Bluepoint Wind maintains ongoing coordination with BOEM on regulatory requirements and Construction and Operations Plan (COP) development. We have engaged with a number of other Federal and State agencies to discuss various assessment protocol designs to obtain feedback on the Bluepoint Wind project design envelope (PDE) for the lease area and export cable routing.

For local commercial and recreational fisheries, our Fisheries Liaison has attended relevant meetings with councils, working groups, and other relevant parties through port visits, academic seminars, industry events and other meeting channels. During the reporting period, the fisheries team has added an additional Fisheries Liaison (FL). The Project has updated its Fisheries Communication Plan to reflect the staff update and will continue to provide updates throughout the life of the Project to ensure interested parties can access to up-to-date information in an effective manner.

The Bluepoint Wind stakeholder team has continued to meet with local community groups, universities, and other groups to create open channels of communication and ensure their feedback is being accurately documented and considered. During the reporting period between May 1, 2023, and October 31, 2023 (Reporting Period), the team has conducted, attended, and sponsored meetings with relevant parties to serve as a resource to the community to provide general information and key updates. In the coming reporting period, Bluepoint Wind will continue to work with local groups to support their efforts and provide insight into the work of Bluepoint Wind.



1. Purpose and Background

1.1. Purpose

This Progress Report is prepared in accordance with Section 3.1 of the Lease OCS-A 0537, which requires that Bluepoint Wind, LLC (Bluepoint Wind) submit a semi-annual progress report (Progress Report) to the U.S. Bureau of Ocean Energy Management (BOEM) every six months from the date of the lease effective date by BOEM (May 1, 2022), through the approval of a Construction and Operations Plan (COP). This report covers the period from May 1, 2023, to October 31, 2023 (Reporting Period). The purpose of this Progress Report is to document overall Bluepoint Wind's progress and engagement activities undertaken with Tribes, parties, and stakeholders over the prior 6-month period. A list of Tribes/Tribal Nations, parties, and stakeholders that may be potentially affected by the Project activities are provided in Appendix A: Tribes and Other Parties Relevant to the Project. Relevant contact information is provided in Appendix B: Lessee and Liaison Contact Information, and Bluepoint Wind's Communication Plans can be found in Appendix C: Communications Plans.

Each Progress Report will be updated with Bluepoint Wind's progress and engagement activities completed during the reporting period and plans for continued engagement.

1.2. Lessee Information and Description

Bluepoint Wind is a partnership between Ocean Winds (OW), an international offshore wind energy company created by EDP Renewables and ENGIE (50:50), and New York-based Global Infrastructure Partners.

Bluepoint Wind was awarded offshore lease area OCS-A 0537, herein referred to as the Lease Area, in February 2022 by BOEM in the New York Bight area (see Figure 1). Bluepoint Wind intends to develop a state-of-the-art offshore wind power project within the Lease Area, associated export cable route and onshore facilities, herein referred to as the Project. The Lease Area is located 38 nautical miles (nm) (70 kilometers [km]) off the coast of New York and 53 nm (107 km) off the coast of New Jersey and has an average water depth of 180 feet (ft) (55 meters [m]). Bluepoint Wind's lease area is not close in proximity to other New York Bight lease areas; it is also the New York Bight lease area that is furthest from the shores of New Jersey and New York as seen in Figure 1. More information about the Bluepoint Wind project can be found here: https://bluepointwind.com/.



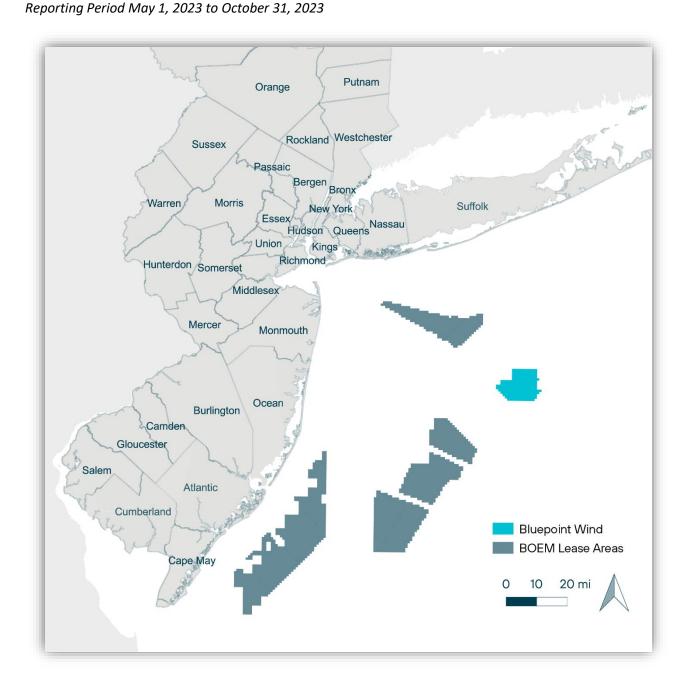


Figure 1 Bluepoint Wind Lease Area (OCS-A 0537)



2. Tribal Engagement

Bluepoint Wind has and will continue to engage with Tribes/Tribal Nations as sovereign governments recognized by the federal government. The Tribes/Tribal Nations listed in Appendix A have been identified by BOEM in the lease stipulations as having cultural and/or historical ties to the Lease Area. Bluepoint Wind invites other interested Tribes/Tribal Nations to contact us directly.

2.1. Overall Engagement Progress Since Last Report

Tribes/Tribal Nations listed in Appendix A were invited to a New York Bight Lessee meeting on May 5, 2023, to provide feedback on the Joint Native American Tribal Communication Plan (NATCP) outline. All six NY Bight Lessees, BOEM representatives, and the Tribes/Tribal Nations members listed in Table 1 were in attendance. The same Tribes/Tribal Nations invitees were then asked to participate in New York Bight Lessee meetings on either September 20 or 21, 2023, to provide feedback on the Draft Joint NATCP. The revised Joint NATCP was submitted to Tribes/Tribal Nations and BOEM on October 16, 2023. Further follow-up actions and outcomes are listed below in Table 1.

As per an email from BOEM on May 25, 2023, the Shawnee Tribe requested to not be contacted regarding activities within or associated with the NY Bight projects until further notice.

Tribes/Tribal Nations listed in Appendix A were invited to Bluepoint Wind meetings on August 16, 2023, and September 14, 2023, to provide feedback on geoarchaeological core locations identified for a geoarchaeological survey. Follow-up actions and outcomes are listed below in Table 1.

Table 1 Tribal Engagement During Reporting Period

Focus of Discussion or Engagement	Tribe(s) Represented	Follow-up Actions, Activities, Outcomes	Coordinated Engagement with Other Lessees
Provided NATCP outline to solicit feedback before drafting of the NATCP	Tribes/Tribal Nations represented: Mashantucket Pequot Tribal Nation Mashpee Wampanoag Tribe Shinnecock Indian Nation Stockbridge-Munsee Community Band of Mohican Indians	 Shared Draft Joint NATCP with Tribes/Tribal Nations Incorporated feedback into the Joint NATCP 	Coordinated with all six NY Bight Lessees
Provided Draft NATCP to solicit feedback before submitting revised version to Tribes/Tribal Nations and BOEM	Tribes/Tribal Nations represented: Delaware Tribe of Indians Mashantucket Pequot Tribal Nation	 Incorporated feedback into Joint NATCP Shared revised Joint NATCP with Tribes/Tribal Nations 	Coordinated with all six NY Bight Lessees



Focus of Discussion or Engagement	Tribe(s) Represented	Follow-up Actions, Activities, Outcomes	Coordinated Engagement with Other Lessees
	 Mashpee Wampanoag Tribe Wampanoag Tribe of Gay Head (Aquinnah) 	Standardized email communications	
Geoarchaeological Core Location Meetings (x2): Presented potential export cable routes and potential geoarchaeological core locations for feedback.	Tribes/Tribal Nations were represented: Delaware Tribe of Indians Stockbridge-Munsee Community Band of Mohican Indians	 Provided meeting summaries Provide Map of Hudson Valley Shelf Area Upon completion of the survey campaign, host viewing sessions of visual logging and lab analysis of geoarchaeological samples 	N/A

2.2. Identification of Potential Project Effects Related to Tribal Interests

At the NY Bight Joint NATCP meetings, Tribes/Tribal Nations expressed concerns detailed in Table 2 related to communication (hosted on May 5, September 20, and September 21, 2023).

At the Bluepoint Wind geoarchaeological location meetings Tribes/Tribal Nations identified potential culturally sensitive areas (hosted on August 16, 2023, and September 14, 2023).

Table 2 Potential Effects and Tribal Input on Project Design or Implementation

Potential Effect	Affected Tribe	Efforts to Address Potential Effect and/or How the Project Design or Implementation Has Been Informed
Bluepoint Wind Meetings: Geoarchaeological samples causing disturbance in culturally sensitive areas	 Tribes/Tribal Nations represented: Delaware Tribe of Indians Stockbridge-Munsee Community Band of Mohican Indians 	 The attendees noted areas of importance to them. Bluepoint Wind will be conducting geoarchaeological sampling in those areas Project QMA cleared each sample location before geoarchaeological survey Bluepoint Wind provided a map of noted areas of concern as requested



Potential Effect	Affected Tribe	Efforts to Address Potential Effect and/or How the Project Design or Implementation Has Been Informed
NY Bight Joint NATCP Meetings: High quantity of communication from offshore wind industry	 Tribes/Tribal Nations represented: Delaware Tribe of Indians Mashantucket Pequot Tribal Nation Mashpee Wampanoag Tribe Shinnecock Indian Nation Stockbridge-Munsee Community Band of Mohican Indians Wampanoag Tribe of Gay Head (Aquinnah) 	 Standardized format email and post-meeting communications. For example, use standardized email subject line: OCS A-[OXXX], [NY Bight or Project Name], [TOPIC], [PROJECT PHASE]. Send meeting summaries including itemized discussion points, next steps, and a copy of the agenda

2.3. Tribal Feedback on Transmission Planning

To continue an open dialogue on transmission planning, Bluepoint Wind hosted meetings, as described in Table 3, with interested Tribes/Tribal Nations to discuss potential export cable routes (ECR) and geoarchaeological locations along those routes. The attendees noted areas of importance to them. Bluepoint Wind will be conducting geoarchaeological sampling in those areas.

2.4. Anticipated or Scheduled Tribal Engagement Activities

A revised NACTP has been submitted to Tribes/Tribal Nations and BOEM during this past Reporting Period. In the next Reporting Period, this communication document will serve as a tool to plan for substantive and meaningful engagement between Bluepoint Wind (and NY Bight Lessees as a whole) and Tribes/Tribal Nations.

For the Bluepoint Wind Project, near-term engagement with Tribes/Tribal Nations includes geoarchaeological core processing viewing either in person or via webcam.

Bluepoint Wind anticipates future relationship building-focused conversations with Tribes/Tribal Nations either individually or with the NYB Lessees to provide project updates and address issues or concerns.

Table 3 Anticipated Tribal Engagement Activities for the Next Reporting Period

Future Anticipated Discussion / Engagement	Tribe(s)	Anticipated Timeframe	Anticipated Coordinated Engagement with Other Lessees
Bluepoint Wind Project:	' Annendix A: Tribes and Other		N/A as survey activities are proprietary and confidential



Future Anticipated Discussion / Engagement	Tribe(s)	Anticipated Timeframe	Anticipated Coordinated Engagement with Other Lessees
Geoarchaeological core processing viewing	will be invited to participate by BOEM ¹		
NY Bight Lessees: Establish next steps in coordination with NY Bight Lessees	Tribes/Tribal Nations listed in Appendix A: Tribes and Other Parties Relevant to the Project will be invited to participate by BOEM ²	Q1/ Q2 2023	Anticipated coordination with NY Bight Lessees as well as an individual Project

3. Engagement with Potentially Affected Parties

3.1. Overall Engagement Progress Since Last Report

Bluepoint Wind has participated in various party meetings and engagement during the Reporting Period.

Agencies

Bluepoint Wind has participated in numerous agency meetings and engagement activities during the Reporting Period, including regularly scheduled engagements, meetings to discuss specific permits, surveys, or assessments, and meetings to discuss Bluepoint Wind's Project Design Envelope (PDE), and Construction and Operation Plan (COP) anticipated schedule. These agency engagements included the following:

- Regularly scheduled monthly or bi-weekly coordination meetings
- Survey permits, plans, and activities discussions
- Impact assessment approach or protocol discussions, and
- Project design and siting

Bluepoint Wind held multi-agency meetings with BOEM and other Federal agencies in order to reduce consultation burden and ensure coordinated feedback from agencies.

<u>Fisheries</u>

During the current Reporting Period Bluepoint Wind continued building upon fisheries engagements from the prior periods. These included updates to the Fisheries Communication Plan (FCP; Appendix C), continued outreach by our Fisheries Liaisons to commercial and recreational fishers, and attendance at management council meetings, working groups, academic seminars, and trade/industry events.

¹ Besides the Shawnee Tribe who requested no contacted regarding activities associated with NY Bight projects.

² Besides the Shawnee Tribe who requested no contacted regarding activities associated with NY Bight projects.



Fisheries engagements during the reporting period increased significantly from the last (ex: increasing the number of marine stakeholders receiving survey update emails from 285 to 612).

Strategies used by Bluepoint Wind to execute our fisheries engagement activities during the reporting period included the following:

- Bluepoint Wind's Fisheries Liaisons conducted 11 port visits covering fishing ports from New Bedford, MA to Barnegat Light, NJ. These port visits resulted in at least 48 in person interactions with commercial fisheries stakeholders. These visits included Joint Offshore Wind Developer Port Hours in New Bedford, MA, Point Judith, RI, and Montauk, NY (in coordination with MA/RI OSW leaseholders)
- Notices of upcoming survey activities were emailed to over 612 fisheries stakeholders, including state and regional fisheries organizations, some of which forwarded the communication to their members.
- Other fisheries stakeholders were contacted by email, phone calls and text messages to create awareness of the Bluepoint Wind Project and keep them informed of upcoming survey activities.
- Attended two (2) regional Fisheries Management Council meetings. Bluepoint Wind maintained communications with the Fisheries Management Councils to ensure that all relevant fisheries Project information was readily available to council staff and updated on their offshore wind webpages.
- Bluepoint Wind funded an additional Fisheries Liaison (FL) to support engagement with both commercial and recreational fishing communities. Bluepoint Wind attended offshore wind and fisheries-related academic seminars.

Bluepoint Wind's fisheries deconfliction activities included the following:

- Pre-survey fisheries training for all survey vessels prior to deployment and at crew changes,
- Development of procedures for fisheries and gear interactions and development of gear loss claim procedures,
- Maintenance of real time group communication between survey vessels, Bluepoint Wind's survey managers, and the Fisheries Liaison,
- Involvement in shared communication channels with Fisheries Liaisons affiliated with projects in the New York Bight to distribute information on fixed gear locations provided by fishers, and
- Regular communication with fishers who may be impacted by survey activities and using their information to deconflict survey operations.

Stakeholders

Bluepoint Wind stakeholder engagement has expanded significantly since the last progress report through continued stakeholder meetings, attendance at local events, and sharing of information through tabling sessions. Bluepoint Wind aims to serve as a resource for local organizations and



individuals for any questions and to provide updates on our progress throughout the lifespan of the Project. Stakeholder meetings have increased with a focus on project updates as well as insight into the industry at large. Bluepoint Wind has continued to attend a number of community events (See Table 4). These stakeholder engagement activities included the following:

- Knowledge sharing, Q&A, open discussion, progress updates meetings
- Attended and sponsored local events
- Spoke and exhibited at local events

Table 4 Engagement with Parties During Reporting Period

Focus of Discussion or engagement	Party(ies)	Follow up Actions / Activities / Outcomes	Coordinated Engagement with other NY Bight and Other Lessees
Agencies			
Monthly/bi-weekly Project updates	BOEM	Various	N/A
Geophysical Survey Plan Updates	воем	BOEM indicated they had no objections to this minor survey modification	N/A
NATCP	воем	Presented NATCP outline, draft plan, and incorporated feedback.	Coordinated with all six NY Bight Lessees
Project Design Envelope	BOEM, USACE, NOAA NMFS, NYC agencies	PDE for the lease area and offshore and onshore ECR options	N/A
Visual Impact Assessment (VIA)	BOEM	Presented VIA protocol and incorporated feedback	N/A
Benthic Survey Protocol	BOEM, NOAA NMFS	Protocol review and incorporated feedback	N/A
Avian Assessment Protocol	BOEM USFWS	Presented avian assessment protocol and incorporated feedback	N/A
NSRA Protocol, Wind farm and potential export cable routing siting	USCG	Presented NSRA protocol and incorporated feedback	N/A



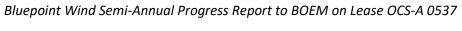
Focus of Discussion or engagement	Party(ies)	Follow up Actions / Activities / Outcomes	Coordinated Engagement with other NY Bight and Other Lessees
Geotechnical Survey and potential export cable routing	USACE, NYS, NJ	Informed preparation of permit applications and follow-up	N/A
Hudson Canyon	NOAA Office of National Marine Sanctuaries (ONMS)	Selected for participation on the Hudson Canyon National Marine Sanctuary (NMS) Sanctuary Advisory C	N/A
Fisheries			
Meeting attendance	New Bedford Port Authority	Meetings with the executive staff of the New Bedford Port Authority to introduce the Project, fisheries liaison, fisheries representative. The scallop fishery, port of New Bedford, and Bluepoint Wind project relationship/potential impacts were discussed.	Offshore wind developers from MA/RI leases already established relationships with New Bedford Port Authority; introduction to Bluepoint Wind builds on this coordination with the port authority
Meeting attendance (multiple meetings)	NEFMC	Scallop fishery update, offshore wind discussions	Multiple offshore wind developers are involved and active and the fisheries liaisons interact
Meeting attendance (regular standing call)	ACP Fisheries Subcommittee	Knowledge sharing and outreach coordination for fisheries topics	Multiple offshore wind developers are involved including the NY Bight Fisheries Working Group
Meeting attendance	ACP New York Bight Fisheries Working Group	Knowledge sharing and coordination for NY Bight specific efforts	Regularly scheduled interactions with other Fisheries Liaisons affiliated with NY Bight leases



Focus of Discussion or engagement	Party(ies)	Follow up Actions / Activities / Outcomes	Coordinated Engagement with other NY Bight and Other Lessees
Conference attendance	ACP Annual Offshore Wind Conference	Continue working with Fisheries Liaisons of other projects and researching emerging technology pertinent to fisheries and OSW	Interactions with other Fisheries Liaisons, state and federal agencies, ACP staff, and technology providers. ACP held a coordinated discussion of regional compensation funds
Meeting attendance	MAFMC	Collected information on amendments and rule changes	Interaction with other Fisheries Liaisons
Meeting attendance	NYSERDA F- TWG	Discussion of draft Master Plan 2.0 risk assessments and next steps for fisheries and government involvement	Involves state agencies, developers, commercial fishers, and fishing industry groups
Meeting attendance (multiple meetings)	Responsible Offshore Science Alliance (ROSA)	Discussion of ROSA priorities including research and development of Regional Monitoring Plans for fisheries	Involved regulators, fishing industry, OSW developers, and scientists
Conference attendance	ACP Annual Offshore Wind Conference	Continue working with Fisheries Liaisons of other projects and researching emerging technology pertinent to fisheries and OSW	Interactions with other Fisheries Liaisons, state and federal agencies, ACP staff, and technology providers. ACP held a coordinated discussion of regional compensation funds
Stakeholders			
Navigational Safety Risk Assessment (NSRA) outreach (multiple meetings)	Commerical Vessel Operators and Organizations	Held multiple meetings with commercial maritime stakeholder groups to support NSRA analysis	N/A
NY State/Regional Science	NYSERDA eTWG	Stakeholder discussions on measures to avoid,	Participation involves collaboration with research



Focus of Discussion or engagement	Party(ies)	Follow up Actions / Activities / Outcomes	Coordinated Engagement with other NY Bight and Other Lessees
Collaboration		minimize, and mitigate anticipated impacts on wildlife during OSW activities	scientists, eNGOs, wildlife agencies, and other developers for best science practices, data sharing & management, study design, new technology, and the identification of research priorities
Regional Science Collaboration	Regional Wildlife Science Collaborative (RWSC)	Knowledge sharing and participation in subcommittees: Avian & Bat, Marine Mammal, Habitats & Ecosystems, and Sea Turtles.	Collaborative working group with regional interest stakeholders
Local Non-Profit Meetings	Local Workforce Development, Wraparound Service, and various specialized organizations	Review proposals to support local initiatives, programs, and events	Various support mechanisms for local events in the short term, and long-term partnership opportunities
Higher Education Meetings	State Colleges, Universities, and University Affiliated Research Labs	Serve as an ongoing resource to provide updates and insight into the industry and relevant projects	Sponsor and participate in upcoming academic events and research presentations
Local Event Attendance	Various local events, networking sessions, and knowledge transfer events	Listen to local feedback, ideas, projects and concerns Also provide insight into the status of the industry and updates of various projects	Conduct follow up meetings with local groups and universities to give project updates and answer industry-related questions
Local Conference Attendance	Conferences/ symposiums run by local universities,	Serve as an on-site industry resource for individuals and groups and table, when possible, to share Bluepoint	Sponsorship and speaking engagements with local groups





Focus of Discussion or engagement	Party(ies)	Follow up Actions / Activities / Outcomes	Coordinated Engagement with other NY Bight and Other Lessees
	organizations, and interest groups	Wind project progress	



3.2. Identification of Potential Project Effects Related to Parties

Potential effects by the Project and how the Project plans to address these potential effects are listed in Table 5.

Agencies

Bluepoint Wind engaged with a number of Federal and State agencies during the Reporting Period to discuss various COP assessment approaches and Bluepoint Wind's PDE. These agencies have provided valuable feedback on visual impact analysis, avian assessment, benthic survey, NSRA, cable siting, and other useful information.

Fisheries

Bluepoint Wind's Fisheries Liaisons engaged with commercial and recreational fisheries often during the reporting period through Port visits, attendance at fisheries management council, government and industry-related working groups, and industry events (e.g., New Bedford Port Authority Open House), and direct outreach (e.g., email, phone calls) associated with Bluepoint Wind's geophysical and geotechnical survey activities. Through these engagement activities, Bluepoint Wind identified fisheries concerns and implemented procedures, communications, and vessel trainings to address potential effects. During this reporting period, Bluepoint Wind expanded the Fisheries Liaison team by adding a second liaison to aide in outreach and relationships with local groups.

<u>Stakeholders</u>

Bluepoint Wind has engaged with numerous local non-profits focused on workforce development, community priorities, and overall community interests, as well as state universities and colleges, research centers, and business partnership groups. Following these discussions, Bluepoint Wind discussed opportunities to support local programming and events to raise awareness about the project and the offshore wind industry as a whole.

Table 5 Potential Effects and Input from Parties on Project Design or Implementation

Potential Effect	Affected Party(ies)	Efforts to Address Potential Effect and/or How the Project Design or Implementation Has Been Informed
Agencies		
Project components are not shared with agencies in an early fashion.	Federal Agencies	 Discussed project design and siting Discussed assessment approaches and survey plans to identify potential effects Will host inter-agency meeting in Q4 2023
Fisheries		
Fishing gear loss	Commercial fishers	 Pre-survey fisheries training for vessel crew Fisheries liaison port visits and stakeholder



Potential Effect	Affected Party(ies)	Efforts to Address Potential Effect and/or How the Project Design or Implementation Has Been Informed
		 engagement Pre-survey reconnaissance Gear Loss Compensation procedure Discussion and review of fishermen's questions about possible gear loss related to surveys Presentation created for fishermen about technical aspects of OSW survey Participation in shared communication channels between Fisheries Liaisons of NY Bight projects to distribute fixed gear locations with permission from fishermen
Temporary displacement during surveys	Commercial and recreation fishers	 Clear communication in advance and following the completion of survey activity Proactive dissemination of survey information, time of operation, equipment types Utilize fishing area closures to complete activities when fishers are absent, to extent feasible
Stakeholders		
Economic development and job opportunities	Local Workforce Development Organizations	 Frequent meetings to discuss training and future job opportunities Open discussions around wraparound services Bidirectional conversations to understand workforce development programming that can be expanded through industry investment
Knowledge sharing and transparency	Local community organizations	 Open channels of communication for progress updates Frequent meeting opportunities for questions and concerns

3.3. Feedback from Parties on Transmission Planning

Bluepoint Wind engaged with a number of Federal agencies during the Reporting Period to discuss PDE and Project development, as noted above, and has incorporated agency feedback to the extent practicable. Bluepoint Wind has also discussed siting with Tribes/Tribal Nations and the Maritime Industry. Bluepoint Wind will continue to work with these Parties and others, as the Project PDE evolves. Bluepoint Wind will be able to provide more information and seek input about its export cable routing from other stakeholders as it moves beyond the early pre-development stage.



4. Anticipated or Scheduled Engagement Activities

Table 6 describes anticipated engagement actives Bluepoint Wind plans to initiate/attend during the next reporting period (November 1, 2023 – April 30, 2024).

Agencies

Bluepoint Wind will continue to meet individually or jointly with agencies to provide updates on Project development, discuss Project design and assessment approaches, and understand potential concerns and critical points of engagement as Bluepoint Wind advances its COP development.

Fisheries

Continuing forward, Bluepoint Wind will maintain the current level of fisheries engagement and communication, seek out additional opportunities to share information regarding activities, and further develop trusting relations with fishers. Bluepoint Wind will also continue to participate with other developers within the NY Bight and nearby wind energy areas to coordinate fisheries-related activities in a manner beneficial to fishers.

Direct Interaction with Fishers

Bluepoint Wind's Fisheries Liaisons will continue conducting individual and joint developer Port Hours visits and dialogue with fishers at New York and New Jersey ports as well as other relevant ports in the region (New Bedford, MA and Port Judith, RI). The Fisheries Representative position will continue to be funded by Bluepoint Wind to provide fishers with a contact for conveying project-related concerns to Bluepoint Wind.

Fisheries Management, Research, and Industry Group Meetings

Bluepoint Wind's Fisheries Liaison and other representatives will continue to attend the MAFMC and NEFMC meetings, fisheries research-related seminars sponsored by regulatory agencies (BOEM, NOAA Fisheries), and fisheries working group meetings such as the NYSERDA F-TWG, ROSA, ACP Fisheries Subcommittee, and ACP New York Bight Fisheries Working Group. Attendance and participation in these activities will keep Bluepoint Wind up to date on important regulatory changes, new research and emerging technologies, and fisheries stakeholder comments and concerns.

Fisheries Communications

Bluepoint Wind's Fisheries Liaisons and other staff will continue communications with fishers through website updates, e-mail, phone, and text messages regarding survey activity progress, timing, and conclusion for the season. Bluepoint Wind will be engaging in additional efforts as new activities are planned or as new needs or concerns associated with fisheries are identified.

Stakeholders

Bluepoint Wind recognizes the importance of engaging with its stakeholders and values their input in the development of our offshore wind project. We continue to engage with stakeholders to provide updates and insight into the Project and the industry. We strive to maintain a conducive environment of collaboration and transparency.



Stakeholder Meetings

The intention of these meetings is for our team to hear the concerns and answer questions from local organizations about the Project and to raise awareness around the offshore wind industry. We continue to hold meetings to hear the concerns of stakeholders as the Project progresses, to ensure we are making thoughtful decisions with input from the groups that our Project impacts.

Informal Discussions

While attending local events, we will continue to hold discussion with individuals and representatives from local organizations to serve as a resource for any questions or concerns related to Bluepoint Wind or offshore wind in general. While at these events we plan on hosting a space to share updates, information, and hold informative discussions around the Project.

Local Events

Attending and sponsoring local events is important to create awareness around offshore wind and our Project. During these events, we plan to serve as an open resource for networking, information sharing, and answering any questions that may arise. Additionally, we plan to participate in more speaking engagements on relevant topics in the industry such as workforce development and building an inclusive supply chain.

Conference Attendance

Participating in and supporting local conferences hosted by universities, non-profits, or other community groups on sustainability, climate, and energy is a crucial area for engagement. Bluepoint Wind will aim to be present in and contribute to relevant academic and industry discussions, research sharing, and general networking on renewable energy. At these conferences, Bluepoint Wind will plan to exhibit or present as speakers to provide insight into the industry and the progress of our Project and offshore wind in the local region.

Table 6 Anticipated Engagement with Parties for the Next Reporting Period

Anticipated Focus of Discussion or Engagement	Party(ies)	Anticipated Coordinated Engagement
Agencies		
PDE development	BOEM, USFWS, NOAA NMFS, USACE, USCG	 Multi-agency meeting to be held Q4 2023
NY Bight meetings	воем	All meetings are held with six NY Bight Lessees
Fisheries		
Survey coordination on lease area and potential	Commercial and recreational fishermen	Utilize ACP's NY Bight Fisheries Working group to continue developing



Anticipated Focus of Discussion or Engagement	Party(ies)	Anticipated Coordinated Engagement
export cable routes		 coordinated engagement strategies Joint developer port hours Joint developer information sessions at fisheries council meetings
Multiple fisheries concerns with offshore wind (e.g., monitoring needs)	Commercial and recreational fishers	 Attendance at regional science groups and academic institutions focusing on fisheries issues (NYSERDA F-TWG, ROSA)
Stakeholders		
Project Introductions	Local Non-Profits, State Colleges, Universities	 Meetings to introduce the Project, offshore wind, and the landscape of renewable energy
Project Updates	Local community organizations, university research centers	 Meet and serve as a resource for project progress updates as well as answer questions as to the timeline for offshore wind projects
Local Event Sponsorship	Local community groups, business partnership groups	 Continued event sponsorship to raise awareness for local organizations to promote workforce development, wraparound services, and overall community development
Local Conference Attendance	Universities, local government, research centers and community groups	Serve as a resource for students, faculty, and other interested parties for offshore wind, research opportunities, and overall renewable energy progress

5. Survey Plan Activities

This section provides a summary of survey and development activities conducted during the Reporting Period. See Table 7 and Table 8 for survey activities underway or are planned. During this Reporting Period, Bluepoint Wind has received authorizations for the following survey activities:

- Nationwide Permit (NWP) #6 authorization for geotechnical activities in New Jersey state waters from USACE on June 2, 2023
- General Permit #23 authorization from NJDEP for geotechnical activities in New Jersey state waters on July 24, 2023



- Waterfront Development Individual Permit authorization for geotechnical activities in New Jersey state waters from NJDEP on August 18, 2023.
- New York and USACE Joint Permit Application authorizations:
 - o NYC Waterfront Revitalization Program on June 1, 2023
 - o Water Quality Affirmation on June 20, 2023
 - o Nationwide Permit #6 on June 26, 2023
 - o Coastal Consistency General Concurrence on July 11, 2023

Survey activities have been and will be conducted in accordance with the approved plans/permit received thus far.

Table 7 Survey Plan Activities Under BOEM Review or Underway

Type of Survey	Survey Activity Date	Purpose (i.e., what it will inform)	Location Description
Geophysical Surveys	Surveys initiated on March 7, 2023 and are continuing	 COP development Site characterization /ground model development Siting and engineering design 	 Lease Area Along potential export cable routes in federal and state waters
Geotechnical Surveys	Surveys initiated on July 26, 2023, and are continuing	 Siting and engineering design Site Characterization / ground model development COP development 	 Lease Area Along potential export cable routes in federal and state waters

Table 8 Anticipated or Modified Survey Plan Activities

Type of Survey	Proposed Date	Purpose (i.e., what it will inform)	Location Description
Geophysical and geotechnical surveys	Nearshore survey activities continuing into Q4 2023	 COP development Site characterization /ground model development Siting and engineering design 	 Along potential export cable routes in state waters



Appendix A: Tribes and Other Parties Relevant to the Project

In accordance with the lease stipulation 3.1.1, Bluepoint Wind has identified Tribes/Tribal Nations and other parties in which are relevant to the Project, see Table A-1 and Table A-2. Tribes/Tribal Nations and other parties include, but are not limited to:

- Coastal Communities
- Commercial and Recreational Fishing Industries
- Educational and Research Institutions
- Environmental and Public Interest Non-Governmental Organizations
- Federal Agencies
- State Agencies
- Local Agencies
- Federally recognized Tribes (see 5.3.3)
- Mariners and the Maritime Industry
- Ocean Users
- Submarine Cable Operators
- Underserved Communities, as defined in Section 2 of Executive Order 13985

A-1. Federally Recognized Tribes Relevant to the Project

Name of Tribe/Tribal Nations	
Absentee-Shawnee Tribe of Indians of Oklahoma	
Delaware Tribe of Indians	
Eastern Shawnee Tribe of Oklahoma	
Mashantucket Pequot Tribal Nation	
Mashpee Wampanoag Tribe	
Mohegan Tribe of Connecticut	
• Shawnee Tribe ³	
Stockbridge-Munsee Community Band of Mohican Indians	
The Delaware Nation	
The Narragansett Indian Tribe	
The Shinnecock Indian Nation	
Wampanoag Tribe of Gay Head (Aquinnah)	

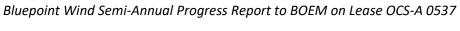
Table A-2 Parties Relevant to the Project

Name of Party	Party Type
 Advisory Council on Historic Preservation National Oceanic and Atmospheric Administration, National	Federal
Marine Fisheries Service	Agencies

³ Shawnee Tribe requested no contact by NY Bight Lessees regarding project activities on May 25, 2023.



Name of Party	Party Type
United States Army Corps. Of Engineers	
United States Coast Guard	
United States Department of Defense	
United States Environmental Protection Agency Haited States Fish and Millist Consistent	
United States Fish and Wildlife Services	
New Jersey Department of Environmental Protection	
New Jersey Board of Public Utilities New York State Department of Environmental Consequation	
New York State Department of Environmental Conservation New York State Department of State	
New York State Department of StateNew York State Department of Transportation	State
New York State Department of Transportation New York State Office of General Services	Agencies
New York State Office of Parks, Recreation, and Historic	Agencies
Preservation	
New York State Public Service Commission	
New York State Energy Research and Development Authority	
County governments	Local
Municipal governments	Agencies and
and the second s	Coastal
	Communities
State Universities and Colleges	
Local Universities	Educational
University Research Labs	and Research
Non-Profit Education Organizations	Institutions
Chambers of Commerce	Economic
Non-Profit Workforce Development	Development
Organizations	Organizations
 Local Non-Profit Organizations 	Underserved
Wraparound Service Groups	Communities
Community Based Organizations	
Non-Profit Environmental Organizations	
Regional Wildlife Science Collaborative	Environmental
Responsible Offshore Science Alliance	Organizations and Working
New York State Energy Research and	Groups
Development Authority Environmental	
Technical Working Group (e-TWG)	
Fishing vessel operators, owners, and crews Commercial fiching organizations, associations	
 Commercial fishing organizations, associations and NGOs 	
 Port Managers and Port Authorities 	
 Fishermen's Cooperatives 	
Seafood Processors	Commercial Fishing Industry
Regional Fisheries Management Councils	
NOAA Port Agents	
 Regional Fisheries offices e.g., Northeast 	
Fisheries Science Center, NOAA	





Name of Party	Party Type
 Vessel owners and captains For hire charter and "party fishing boats" Marinas and similar facilities Recreational fishing associations Fishing Expo and trade show organizers 	Recreational Fishing Industry
 Port Managers and Port Authorities Marine Pilots Maritime Associations Tug and barge operators Cargo and Tanker operators 	Maritime Industry/Mariners
 Submarine cable operators through Lease Area Submarine cable operators crossing potential ECR in New York Bight area 	Submarine Cable Operators
 Research Institutions Aquariums Marine tour agencies (bird and whale watching tours) Recreational boaters Other Offshore Wind developers 	Ocean Users



Appendix B: Lessee and Liaison Contact Information

Name	Role	Contact Information
Lia Howard Bluepoint Wind, LLC		Lia.howard@oceanwinds.com 650-313-0367
Diana Glinos Bluepoint Wind, LLC	Hisheries Liaison	fisheries@bluepointwind.com 857-278-6552
	Attairs • Tribal Engagement	Eric Henry eric.henry@oceanwinds.com 646-748-7411



Appendix C: Communications Plans

Please find the following Communications Plans status/location listed below.

- 1) Native American Tribes Communication Plan (NATCP). To reduce the burden to Tribes/Tribal Nations, BOEM has asked NY Bight Lessees to draft a single NACTP document (Joint NACTP) rather than present six separate documents for input. The Joint NATCP was submitted to Tribes/Tribal Nations and BOEM October 16, 2023.
- 2) Fisheries Communication Plan is located here.
- 3) Agency Communication Plan is located here.