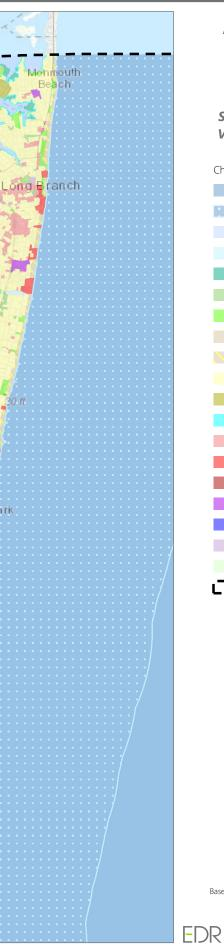

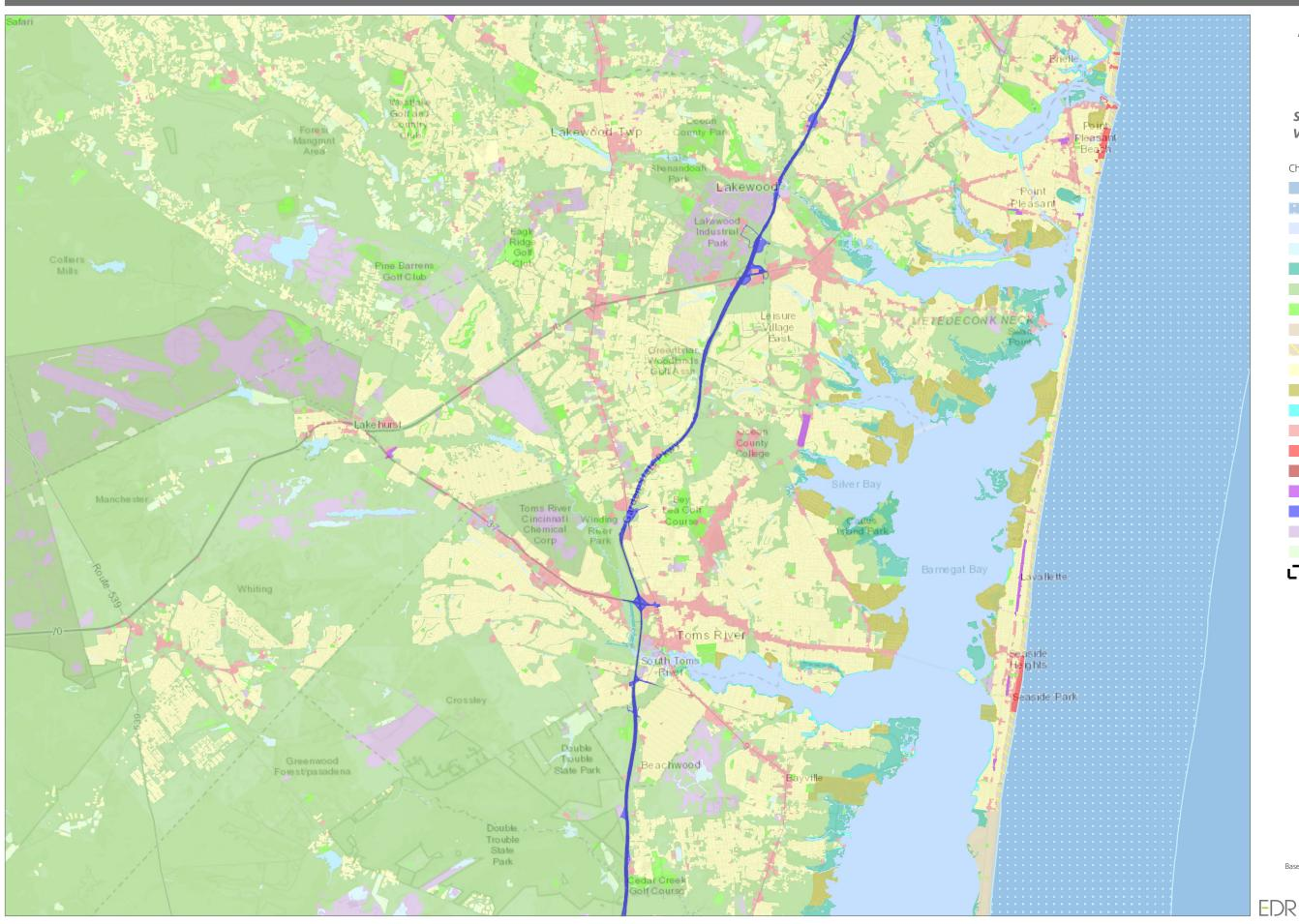


Atlantic Shores Offshore Wind





Prepared January 26, 2024 Basemap: Esri "World Topographic Map" map service



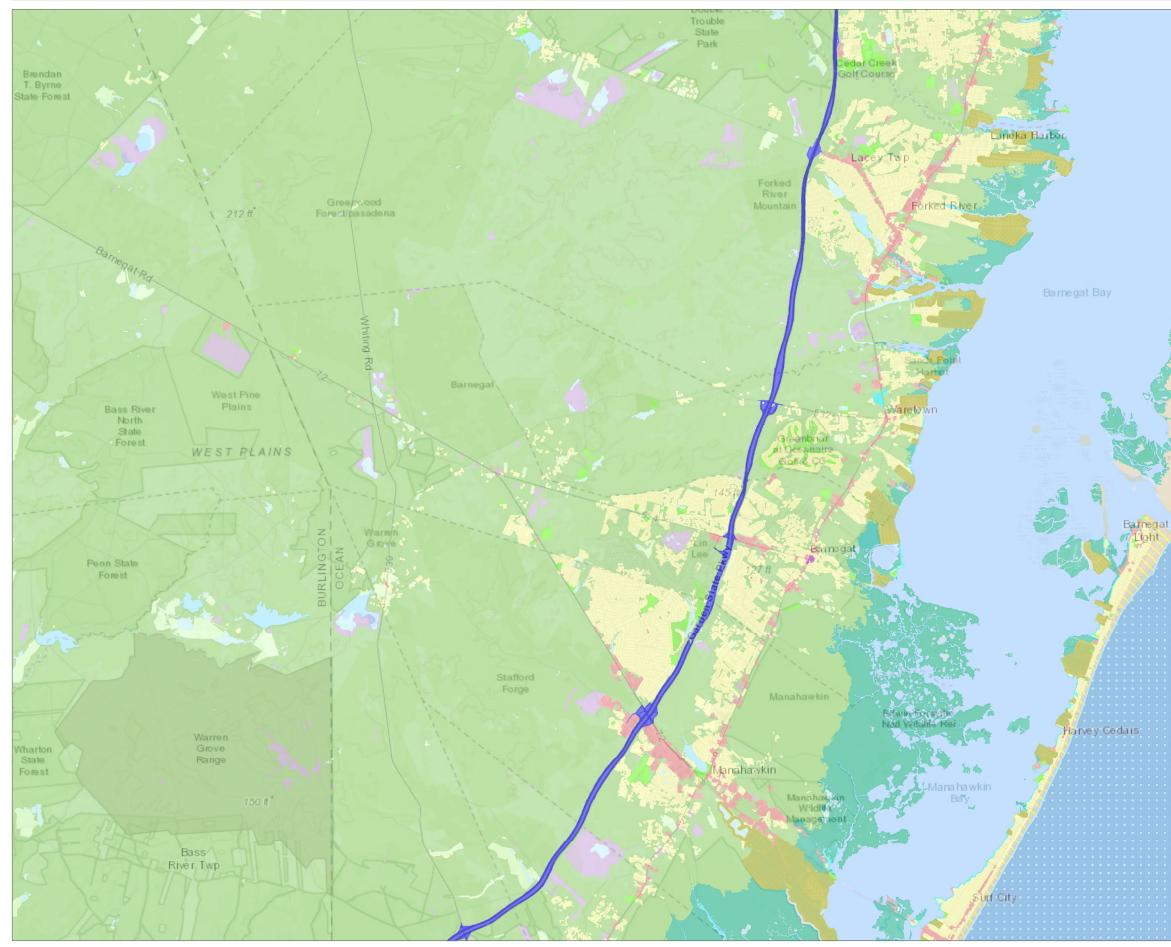
Atlantic Shores Offshore Wind

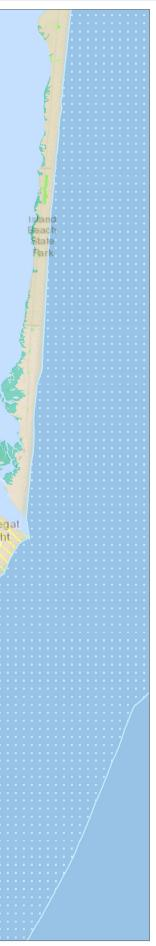
OCS-A 0549

Seascape, Landscape, and Visual Impact Assessment



Prepared January 26, 2024 Basemap: Esri "World Topographic Map" map service



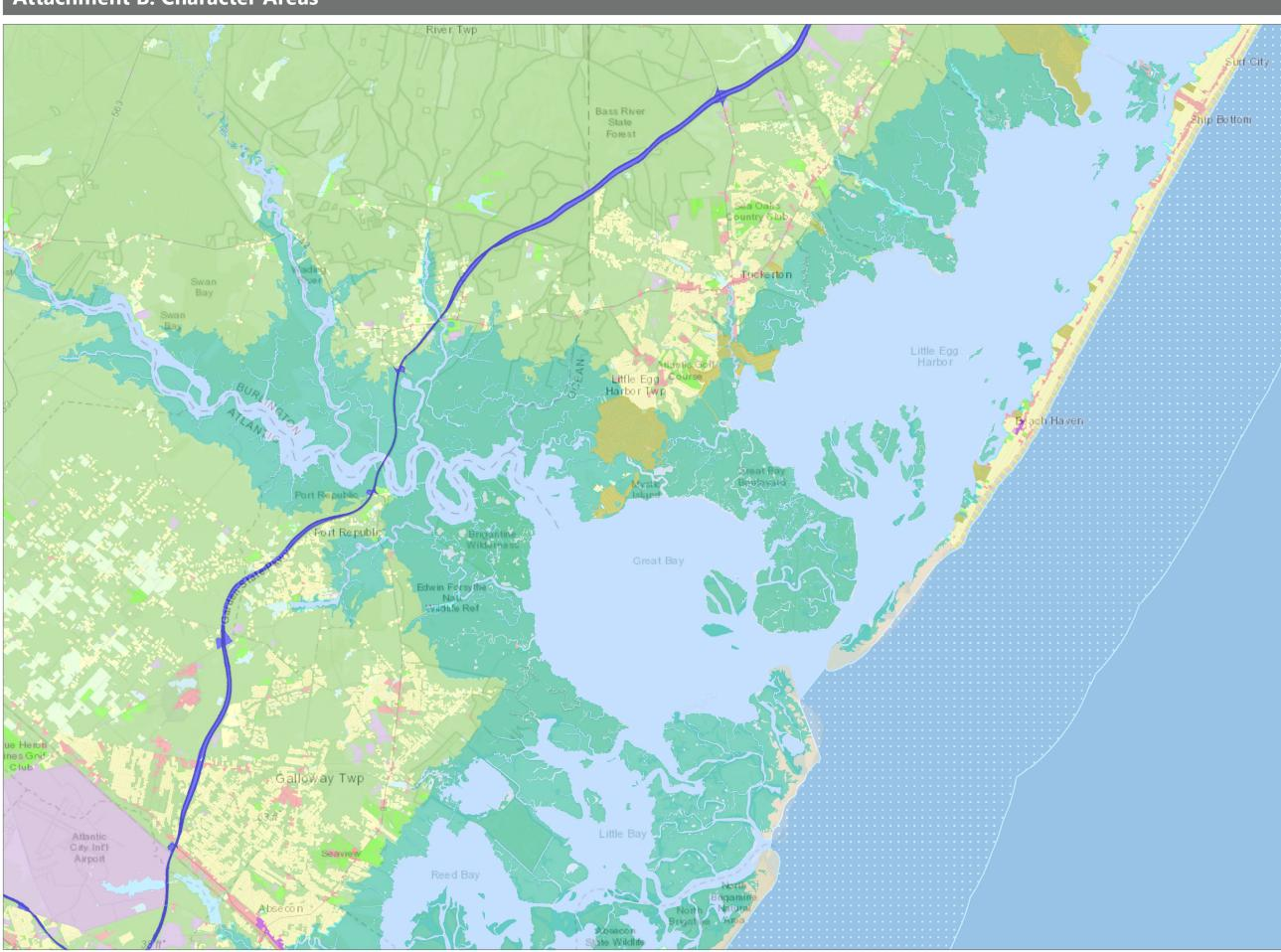






Prepared January 26, 2024 Basemap: Esri "World Topographic Map" map service

EDR





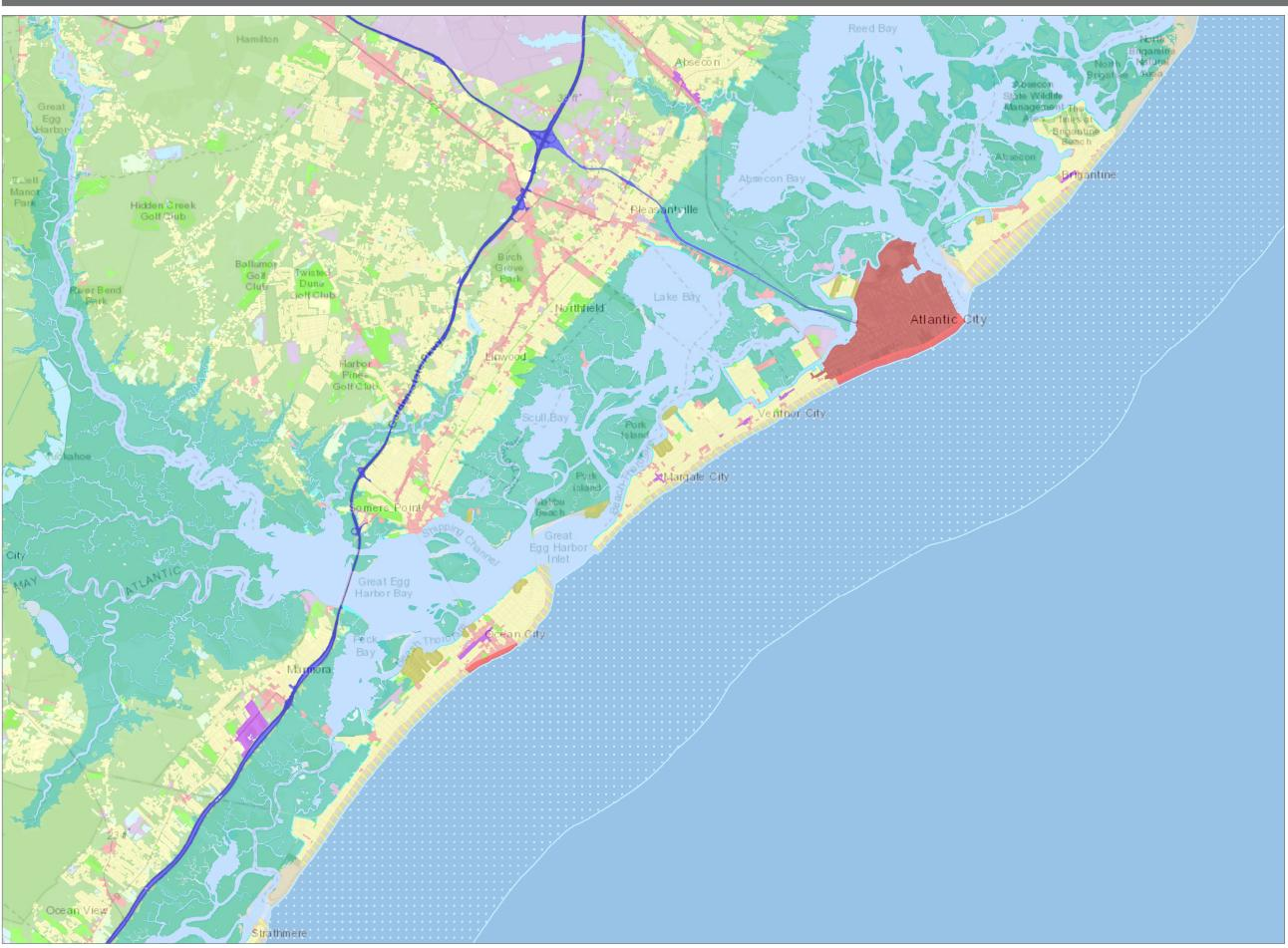
OCS-A 0549

Seascape, Landscape, and Visual Impact Assessment





Prepared January 26, 2024 Basemap: Esri "World Topographic Map" map service



Atlantic Shores Offshore Wind

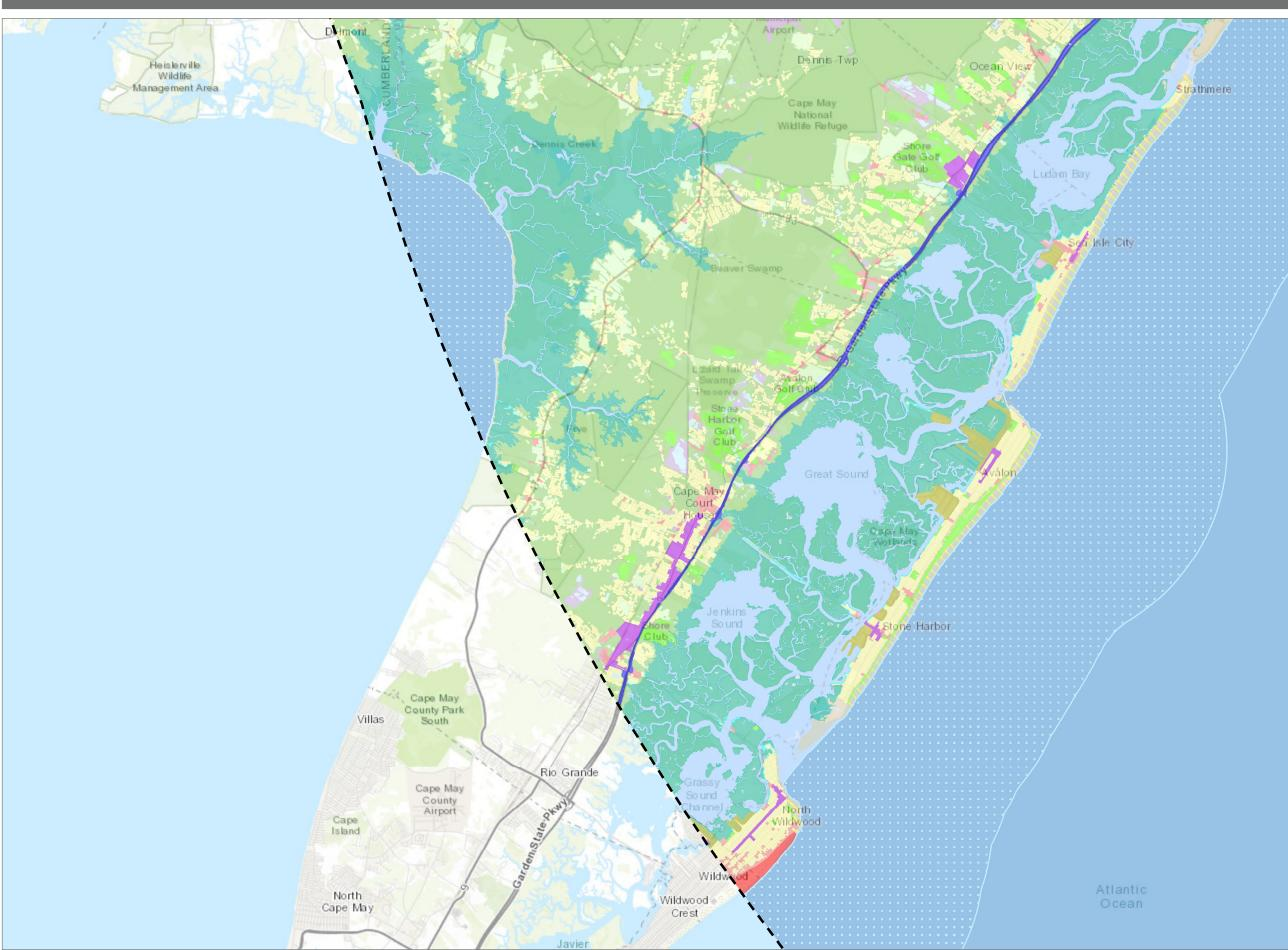
OCS-A 0549

Seascape, Landscape, and Visual Impact Assessment



Prepared January 26, 2024 Basemap: Esri "World Topographic Map" map service


EDR



Atlantic Shores Offshore Wind

OCS-A 0549

Seascape, Landscape, and Visual Impact Assessment







Prepared January 26, 2024 Basemap: Esri "World Topographic Map" map service

EDR