Little Egg Harbor Township, Ocean County



LANDSCAPE INFORMATION

Field Identification Number. 274

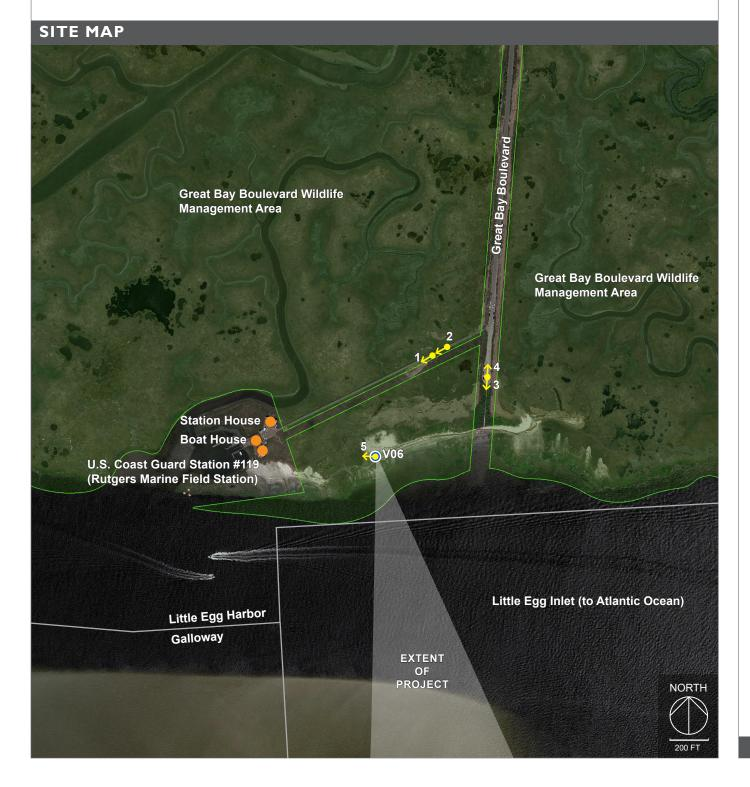
Context Image Dates. 20 September 2018

Site Map Aerial Date. 24 May 2018

Physiographic Area. Marsh + Bay

Landscape Similarity Zone (LSZ). Marshland


Scenic Resources. Viewpoint from Great Bay
Boulevard Wildlife Management Area. Viewpoint near
three structures eligible for the NRHP: U.S. Coast Guard
Station #119 (Rutgers Marine Field Station); Station
House; and Boat House.



CONTEXT IMAGES



1. View looking southwest from access gate on boardwalk toward U.S. Coast Guard Station #119 (Rutgers Marine Field Station). Atlantic City skyline is visible on left side of image.



2. View looking southwest from boardwalk toward U.S. Coast Guard Station #119 (Rutgers Marine Field Station) access gate.



4. View looking north from the end of Great Bay Boulevard.



3. View looking south from end of Great Bay Boulevard toward beach access.



5. View looking west from visualization location on beach toward U.S. Coast Guard Station #119 (Rutgers Marine Field Station).

1 December 2021 Page 1/10

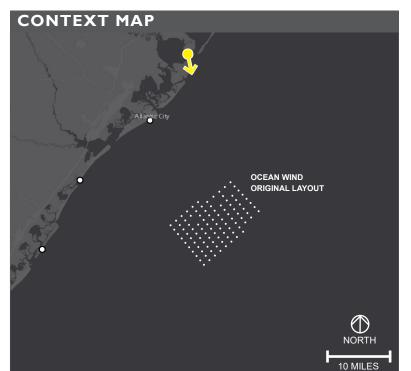
EXTENT OF NORMAL VIEW

Little Egg Harbor Township, Ocean County



PANORAMIC VISUALIZATION





ALTERNATIVES ANALYSIS

Original Layout: Turbine layout submitted in COP.

Turbine Dimensions: 906 ft blade tip height, 512 ft hub height, 788 ft rotor diameter.

TURBINE DIMENSIONS

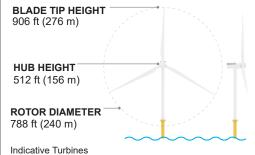


IMAGE DATA

LOCATION		
Date	20 September 2018	
Time	9:40 AM	
Latitude	39.508809°	
Longitude	-74.322008°	
Direction of View	South	
LSZ	Marshland	

РНОТО

Field ID	274
Camera	NIKON D5500
Resolution	300 dpi
Focal Length	50mm
Viewer Eye Elevation	7'

PROJECT INFRASTRUCTURE

N	umber of Turbines	99
N	umber of offshore Substations	3

ENVIRONMENTAL

Temperature (°F)	72°
Humidity	73%
Visibility	10 mi
Wind Direction	E
Wind Speed	7 mph
Weather Conditions	Overcast

PROJECT VIEW

Distance to Project	21.85 miles
Project Horizontal Field of View (HFOV)	30°

V06

Great Bay Boulevard Wildlife Management Area

Little Egg Harbor Township, **Ocean County**

OCEAN WIND

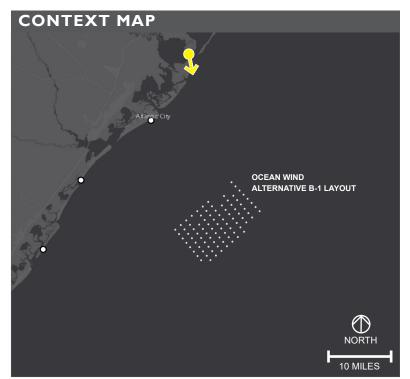


Page 2/10

Little Egg Harbor Township, Ocean County

PANORAMIC VISUALIZATION





ALTERNATIVES ANALYSIS

Alternative B-1: Exclusion of up to nine turbine positions in the first two shoreward strings of turbines that includes F01 to K01 and B02 to D02.

Turbine dimensions: 853 ft blade tip height, 492 ft hub height, 722 ft rotor diameter.

TURBINE DIMENSIONS BLADE TIP HEIGHT 853 ft (260 m) HUB HEIGHT 492 ft (150 m) ROTOR DIAMETER T22 ft (220 m) Indicative Turbines

IMAGE DATA

LOCATION		
Date	20 September 2018	
Time	9:40 AM	
Latitude	39.508809°	
Longitude	-74.322008°	
Direction of View	South	
LSZ	Marshland	

Field ID	274
Camera	NIKON D5500
Resolution	300 dpi
Focal Length	50mm
Viewer Eye Elevation	7'

PROJECT INFRASTRUCTURE

Number of Turbines	89
Number of offshore Substations	3

ENVIRONMENTAL

Temperature (°F)	72°
Humidity	73%
Visibility	10 mi
Wind Direction	E
Wind Speed	7 mph
Weather Conditions	Overcast

PROJECT VIEW

Distance to Project	21.85 miles
Project Horizontal Field of View (HFOV)	28°

V06

Great Bay Boulevard Wildlife Management Area

Little Egg Harbor Township, **Ocean County**

OCEAN WIND



1 December 2021

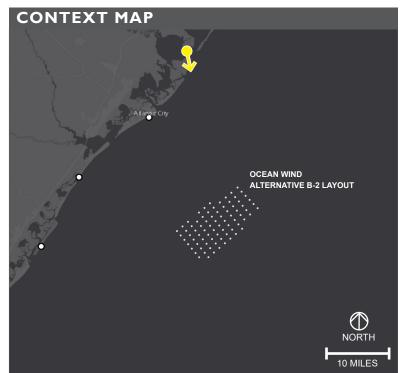
Page 3/10

EXTENT OF NORMAL VIEW

Little Egg Harbor Township, Ocean County

PANORAMIC VISUALIZATION





ALTERNATIVES ANALYSIS

Alternative B-2: Exclusion of up to 19 turbine positions in the first three shoreward strings of turbines that includes F01 to K01, A02 to K02, A03 and C03.

Turbine Dimensions: 906 ft blade tip height, 512 ft hub height, 788 ft rotor diameter.

TURBINE DIMENSIONS BLADE TIP HEIGHT 906 ft (276 m) HUB HEIGHT 512 ft (156 m) ROTOR DIAMETER 788 ft (240 m) Indicative Turbines

IMAGE DATA

LOCATION		
Date	20 September 2018	
Time	9:40 AM	
Latitude	39.508809°	
Longitude	-74.322008°	
Direction of View	South	
LSZ	Marshland	

РНОТО

Field ID	274
Camera	NIKON D5500
Resolution	300 dpi
Focal Length	50mm
Viewer Eye Elevation	7'

PROJECT INFRASTRUCTURE

Number of Turbines	79
Number of offshore Substations	3

ENVIRONMENTAL

Temperature (°F)	72°
Humidity	73%
Visibility	10 mi
Wind Direction	E
Wind Speed	7 mph
Weather Conditions	Overcast

PROJECT VIEW

Distance to Project	23.53 miles
Project Horizontal Field of View (HFOV)	27°

V06

Great Bay Boulevard Wildlife Management Area

Little Egg Harbor Township, **Ocean County**

OCEAN WIND



1 December 2021

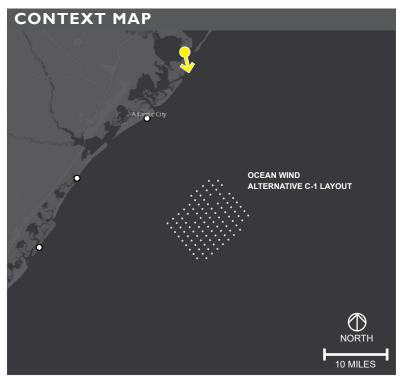
Page 4/10

Little Egg Harbor Township, Ocean County

PANORAMIC VISUALIZATION







ALTERNATIVES ANALYSIS

Alternative C-1: Exclusion of eight turbine positions (A02 to A09), relocation of eight turbine positions to the northern portion of the Ocean Wind Lease Area (C00 to F00 and B01

Turbine Dimensions: 906 ft blade tip height, 512 ft hub height, 788 ft rotor diameter.

TURBINE DIMENSIONS BLADE TIP HEIGHT 906 ft (276 m) **HUB HEIGHT** 512 ft (156 m) ROTOR DIAMETER 788 ft (240 m) Indicative Turbines

IMAGE DATA

LOCATION	
Date	20 September 2018
Time	9:40 AM
Latitude	39.508809°
Longitude	-74.322008°
Direction of View	South
LSZ	Marshland

РНОТО	
Field ID	274
Camera	NIKON D5500
Resolution	300 dpi
Focal Length	50mm
Viewer Eve Elevation	7'

	PROJECT INFRASTRUCTURE
ı	Number of Turbines

Number of offshore Substations

Wind Speed	7 mph
Weather Conditions	Overcast
PROJECT VIEW	
Distance to Project	21.19 miles
Project Horizontal Field of View (HFOV)	27°

72°

73%

10 mi

ENVIRONMENTAL

Temperature (°F)

Wind Direction

Humidity

Visibility

V06

Great Bay Boulevard Wildlife Management Area

Little Egg Harbor Township, **Ocean County**

OCEAN WIND



Page 5/10

EXISTING CONDITIONS



Little Egg Harbor Township, Ocean County



NORMAL VIEW **EXISTING IMAGE**

V06

Great Bay Boulevard Wildlife Management Area

> Little Egg Harbor Township, **Ocean County**

VIEW NOTE

When printed on 11x17 inch paper, viewer should hold this image approximately 21 inches from eye to replicate actual view.

OCEAN WIND

tjd&a

1 December 2021

ORIGINAL LAYOUT VISUALIZATION

V06. Great Bay Boulevard Wildlife Management Area

Little Egg Harbor Township, Ocean County





NORMAL VIEW VISUALIZATION

V06

Great Bay Boulevard Wildlife Management Area

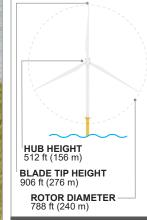
Little Egg Harbor Township, **Ocean County**

ORIGINAL **VISUALIZATION**

VIEW NOTE

When printed on 11x17 inch paper, viewer should hold this image approximately 21 inches from eye to replicate actual view.

TURBINE DIMENSIONS



OCEAN WIND

tjd&a

1 December 2021 Page 7/10

Little Egg Harbor Township, Ocean County





NORMAL VIEW VISUALIZATION

V06

Great Bay Boulevard Wildlife Management Area

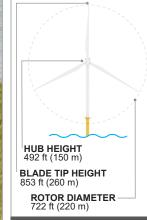
Little Egg Harbor Township, **Ocean County**

ALTERNATIVE B-1 VISUALIZATION

VIEW NOTE

When printed on 11x17 inch paper, viewer should hold this image approximately 21 inches from eye to replicate actual view.

TURBINE DIMENSIONS



OCEAN WIND

tjd&a

1 December 2021

Little Egg Harbor Township, Ocean County





NORMAL VIEW VISUALIZATION

V06

Great Bay Boulevard Wildlife Management Area

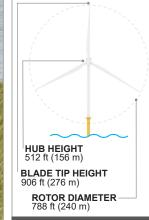
Little Egg Harbor Township, **Ocean County**

ALTERNATIVE B-2 VISUALIZATION

VIEW NOTE

When printed on 11x17 inch paper, viewer should hold this image approximately 21 inches from eye to replicate actual view.

TURBINE DIMENSIONS



OCEAN WIND

tjd&a

1 December 2021

Little Egg Harbor Township, Ocean County





NORMAL VIEW VISUALIZATION

V06

Great Bay Boulevard Wildlife Management Area

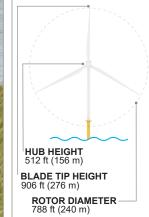
Little Egg Harbor Township, **Ocean County**

ALTERNATIVE C-1 VISUALIZATION

VIEW NOTE

When printed on 11x17 inch paper, viewer should hold this image approximately 21 inches from eye to replicate actual view.

TURBINE DIMENSIONS



OCEAN WIND

tjd&a

1 December 2021 Page 10/10