APPENDIX B

2007 FIELD STUDY PHOTOGRAPHS

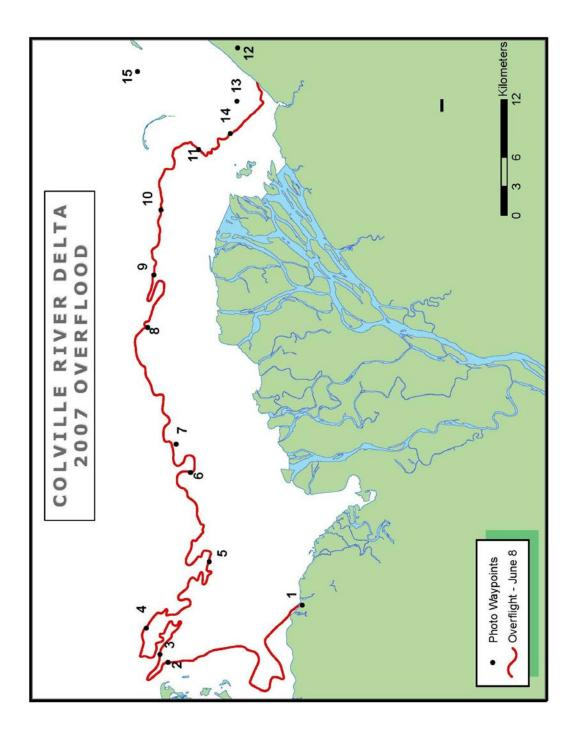


Photo Station Locations

			Location (ASP4, NAD83)	
Station	Date	Time	Northing	Easting
			[US-Ft]	[US-Ft]
1	8-Jun-07	12:32:25	6006610	1456809
2	9-Jun-07	12:45:54	6053117	1439700
3	10-Jun-07	12:51:26	6055708	1442568
4	11-Jun-07	12:58:54	6059954	1451666
5	12-Jun-07	13:07:24	6037390	1473154
6	13-Jun-07	13:12:56	6042292	1503688
7	14-Jun-07	13:18:12	6046755	1513613
8	15-Jun-07	13:25:02	6054394	1553615
9	16-Jun-07	14:56:37	6051463	1571417
10	17-Jun-07	15:01:08	6047967	1593294
11	18-Jun-07	15:06:58	6034094	1613146
12	19-Jun-07	15:16:31	6019145	1647013
13	20-Jun-07	15:19:38	6020259	1628957
14	21-Jun-07	15:22:31	6023065	1618143
15	22-Jun-07	15:28:10	6053547	1640712

Photo Station Descriptions




Photo Station 1, Looking NW



Photo Station 1, Looking NW




Photo Station 2, Looking North



Photo Station 2, Looking South



Photo Station 3, Looking NW



Photo Station 3, Looking SE



Photo Station 4, Looking West



Photo Station 4, Looking SE



Photo Station 5, Looking West



Photo Station 5, Looking East



Photo Station 6, Looking North



Photo Station 6, Looking South



Photo Station 7, Looking NW



Photo Station 7, Looking ESE



Photo Station 8, Looking WNW



Photo Station 8, Looking ESE



Photo Station 9, Looking WNW



Photo Station 9, Looking ESE



Photo Station 10, Looking West



Photo Station 10, Looking East




Photo Station 10, Strudel Drain



Photo Station 11, Looking NE



Photo Station 11, Looking SW




Photo Station 12, Looking West



Photo Station 13, Looking West



Photo Station 13, Looking East



Photo Station 14, Looking SE



Photo Station 15, Looking West