

CHAMBER OF SHIPPING OF AMERICA

# **Importance of Maritime Commerce**

# Sean Kline Director of Maritime Affairs Chamber of Shipping of America





Our vision is to be recognized as a primary organization representing, owners, operators, and charterers of U.S. and foreign flag vessels, before U.S. and international legislative, regulatory, and administrative entities.

CSA will represent and aggressively pursue the members' interests before US & International regulatory, legislative & administrative entities.

These entities include:

- U.S. Congress
- U.S. Coast Guard
- Customs and Border Protection
- Department of Homeland Security
- Environmental Protection Agency
- State Department
- Department of Justice
- White House
- International Maritime Organization
- International Labor Organization
- Individual States

### Contact:

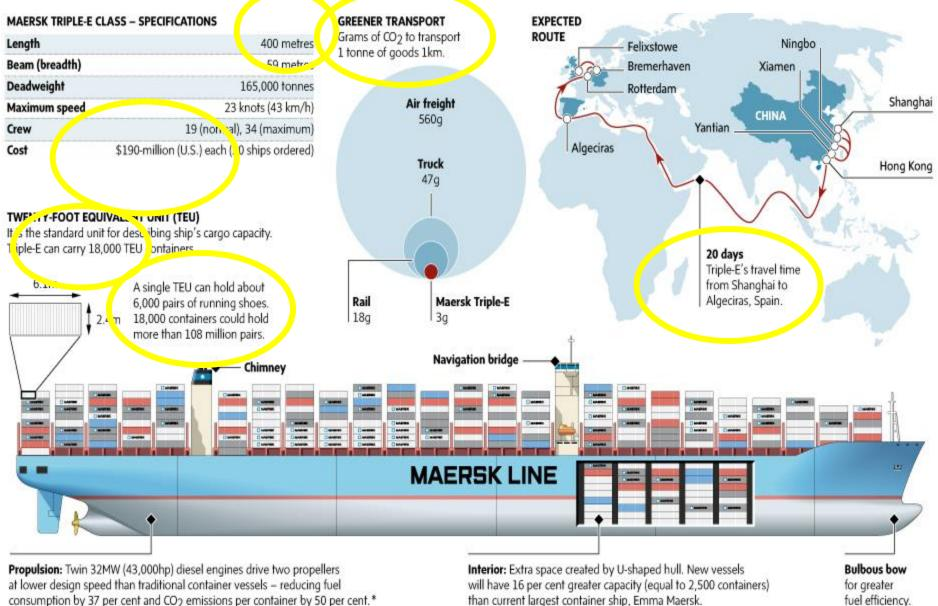
Chamber of Shipping of America 1730 Rhode Island Ave NW, Suite 702 Washington, DC 20036 (P) 202.775.4399 www.knowships.org

ecsAKnowships









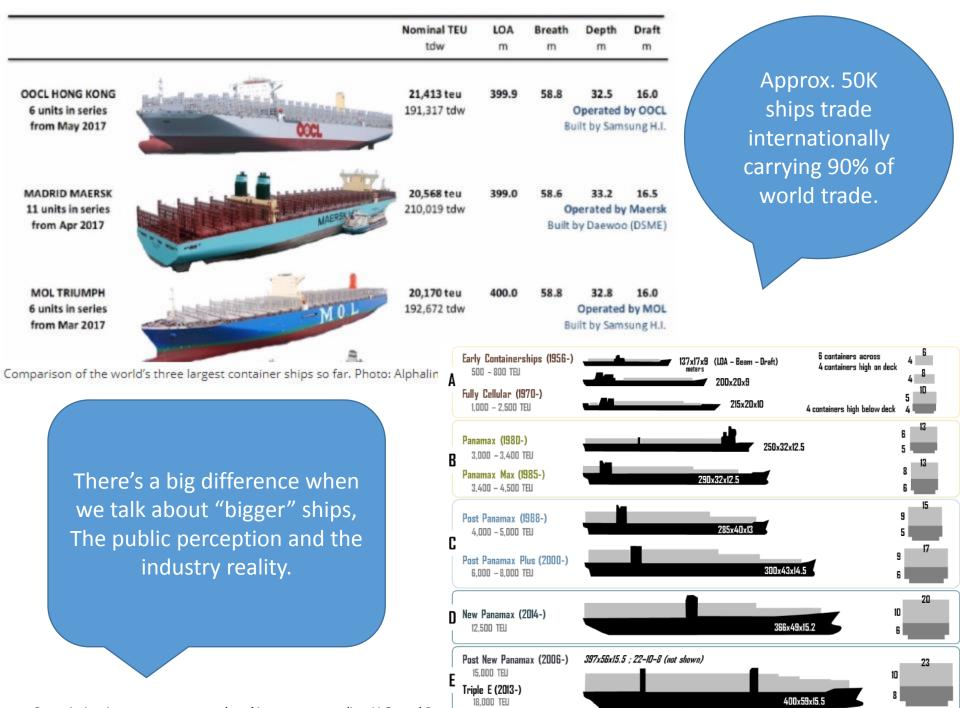
GRAPHIC NEWS () SOURCE: A.P. MOELLER - MAERSK GROUP

than current largest container ship, Emma Maersk.

fuel efficiency.

\*Compared to industry average





#### BUSINESS

### THE WALL STREET JOURNAL.

Moody's
INVESTORS SERVICE

🚔 Print 📆 Export PDF

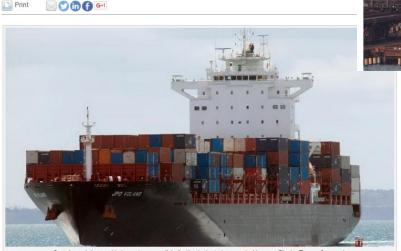
Announcement: Moody's: Outlook on global shipping sector turns negative as supply-demand gap widens and EBITDA declines



Fairplay > Commerce

#### Container shipping losses set to top USD5 billion in 2016

Kari Reinikainen | 7 January 2016




Supply and demand is in part responsible for the industry's expected losses. Photo: Trevor Coppock

The container shipping industry is forecast to suffer losses of more than USD5 billion this year as a further decline in freight rates is expected after an estimated 9% fall in 2015.

## **Dry-Bulk Shipping Firms Face Unprecedented Crisis**

Companies selling vessels to survive



CHAMBER OF SHIPPING OF AMERICA

## Changing Factors Directly Impact Shipping and Trade Routes

- Regulatory:
  - Emission Control Areas (ECA) and Global 2020 Sulphur Cap
  - Green House Gas
  - Ballast Water
  - State and Local Regulations
- Economic/Political Factors:
  - Fuel Costs
  - China's changing economy
  - Developing nations
  - U.S. NAFTA
  - National Government Changes in Policy
- Geographic:
  - Wind Energy Areas
  - Expansion of the Panama Canal
  - Development of Arctic Shipping Routes
  - Oil Rigs
- Weather Seasons:
  - Monsoon
  - Hurricanes
- Environmental:
  - Whales
  - Fishing Seasons



Proposed Actions BOEM can take to minimize the impacts permitting offshore wind areas during the analysis for offshore wind areas...

- 1. Take a regional rather than state approach to planning offshore wind areas.
  - If you have seen a port, you've seen <u>one</u> port
- 2. Engage and communicate with the shipping industry as well as the ports, pilots, and tug sector early and often.
  - Shipping is a dynamic and adaptable industry
- 3. Safety of navigation, lives, the environment and flow of goods and commerce for present and future scenarios must be considered and properly planned.
  - All ships are different- Handling, Speed, Draft, Route, Cargo, Trade



MARCO MID-ATLANTIC OCEAN DATA PORTAL

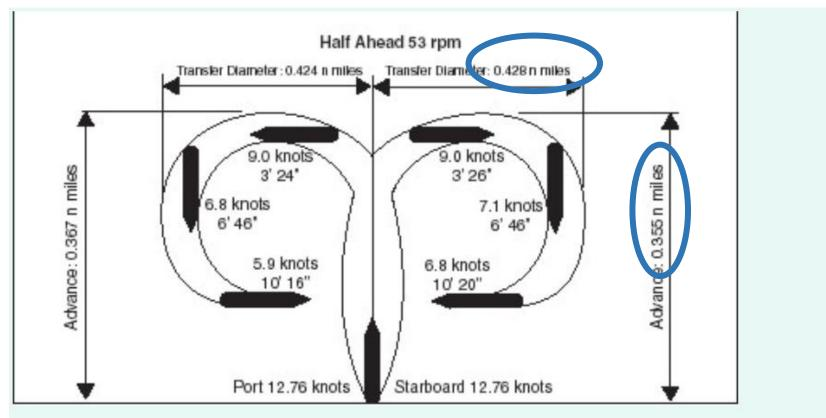
Sources: Esri, GEBCO, NOAA, National Geographic, DeLorme, NAVTEO, Geonames

Q MAP NEWS - DATA - HELP - LOG IN & Q

Connecticut × Search data Q MyPlanner Active • 8 Data Legend Administrative ork Marine Life Renewable Energy BOEM ACTIVE RENEWABLE ENERGY LEASE 0 0 Harrisburg AREAS Trenton New Jersey 0 BOEM WIND PLANNING AREAS 0 0 0 COASTAL ENERGY FACILITIES Philadelphia DEPARTMENT OF DEFENSE OFFSHORE WIND 0 0 MISSION COMPATIBILITY ASSESSMENTS NYS IDENTIFIED WIND ENERGY AREA OF 0 0 CONSIDERATION OFFSHORE WIND ENERGY TECHNOLOGY ZONESO 0 VIRGINIA RESEARCH LEASE AREAS 0 0 0 WIND SPEED 0 Marine Life Library (Species Specific) Fishing Security Recreation ► Maritime + Oceanography



- Large ships don't turn on a dime
- Ships don't have brakes A ship going 10 knots will travel 1 nautical mile in 6 minutes

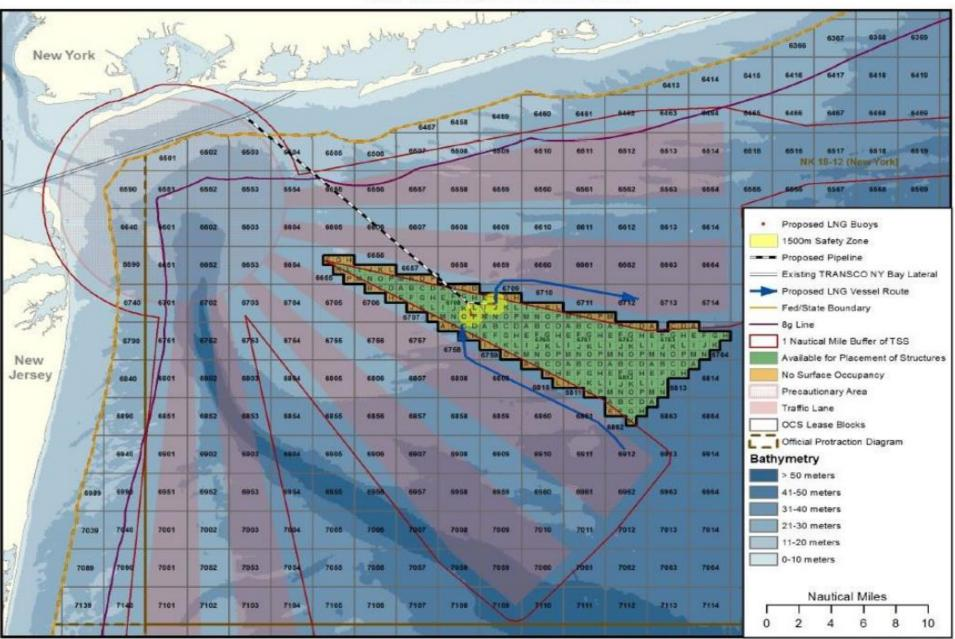


Turning circle - Loaded condition with maximum rudder angle half ahead RPM

- ✤ 958 foot ship, 61, 787 DWT in CALM weather
- Credit shipbusiness.com



### New York Proposed Lease Area







## Conclusion

1. Take a regional approach to considering offshore wind.

2. Engage with the shipping industry and other stakeholders early before wind energy areas are designated.

3.Consider future shipping trends/trade routes and secondary impacts/shifts from other industries such as pilots, ports, tug and barge sector, commercial fishing, etc.

4. Consult existing resources and data such as the regional ocean plans and data portals.

5. Communicate often and in a way that reaches your stakeholder





## CHAMBER OF SHIPPING OF AMERICA

## Sean Kline Director of Maritime Affairs <u>skline@knowships.org</u> 202.775.4399

