

# **Environmental Lessons Learned from Terrestrial Wind Experience**


Bob Thresher, PhD NREL Research Fellow Sacramento, California August 30, 2014

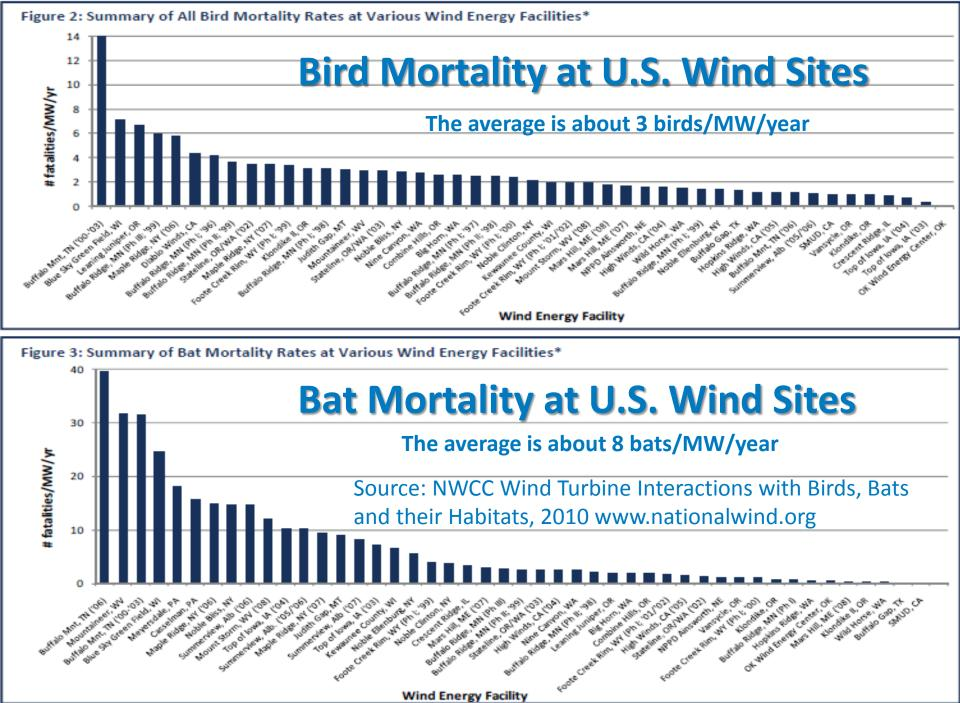
## **The Terrestrial Wind Energy Siting and Permitting Challenge**

To reach 20% wind energy by 2030 will require minimizing the barriers to siting and permitting by "understanding, minimizing and, mitigating environmental impacts to wildlife". The issues that must be addressed through further research are:

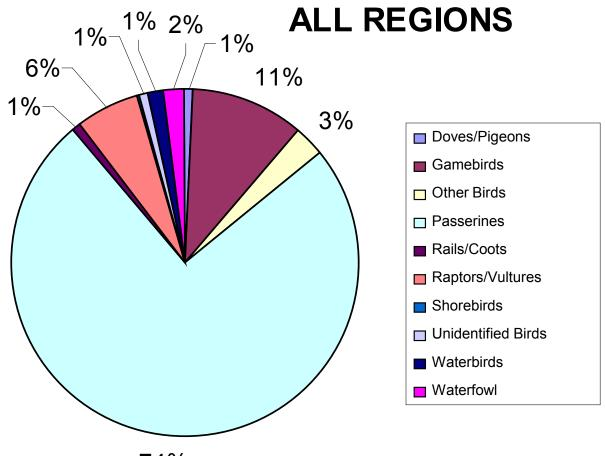
- Understanding, avoiding, minimizing and mitigating specific species impacts:
  - o Birds
  - o Bats
  - Other species using the windfarm habitat
- Habitat modification and fragmentation effects
- Individual animal versus cumulative population impacts
- The influence of variables such as weather, lighting, turbine height, turbine rotation speed
- Effective mitigation measures and methods, both onsite and offsite

## Perhaps the Offshore siting challenges will be quite similar?





## Wind and Wildlife: Wind Turbine Bird Fatalities



74%

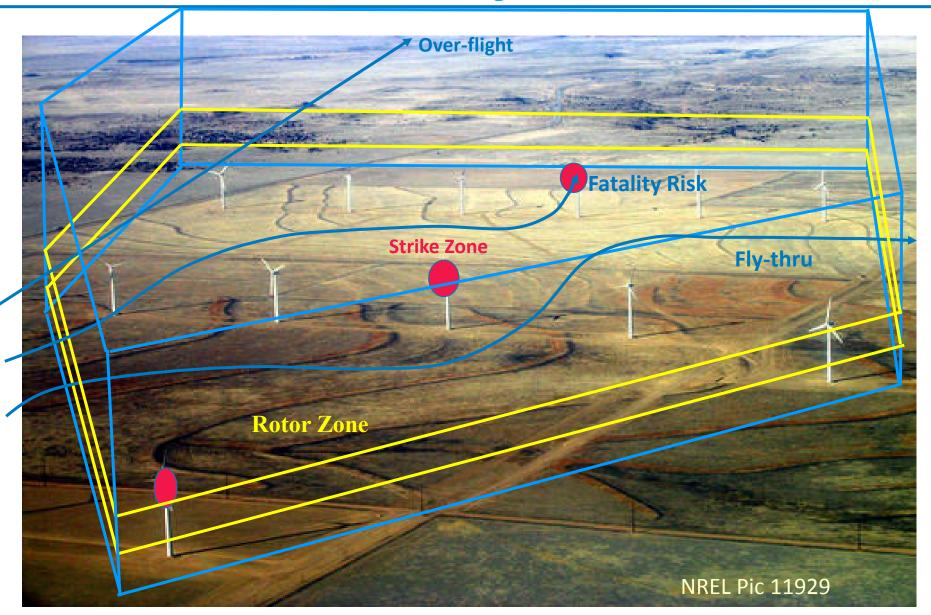
Proportion of fatalities at sites reporting fatalities by species, summarized for all regions where studies have been conducted (Pacific Northwest, Mid-West, Rocky Mountains, and East).

Source: https://www.nationalwind.org/assets/research\_meetings/Research\_Meeting\_VII\_Erickson.pdf Erickson, Strickland, Young, Johnson, Western EcoSystems Technology, Inc.

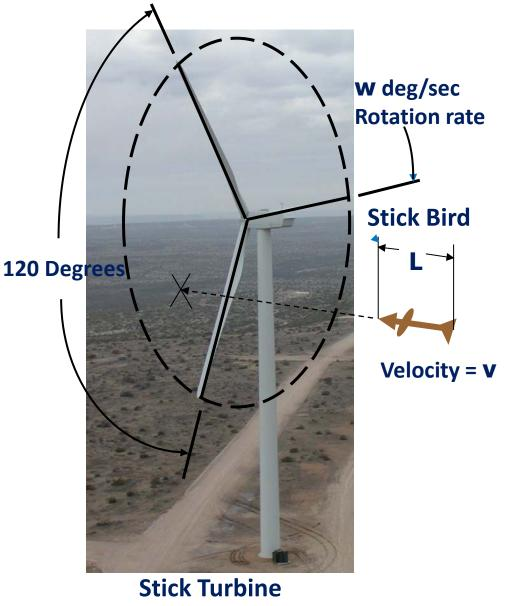
NATIONAL RENEWABLE ENERGY LABORATORY

# Visualization of Avian Interaction Zones

Windfarm Flight Zone



## **Avian Impact Probability: Stick Collision Model**



Bird passage time through the rotor: t<sub>p</sub>=L/V= Length speed ratio (sec) **Blocked Sector of Turbine Rotor:**  $\mathbf{B} = \mathbf{t}_{\mathbf{p}} \mathbf{w}$ (deq) **Probability of collision:**  $P_c = Blocked Area/Disk Area$ **P<sub>c</sub> = 3B/(360**deq) **P**<sub>c</sub> =3(L/V){w(deg/sec)/360deg} To account for avoidance add a factor A : P<sub>c</sub> =3 A (L/V){w(deg/sec)/360deg} <1 for avoidance where  $A = \{1 \text{ for no behavior} \}$ 

>1 for attraction

## **Avian Strike Probability Versus Turbine Size**

### **Altamont Scale**



**15 Meter Diameter and 100 kW PhotoCredit: Robert Thresher, NREL** 

### **Next Generation Scale**



Clipper 2.5MW wind turbine. 93 Meter Diameter Photo Credit: Alan Laxson, NREL

# **Candidate Avian Risk Metrics**

Hypothesis: "Mortality risk increases with flight time in the rotor zone (yellow zone), if the turbine is operating"

• A Candidate Post-construction Fatality Metric:

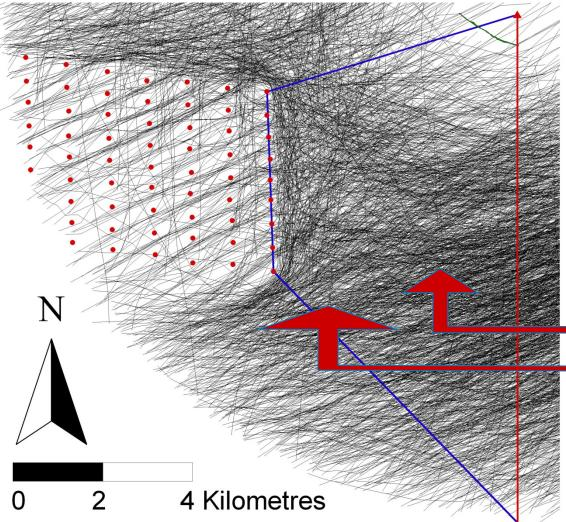
Species Risk = Fatalities/(Swept Area x Turbine Operation Hours)

• A Candidate Preconstruction Relative Risk Metric:

Species Relative Risk = (Flight Hours in Rotor Zone with Wind in Operating Range)/(Plant Swept Area x Hours with Wind in Operating Range)

# **Avoidance Behavior is Significant**


### Radar Tracks of Migrating Birds through Nysted Offshore Windfarm for Operation in 2003



Source: The Danish Offshore Wind Farm Demonstration Project: Horns Rev and Nysted Offshore Wind Farm. Environmental Impact Assessment and Monitoring. Review Report 2003.

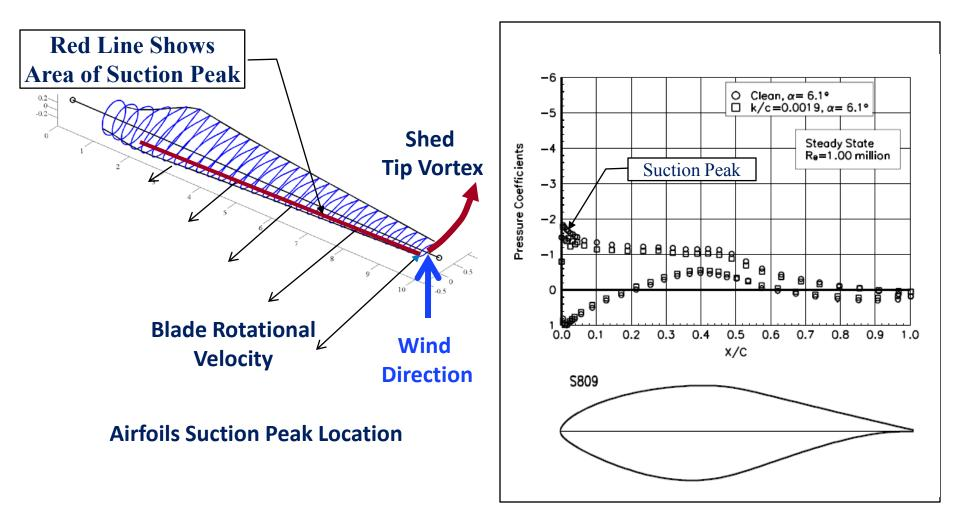
Response distance: day = c. 3000mnight = c. 1000m

# **Bats and Wind Energy Cooperative Studies**




Infrared Image of a Bat Flying Through a Wind Turbine Rotor Source: J. Horn, E. Arnett, T. Kunz. Behavioral Responses to Bats at Operating Wind Turbines. Journal of Wildlife Management 72(1):123-132; 2008 Video by Jason Horn, Boston University

## Bat Barotrauma (hypothesis) - Low Pressure Trauma: Do the low pressure areas near wind turbine blades kill bats?

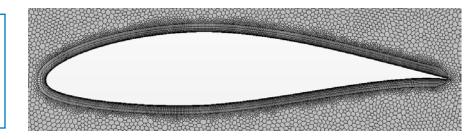


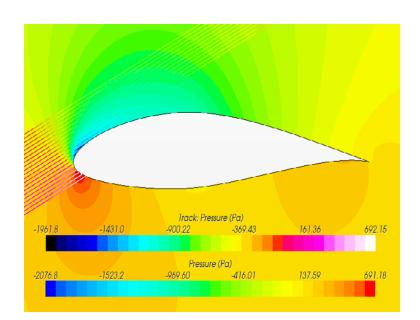
The Pressure Distribution on an Airfoil

## Preliminary results from a 2-D CFD simulation of a bat flying through a wind turbine rotor

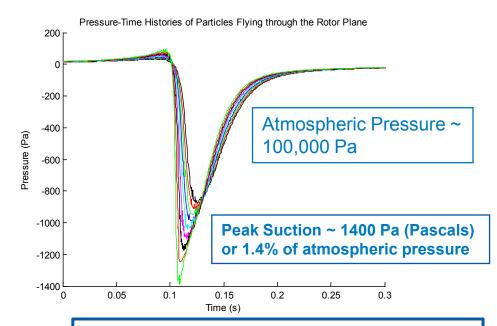


On left, c-shaped mesh with refined mesh for inflow and wake regions and, on right, refined mesh around the airfoil





Pressure field and Lagrangian particle tracks representing possible bat flight paths.



# **Conclusion: Barotrauma probably not a significant contributor to bat fatalities.**

Source: Houck, Lawson & Thresher NREL Internal Project

http://nationalwind.org/research/meetings/research-meeting-ix/

# **Some Operational Mitigation Study Results**

**Hypothesis:** Increasing the turbine start-up wind speed (when the rotor turns) should reduce bat fatalities, because most bat species don't like to fly at wind speeds above about 6 m/s. The Table below shows some study results:

Study Area Location	Study Area Acronym	Mean Fatality Reduction (%)	Lost production	Literature Citation
<u>Canada</u> Summerview, Alberta	SVAB	57% (4.0 m/s), 60% (5.5 m/s)	~\$3,000-4,000 Canadian, but turbines were curtailed 24 hours and only projected for study period	Baerwald 2008; Baerwald et al. 2009
Wolfe Island, Ontario	WIWF	60% (5.5 m/s) 4.8 (4.5 m/s)	n/a	Stantec Consulting, Ltd. 2012
<u>United States</u> Cassleman, Pennsylvania	CWPP	2008: 82% 2009: 72%	0.3% (5.0 m/s) 1% (6.5 m/s)	Arnett et al. 2010; Arnett et al. 2011
		2010: 50% (5.0 m/s) 78% (6.5 m/s)	n/a	
Fowler Ridge, Indiana	FRWF			Good et al. 2010, 2011
		2011 Feathering below 3.5–36.3%, below 4.5–56.7%, below 5.5–73.3	n/a Mit Win	rce: Ed Arnett, et al, "A SYNTHESIS OF OPERATIONA IGATION STUDIES TO REDUCE BAT FATALITIES AT ID ENERGY FACILITIES IN NORTH AMERICA " BWEC ort, March 2013. http://www.batsandwind.org/

Bat Deterrent possibility:

Can we generate a disorienting or uncomfortable airspace around turbines that will deter bats?

# Lab Test Findings and unit evolution:

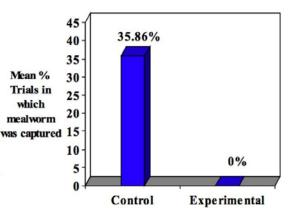
• In the lab: captive bats unable to catch prey with device active



- At ponds in the field: ~90% reduction within 12m of device
- Sustained effect at ponds, i.e., no indication of habituation



Catching Results for Feeding Trials



Source: Spanjer, G. R. 2006. Responses of the big brown bat, Eptesicus fuscus, to a proposed acoustic deterrent device in a lab setting. A report submitted to the Bats and Wind Energy Cooperative and the Maryland Department of Natural Resources. Bat Conservation International. Austin, Texas, USA.



Photo Top Left from Rebecca Patterson, Bat Conservation International, Bottom Left photo from Mark Jensen, Binary Acoustic Technology, Bottom Right photo Joseph M. Szewczak, Humboldt

## Field testing at Iberdrola's Locust Ridge Facility

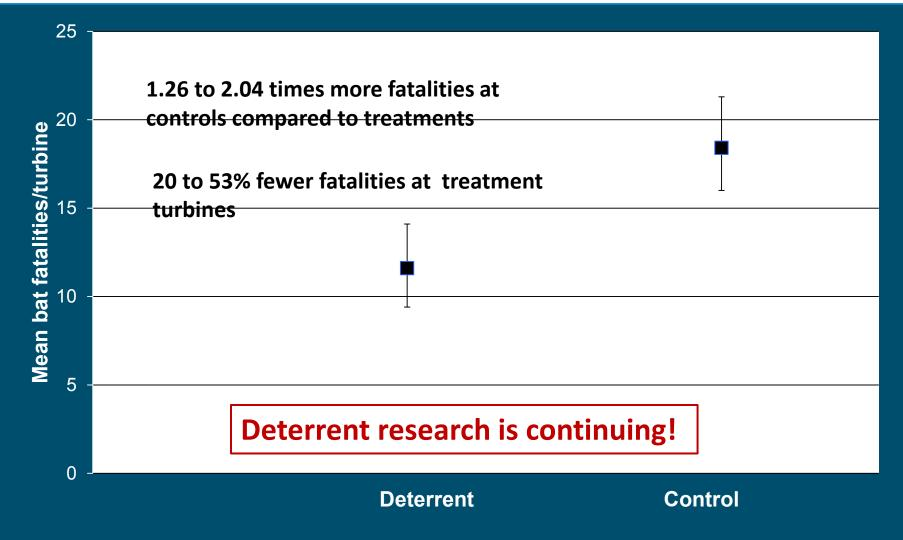
### **PA, Summer 2009**





Photo source: BWEC

# **Sample of Deterrent Results from 2009**



Source : Arnett EB, Hein CD, Schirmacher MR, Huso MMP, Szewczak JM (2013) Evaluating the Effectiveness of an Ultrasonic Acoustic Deterrent for Reducing Bat Fatalities at Wind Turbines. PLoS ONE 8(6): e65794. doi:10.1371/journal.pone.0065794

## The USFWS Terrestrial Wind Energy Wildlife Guidelines: The Results of Federal Advisory Committee Collaboration

#### U.S. Fish & Wildlife Service

U.S. Fish and Wildlife Service Land-Based Wind Energy Guidelines



### Released March 2012

## A Tiered Approach :

- Tier 1 Preliminary site evaluation (landscape-scale screening of possible project sites)
- Tier 2 Site characterization (broad characterization of one or more potential project sites)
- Tier 3 Field studies to document site wildlife and habitat and predict project impacts
- Tier 4 Post-construction studies to estimate impacts
- Tier 5 Other postconstruction studies and research

# **USFWS Eagle Guidance**

#### EXECUTIVE SUMMARY

#### U.S. Fish and Wildlife Service

Eagle Conservation Plan Guidance Module 1 – Land-based Wind Energy Version 2



U.S. Fish and Wildlife Service Division of Migratory Bird Management



#### 1. Overview

Of all America's wildlife, eagles hold perhaps the most revered place in our national history and culture. The United States has long imposed special protections for its bald and golden eagle populations. Now, as the nation seeks to increase its production of domestic energy, wind energy developers and wildlife agencies have recognized a need for specific guidance to help make wind energy facilities compatible with eagle conservation and the laws and regulations that protect eagles.

To meet this need, the U.S. Fish and Wildlife Service (Service) has developed the Eagle Conservation Plan Guidance (ECPG). This document provides specific in-depth guidance for conserving bald and golden eagles in the course of siting, constructing, and operating wind energy facilities. The ECPG guidance supplements the Service's Land-Based Wind Energy Guidelines (WEG). WEG provides a broad overview of wildlife considerations for siting and operating wind energy facilities, but does not address the in-depth guidance needed for the specific legal protections afforded to bald and golden eagles. The ECPG fills this gap.

Like the WEG, the ECPG calls for wind project developers to take a staged approach to siting new projects. Both call for preliminary landscape-level assessments to assess potential wildlife interactions and proceed to site-specific surveys and risk assessments prior to construction. They also call for monitoring project operations and reporting eagle fatalities to the Service and state and tribal wildlife agencies.

Compliance with the ECPG is voluntary, but the Service believes that following the guidance will help project operators in complying with regulatory requirements and avoiding the unintentional "take" of eagles at wind energy facilities, and will also assist the wind energy industry in providing the biological data needed to support permit applications for facilities that may pose a risk to eagles.


#### Key Point: An incidental take permit is required of wind facilities under this Guidance

http://www.fws.gov/windenergy/PDF/Eagle%20Conservation%20Plan%20Guidance-Module%201.pdf

## A Guide to Studying Wind and Wildlife Interactions: A Product of Collaboration with Stakeholders

This resource document of the Wildlife Workgroup is intended as a guide to persons involved in designing, conducting, or requiring wind energy/wildlife interaction studies.

The document follows a general framework for progressing through the decision process for a proposed wind project and a guide to methods and metrics for use in the necessary studies. The guide is relevant to the study of any wildlife species, although the focus is on birds and bats.



### http://www.nationalwind.org//publications/comprehensiveguide.aspx

## **Research Collaborations with Stakeholders**



As concerns about climate change and increasing costs and long-term environmental impacts from the use of fossil fuels have heightened, wind has become an increasingly important sector of the energy industry. Windgenerated electricity is renewable and generally considered environmentally clean. However, the direct and indirect local impacts of wind facilities on wildlife continue to be an issue and widespread instances of fatality of birds and bats have been reported.

Unexpectedly high numbers of bat fatalities reported at wind energy sites, especially those on ridge tops in the eastern United States, have heightened the urgency to understand problems and find solutions.

The Bats and Wind Energy Cooperative (BWEC) was formed in 2003 by Bat Conservation International (BCI), the US Fish and Wildlife Service, the American Wind Energy Association (AWEA), and the National Renewable Energy Laboratory of the US Department of Energy (NREL). In addition to the founding organizations, BWEC also is funded by a diversity of partners.

### http://www.batsandwind.org/index.php



BCI Founder and President Merlin Tuttle and Jessica Kerns, University of Maryland, inspect bats killed at wind turbines (photo by Merlin Tuttle, BCI.)

### Research Collaborations with Stakeholders: The Landscape Assessment Tool (LAT)



#### Seeing the Big Picture

Wind energy siting decisions require complex information that can overwhelm the decision-making process. Computerized tools are being developed that collate, overlay, and display a wide variety of information in visual, map-based form. These tools provide information that is widely applicable to landscape-level and regional assessment, allowing wind energy developers and advocates to anticipate potential environmental risks earlier in the wind siting planning process.

AWWI has developed one such resource, the Landscape Assessment Tool (LAT), with The Nature Conservancy and with input from industry and environmental partners.

The LAT is accessible online. It is important to remember that it is a general screening tool using publicly available data to provide up-to-date information about the environmental characteristics and important landscape-level wildlife values of a geographic area. "Landscape-level" means that the LAT is not designed for and cannot be used for project-specific siting evaluation, which requires much more localized and detailed information.

The LAT is most useful in offering early guidance about possible sensitivity of a site within a larger landscape context, and in identifying sensitive wildlife habitat and areas likely to have low wildlife risk. It can also be useful in the development of conservation plans, monitoring plans, and mitigation strategies.

At present, the LAT's data, because it is gathered from a wide variety of sources originally compiled for different purposes, is limited by a high degree of variation in its accuracy and scale. As new data and sources become available, we continue to improve the accuracy and functionality of the LAT.

We invite you to view and use the LAT and welcome your input and reactions. A fact sheet on AWWI's

#### Partner Login:



Remember Me | Forgot Password?

#### Wind-Wildlife Updates

#### Posted June 17, 2013

AWWI Releases new Issue Brief on eagle protection: AWWI is releasing a new Issue Brief on Eagle Conservation,... Read more

#### Posted June 10, 2013

FWS Wind Energy Guidelines Training Broadcast: Dr. Taber Allison, AWWI's Director of Research and... Read more

#### Posted May 06, 2013

AWWI's Research Info System Enters Phase Two: Centralized database will securely collect and analyze decades of... Read more

http://www.augui.arg/initiatives/landes

### http://www.awwi.org/initiatives/landscape.aspx

## **Recommended Ocean Wildlife Research Approach**

- Collaborative approach involving the key stakeholders
- Quantitative science-based methods with independent science panel oversight
- Define metrics for impacts and their significance
- Baseline studies to measure and prioritize actual impacts to wildlife species and habitats
- Utilize both biological and device engineering capabilities to develop mitigation solutions
- Support and fund field testing of mitigation options
- Leveraging land-based experience to emerging offshore projects

# **Questions?**



NREL Pics #24481

## Robert Thresher, NREL Research Fellow <u>Robert.Thresher@nrel.gov</u>

NATIONAL RENEWABLE ENERGY LABORATORY