# GOM-SCHEMA Project: Deepwater Shipwreck 3D Data Acquisition and Archaeological Analyses

Robert A. Church

Marine Archaeologist
Oceaneering International, Inc.





#### **GOM-SCHEMA Project: Shipwrecks**

In the Impact Zone

German U-boat, U-166 (Steel)

Mica Wreck (Wood)

Near the Impact Zone

Steam Yacht, Anona (Steel)

Viosca Knoll Wreck (Wood)

Outside the Impact Zone


Tanker, Halo (Steel)

**Ewing Bank Wreck (Wood)** 

### Archaeological Project Objectives

- > 3-D Data of the Wrecks (Acoustic or Optical)
- Comparative Analyze
- > Identify Changes in Site Stability and Degradation
- Update Archaeological Site Plans
- Producing / Updating Photo Mosaics

#### 2012-2013 AUV



### 2013-2014 AUV Surveys

- \* EM 2040 Multibeam Bathymetry System (10 to 20cm Resolution)
- ❖ 3D Scanning Laser (5mm Resolution)
- And Other Sensors

Subbottom Profiler


Side Scan Sonar

Camera

& Others




### Halo



Oil Tanker Sank
May 1942
~150 Meters Deep

### Halo Multibeam

AUV at 20 m Alt. 18 cm Resolution

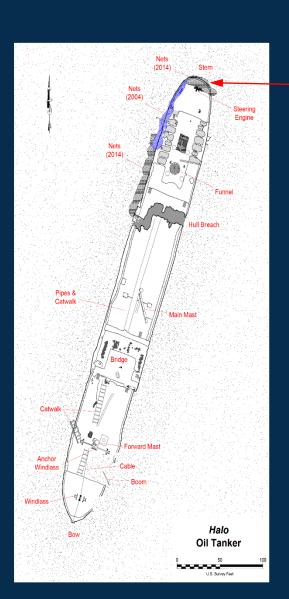


### *Halo*Multibeam

AUV at 20 m Alt. 18 cm Resolution



# Halo Fishing Nets

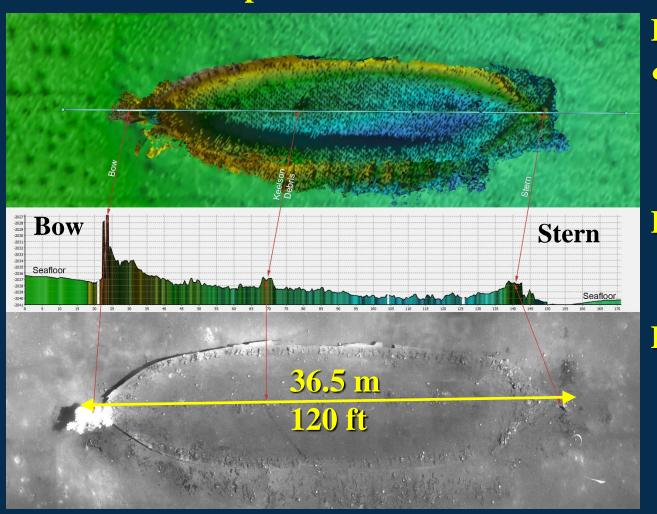


#### Stern



### **Ewing Bank Wreck**

19 Century (Mid to Late) ~600 Meters Deep



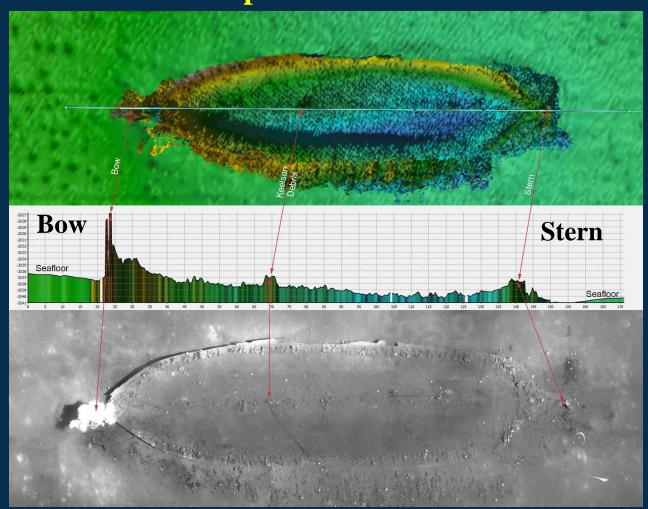
**Bathymetric Laser** & Multibeam

**Profile** 

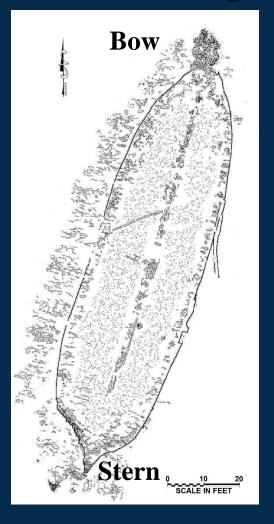
**Photo Mosaic** 

### Ewing Bank Wreck

19th Century (Mid to Late) ~600 Meters deep



North Up Site Drawing




### BlueView 3D Sonar on an ROV In conjunction with AUV Laser Data



C-Surveyor VI AUV

#### Global Explorer ROV



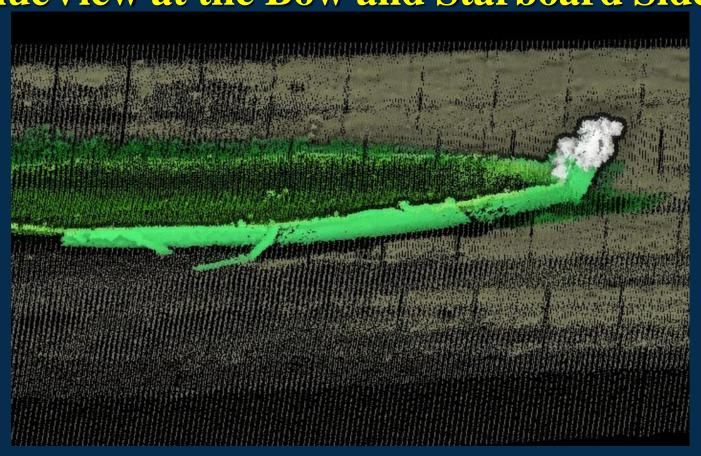


**BlueView 5000** 

### Ewing Bank Wreck Laser & Blue View Sonar





# Ewing Bank Wreck Laser & BlueView Sonar BlueView at the Bow and Starboard Side




### Anona










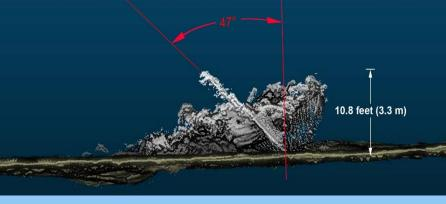


### Viosca Knoll Wreck The Process


Late 19 Century ~600 Meters Deep








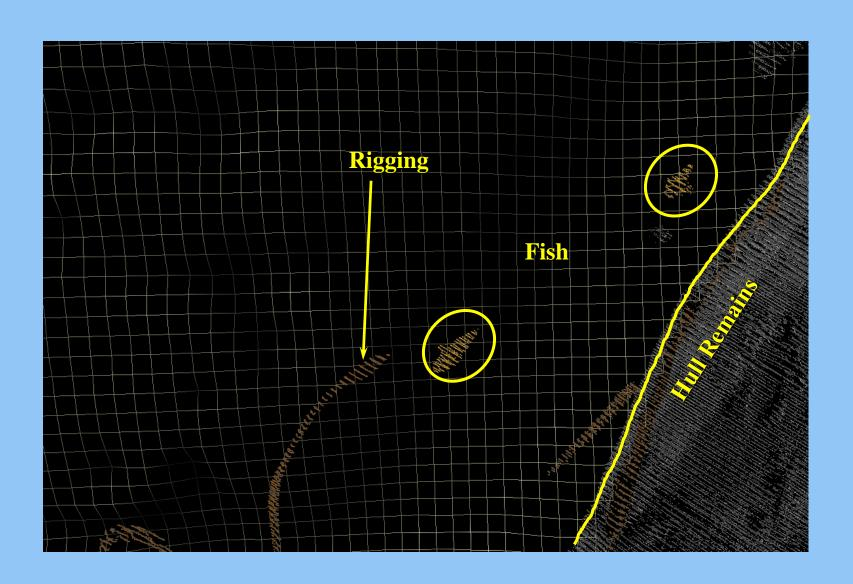
### Viosca Knoll Wreck




### Viosca Knoll Wreck




### Wreck Wreck



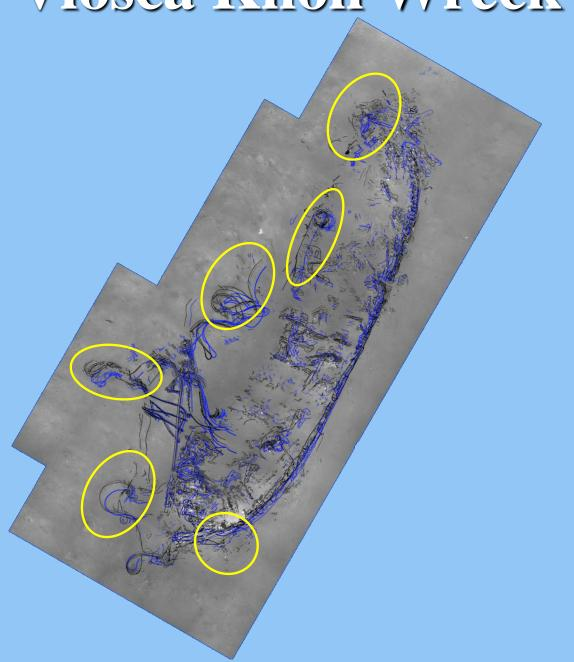
### VK Wreck



### Viosca Knoll Wreck




### Viosca Knoll Wreck






## Mica Wreck AUV Photo Mosaic



### Mica Wreck Comparative Analysis



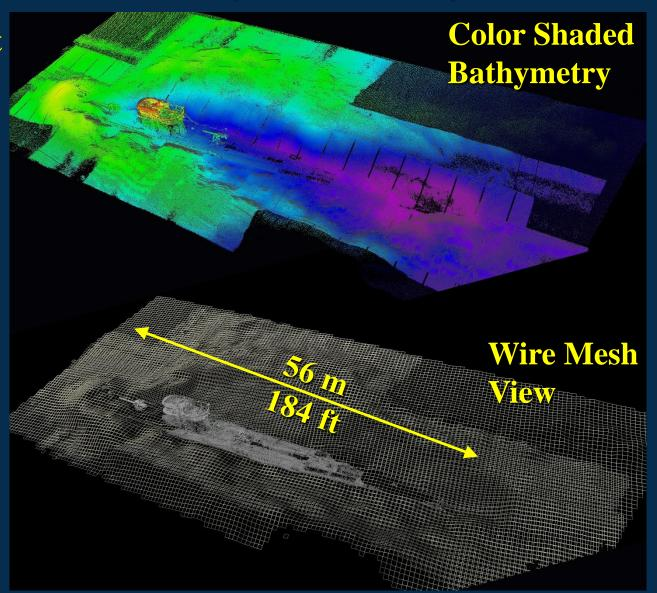
**Sheathing Debris** 

#### **U-166**

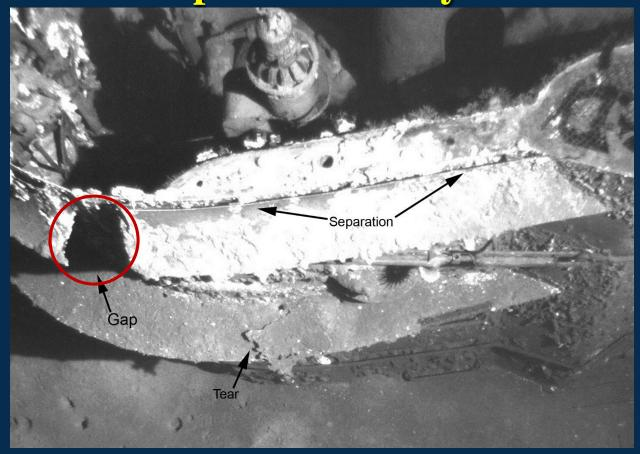
3D Laser Data (5mm Resolution)

German U-boat July 30, 1942 ~1,500 Meters


Total length = 76.8 m




### *U-166*Comparative Analysis





2003-2014: SCHEMA Project Analysis
















### 2003-2014: SCHEMA Project Analysis



