# Leasing Activities Information



## WESTERN GULF OF MEXICO FINAL NOTICE OF SALE 171 AUGUST 26, 1998

UNLEASED SPLIT BLOCKS

<u>AND</u>

UNLEASED ACREAGES OF BLOCKS

WITH ALIQUOTS AND IRREGULAR

PORTIONS UNDER LEASE

For Oil and Gas Leases in the Gulf of Mexico

-MMS-

#### INSTRUCTIONS TO BIDDERS

This package identifies the unleased Federal acreage along the offshore Texas/Federal boundary and unleased acreages of blocks with portions under lease. If a block is bid upon, all unleased acreage within that block must be bid upon.


Lists of available split blocks and blocks with portions under lease appear on pages 2 of 8 and 7 of 8.

Individual block diagrams are arranged northerly to southerly and are in numerical sequence.


Split and irregular blocks leased as a result of the sale will be legally described by using X and Y coordinates. Any specific questions pertaining to the unleased split blocks or those with portions under lease should be referred to Mr. Wallace Williams (504) 736-2772.

### UNLEASED SPLIT BLOCK BOUNDARY BY MAP AREA AND BLOCK NUMBER SEQUENCE


High Island 20 23 31 32 33 53 54 55 63 64 96 97	Matagorda Island 557 558 592 626 658 663 669 690 695 718 719	883 899 904 919 924 939 944 959 964 965 980 985
Galveston 103 145 150 188	Mustang Island 724 744 745 750 751	1001 1006 1007 1022
189 190 214 220 221 245 274 275 280 311	770 775 776 793 798 799 816 821 822 864 880	South Padre Island 1027 1043 1044 1049 1085 1090 1105 1110 1126 1131 1146 1166
335 367 374 400 401 402 409 410 411 448 449 477 479 489		Port Isabel 945 989



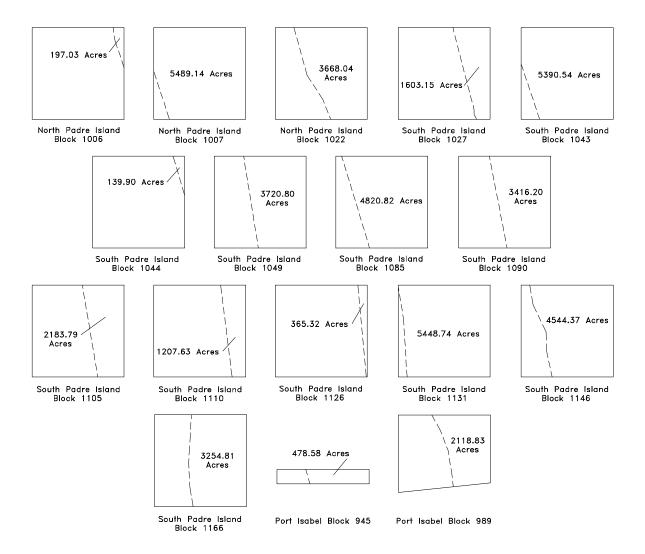
Page 3 of 8



Page 4 of 8



Page 5 of 8



#### UNLEASED ACREAGES OF BLOCKS WITH ALIQUOTS AND IRREGULAR PORTIONS UNDER LEASE

#### High Island

- \* 53 (3076.75 AC.) W1/2; W1/2SE1/4; W1/2NE1/4SE1/4; SE1/4SE1/4 (2520.00 AC.) NW1/4; W1/2SW1/4; W1/2NE1/4SW1/4; 136 N1/2SE1/4SW1/4 (2880.00 AC.) S1/2 138 155 (2880.00 AC.) E1/2E1/2; NE1/4NE1/4NW1/4; SE1/4NE1/4SW1/4;
  - 161 (3690.00 AC.) NE1/4SW1/4SW1/4; S1/2SW1/4SW1/4;

#### Galveston

\*191 (1290.54 AC.) Landward of 8(g) line 295 N1/2NE1/4NE1/4; SE1/4SW1/4NE1/4; (990.00 AC.) 1/2SE1/4NE1/4; E1/2NW1/4SE1/4; NE1/4SE1/4 296 (1260.00 AC.) NW1/4NE1/4NW1/4; NW1/4NW1/4; N1/2SW1/4NW1/4; W1/2SW1/4SW1/4; SE1/4SW1/4SW1/4; S1/2SE1/4SW1/4; S1/2SW1/4SE1/4

SE1/4SW1/4

#### <u>Brazos</u>

W1/2 452 (2880.00 AC.)

#### Matagorda Island

( 978.64 AC.) Landward of 8(g) line (1321.17 AC.) Landward of 8(g) line \*529 \*634 \*688 (2667.72 AC.) Landward of 8(g) line

#### Mustang Island

- A-2 (720.00 AC.) N1/2NW1/4NE1/4; SW1/4NW1/4NE1/4; NE1/4NW1/4; NE1/4SE1/4NW1/4
- \* Blocks with irregular portions under lease. (See page 8)

Any specific questions pertaining to the unleased acreage of blocks with aliquots and irregular portions under lease should be referred to Mr. Wallace Williams (504) 736-2772.

Page 7 of 8

