# Leasing Activities Information



### WESTERN GULF OF MEXICO FINAL NOTICE OF SALE 174 AUGUST 25, 1999

UNLEASED SPLIT BLOCKS

AND

UNLEASED ACREAGES OF BLOCKS

WITH ALIQUOTS AND IRREGULAR

PORTIONS UNDER LEASE

For Oil and Gas Leases in the Gulf of Mexico

-MMS-

#### INSTRUCTIONS TO BIDDERS

This package identifies the unleased Federal acreage along the offshore Texas/Federal boundary and unleased acreages of blocks with portions under lease. If a block is bid upon, all unleased acreage within that block must be bid upon.

Lists of available split blocks and blocks with portions to be lease appear on pages 2 of 8, 7 of 8 and 8 of 8.

Individual block diagrams are arranged northerly to southerly and are in numerical sequence.


Split and irregular blocks leased as a result of the sale will be legally described by using X and Y coordinates. Any specific questions pertaining to the unleased split blocks or those with portions under lease should be referred to Mr. Wallace Williams (504) 736-2772.

Page 1 of 8

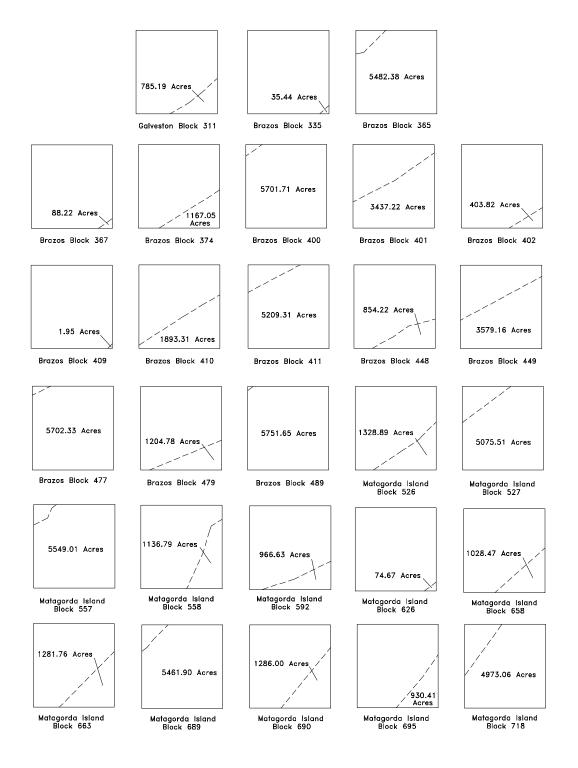
#### UNLEASED SPLIT BLOCK BOUNDARY BY MAP AREA AND BLOCK NUMBER SEQUENCE

High Island 20 23 31 32 33 54 55 63 64 96 97 105 Galveston 103	526 527 557 558 592 626 658 663 663 689 690 695 718 719	North Padre Island 883 899 904 919 924 939 944 959 964 965 980 985 1001 1006 1007
145 150 188 189 214 220 221 245 274 275 280 281 311 Brazos 335 365 365	Mustang Island 724 744 745 750 751 770 775 776 793 798 799 816 821 822 864 880	1007 1022 South Padre Island 1027 1043 1044 1049 1064 1069 1070 1085 1090 1105 1110 1126 1131 1146 1151
374 400 401 402 409 410 411 448 449 477 479 489		1166 Port Isabel 945 989


Page 2 of 8



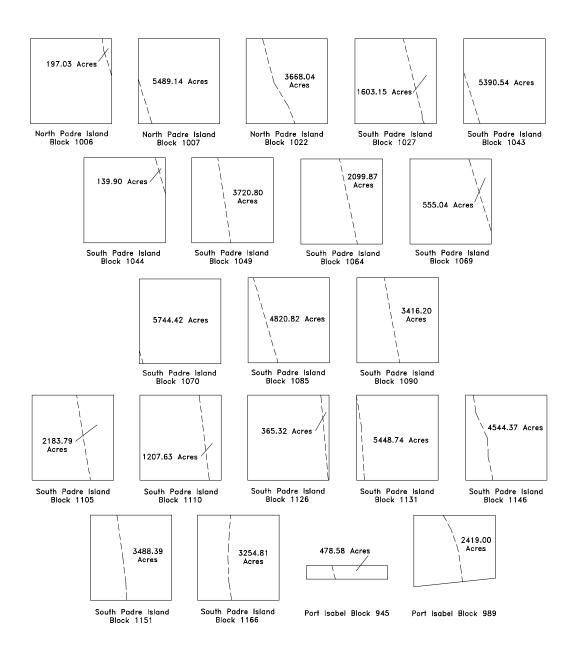
Page 3 of 8



Page 4 of 8



Page 5 of 8





## UNLEASED ACREAGES OF BLOCKS WITH ALIQUOTS AND IRREGULAR PORTIONS UNDER LEASE

#### <u>High Island</u>

136	(2520.00 AC.)	NW1/4; W1/2SW1/4; W1/2NE1/4SW1/4;
		N1/2SE1/4SW1/4
138	(2880.00 AC.)	
155	(2880.00 AC.)	
161	(3690.00 AC.)	E1/2; NE1/4NE1/4NW1/4; SE1/4NE1/4SW1/4;
		NE1/4SW1/4SW1/4; S1/2SW1/4SW1/4;
		SE1/4SW1/4

#### <u>Galveston</u>

288 (2970.00 AC.) N1/2N1/2NE1/4; SW1/4NW1/4	4NEL/4;
NW1/4; W1/2SW1/4; W1/2E1,	/2SW1/4
289 (3150.00 AC.) NE1/4; N1/2N1/2NW1/4;	
SE1/4NW1/4NW1/4; S1/2NE1,	
NE1/4SW1/4NW1/4; N1/2SE1,	/4NW1/4;
SE1/4SE1/4NW1/4; E1/2SE1,	/4
295 ( 990.00 AC.) N1/2NE1/4NE1/4; SE1/4SW1	/4NE1/4;
1/2SE1/4NE1/4; E1/2NW1/4	
NE1/4SE1/4	
296 (1260.00 AC.) NW1/4NE1/4NW1/4; NW1/4NW1	1/4;
N1/2SW1/4NW1/4; W1/2SW1/4	4SW1/4;
SE1/4SW1/4SW1/4; S1/2SE1	
S1/2SW1/4SE1/4	,

#### <u>Brazos</u>

452 (2880.00 AC.) W1/2

#### Matagorda Island

*529	( 978.64 AC.	. )	Landward	of	8(g)	line
*634	(1321.17 AC.	.)	Landward	of	8(g)	line
*688	(2667.72 AC.	. )	Landward	of	8(g)	line

#### Mustang Island

A-2 ( 720.00 AC.) N1/2NW1/4NE1/4; SW1/4NW1/4NE1/4; NE1/4NW1/4; NE1/4SE1/4NW1/4

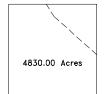
\* Blocks with irregular portions under lease. (See page 8)




Matagorda Island Block 529 Matagorda Island Block 634 Matagorda Island Block 688

### UNLEASED AVAILABLE ACREAGES OF BLOCKS PARTIALLY WITHIN THE FLOWER GARDEN BANKS NATIONAL MARINE SANCTUARY

High Island East Addition South Extension		
A-401 (4830.00 AC.)	Outside the Flower Garden Banks National Marine Sanctuary. (West Flower Garden Bank)	
High Island South Addition		
A-513 (5490.00 AC.)	Outside the Flower Garden Banks National Marine Sanctuary. (Stetson Bank)	
Garden Banks		
135 (4264.75 AC.)	Outside the Flower Garden Banks National Marine Sanctuary. (West Flower Garden Bank)	



High Island East Addition South Extention Block A-401



4264.75 Acres

High Island South Addition Block A—513

Garden Banks Block 135

#### Page 8 of 8