# Leasing Activities Information

MMS

U.S. Department of the Interior Minerals Management Service Gulf of Mexico OCS Region

# CENTRAL GULF OF MEXICO LEASE SALE 175 MARCH 15, 2000

UNLEASED SPLIT BLOCKS

AND

UNLEASED ACREAGE OF BLOCKS

WITH ALIQUOTS AND IRREGULAR

PORTIONS UNDER LEASE

For Oil and Gas Leases in the Gulf of Mexico

-MMS-

This package identifies the unleased Federal acreage along the offshore Louisiana, Mississippi, and Alabama/Federal boundary (split blocks) and unleased acreage of blocks with portions under lease. If a block is bid upon, all unleased acreage within that block must be bid upon.

Method of bidding - As described in the final Notice of Lease Sale 175.

Lists of available split blocks and blocks with portions under lease appear on pages 2 of 8 and 7 of 8.

Individual block diagrams are arranged in numerical sequence.

Split and irregular blocks leased as a result of the sale will be legally described by using X and Y coordinates. Any specific questions pertaining to the unleased split blocks or those with portions under lease should be referred to Mr. Wallace Williams (504) 736-2772.

Page 1 of 8


SPLIT BLOCKS LIST BY MAP AREA AND BLOCK NUMBER SEQUENCE FOR SALE 175

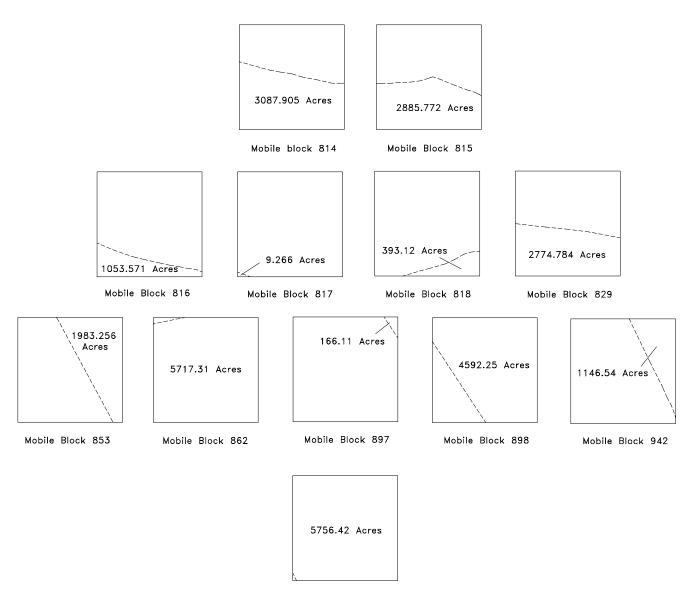
Sabine Pass	South Timbalier	South Pass South & East
5	9	Addition
5	16	Addicion
Martha Gamanaa	17	<i>c c</i>
West Cameron	18	66
	20	
18	20	Main Pass
19	Deer Menschand	
29	Bay Marchand	б
30		7
31	4	17
	5	18
East Cameron		44
	South Pelto	55
3		
10	3	Breton Sound
16		brecon sound
17	Grand Isle	24
22		
22	15	25
· · · · · · · · · · · · · · · · · · ·	25	39
Vermilion	25	40
	West Delte	42
20	West Delta	43
28	1.0	44
	18	
Eugene Island	19	Chandelier
-	20	
9	25	1
11	36	
12	56	3 5 8
12-A	81	8
18		15
19	South Pass	16
		ΞŪ
21	17	Nabila
34	18	Mobile
35	19	014
	32	814
Ship Shoal		815
	34	816
2	35	817
8	38	818
9	39	829
10	42	853
13	43	862
14	57	897
16		898
		942
24		943
25		243
62		

Note: Diagrams are in numerical order.









Mobile Block 943

#### ACREAGE OF BLOCKS WITH ALIQUOTS AND IRREGULAR PORTIONS UNDER LEASE

#### West Cameron

*18	( 482.08	Ac.)
47	(3750.00	Ac.)
56	(2500.00	Ac.)
111	(3750.00	Ac.)
192	(2500.00	Ac.)

#### East Cameron

```
204 (3750.00 Ac.)
```

#### Vermilion

39 (2500.000 Ac.) 217 (3437.500 Ac.) 218 (4140.625 Ac.)

#### South Marsh Island

North Addition \*221 ( 44.64 Ac.) \*234 (1756.63 Ac.) \*241 ( 619.64 Ac.)

#### Eugene Island

93 (2500.00 Ac.) 253 ( 156.25 Ac.)

#### Eugene Island

South Addition

301 (2500.00 Ac) 307 (2500.00 Ac)

Ship	Shoal	
*13	(4357.82	Ac.)
*14	(3237.47	Ac.)
*25	(3173.27	Ac.)
71	(2500.00	Ac.)
87	(2500.00	Ac.)
120	(2500.00	Ac.)
225	(2500.00	Ac.)

Ship Shoal South Addition 291 (1250.00 Ac.)

**South Timbalier** 188 (3750.00 Ac.)

#### Grand Isle

21 (1794.000 Ac.) 44 (2500.000 Ac.) 49 (2269.945 Ac.) 52 (2500.000 Ac.)

West Delta 28 (1250.00 Ac.)

#### West Delta

**South Addition** 111 (3749.977 Ac.)

# South Pass \*17 (425.96 Ac.) \*52 (533.23 Ac.) \*57 (877.84 Ac.)

# South Pass South & East Addition

\*66 (566.678 Ac.)

#### Main Pass

\* 7 (1127.860 Ac.)
 18 (2485.420 Ac.)
\*44 (2708.310 Ac.)
 58 (2497.275 Ac.)
 106 (2731.390 Ac.)
 127 (2497.275 Ac.)
\*152 ( 22.470 Ac.)

# Breton Sound

54 (4448.27 Ac.)

#### Mobile

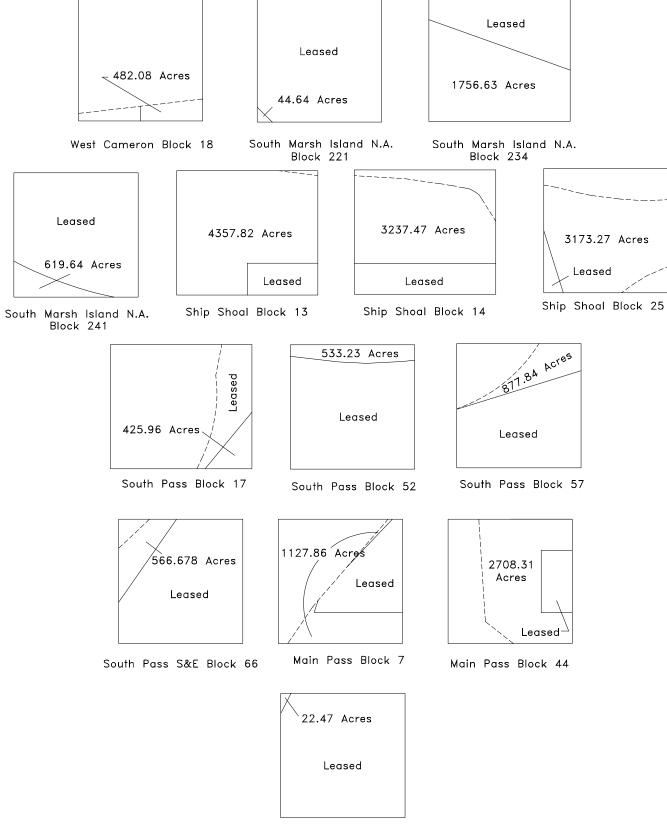
911 (2880.00 Ac.)

# Mississippi Canyon

128 (4320.00 Ac.)

\* Blocks with irregular portions under lease (See page 8).

Page 7 of 8



Main Pass Block 152