

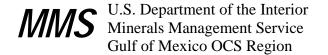
# **Leasing Activities Information**

### CENTRAL GULF OF MEXICO LEASE SALE 182 March 20, 2002

## UNLEASED SPLIT BLOCKS and AVAILABLE UNLEASED ACREAGE OF BLOCKS WITH ALIQUOTS AND IRREGULAR PORTIONS UNDER LEASE OR DEFERRED

For Oil and Gas Leases in the Gulf of Mexico

-MMS-



CENTRAL GULF OF MEXICO LEASE SALE 182 March 20, 2002

#### UNLEASED SPLIT BLOCKS and AVAILABLE UNLEASED ACREAGE OF BLOCKS WITH ALIQUOTS AND IRREGULAR PORTIONS UNDER LEASE OR DEFERRED


#### INSTRUCTION TO BIDDERS


This package identifies the unleased Federal acreage along the offshore Louisiana, Mississippi, and Alabama Federal boundary and available unleased acreages of blocks with portions under lease or deferred. If a block is bid upon, all available unleased acreage within that block must be bid upon.


Method of bidding – As described in the final Notice of Lease Sale 182.

Split and irregular blocks leased as a result of the sale will be legally described by using X and Y coordinates. Any specific questions pertaining to the unleased split blocks, or those with portions under lease, should be referred to Charles Hill (504) 736-2795.


MAP NUMBER/ MAP AREA	BLOCK	MAP NUMBER/ MAP AREA	BLOCK	MAP NUMBER/ MAP AREA	BLOCK
LA1	21	LA5	2	LA10	6
West Cameron	25	Ship Shoal	8	Main Pass	17
	26		9		55
	27		10		58
	29		13		100
	30		14		127
	31		16		152
	31		24		132
LA2	3		25	LA10B	24
East Cameron	9		71		39
East Cameron	10		87	Breton Sound	42
			94		
	14				43
	16		117		44
	17		118		
	20		120	LA11	1
	22			Chandeleur	3
	37	LA5A	291		5
	160	South			8
	195	Ship Shoal			15
	204				16
		LA6	9		27
LA3	15	South	27		
Vermilion	17	Timbalier	28	LA12	5
VCIMIIIIOII	18	TIMBATICI	20	Sabine Pass	3
	19	LA6C	5	babilic rass	
	20		5	NG16 07	177
		Bay Marchand		NG16-07	177
	29		1.5	Lund South	178
	36	LA7	15		179
	179	Grand Isle	25		180
	217		29		181
	218		49		182
	226				183
		LA8	16		184
LA3D	221	West Delta	18		185
South Marsh	230		19		186
Island North	241		20		187
			25		188
			36		232
LA4	9		56		233
Eugene Island	10		68		234
	11		81		235
	12		01		236
	12A	LA8A	111		237
	18				238
		West Delta			
	21	South			239
	22	0	1.0		240
	25	LA9	17		241
	35	South Pass	29		242
	37		35		243
	64		36		244
	93		39		245
			52		246
LA4A	287		57		247
Eugene	301				248
Island South		LA9A	66		249
		South Pass S&E			293
					294
					295
	l I		l I		











Page 7 of 15

















Page 14 of 15

