

Leasing Activities Information


CENTRAL PLANNING AREA LEASE SALE 208 March 18, 2009

UNLEASED SPLIT BLOCKS and AVAILABLE UNLEASED ACREAGE OF BLOCKS WITH ALIQUOTS AND IRREGULAR PORTIONS UNDER LEASE OR DEFERRED

For Oil and Gas Leases in the Gulf of Mexico



NOTE: This revised report of January 22, 2009 replaces the original publication of January 13, 2009. West Delta Block 50 has been removed from the "UNLEASED SPLIT BLOCKS and AVAILABLE UNLEASED ACREAGE OF BLOCKS WITH ALIQUOTS AND IRREGULAR PORTIONS UNDER LEASE OR DEFERRED", and will NOT be offered in this lease sale.



CENTRAL PLANNING AREA LEASE SALE 208 March 18, 2009

UNLEASED SPLIT BLOCKS and AVAILABLE UNLEASED ACREAGE OF BLOCKS WITH ALIQUOTS AND IRREGULAR PORTIONS UNDER LEASE OR DEFERRED

INSTRUCTION TO BIDDERS

This package identifies the unleased Federal acreage along the offshore Louisiana, Mississippi, and Alabama Federal boundary and available unleased acreages of blocks with portions under lease or deferred. If a block is bid upon, all available unleased acreage within that block must be bid upon.

Method of bidding – As described in the Final Notice of Lease Sale 208.

Split and irregular blocks leased as a result of the sale will be legally described by using X and Y coordinates. Any specific questions pertaining to the unleased split blocks, or those with portions under lease, should be referred to Ms. Pat Bryars (504) 736-2763.

Blocks list by map area and block number sequence

LA1 West Cameron	LA4 Eugene Island (continued)	LA7 Grand Isle
23	25	15
24	35	25
26	37	44
29	64	52
30	90	82
31	93	
56	116	LA8 West Delta
68	214	
111	253	16
192		17
	LA5 Ship Shoal	19
LA2 East Cameron	T a sa	20
	2	21
3	8	25
8	9	37
9	10	56
10	16	57
16	24	81
17	26	
20	49	LA8A West Delta South
21	117	Eriori West Deita South
22	118	111
160	225	112
194	223	112
		LA9 South Pass
LA3 Vermilion	LA5A Ship Shoal South	1-
		17
11	291	29
12		29 31
12 15	291 LA6 South Timbalier	29 31 35
12 15 27	LA6 South Timbalier	29 31 35 36
12 15 27 28	LA6 South Timbalier	29 31 35 36 37
12 15 27 28 34	LA6 South Timbalier 9 10	29 31 35 36 37 39
12 15 27 28 34 46	LA6 South Timbalier 9 10 16	29 31 35 36 37 39 42
12 15 27 28 34 46 57	LA6 South Timbalier 9 10 16 17	29 31 35 36 37 39
12 15 27 28 34 46	LA6 South Timbalier 9 10 16 17 18	29 31 35 36 37 39 42 57
12 15 27 28 34 46 57 217	LA6 South Timbalier 9 10 16 17 18 19	29 31 35 36 37 39 42
12 15 27 28 34 46 57	LA6 South Timbalier 9 10 16 17 18 19 20	29 31 35 36 37 39 42 57 LA9A South Pass S&E
12 15 27 28 34 46 57 217 LA3D South Marsh Island North	LA6 South Timbalier 9 10 16 17 18 19 20 22	29 31 35 36 37 39 42 57 LA9A South Pass S&E
12 15 27 28 34 46 57 217 LA3D South Marsh Island North	LA6 South Timbalier 9 10 16 17 18 19 20 22 28	29 31 35 36 37 39 42 57 LA9A South Pass S&E
12 15 27 28 34 46 57 217 LA3D South Marsh Island North	LA6 South Timbalier 9 10 16 17 18 19 20 22	29 31 35 36 37 39 42 57 LA9A South Pass S&E 66 78
12 15 27 28 34 46 57 217 LA3D South Marsh Island North 221 241 252	LA6 South Timbalier 9 10 16 17 18 19 20 22 28 86	29 31 35 36 37 39 42 57 LA9A South Pass S&E
12 15 27 28 34 46 57 217 LA3D South Marsh Island North	LA6 South Timbalier 9 10 16 17 18 19 20 22 28	29 31 35 36 37 39 42 57 LA9A South Pass S&E 66 78 LA10 Main Pass
12 15 27 28 34 46 57 217 LA3D South Marsh Island North 221 241 252 253	LA6 South Timbalier 9 10 16 17 18 19 20 22 28 86 LA6B South Pelto	29 31 35 36 37 39 42 57 LA9A South Pass S&E 66 78 LA10 Main Pass
12 15 27 28 34 46 57 217 LA3D South Marsh Island North 221 241 252 253 LA4 Eugene Island	LA6 South Timbalier 9 10 16 17 18 19 20 22 28 86	29 31 35 36 37 39 42 57 LA9A South Pass S&E 66 78 LA10 Main Pass 6 17
12 15 27 28 34 46 57 217 LA3D South Marsh Island North 221 241 252 253 LA4 Eugene Island 9	9 10 16 17 18 19 20 22 28 86 LA6B South Pelto	29 31 35 36 37 39 42 57 LA9A South Pass S&E 66 78 LA10 Main Pass 6 17 18
12 15 27 28 34 46 57 217 LA3D South Marsh Island North 221 241 252 253 LA4 Eugene Island 9 12	LA6 South Timbalier 9 10 16 17 18 19 20 22 28 86 LA6B South Pelto	29 31 35 36 37 39 42 57 LA9A South Pass S&E 66 78 LA10 Main Pass 6 17 18 43
12 15 27 28 34 46 57 217 LA3D South Marsh Island North 221 241 252 253 LA4 Eugene Island 9 12 12A	9 10 16 17 18 19 20 22 28 86 LA6B South Pelto 19 LA6C Bay Marchand	29 31 35 36 37 39 42 57 LA9A South Pass S&E 66 78 LA10 Main Pass 6 17 18 43 44
12 15 27 28 34 46 57 217 LA3D South Marsh Island North 221 241 252 253 LA4 Eugene Island 9 12	9 10 16 17 18 19 20 22 28 86 LA6B South Pelto 19 LA6C Bay Marchand	29 31 35 36 37 39 42 57 LA9A South Pass S&E 66 78 LA10 Main Pass 6 17 18 43 44 55
12 15 27 28 34 46 57 217 LA3D South Marsh Island North 221 241 252 253 LA4 Eugene Island 9 12 12A	9 10 16 17 18 19 20 22 28 86 LA6B South Pelto 19 LA6C Bay Marchand	29 31 35 36 37 39 42 57 LA9A South Pass S&E 66 78 LA10 Main Pass 6 17 18 43 44 55 56
12 15 27 28 34 46 57 217 LA3D South Marsh Island North 221 241 252 253 LA4 Eugene Island 9 12 12A	9 10 16 17 18 19 20 22 28 86 LA6B South Pelto 19 LA6C Bay Marchand	29 31 35 36 37 39 42 57 LA9A South Pass S&E 66 78 LA10 Main Pass 6 17 18 43 44 55

Note: West Delta Block 50 was removed and will NOT be offered in this lease sale.

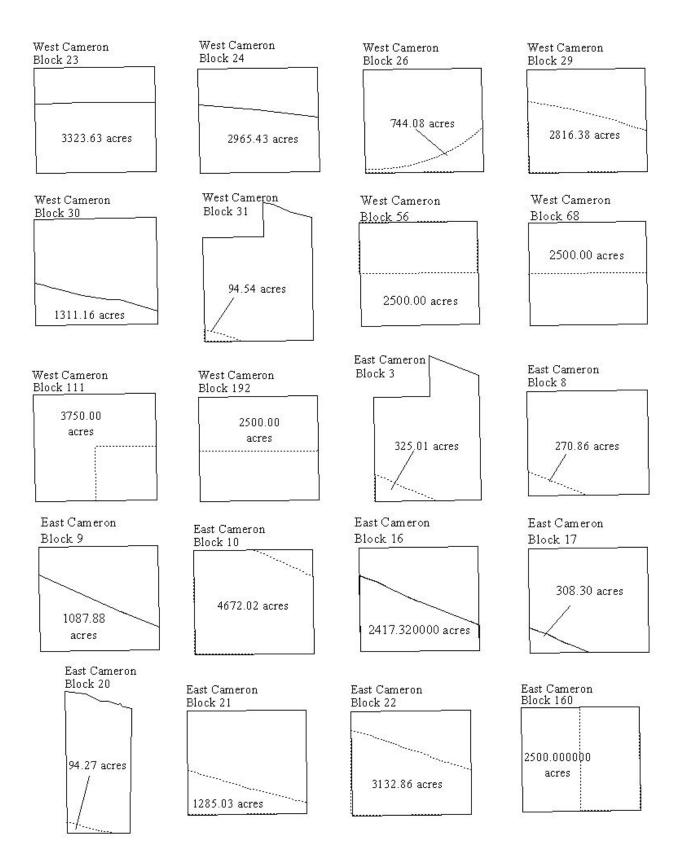
CENTRAL PLANNING AREA LEASE SALE 208Blocks list by map area and block number sequence (continued)

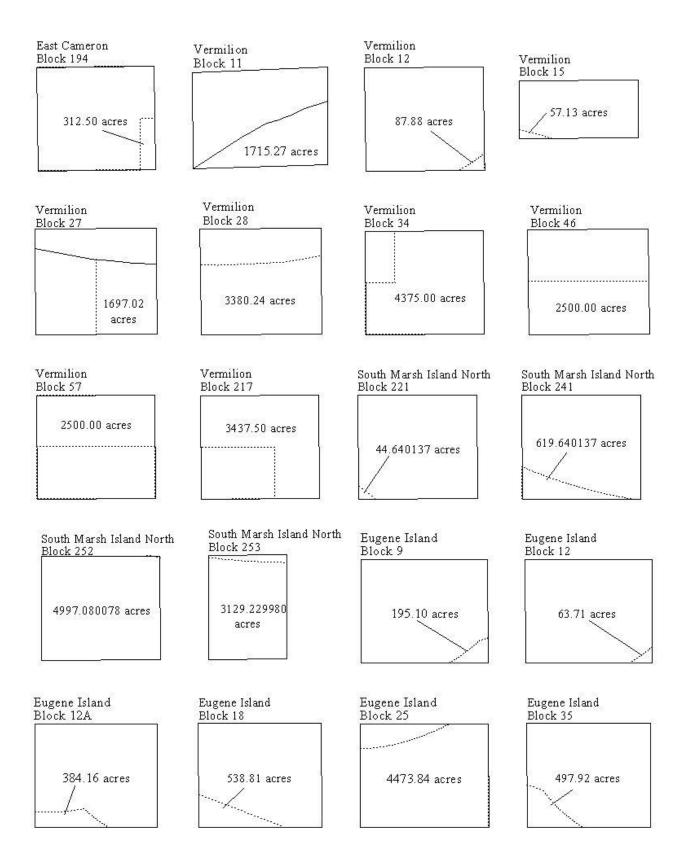
LA10 Main Pass (continued)	NG15-08 Sigsbee Escarpment	NG16-02 Lloyd Ridge
	(continued)	
50	246	21
58	346	21
68	347	65
91	348	109
92	349	153
100		154
127	NG15-09 Amery Terrace	198
152		242
	162	374
LA10B Breton Sound	163	418
	199	419
24	200	463
44	201	507
53	202	551
54	203	595
	204	639
LA11 Chandeleur	205	683
	206	684
8	210	728
15	211	772
16	212	816
10	213	860
LA12 Sabine Pass	214	904
LA12 Sabille Fass	214	905
	215	
3		949
5	217	993
6	218	NG4 < 0.5 TT
779170000	219	NG16-05 Henderson
NG15-08 Sigsbee Escarpment	235	
	236	25
151	237	69
195	238	113
196	239	114
240	240	158
241	241	202
285	242	246
286	243	290
287	277	334
291	278	378
292	279	422
293	309	
294	310	NG16-07 Lund South
295	311	
296	312	177
297	313	178
298	314	179
342	315	180
343	316	181
344		182
345		183
J-3		103
1	I	1

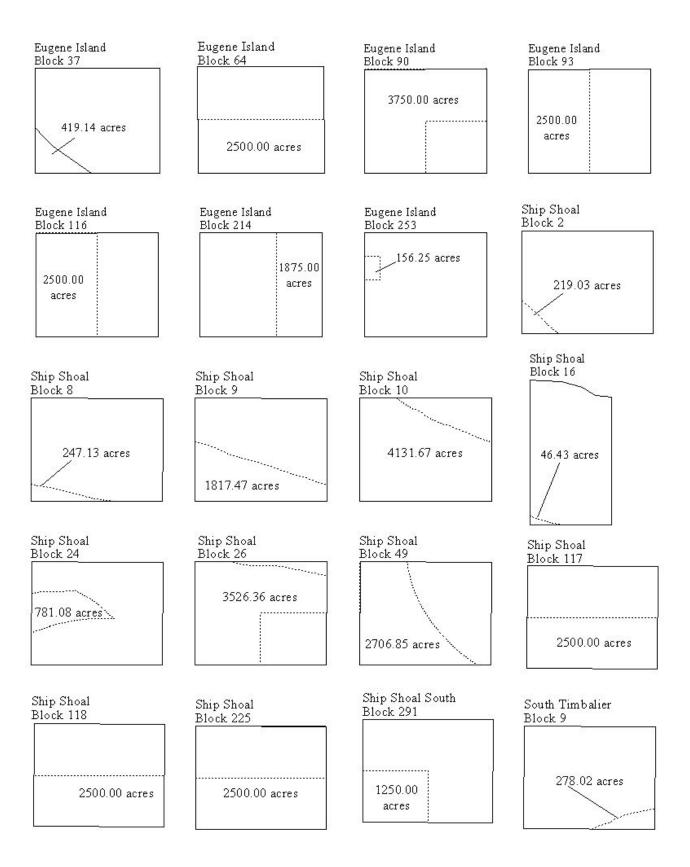
CENTRAL PLANNING AREA LEASE SALE 208Blocks list by map area and block number sequence (continued)

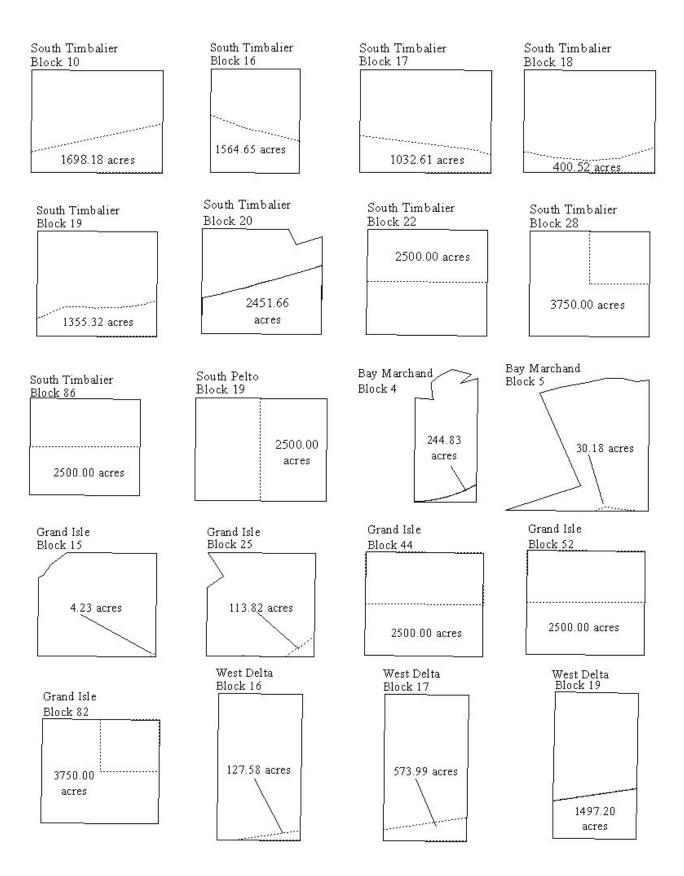
NG16-07 Lund South (continued)	NH16-11 DeSoto Canyon (continued)
104	
184	326
185	370
186	414
187	458
188	502
232	503
233	547
234	812
235	856
236	901
237	945
238	989
239	
240	
241	
242	
243	
244 245	
246	
247	
NH16-04 Mobile	
765	
766	
767	
809	
813	
814	
816	
817	
818	
853	
862	
897	
898	
NH16-10 Mississippi Canyon	
21	
NH16-11 DeSoto Canyon	
138	
140	
237	
281	
325	

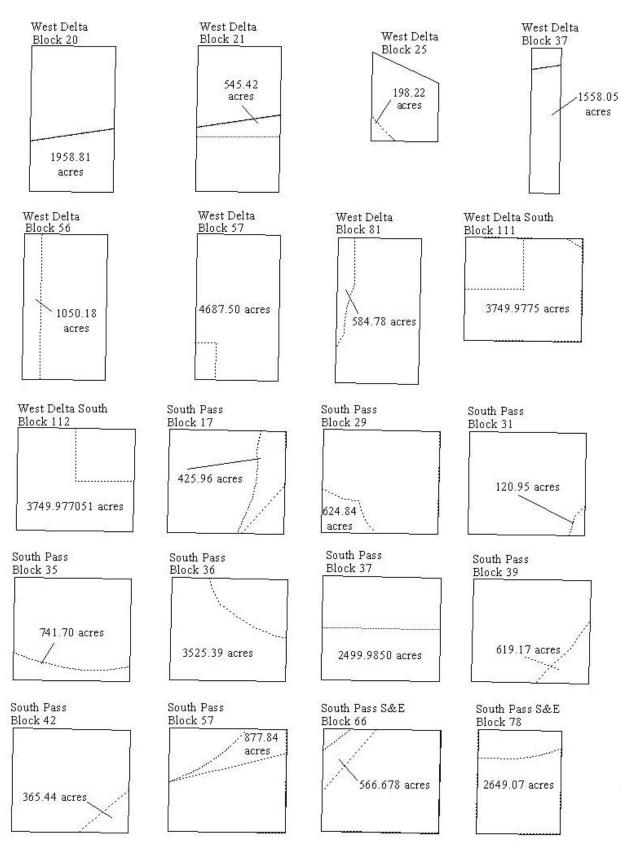
CENTRAL PLANNING AREA LEASE SALE 208 Split Block Diagrams











Note: West Delta Block 50 was removed and will NOT be offered in this lease sale.

