Leasing Activities Information



U.S. Department of the Interior Bureau of Ocean Energy Management Gulf of Mexico OCS Region

WESTERN PLANNING AREA LEASE SALE 229 November 28, 2012

UNLEASED SPLIT BLOCKS AND AVAILABLE UNLEASED ACREAGE OF BLOCKS WITH ALIQUOTS AND IRREGULAR PORTIONS UNDER LEASE OR DEFERRED

For Oil and Gas Leases in the Gulf of Mexico

UNLEASED SPLIT BLOCKS AND AVAILABLE UNLEASED ACREAGE OF BLOCKS WITH ALIQUOTS AND IRREGULAR PORTIONS UNDER LEASE OR DEFERRED

INSTRUCTION TO BIDDERS

This package identifies the unleased Federal acreage along the offshore Texas/Federal boundary, United States/Mexico maritime boundary and available unleased acreages of blocks with portions under lease or deferred. If a block is bid upon, all available unleased Federal acreage within that block must be bid upon.

Method of bidding – As described in the final Notice of Lease Sale 229.

Split and irregular blocks leased as a result of the sale will be legally described by using X and Y coordinates. Any specific questions pertaining to the unleased split blocks, or those with portions under lease, should be referred to Ms. Pat Bryars (504) 736-2763.


Blocks are listed in order of Protraction and Block Number


NG14-06 PORT ISABEL	NG15-04 ALAMINOS CANYON (continued)	TX1 SOUTH PADRE ISLAND
945	<u>(comment)</u>	1027
946	999	1043
947	1000	1044
948	1001	1049
958	1002	1064
959	1003	1069
960	1004	1070
961	1005	1085
962	1006	1090
963	1007	1105
964	1008	1110
965	1009	1126
966		1130
967	NG15-05 KEATHLEY CANYON	1131
968		1146
989	969	1151
990	970	1166
991	971	1100
992	972	TX1A SOUTH PADRE ISLAND
<i>}</i> ,, <u>-</u>	973	EAST
NG15-02 GARDEN BANKS	974	
	975	1159
134	976	1160
135	977	1161
100	978	1162
NG15-04 ALAMINOS CANYON	979	A-84
	980	A-85
925	200	A-86
926	NG15-08 SIGSBEE	A-87
929	ESCARPMENT	A-89
930	ESCAR MENT	A-90
931	12	11 70
932	13	TX2 NORTH PADRE ISLAND
933	14	IA2 NORTH LADRE ISLAND
934	58	883
935	59	899
936	60	904
937	104	919
938	105	924
940	105	939
941	150	944
946	150	959
948		964
992		965
993		980
995		985
994 995		1001
995 996		1001
996 997		1008
997		1007
770	I	1022


WESTERN PLANNING AREA LEASE SALE 229 Blocks are listed in order of Protraction and Block Number (*continued*)


TX3 MUSTANG ISLAND	TX4 MATAGORDA ISLAND	280
	(continued)	304
724		305
725	719	311
744		312
745	TX5 BRAZOS	333
750		
751	335	<u>TX7 HIGH ISLAND</u>
770	341	
775	342	19
776	365	20
793	366	23
798	367	31
799	374	32
816	400	33
821	401	54
822	402	55
838	409	63
842	410	64
843	411	65
859	438	96
864	439	97
879	448	98
880	449	105
	450	135
TX4 MATAGORDA ISLAND	477	136
	478	138
487	479	160
526	489	161
527		
558	TX6 GALVESTON	
564		TX7B HIGH ISLAND SOUTH
565	103	
591	104	A-502
592	145	A-513
600	150	
601	182	
624	188	TX7C HIGH ISLAND EAST &
625	189	<u>SOUTH</u>
626	214	<u></u>
631	220	A-375
658	221	A-388
663	222	A-389
664	241	A-399
689	244	A-401
690	245	
695	250	
696	251	
718	274	
	275	
I.	•	


WESTERN PLANNING AREA LEASE SALE 229 Block Diagrams

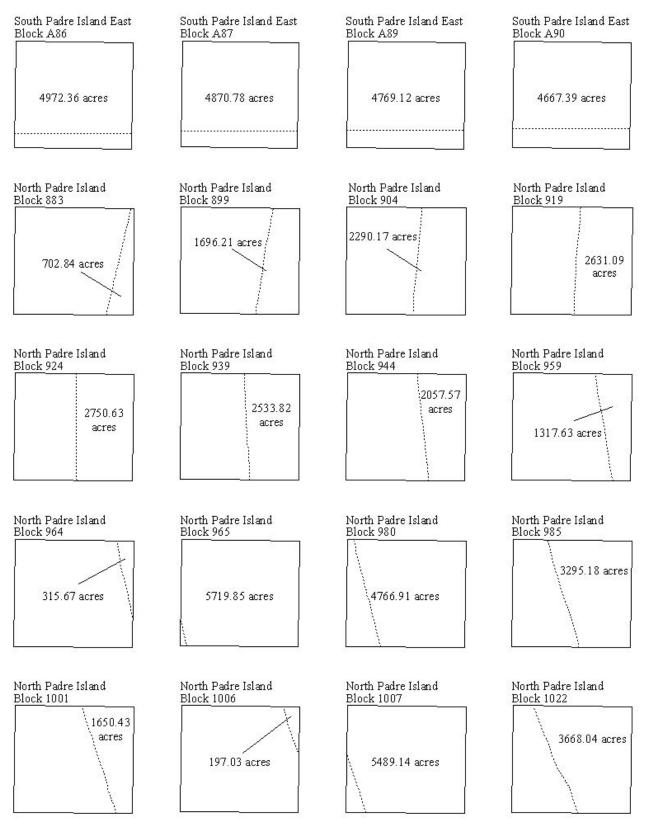


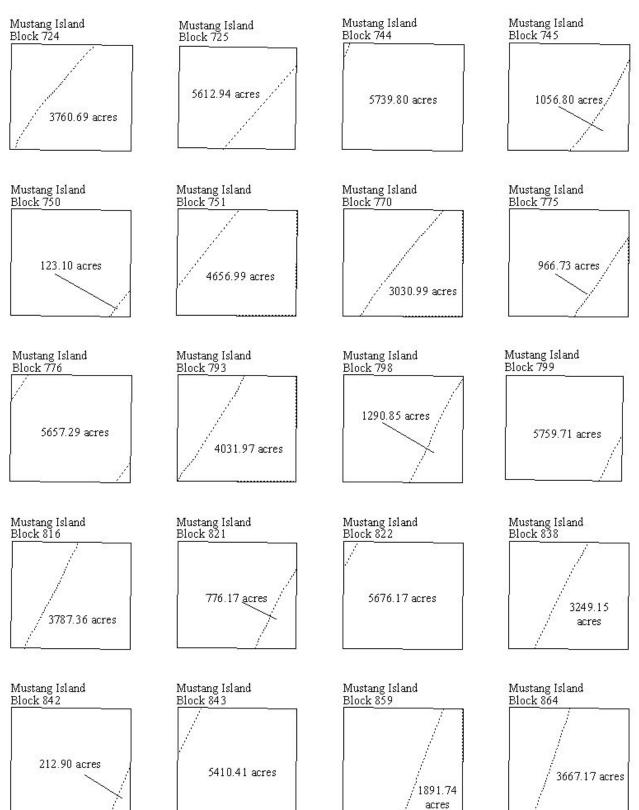





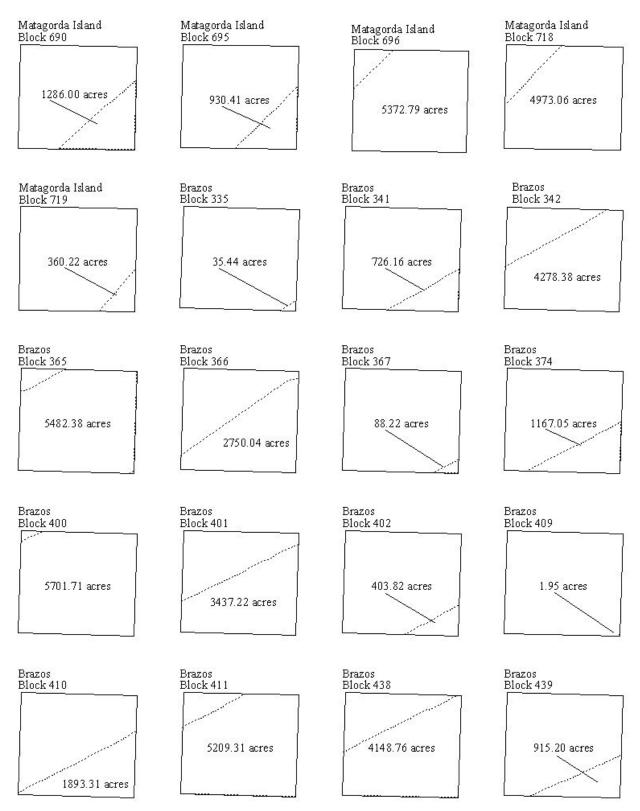


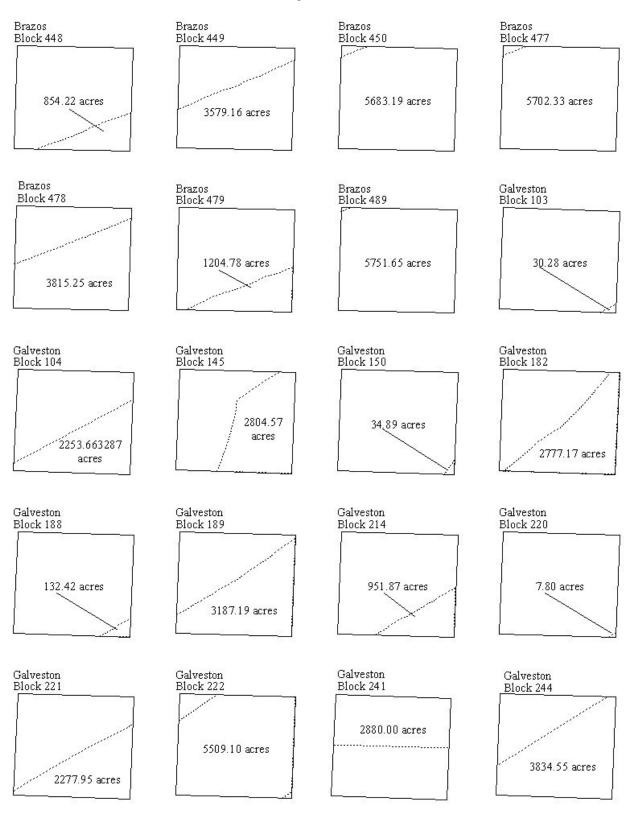


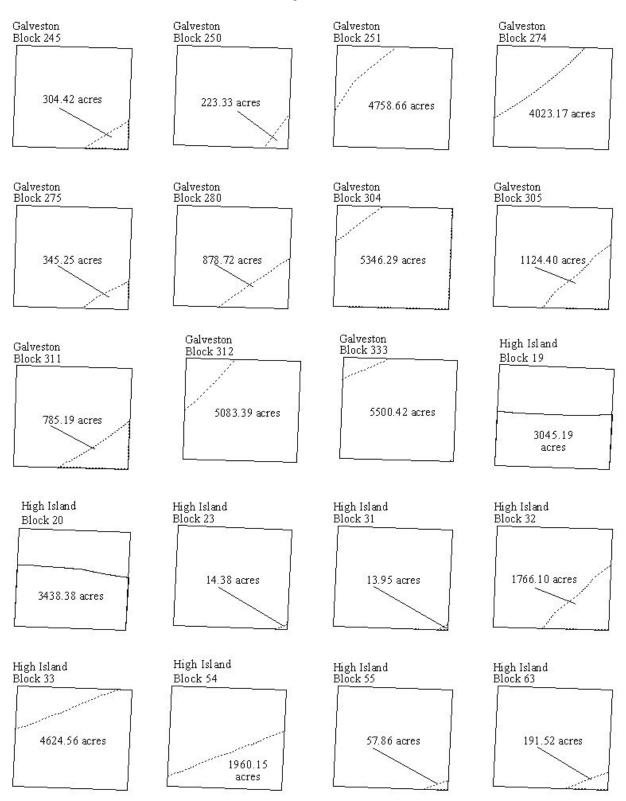




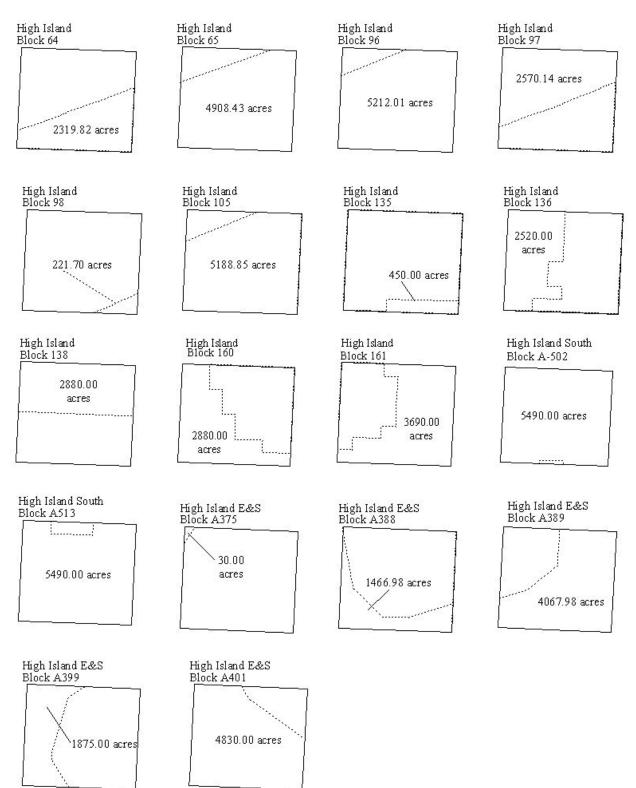








Block Diagrams (continued)



6