
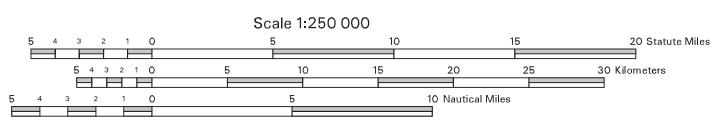


The boundaries of the regular blocks are 4,800 international meters on a side and contain 2,304 hectares. The regular boundaries are defined in terms of X and Y coordinates of the Universal Transverse Mercator Grid System based on the Geodetic Reference System (GRS) 1980 Ellipsoid. The coordinate values appearing on this document were derived using NAD 83/WGS 84.

Copies of these diagrams and other information may be obtained at the appropriate MMS OCS Region, Office of Program Services.

Onshore planimetric base compilation is from NOAA 1:70 000 Digital Shoreline, v1B, September, 1994.





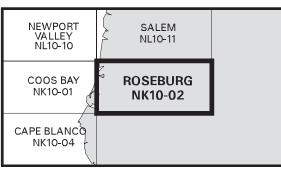
OUTER CONTINENTAL SHELF OFFICIAL PROTRACTION DIAGRAM

MINERALS MANAGEMENT SERVICE

UNITED STATES DEPARTMENT OF THE INTERIOR

DUPLICATE ORIGINAL NK10-02

LOCATION DIAGRAM



This diagram is prepared in accordance with 30 CFR 256.8

For the Director Selend themahler

Chief, Leasing Division, Mapping and Boundary Branch Denver, Colorado Date 31-JUL-1998

