# An Ancient Baldcypress Forest in the Northern Gulf of Mexico

Kristine L. DeLong, Grant Harley, Samuel J. Bentley, Kehui Xu, Andy Reese, Alicia Caporaso, Jeffrey Obelcz, and Suyapa Gonzalez










Wallace Research Foundation

#### Baldcypress cross section



# Let's go diving





# Well preserved baldcypress wood from the site





# **Project Goals**

- Map site and determine the extent of the forest.
  - high-resolution swath bathymetry, side scan sonar, and chirp subbottom profiler
- Document and characterize the sediment and depositional environment - sediment cores
- Establish a chronology for the age and formation.
- Provide a depositional history and geomorphology.
- Develop a model to predict other buried forest sites on the continental shelf.
- Develop climate reconstructions using pollen and treerings.

How does sea level change impact coastal wetland forests?



#### **Organic mud with roots 4.9 m down core**



### Preliminary Pollen Results


Tupelo (Nyssa aquatica)

Pine (Pinus spp.

9

Bald Cypress Taxodium distichum

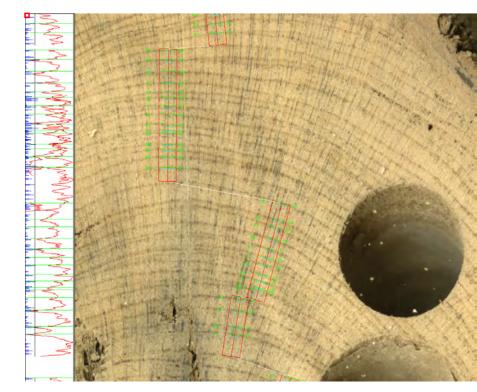
#### Seeds





### **Tree-ring** results


Harley et al., in prep



#### Bald cypress sample with ring width measurements.

This sample (ID: GOM100) was included in the tree-ring chronology from the main study site (Figure 3). Full sample image is shown (left) with a zoomed inset displayed with the width measurement path (right). 11





#### **Questions?**

Special thanks to Coastal Studies Institute and crew of the R/V Coastal Profiler BOEM CMI program Wallace Research Foundation Weeks Bay Foundation and Ben Raines

Markemin