# Leasing Activities Information

# Western and Central Gulf of Mexico Topographic Features Stipulation Map Package

for Oil and Gas Leases in the Gulf of Mexico

March 2018



# Introduction

These maps indicate the areas affected by the Topographic Features Stipulation which is routinely applied to leases in the vicinity of certain geographic features. For specific information regarding the stipulation, see the appropriate Notice of Sale and the Biological NTL No. 2009-G39.

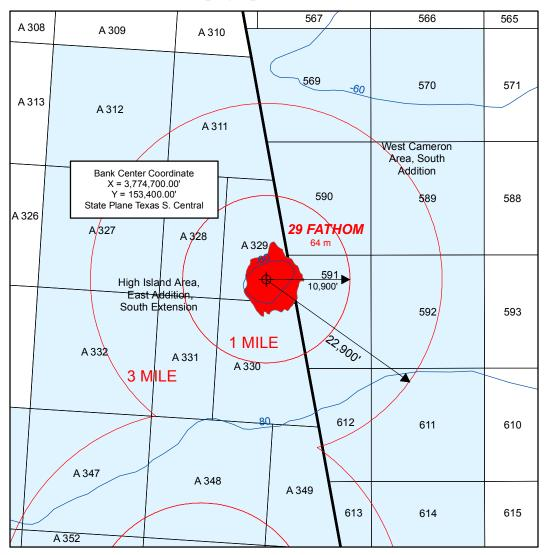
(http://www.boem.gov/Regulations/Notices-To-Lessees/2009/09-G39.aspx)

For additional information you may contact Dr. Arie Kaller of the BOEM, Gulf of Mexico Region, Office of Environment Biological Sciences Unit at <a href="mailto:arie.kaller@boem.gov">arie.kaller@boem.gov</a> or (504) 736-2983.

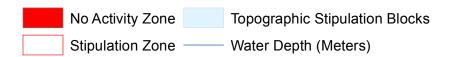
# **Table of Contents**

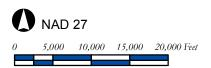
<u>NAME</u>	<u>Page</u> <u>Numbe</u>
29 FATHOM	1
32 FATHOM	2
ALDERDICE	3
APPLEBAUM	4
ARANSAS	5
BAKER	6
BIG DUNN BAR	7
BLACKFISH RIDGE	8
BOUMA	9
BRIGHT	10
CLAYPILE	11
COFFEE LUMP	12
DIAPHUS	13
DREAM	14
EAST FLOWER GARDENS	15
ELVERS	16
EWING-1	17
EWING-2	18
FISHNET	19
GEYER	20
HOSPITAL	21
JAKKULA	22
MACNEIL	23
MCGRAIL	24
MYSTERIOUS	25
NORTH HOSPITAL	26
PARKER	27
RANKIN-1	28
RANKIN-2	29
REZAK	30
SACKETT	31
SIDNER	32
SMALL DUNN BAR	33
SONNIER	34
SOUTH BAKER	35
SOUTHERN	36
STETSON	37
SWEET	38
WEST FLOWER GARDENS	39

# Topographic Features



#### **29 FATHOM**

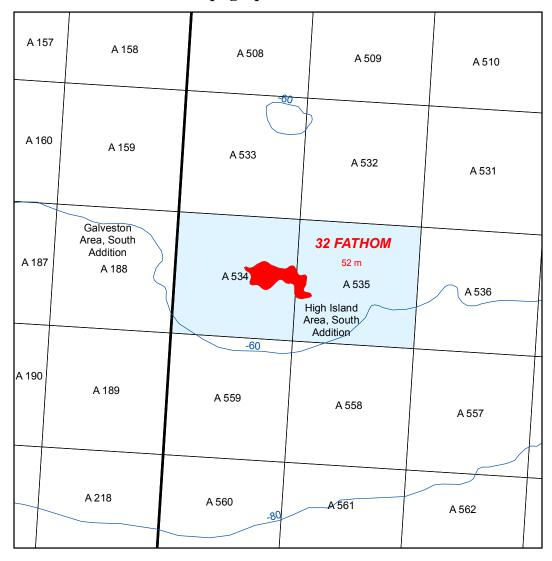






Page 1 of 39

#### Topographic Features



#### 32 FATHOM

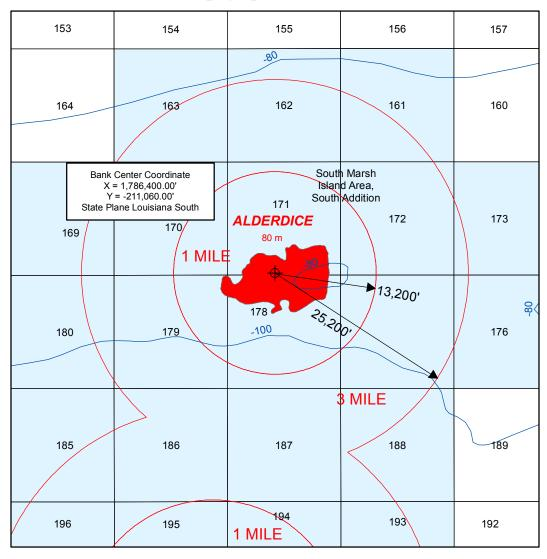






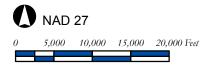
Page 2 of 39

# Topographic Features



#### **ALDERDICE**

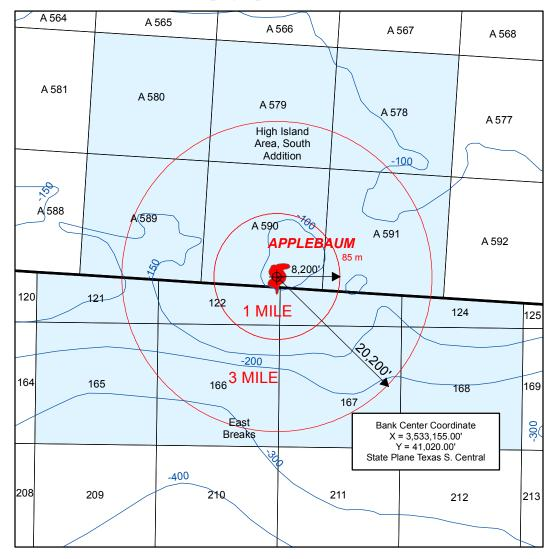






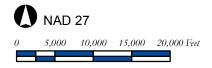
Page 3 of 39

# Topographic Features



#### **APPLEBAUM**

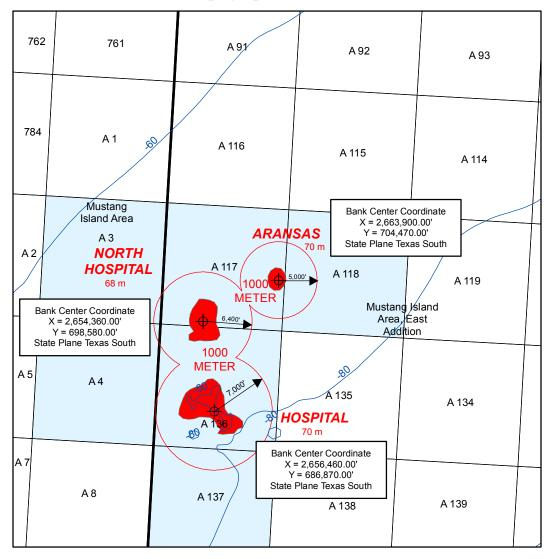






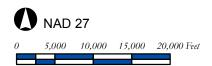
Page 4 of 39

# Topographic Features



#### **ARANSAS**





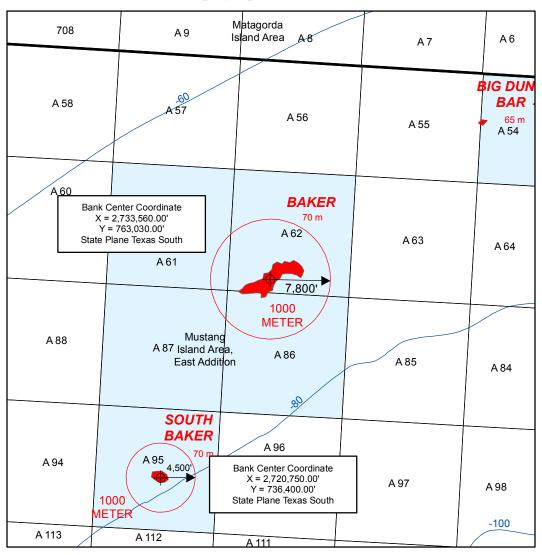


Page 5 of 39

Note: This map is not an Official Record for offshore boundaries and not intended for navigational purposes. All coordinates for the Gulf of Mexico Region leases and cadastre data are done on the North American Datum of 1927 (NAD 27). Only the coordinates shown on Official Protraction Diagrams (OPDs) constitute an Official Record for offshore coordinate values. Refer to: http://www.boem.gov/Oil-and-Gas-Energy-Program/Mapping-and-Data/Maps-And-Spatial-Data.aspx

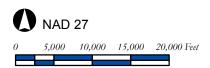
Revised May 2014 MAS201400285

# Topographic Features



#### **BAKER**

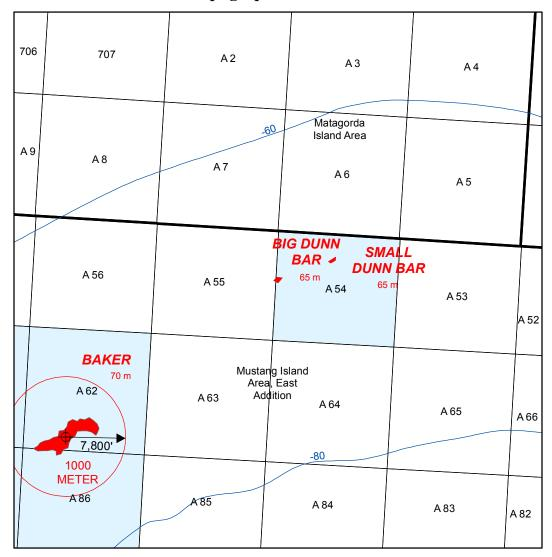






Page 6 of 39

#### Topographic Features



# **BIG DUNN BAR**

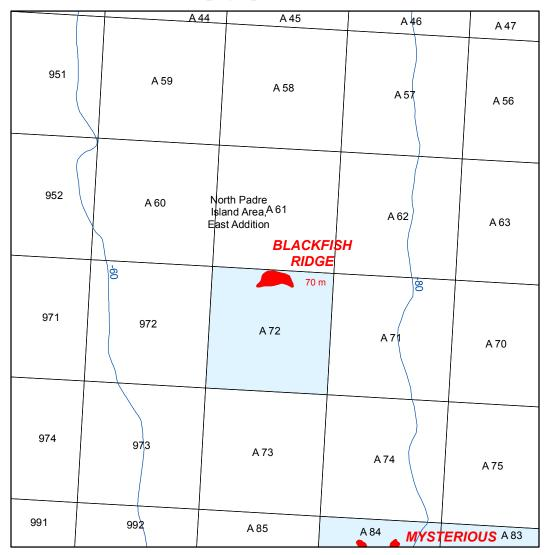






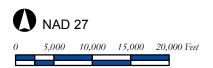
Page 7 of 39

# Topographic Features



# **BLACKFISH RIDGE**





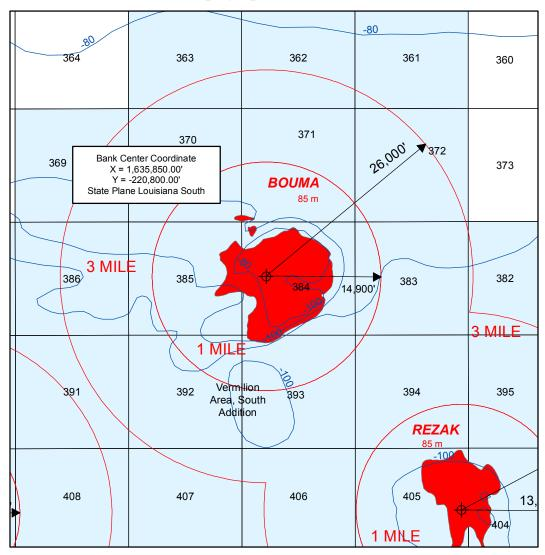


Page 8 of 39

Note: This map is not an Official Record for offshore boundaries and not intended for navigational purposes. All coordinates for the Gulf of Mexico Region leases and cadastre data are done on the North American Datum of 1927 (NAD 27). Only the coordinates shown on Official Protraction Diagrams (OPDs) constitute an Official Record for offshore coordinate values. Refer to: http://www.boem.gov/Oil-and-Gas-Energy-Program/Mapping-and-Data/Maps-And-Spatial-Data.aspx

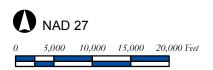
Revised May 2014 MAS201400285

# Topographic Features



#### **BOUMA**

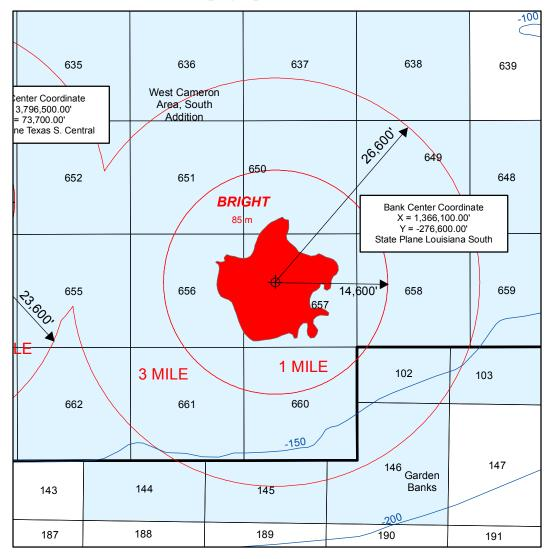






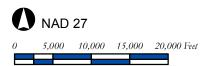
Page 9 of 39

# Topographic Features



#### **BRIGHT**







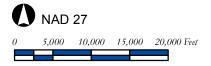
Page 10 of 39

# Topographic Features

		A 421	A 420	A 419
A 436	A 437	A 438	A 439	A 440
A 449	A 448	High Island Area, South Addition A 4447  1000 METER	CLAYPILE 50 m A 446  Bank Center Coord	A 445
A 462	A 463	A 464	X = 3,561,859.0 Y = 212,388.00 State Plane Texas S.	)0' )'
A 475	A 474	A 473	A 472	A 471
A 488	A 489	A 490	A 491	A 49260

#### **CLAYPILE**

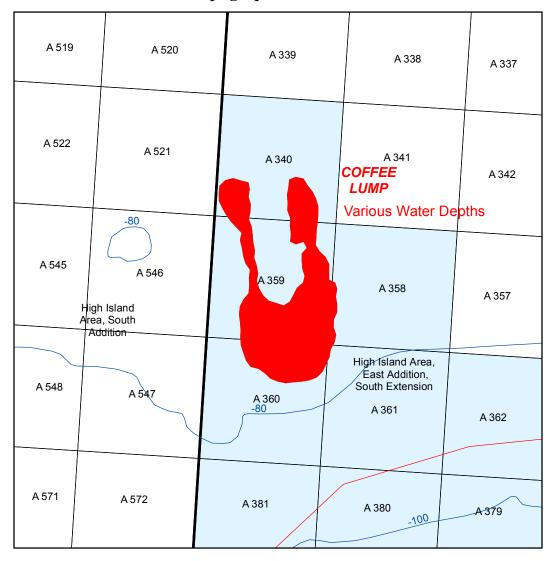






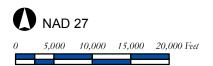
Page 11 of 39

#### Topographic Features



#### COFFEE LUMP







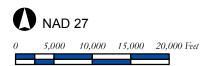
Page 12 of 39

#### Topographic Features

309	308		299		298		297		296
330	331		300	-	301		302		303
333	Ship Sh Area, So Additio 332	outh	315		314 <b>DIAPHUS</b> 85 m	>	outh		312
354	355			0000 ETER	-150 317		318		319
	905		906		907		908		909
	949		950	-200	951	E	wing 952 3ank	Ş	953
300	993		994		995		996	(	997

# **DIAPHUS**

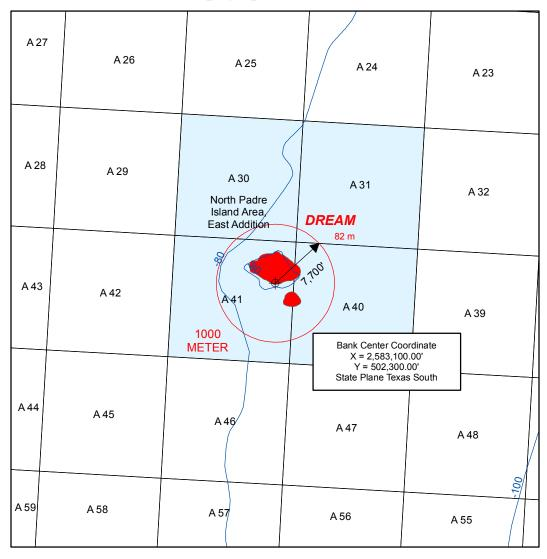






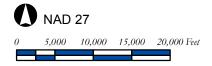
Page 13 of 39

# Topographic Features



#### DREAM

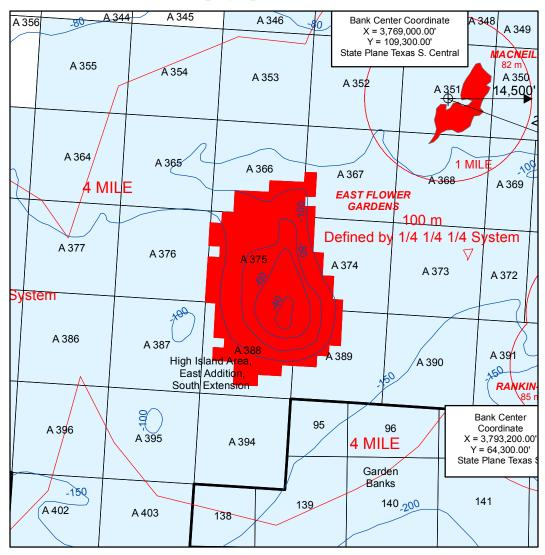






Page 14 of 39

# Topographic Features



# EAST FLOWER GARDENS





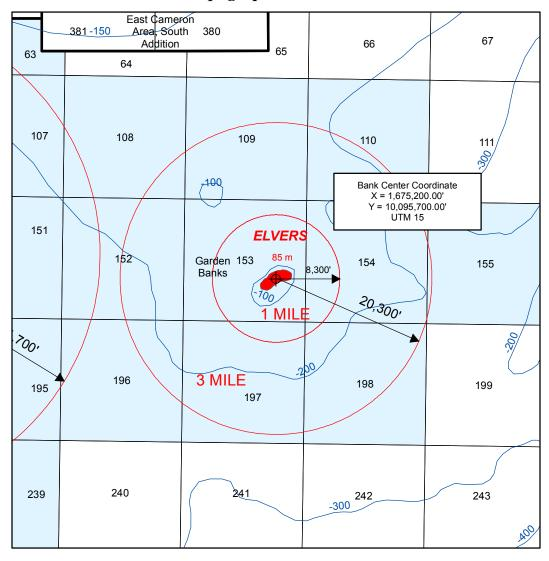


Page 15 of 39

Note: This map is not an Official Record for offshore boundaries and not intended for navigational purposes. All coordinates for the Gulf of Mexico Region leases and cadastre data are done on the North American Datum of 1927 (NAD 27). Only the coordinates shown on Official Protraction Diagrams (OPDs) constitute an Official Record for offshore coordinate values. Refer to: http://www.boem.gov/Oil-and-Gas-Energy-Program/Mapping-and-Data/Maps-And-Spatial-Data.aspx

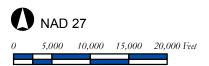
Revised May 2014 MAS201400285

#### Topographic Features



#### **ELVERS**

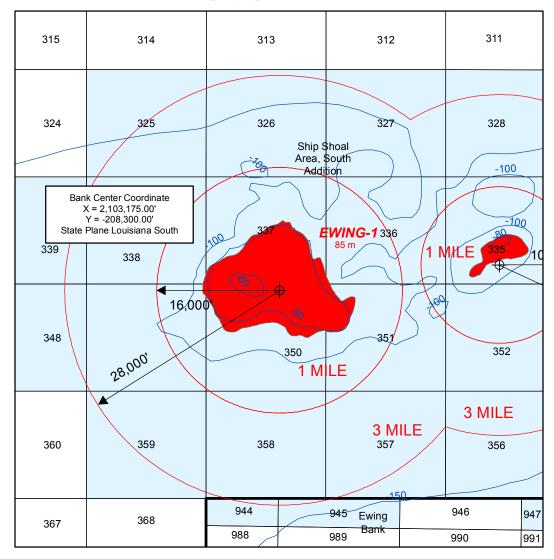







Page 16 of 39

# Topographic Features



#### **EWING-1**

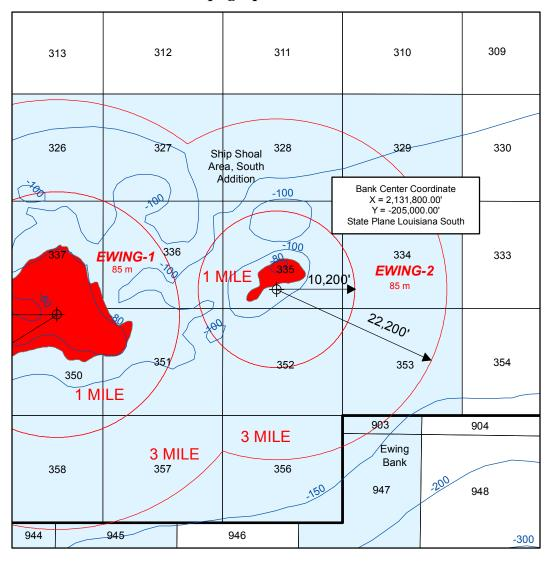







Page 17 of 39

#### Topographic Features



#### **EWING-2**

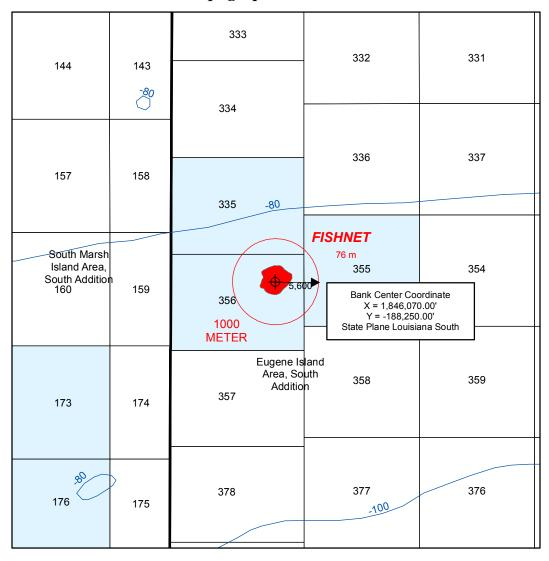







Page 18 of 39

#### Topographic Features



#### **FISHNET**

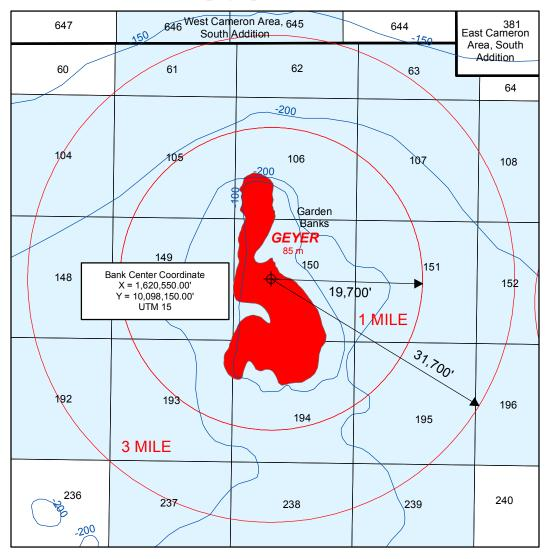






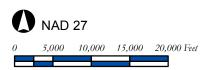
Page 19 of 39

# Topographic Features



#### **GEYER**

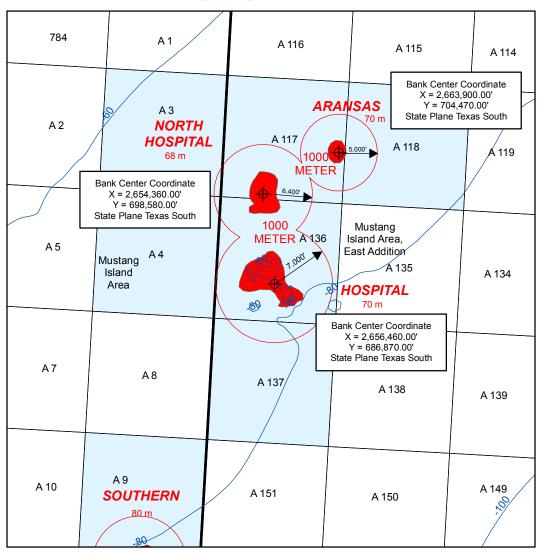







Page 20 of 39

# Topographic Features



#### HOSPITAL

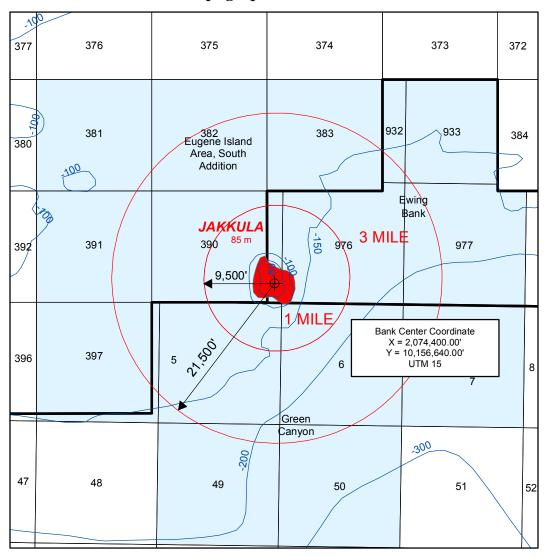






Page 21 of 39

#### Topographic Features



# **JAKKULA**

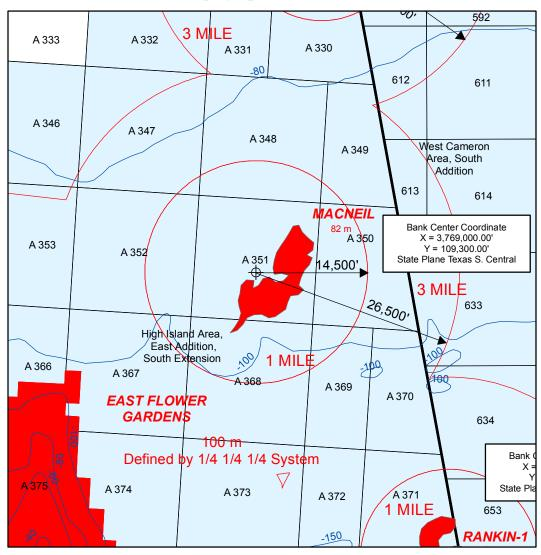







Page 22 of 39

# Topographic Features



#### **MACNEIL**

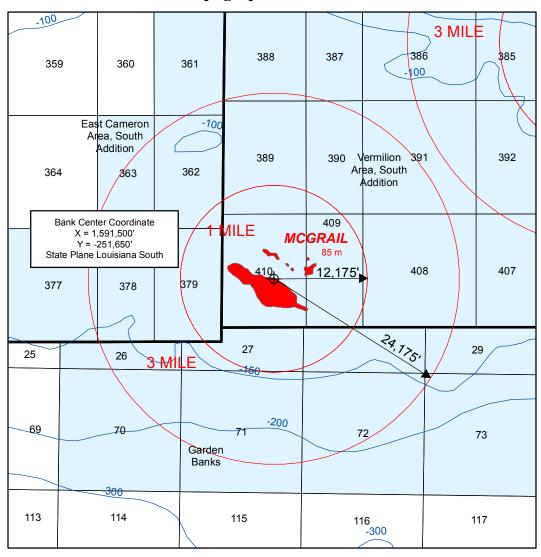







Page 23 of 39

#### Topographic Features



#### **MCGRAIL**

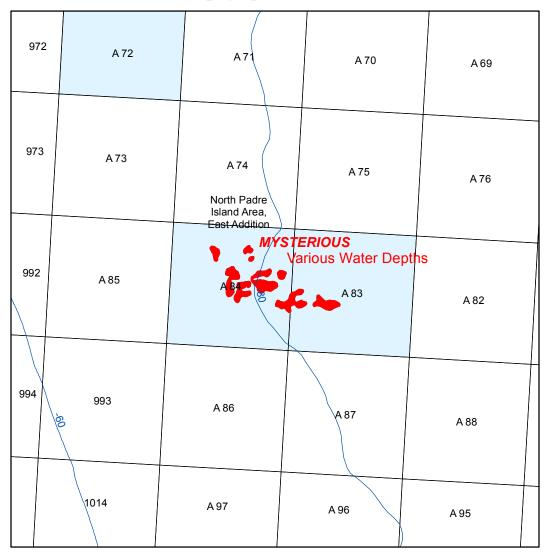






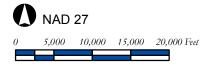
Page 24 of 39

# Topographic Features



# **MYSTERIOUS**

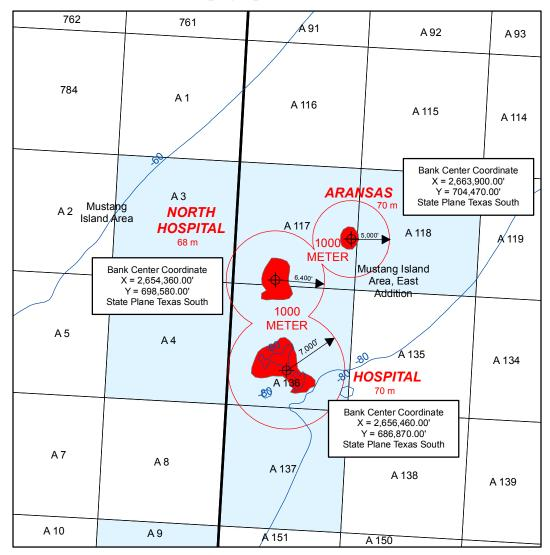







Page 25 of 39

# Topographic Features



#### NORTH HOSPITAL

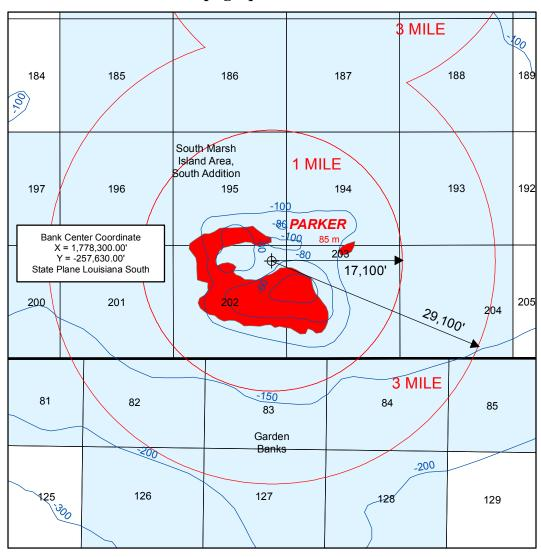






Page 26 of 39

#### Topographic Features



#### **PARKER**

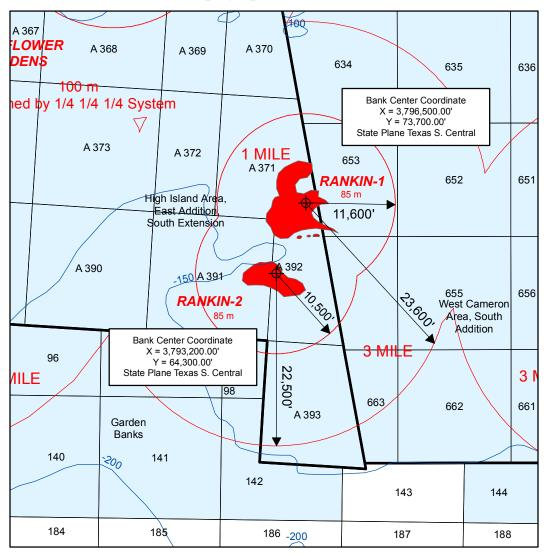







Page 27 of 39

# Topographic Features



# **RANKIN-1**

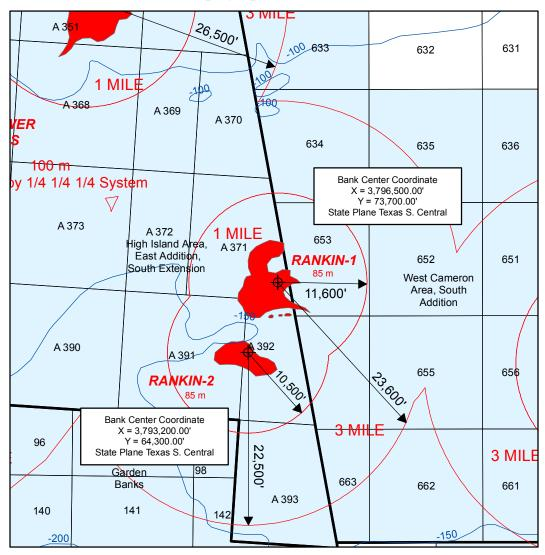






Page 28 of 39

# Topographic Features



#### **RANKIN-2**

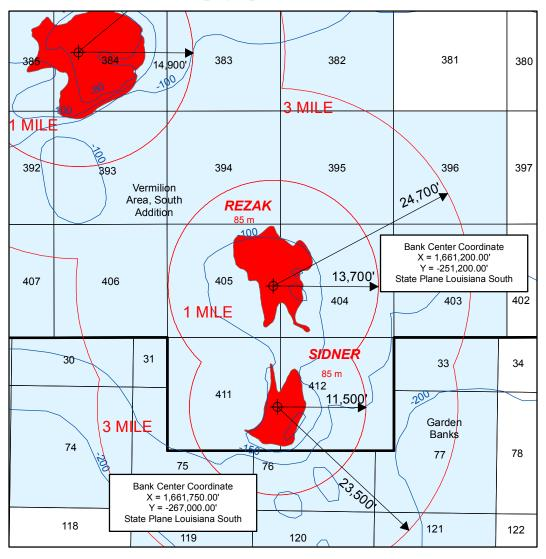







Page 29 of 39

# Topographic Features



#### REZAK





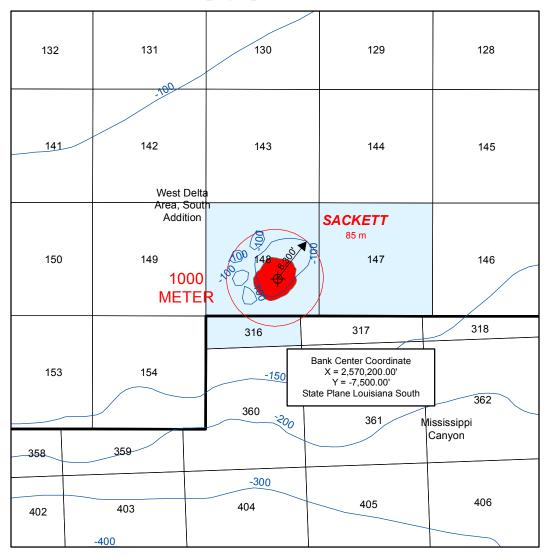


Page 30 of 39

Note: This map is not an Official Record for offshore boundaries and not intended for navigational purposes. All coordinates for the Gulf of Mexico Region leases and cadastre data are done on the North American Datum of 1927 (NAD 27). Only the coordinates shown on Official Protraction Diagrams (OPDs) constitute an Official Record for offshore coordinate values. Refer to: http://www.boem.gov/Oil-and-Gas-Energy-Program/Mapping-and-Data/Maps-And-Spatial-Data.aspx


Revised May 2014 MAS201400285

# Topographic Features



#### **SACKETT**

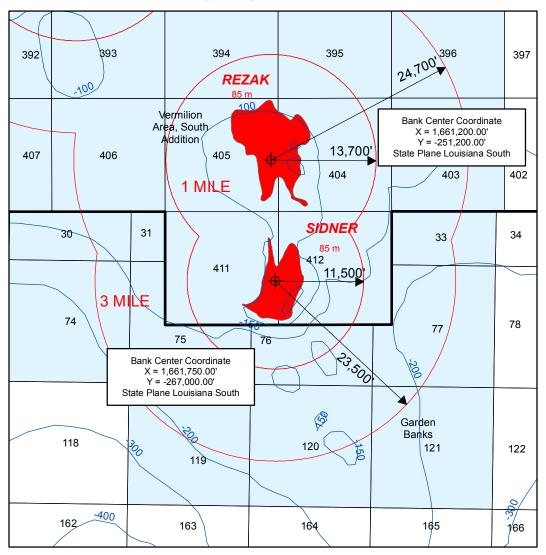







Page 31 of 39

# Topographic Features



# **SIDNER**

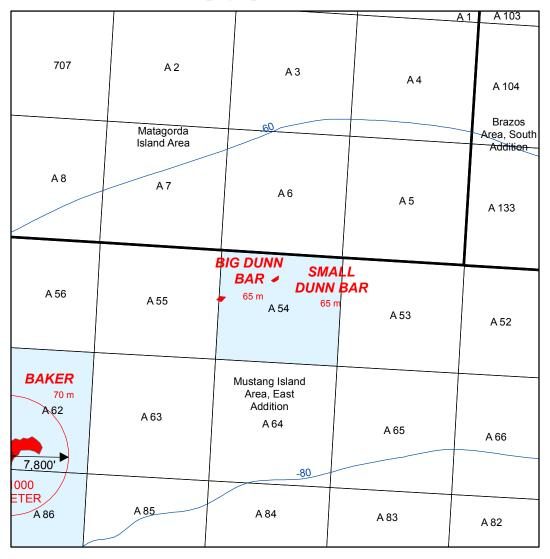







Page 32 of 39

# Topographic Features



# SMALL DUNN BAR

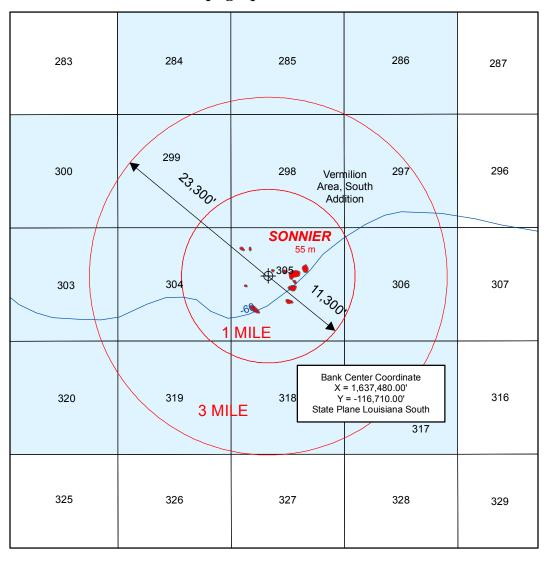







Page 33 of 39

#### Topographic Features



#### **SONNIER**

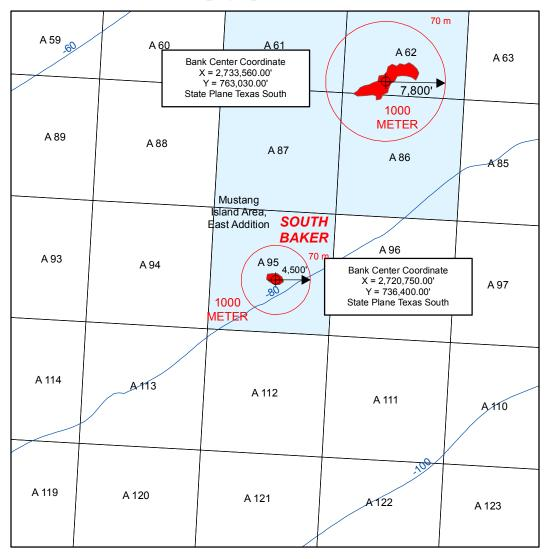






Page 34 of 39

# Topographic Features



#### **SOUTH BAKER**

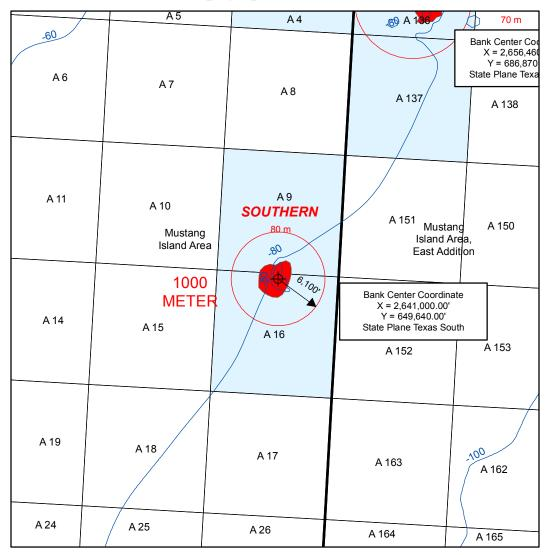






Page 35 of 39

# Topographic Features



#### SOUTHERN





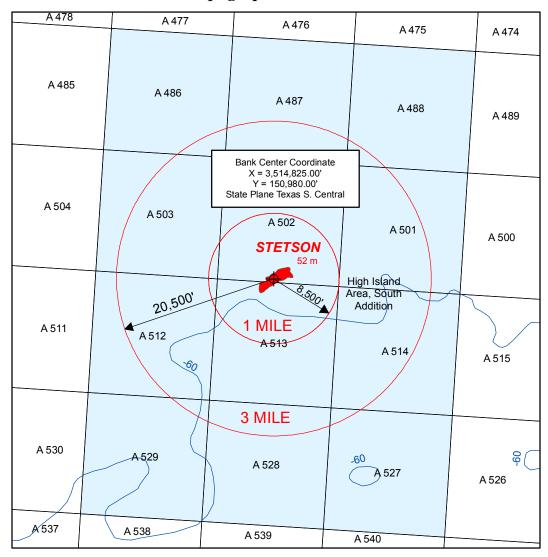


Page 36 of 39

Note: This map is not an Official Record for offshore boundaries and not intended for navigational purposes. All coordinates for the Gulf of Mexico Region leases and cadastre data are done on the North American Datum of 1927 (NAD 27). Only the coordinates shown on Official Protraction Diagrams (OPDs) constitute an Official Record for offshore coordinate values. Refer to: http://www.boem.gov/Oil-and-Gas-Energy-Program/Mapping-and-Data/Maps-And-Spatial-Data.aspx


Revised May 2014 MAS201400285

#### Topographic Features



#### STETSON

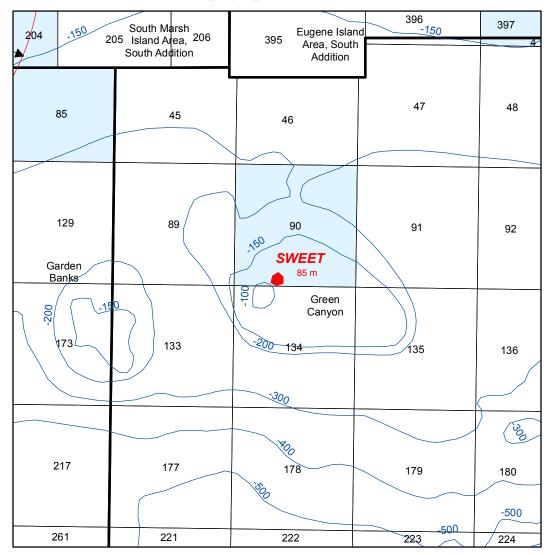






Page 37 of 39

# Topographic Features



#### **SWEET**

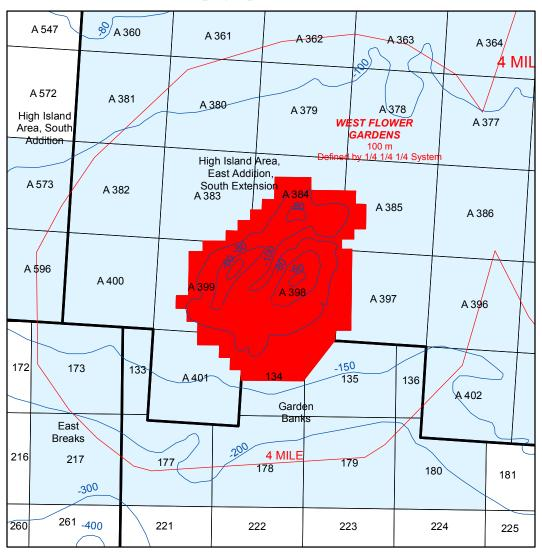






Page 38 of 39

# Topographic Features



# **WEST FLOWER GARDENS**







Page 39 of 39

Note: This map is not an Official Record for offshore boundaries and not intended for navigational purposes. All coordinates for the Gulf of Mexico Region leases and cadastre data are done on the North American Datum of 1927 (NAD 27). Only the coordinates shown on Official Protraction Diagrams (OPDs) constitute an Official Record for offshore coordinate values. Refer to: http://www.boem.gov/Oil-and-Gas-Energy-Program/Mapping-and-Data/Maps-And-Spatial-Data.aspx

Revised May 2014 MAS201400285