## Finding of Adverse Effect for the Vineyard Wind 1 Project Construction and Operations Plan Revised November 13, 2020

The Bureau of Ocean Energy Management (BOEM) has made a Finding of Adverse Effect (Finding) for the Vineyard Wind Construction and Operations Plan (COP) on the Gay Head Light, the Nantucket Island Historic District National Historic Landmark (Nantucket NHL), the Chappaquiddick Island Traditional Cultural Property (Chappaquiddick Island TCP), and submerged ancient landforms that are contributing elements to the Nantucket Sound Traditional Cultural Property (Nantucket Sound TCP), as well as submerged ancient landforms on the Outer Continental Shelf (OCS) outside the Nantucket Sound TCP, pursuant to 36 CFR 800.5. Resolution of all adverse effects to historic properties will be codified in a Memorandum of Agreement (MOA), pursuant to 36 CFR 800.6(c).

### 1. Description of the Undertaking

On December 19, 2017, BOEM received a COP from Vineyard Wind, LLC (Vineyard Wind) proposing development of an 800-megawatt (MW) offshore wind energy project within Lease OCS-A 0501 offshore Massachusetts. If approved by BOEM, Vineyard Wind would be allowed to construct and operate wind turbine generators (WTGs), an export cable to shore, and associated facilities for a specified term. BOEM is now conducting its environmental and technical reviews of the COP and has published a Draft Environmental Impact Statement (DEIS) under the National Environmental Policy Act (NEPA) for its decision regarding approval of the plan. BOEM has also published a Supplement to the Draft Environmental Impact Statement (SEIS) to address changes made to the proposed Project design envelope (PDE), as well as to expand its cumulative impact analysis to incorporate additional projects that have been determined to be reasonably foreseeable. The DEIS and SEIS information for the Vineyard Wind 1 Project, including the COP, are available at <a href="https://www.boem.gov/Vineyard-Wind/">https://www.boem.gov/Vineyard-Wind/</a>. The DEIS and SEIS consider reasonably foreseeable impacts of the proposal, including impacts to historic resources.

BOEM has determined that approval, approval with modification, or disapproval of the Vineyard Wind COP constitutes an undertaking subject to Section 106 of the National Historic Preservation Act (NHPA; 54 U.S.C. § 306108) and its implementing regulations (36 CFR 800), and that the activities proposed under the COP have the potential to affect historic properties.

### 1.1. Background

In 2014, BOEM prepared an environmental assessment to analyze the environmental impacts associated with issuing commercial wind leases and approving site assessment activities within the Massachusetts Wind Energy Area (WEA). Additionally, in 2012 BOEM executed a Programmatic Agreement and concurrently conducted a NHPA Section 106 review of its decision to issue commercial leases within the Massachusetts WEA. On January 29, 2015, BOEM held a competitive lease sale for the WEA offshore Massachusetts, and Vineyard Wind (formerly Offshore MW) was the winner of lease area OCS-A 0501. Subsequently, Vineyard Wind submitted a Site Assessment Plan for the installation of meteorological buoys, which BOEM reviewed under NHPA Section 106, resulting in its October 6, 2017, *Finding of No Historic Properties Affected* (BOEM 2017).

## 1.2. Undertaking

In its COP, Vineyard Wind is proposing the construction, operation, and eventual decommissioning of an 800-MW wind energy project consisting of offshore WTGs (each placed on a foundation support

structure), electrical service platforms (ESPs), an onshore substation, offshore and onshore cabling, and onshore operations and maintenance facilities (see Figure 1). Vineyard Wind is proposing to utilize a PDE in their COP, which represents a reasonable range of design parameters that may be used for the proposed Project. In reviewing the PDE, BOEM is analyzing the maximum impacting scenario that could occur from any combination of the contemplated parameters. BOEM's analysis and review of the PDE may result in the approval of a project that is constructed within that range or a subset of design parameters within the proposed range. Additional information on design envelopes is found in the draft guidance document at <a href="https://www.boem.gov/sites/default/files/renewable-energy-program/Draft-Design-Envelope-Guidance.pdf">https://www.boem.gov/sites/default/files/renewable-energy-program/Draft-Design-Envelope-Guidance.pdf</a>.

Vineyard Wind's COP proposed installing up to 100 WTGs, each with a capacity between 8 and 10 MW (see COP Figure 3.1-1). WTG foundations would be either all monopiles or mostly monopiles with up to only 10 jackets. The proposed facility includes one to two ESPs; the foundations would be either jackets or monopiles. The export cable landfall site identified by Vineyard Wind is located at Covell's Beach in the Town of Barnstable in the Commonwealth of Massachusetts. Vineyard Wind submitted updates to the COP on January 31 and March 9, 2020, which included changes to the PDE and onshore substation. These changes included an expansion of the WTG capacity to include up to 14 MW WTGs, with a maximum blade tip height of 837 feet (ft) (255 meters [m]). This would result in fewer WTGs than the original PDE (a minimum of 57, 14 MW WTGs, compared to 100, 8 MW WTGs), but would increase the maximum WTG height from 696 ft (212 meters) to 837 ft (255 m) above mean low water line at the maximum vertical extension of the WTG blade. Vineyard Wind's changes also include a 2.2-acre expansion of the onshore substation, which expanded the area of ground disturbance to approximately 8.6 acres. The total proposed Project capacity remains at 800 MW.

Detailed information about the proposed wind energy facility, including the COP and its appendices, can be found on BOEM's website at <a href="https://www.boem.gov/Vineyard-Wind/">https://www.boem.gov/Vineyard-Wind/</a>. Confidential appendices to the COP referenced in this document were sent via courier to all consulting parties beginning October 16, 2018, through June 12, 2019. The COP, as well as its public and confidential appendices, is hereby incorporated by reference.

The undertaking for this Section 106 review is defined as a combination of the NEPA alternatives that are relevant to this consultation - Alternatives C, D2, and E as presented in the SEIS (Table 1). Approval of the undertaking would allow up to 84 WTGs to be installed within the 106 proposed positions (Alternative E); would exclude the installation of WTGs in six positions in the northernmost portion of the project area (Alternative C); and would require that the WTG layout be arranged in an east-west orientation and all the WTGs in the north-south and east-west direction would have a minimum spacing of 1 nautical mile (nm) between them (Alternative D-2). This has led to a change in the marine archaeology APE from that identified in all previous documents prepared for this consultation. This change to the marine archaeology APE, in addition to the consulting party comments BOEM has received, warranted the preparation of a revised Finding of Adverse Effect. This document supersedes any previous versions.

<sup>&</sup>lt;sup>1</sup> In a January 22, 2019, non-governmental organization agreement among Vineyard Wind, the Natural Resources Defense Council, the National Wildlife Federation, and the Conservation Law Foundation, Vineyard Wind made the commitment that no more than two jacket foundations will be installed. The agreement is available online at <a href="https://www.nrdc.org/sites/default/files/vineyard-wind-whales-agreement-20190122.pdf">https://www.nrdc.org/sites/default/files/vineyard-wind-whales-agreement-20190122.pdf</a>

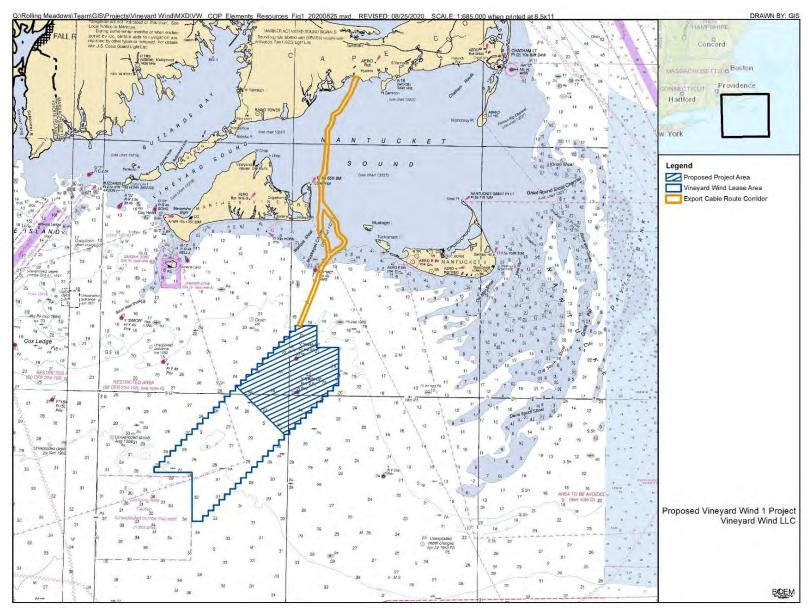


Figure 1. Vineyard Wind COP Proposed Project Elements

Table 1. Description of Alternatives C, D2, and E

| Alternative                                       | Description  |
|---|--|
|   | Under Alternative C, the No Surface Occupancy in the Northernmost Portion of the Project Area Alternative, no surface occupancy would occur in the northernmost portion of the proposed Project area to potentially reduce the visual impacts of the proposed Project and potential conflicts with existing ocean uses, such as, marine navigation and commercial fishing. This alternative would result in the exclusion of six of the northern-most WTG positions (those closest to Nantucket and Martha's Vineyard. |
| One-Nautical Mile Wind Turbine                    | Under Alternative D2, the proposed Project's WTGs would be arranged in a 1 x 1 nautical mile grid, with rows of WTGs oriented east-west and north-south. This would allow vessels to travel in an unobstructed path between rows of WTGs in an east-west direction. This alternative would potentially reduce conflicts with existing ocean uses, such as commercial fishing, by facilitating the established practice of mobile and fixed gear fishing practices and vessels fishing in an east-west direction.       |
| Alternative E—Reduced Project<br>Size Alternative | Under Alternative E, the Reduced Project Size Alternative, the proposed Project would consist of no more than 84 WTGs in order to potentially reduce impacts on existing ocean uses and environmental resources.   |

Onshore construction and staging would take place at the New Bedford Marine Commerce Terminal facility or at the other ports listed in COP Volume I, Table 3.2-1. At its nearest point, offshore components of the proposed Project are approximately 23.7 kilometers (km; 14.7 miles [mi]) from the southeast corner of Martha's Vineyard and approximately 26.7 km (16.6 mi) from the southwest side of Nantucket (COP Figure 2.1-1). Water depths where the WTGs would be located range from approximately 37 to 49.5 m (approximately 121 to 161 ft). Although Vineyard Wind is seeking approval for 106 WTG positions, and would only install up to 100 WTGs, BOEM's undertaking for this Section 106 review includes no more than 84 WTGs, with the offshore cable making landfall at Covell's Beach. The proposed Project has a designed life span of 30 years; some installations and components may remain fit for continued service after this time.<sup>2</sup>

### 1.3. Area of Potential Effect

BOEM defines the area of potential effect (APE) for approval of the COP to include the following geographic areas:

- The depth and breadth of the seabed potentially impacted by any bottom-disturbing activities, constituting the marine archaeological resources portion of the APE;
- The depth and breadth of terrestrial areas potentially impacted by any ground disturbing activities, constituting the terrestrial archaeological resources portion of the APE;
- The viewshed from which renewable energy structures, whether located offshore or onshore, would be visible, constituting the viewshed portion of the APE; and
- Any temporary or permanent construction or staging areas, both onshore and offshore, which may fall into any of the above portions of the APE.

These are described below in greater detail with respect to the proposed activities.

<sup>&</sup>lt;sup>2</sup> Vineyard Wind's lease with BOEM (Lease OCS-A 0501) has an operations term of 25 years that would commence on the date of COP approval. (See <a href="https://www.boem.gov/Lease-OCS-A-0501/">https://www.boem.gov/Lease-OCS-A-0501/</a> at Addendum B; see also 30 CFR § 585.235(a)(3).) Vineyard Wind would need to request a renewal of its lease from BOEM to operate the proposed Project for 30 years. For purposes of the maximum-case scenario and to ensure NEPA coverage if BOEM grants such an extension, the EIS analyzed a 30-year operations period.

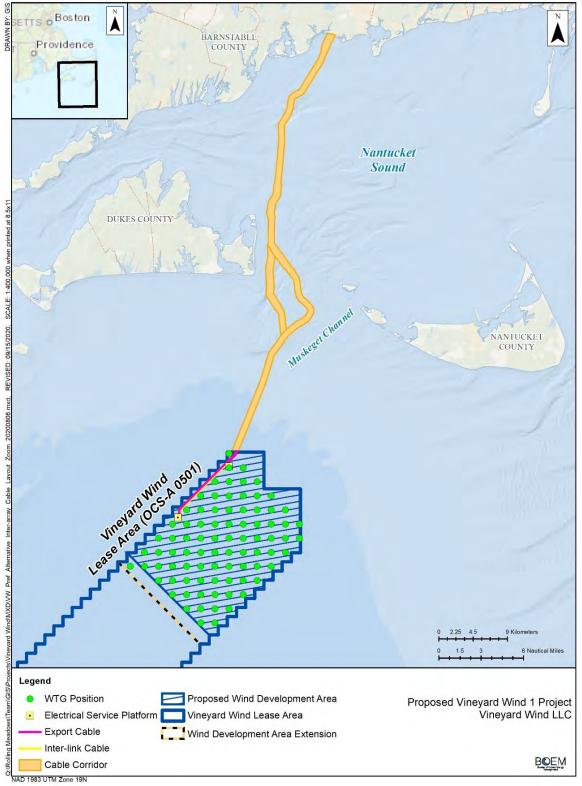
### 1.3.1. Marine Archaeological Resources APE

The depth and breadth of the seabed potentially impacted by any bottom-disturbing activities, constituting the marine archaeological resources portion of the APE, includes a conservative PDE that can accommodate a number of potential designs, whether monopile or jacketed foundations are used, installed by one or two heavy lift or jack-up vessel(s). This PDE includes a maximum expected vertical depth of disturbance for each WTG and/or ESP monopile structure of approximately 20 to 45 m (66 to 148 ft), with a diameter of approximately 7.5 to 10.3 m (25 to 34 ft). The seabed surface would have an additional scour protection radius of approximately 22 to 26 m (72 to 85 ft) around the base of each WTG foundation. A jacketed WTG structure would penetrate the seabed approximately 30 to 60 m (98 to 197 ft), have a footprint of approximately 18 to 35 m (59 to 148 ft), and have a scour protection radius of approximately 20 to 24 m (65 to 79 ft). A jacketed ESP structure would penetrate the seabed approximately 30 to 75 m (98 to 246 ft), have a footprint of approximately 18 to 45 m (59 to 148 ft), and have a scour protection radius of approximately 20 to 28 m (65 to 92 ft) (Epsilon Associates, Inc. 2020).

During construction of the WTGs and ESPs, jack-up vessels may be employed. The horizontal APE is a diameter around the implanted structure that may be disturbed and is anticipated to be between 200 and 250 m (656 and 820 ft). The vertical depth of disturbance is considered to be less than the monopile and jacketed foundation depth described above. Anchoring activities, if required, would be confined within the Offshore Export Cable Corridor (OECC), which is typically 810 m (2,657 ft) wide but ranges up to 1,000 m (3,280 ft) wide in some areas where more maneuverability may be required. Anchored vessels will not be employed as primary construction and installation vessels in the Wind Development Area (WDA). Any anchoring activities that take place within the WDA will be confined to the APE and any disturbance to the seabed floor from vessel anchors is expected to be limited to 3 m or less (Epsilon Associates, Inc. 2019). The vertical disturbance to the seabed from vessel anchors is expected to be less than 3 m (10 ft). Many deep-water operations are anticipated to make use of dynamically positioned vessels with no anticipated seabed or subsurface impact. Figure 2 depicts the marine archaeological resources APE for activities within the WDA portion of the lease area.

Cabling of the proposed Project is expected to use two or more methods with different bottom disturbances, including installation by jet plow, as well as by a vertical injector installation tool in some locations, which has a narrower width of disturbance than a jet plow, and thus reduces seabed impacts. The primary vertical impact from the cable installation occurs over a 1 m (3.3-ft) wide cable installation trench projected to range between 1.5 and 2.5 m (5 and 8 ft) deep. Minor disturbance may occur from up to 1 to 2 m (3.3-6.6 ft) wide from the tracks or skids of the cable installation equipment. A dredge/ trenching device is expected to be necessary in some sections of the route and may excavate a 20 m (66 ft) wide corridor to a depth of 4.5 m (14.7 ft) prior to cable installation and cast dredged material within the OECC. It is anticipated that dredging would occur along the OECC until the hopper was filled to an appropriate capacity. The dredging device would then sail several hundred meters away (while remaining within the 810 m [2,657 ft] corridor) and bottom dump the dredged material. In areas with difficult seabed conditions where full cable burial is hard to achieve, cable protection (such as concrete mattresses, rock placement or half-shell pipes [or similar]) may overlay the cable. The maximum dimensions of the protective covering are expected to be a 9 m (29.5 ft) swath, 4.5 m (15 ft) to each side of the cable. Figure 3 depicts the marine archaeological resources APE for activities within the cable route.

According to 30 CFR Part 585 and other BOEM requirements, Vineyard Wind would be required to remove or decommission all installations and clear the seabed of all obstructions created by the proposed Project. All facilities would need to be removed 15 ft (4.6 m) below the mudline (30 CFR § 585.910(a)). Under these requirements, Vineyard Wind would have to complete decommissioning within 2 years of termination of the lease and either reuse, recycle, or responsibly dispose of all materials removed.



Note: The inter-array cable layout shown is an example, and the final layout and location of the cables would be located within the approved PDE. The up to 84 WTGs would be located within 100 of 106 locations presented as part of the Vineyard Wind PDE, and the cable route from the WDA to Covell's Beach would follow one of two options through Muskeget Channel.

Figure 2. Marine Archaeological Resources APE for Activities within the Lease Area

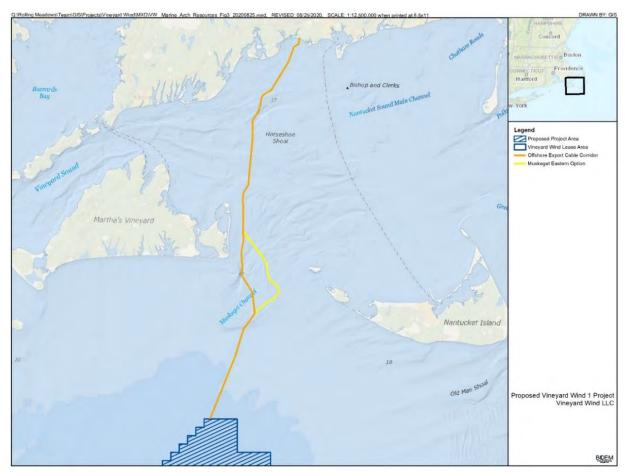


Figure 3. Marine Archaeological Resources APE for Activities within the Cable Route

## 1.3.2. Terrestrial Archaeological Resources APE

The APE for terrestrial archaeological resources includes areas potentially impacted by any ground disturbing activities associated with the construction and operation of the proposed Project. The APE is presented as a conservative PDE and includes the landfall site, underground cable routes, the substation site, and equipment laydown areas. The depth and breadth of potential ground disturbing activities is described below for each location. Figure 4 depicts the terrestrial archaeological resources APE for the landfall site in detail. Figure 5 depicts the terrestrial archaeological resources for the landfall site, onshore cable route, and onshore substation site.



Figure 4. Terrestrial Archaeological Resources APE for Covell's Beach Landfall Site

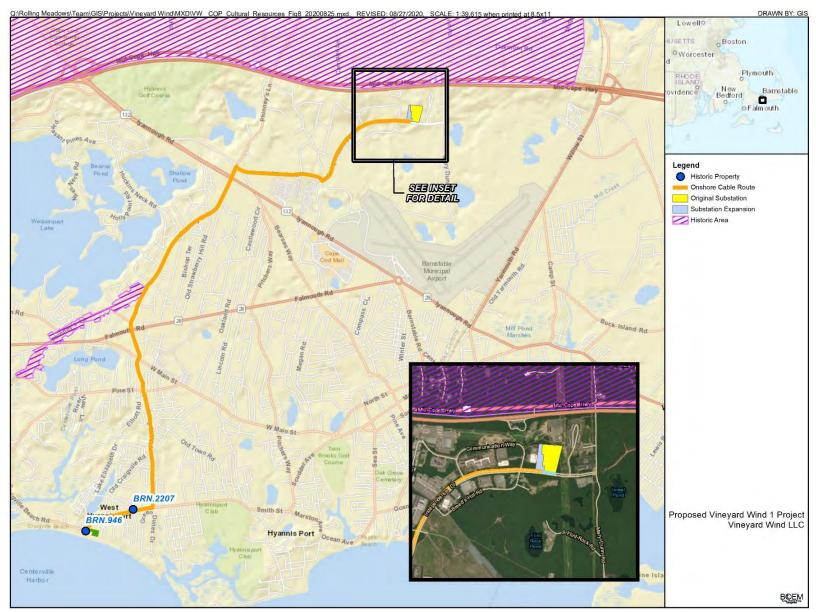


Figure 5. Overview of Terrestrial Archaeological Resources APE

#### 1.3.2.1. Covell's Beach Landfall Site

The APE for the Covell's Beach landfall site is specified as follows. At the Covell's Beach landfall site, the horizontal directional drilling (HDD) rig and its supporting equipment would occupy approximately 0.8 acre of the paved staging area in the eastern end of the 2-acre Covell's Beach parking lot. The following proposed Project elements would require excavation into the parking lot:

- At the upper end of the parking lot, two transitional cable joint bays (one per landfall power cable), each approximately 6 m wide by 18.9 m long (20 ft wide by 62 ft long) by 2 m (6.5 ft) deep.
- Immediately adjacent to each joint bay, two fiber optic cable vaults (one fiber optic cable per landfall power cable), each approximately 1.8 m (6 ft) long by 1.2 m (4 ft) wide by 1.5 m (5 ft) deep.
- Approximately 9.1 m (30 ft) from the seaward edge of the parking lot, two HDD entry pits (one per landfall cable duct), each approximately 1.5 m (5 ft) wide by 1.5 m (5 ft) long by 1 m (3.3 ft) deep.
- From each temporary HDD entry pit, a 46 to 76 centimeters (cm) (18 to 30 inches) diameter high-density polyethylene (HDPE) pipe with a ground-disturbance diameter of 91 cm (36 inches) would be installed via HDD for use in housing the export cables, which would intersect with the onshore cable route. HDPE conduits would run beneath the parking lot, beach, and intertidal zone, emerging at an exit point approximately 305 m (1,000 ft) offshore. The HDD conduit would be approximately 6.7 m (22 ft) beneath the middle of the beach. At its deepest point, the conduit would be approximately 9.1 m (30 ft) below the seafloor.
- Between the HDD entry pit and the joint bay, the two export cables would be installed in open trenches measuring approximately 1.8 m (6 ft) in depth, 1.2 m (4 ft) in width at the bottom, and 2.4 m (8 ft) in width at the top.
- After the export cables leave the two joint bays, they would be housed inside the proposed concrete encased duct bank of eight ducts in a 4 x 2 array (six for cables + two spares). Overall, concrete duct bank width would be 1.5 m (5 ft) and overall duct bank height would be 0.8 m (2.5 ft). The duct bank leaving Covell's Beach would be installed with 0.9 m (3 ft) of cover in an open trench with approximate trench depth of 1.7 m (5.5 ft) and approximate trench width (at the top) of 3 m (10 ft). The duct bank would leave the paved parking area and cross a short segment of unpaved area between Craigville Beach Road and the northwest corner of the parking lot. The duct bank would then follow roadways; the dimensions would be as described below under the sections discussing the onshore cable routes.

### 1.3.2.2. Onshore Cable Route

The APE for the onshore cable route associated with the Covell's Beach landfall site is the Town of Barnstable right-of-way (ROW) along the proposed onshore cable route. As described further below, the disturbance within the ROW would be 3.4 m (11 ft) wide and 2.4 m (8 ft) deep for the typical trench width to install the duct bank, or up to 4.3 m (14 ft) wide and 3.7 m (12 ft) deep where splice vaults are necessary. Both the duct bank and the splice vaults may be installed anywhere within the Town of Barnstable ROW; therefore, the entire ROW along the onshore export cable route (OECR) is considered the APE, although only a portion of the ROW would actually be disturbed.

The proposed underground cable route would be installed within HDPE or polyvinyl chloride pipes or sleeves encased in concrete duct banks connecting from the Covell's Beach Landfall site to the substation

site. The proposed duct banks would be formed using cast-in-place concrete installed in open trenches measuring approximately 2.4 m (8 ft) in depth, 1.8 m (6 ft) in width at the bottom, and 3.4 m (11 ft) in width at the top. Existing conditions within paved roadways would dictate the orientation of the duct bank, which would be either 0.8 m (2.5 ft) wide by 1.5 m (5 ft) deep or 1.5 m (5 ft) wide by 0.8 m (2.5 ft) deep. In locations where splice vaults are necessary, the excavated area would be larger, approximately 4.3 m (14 ft) wide by 15.2 m (50 ft) long and 3.7 m (12 ft) deep, to accommodate pre-cast concrete splice vaults, which typically are 2.9 m (9.5 ft) wide by 10.8 m (35.5 ft) long and up to 2.9 m (9.5 ft) deep (outer dimensions). Thus, the maximum extent of disturbance within the APE (the Town of Barnstable ROW along the onshore cable route) is 4.3 m (14 ft) wide and 3.7 m (12 ft) deep.

### 1.3.2.3. Substation Site

The APE for the substation site is 8.1 acres of the total 8.6-acre site with a maximum ground disturbance of 4.6 m (15 ft) below the high peak of existing grade for the entirety of the roughly 8.1-acre area. Approximately 8.1 acres of the substation site would be cleared and graded; this proposed land clearing is limited only to what is needed to accommodate the substation. To complete finished site grades and to balance earth cuts and fills, several retaining walls would be required and excavation for and construction of these walls would be required as part of completing the site grading effort.

Construction at the substation site would also require excavation of areas required for major component foundations/footings and full volume containment, excavation of the drainage swales and basins required for site drainage, and excavation of the trench for the portions of the duct bank within the substation site.

## 1.3.2.4. Equipment Laydown and Staging Areas

Equipment laydown and staging areas would be set up along the proposed routes. As mentioned previously, for the Covell's Beach landfall site, the HDD rig and its supporting elements would be set up using an approximately 0.8-acre staging area in the eastern end of the 2-acre paved Covell's Beach parking lot. Additional staging areas may be necessary along the OECR. Any additional staging areas would either be paved or, if unpaved, would be at previously established, well-known staging areas that are already used to support construction projects. Within these established staging areas, no excavation or vegetation clearing would be required. It is expected that if additional staging areas are used, they would temporarily store items such as typical roadway construction equipment (excavators, backhoes, dump trucks, etc.), lengths of pipe, framing/support materials, etc. Any additional unpaved staging areas used would be existing, previously established staging areas that are used for multiple projects. Therefore, these staging areas would not be considered part of the terrestrial archaeological resources APE for the Project.

### 1.3.3. Viewshed APE

The viewshed from which renewable energy structures—whether located offshore or onshore—would be visible, constitutes the viewshed portion of the APE. Onshore, the viewshed APE includes a 0.25 mi boundary around the proposed onshore substation site (Figure 6); all other elements would be underground and would not be visible.

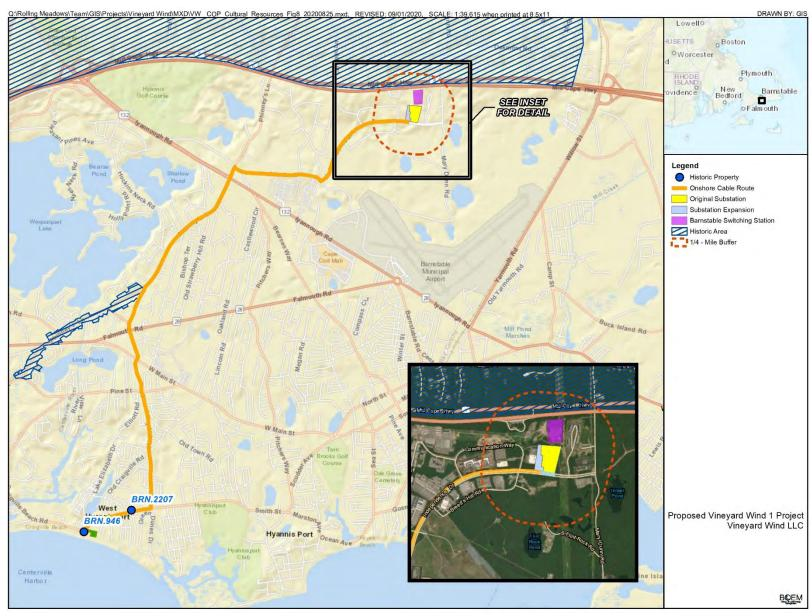


Figure 6. Onshore viewshed APE, Including 0.25-mile Boundary around Proposed Substation Site

Offshore, the viewshed APE (Figure 7) includes a boundary of 61.8 km (38.4 mi) around the WDA, conservatively determined as the distance at which no part of the WTGs would be visible due to the Earth's curvature and horizon line. This was based on an undertaking that uses 57, 14 MW WTGs, each of which with a maximum height of the blade tip of approximately 255 m (837 ft) and a 1.8 m (6 ft) observer height at the shoreline. At 61.8 km (38.4 mi), a target height of 255 m (837 ft) would be below the horizon line. At 1.8 m (6 ft) in height, an observer at the shoreline would perceive the horizon at 4,828 m (3 mi). With the height of 255 m (837 ft), a 61.8 km (38.4 mi) radius would ensure the entirety of the offshore structures would be below the horizon line.

Environmental conditions such as wave height, fog, rain, haze, and other factors were not considered in this calculation, but would serve to further limit visibility. The more visually substantial elements of the assemblies (the tower and nacelle) would extend to 496 ft (151 m) above mean low water line; these elements would be entirely below the horizon line at a distance of approximately 48.8 km (30.3 mi) for an observer situated on the shoreline.

The APE was refined for island coastal areas through Geographic Information System (GIS) viewshed analysis, and is shown on Figures 2, 3, 4, and 5 in the Vineyard Wind COP (Saratoga Associates, LLC. 2020). These areas of potential visibility "were then generated using a [GIS] viewshed calculation, which identifies the geographic area where a direct line of sight exists to the blade tip considering the curvature of the earth (with atmospheric refraction) and accounting for obstructions including topography, built, structures, and vegetation." It is important to note that the Historic Properties VIA (Epsilon Associates, Inc. 2020; Saratoga Associates, LLC. 2020) area of impact identifies where there is a theoretical line of sight to the Project and does not identify the degree to which the Project may be visible, if at all, or the number of WTGs that may be visible from any affected location. "The VIA area of impact also does not consider the mitigating factors of atmospheric visibility, the limits of visual acuity, and ocean waves, or the reduction in apparent size of the WTG over increasing distance" (Epsilon Associates, Inc. 2020).

As described above, the undertaking would allow for up to 84 WTGs to be installed in the 106 originally proposed positions, would eliminate six of the potential WTG positions in the northern-most portion of the Project area, and would require that the WTG layout be arranged in an east-west orientation with all WTGs spaced at a minimum of 1 nm apart. The undertaking would reduce the visual impact of the Project as well as the potential conflicts with existing ocean uses that include navigation and commercial fishing. Although the undertaking would allow up to 84 WTGs, the evaluation of visual effects is based on an undertaking that uses the tallest (and therefore the most potentially visually impactful) WTGs proposed by Vineyard Wind: 57, 14 MW WTGs.

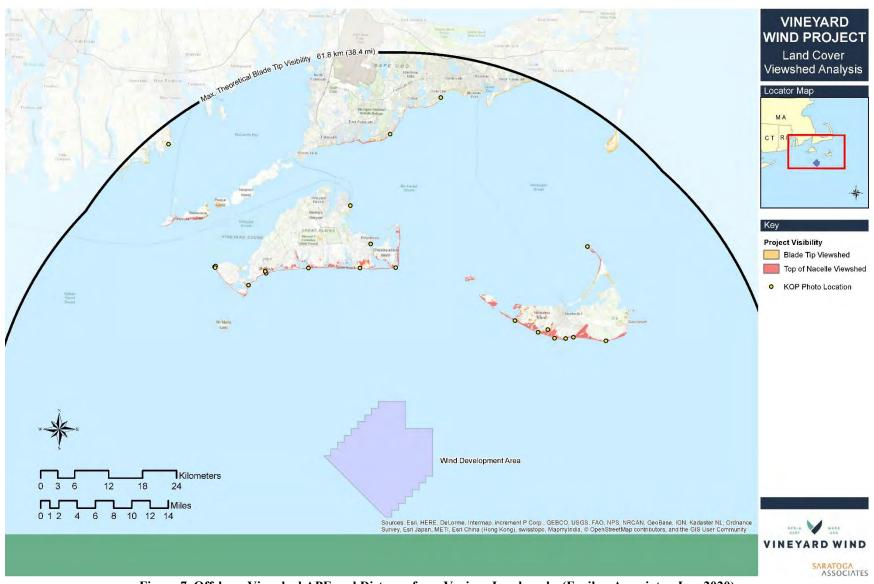


Figure 7. Offshore Viewshed APE and Distance from Various Landmarks (Epsilon Associates, Inc. 2020)

### 2. Steps Taken to Identify Historic Properties

## 2.1. Technical Reports

To support the identification of historic properties within the APE, Vineyard Wind has provided survey reports detailing the results of multiple cultural resource investigations within the terrestrial, marine, and viewshed portions of the APE. Table 2 provides a summary of these efforts to identify historic properties and the results/key findings of each investigation. BOEM has reviewed all of the reports summarized in Table 2 and found them to be sufficient.

Collectively, BOEM finds that these reports represent a good faith effort to identify historic properties within the Project APE. All of the documents summarized in Table 2 have been shared with consulting parties and are hereby incorporated by reference.

BOEM has reviewed the reports summarized in Table 2 and has reached the following conclusions:

- The marine archaeological investigations include surveys of most areas of potential seafloor disturbance following BOEM's *Guidelines for Providing Archaeological and Historic Property Information Pursuant to 30 CFR Part 585*. BOEM has reviewed the final marine archaeological survey report and, for portions of the APE that have been surveyed, has determined that the data are sufficient for identifying historic properties within the marine APE. Some areas within the of the marine archaeology portion of the APE have not yet been surveyed (see Section 1.2). These will be surveyed in a phased identification and evaluation process specifically provided for in the memorandum of agreement that will be executed for this undertaking, pursuant to 36 CFR 800.6, and as authorized per §800.4(b)(2).
- BOEM has reviewed all of the terrestrial archaeological reports submitted to date and has determined that the investigations summarized in the reports are sufficient for identifying historic properties within the terrestrial archaeology portion of the APE.
- BOEM has reviewed the visual impact assessment with visual simulations and the assessment of visual effects to historic properties for the entire PDE and determined that the studies and reports are sufficient for identifying and assessing effects to historic properties within the visual APE. BOEM finds that the APE for potential visual effects analyzed is appropriate for the scale and scope of the undertaking. BOEM further finds that the inventory of historic properties is sufficient to consult on the undertaking, and represents a good faith effort to identify historic properties within the viewshed APE potentially affected by the undertaking, as defined at 36 CFR 800.4.

In addition to the conclusions summarized above, BOEM has found that the assessment of effects to historic properties within the marine (where identification of the historic properties has been completed), terrestrial, and viewshed portions of the APE contained within these reports is sufficient to apply the criteria of adverse effects and to continue consultations with consulting parties for resolving adverse effects to historic properties.

Table 2. Summary of Cultural Resources Investigations Performed by Vineyard Wind in the Terrestrial, Marine, and Visual APE

| Portion of the APE | Report   | Description  | Key Findings / Recommendations  |
|--------------------|--|--|---|
| Onshore            | Upland Cabling Routes<br>Archaeological Due Diligence<br>Report (PAL 2017).  | A desktop study of known archaeological sites within 0.8 km (0.5 mi) of the Preferred and Notice Alternative upland cable routes, as well as six variants and one substation parcel, in Barnstable and Yarmouth.                             | Previous cultural resource investigations identified 29 pre-contact and two post-contact period archaeological sites within 0.8 km (0.5 mi) of the studied routes. One archaeological site was previously identified within and/or adjacent to the western routes; six archaeological were previously identified within and/or adjacent to the eastern routes.  |
| Onshore            | Archaeological<br>Reconnaissance Survey:<br>Vineyard Wind Upland<br>Cabling Project (Ritchie<br>2018a).  | A reconnaissance survey of the proposed Vineyard Wind upland cabling Preferred Route, the Noticed Alternative Route, four Preferred Route variants (Variants 1, 2, 3, and 5), one Noticed Alternative variant (Variant 1), and a substation. | The report identified zones of high archaeological sensitivity in the southern ends of the Preferred Route and of the Noticed Alternative Route in Barnstable and West Yarmouth. Vineyard Wind's cultural resources consultant recommended archaeological monitoring of proposed Project construction activities within the identified zones of high and moderate archaeological sensitivity along existing roads in the proposed Project area. The report recommended an intensive archaeological survey for the proposed substation at the Barnstable Switching Station.                    |
| Onshore            | Intensive Archaeological<br>Survey: Proposed Substation<br>Vineyard Wind Upland<br>Cabling Project (Ritchie<br>2018b).   | An intensive archaeological survey within the proposed 6.4-acre substation.  | The report presented two isolated finds: a small stemmed point of Late to Transitional Archaic (5000-2500 before present [B.P.]) or Early Woodland Period (2500-1600 B.P.) and a piece of quartz chipping debris. Sampling around these find spots did not yield any other pre-contact cultural material and the finds are not considered to be potentially significant cultural resources. No additional archaeological investigations of the proposed substation location are recommended. Massachusetts Historical Commission also reviewed the report and concurred with its conclusions. |
| Onshore            | Intensive (Locational) Archaeological Survey Technical Report for the Vineyard Wind 1 Onshore Substation: Results of the Additional Intensive Survey for the Proposed Substation Vineyard Wind 1 Upland Cabling Project, Independence Drive (Ritchie 2020) |  | This addendum report presented findings from a survey of the 0.64-acre wooded, undeveloped portion of the larger 2.2-acre expansion. Vineyard Wind's cultural resources consultants considered the remaining 1.56-acres in the expansion to have low archaeological sensitivity and did not survey the area due to its developed nature. No pre- or post-contact period cultural resources were identified during their sampling, and no additional archaeological investigation is recommended.  |
| Offshore           | Marine Archaeological<br>Services in Support of the<br>Vineyard Wind Construction<br>and Operations Plan (Tuttle,<br>Donta, and Scholl 2018).  | A desktop study/analysis and marine remote sensing surveys of portions of the WDA and OECCs.   | The report documented that the submerged project area has potential for retaining evidence of human activity prior to sea level rise, and this potential is bound by time and distance from the present shoreline; the entire region was subaerial during the Paleoindian, with marine transgression rapidly covering the landscape during the Archaic and early Woodland periods. One shipwreck was found in the WDA that was recommended for avoidance as a potentially significant cultural resource.  |

| Table 2. Sum         | Table 2. Summary of Cultural Resources Investigations Performed by Vineyard Wind in the Terrestrial, Marine, and Visual APE (Continued)                     |   |   |
|----------------------|---|---|---|
| Portion of th<br>APE | e Report  | Description   | Key Findings / Recommendations  |
|                      | Marine Archaeological<br>Services in Support of the<br>Vineyard Wind Offshore<br>Wind Energy Project<br>Construction and Operations<br>(Tuttle et al. 2019) | geophysical and geotechnical marine surveys of the  | The marine surveys identified two shipwrecks in the WDA and five additional debris scatters interpreted as potential shipwrecks along the OECC. The analysis of geophysical and geotechnical data indicated that there are submerged ancient landforms within the proposed Project area that have the potential to contain pre-contact Native American archaeological resources. Avoidance of the wreck sites and debris fields is recommended. If avoidance is not possible, further investigations are recommended to determine their significance.   |
|                      |   |   | Similarly, identified ancient landform features are archaeologically sensitive and avoidance is recommended. If avoidance is not possible, additional investigations are recommended to determine significance.   |
| Offshore             | Addendum to Volume II- C [of the COP]: Marine Archaeological Report (Epsilon Associates, Inc. 2019).  | areas to a depth of 14.7 ft (4.5 m), so that the total  | The addendum defines avoidance areas within the potential deeper dredge areas that are either below the ravinement surface (and thus may represent intact sediments) or are within interpreted ancient landform features. The avoidance areas associated with dredging or deeper cable installation to 26.2 ft (8 m) are spatially connected to areas previously identified for avoidance.  |
| Viewshed             | Vineyard Wind Historic<br>Properties Visual Impact<br>Assessment (Epsilon<br>Associates, Inc. 2018).  | A study evaluating visual impacts to historic properties through a GIS-based computer simulation and field-based study. The study also assessed potential adverse effects to historic properties based on the view of the WDA from historic properties and landscapes on Martha's Vineyard and Nantucket. | The report identified a variety of historic properties that the proposed Project may affect. However, the report concluded no adverse visual impacts due to changes in their setting as a result of the proposed Project due to the limited area within the properties where the WDA will be visible as well as the limited visibility due to weather conditions.   |
| Viewshed             |   | A report of visual impact assessment designed to identify potential visibility of the proposed Project and objectively determine the difference in landscape quality with and without the proposed Project in place.  | The widest portion of the WTG (foundation and deck) would be substantially below the visual horizon and would not be visible for most WTGs from most key observation points. In addition, given the narrow width of the tower and rotor combined with the distance from the viewpoints, these elements of the WTG would be minimally discernible by the naked eye in the best visibility conditions (a clear, low humidity day) and not detectable in haze or fog typical of this marine landscape. Overall, visual impacts to onshore viewers of WTGs in daylight would be expected to be minor. |

| Portion of the | Report   | Description   | Key Findings / Recommendations  |
|----------------|--|---|---|
| APE            |  |   |   |
| Viewshed       | Impact Assessment Addendum   | An addendum report to the original Saratoga Associates report from 2018. This addendum assesses the potential visibility of the proposed Project using the maximum 14 MW WTG modification noted in the updated PDE and compares this with the original 8 to 10 MW WTG noted in the original PDE. The study includes a revised APE and revised visual simulations.   | The addendum report presents the same conclusions as the original report because at distances greater than 23 km (14 mi.), the visual difference between the scenarios is negligible. While there is no clear advantage in one alternative over the other, the modified envelope scenario results in a 43% reduction in the total number of vertical elements within view. The height difference between the initial envelope and the modified envelope is nominal. Given the nominal difference in perceptible height, the introduction of a greater number of visual elements under the initial envelope may be considered the maximum impact scenario. However, under both scenarios, visual impacts to onshore viewers of WTGs would be expected to be minor. |
| Viewshed       | Vineyard Wind Historic<br>Properties Visual Impact<br>Assessment (Epsilon<br>Associates, Inc. 2020).               | A revised study of the original Epsilon Associates, Inc. report from 2018 using 8 to 14 MW WTG sizes to incorporate changes noted in the revised Project design envelope. This study assesses the potential visual effects of the Vineyard Wind 1 Project on historic properties within the Project's APE through GIS-based viewshed calculation, photo simulations, and field observations. The study also evaluated potential adverse effects to the viewshed from these historic properties. | The report determined that construction of the Vineyard Wind 1 Project would adversely affect the viewshed from the Gay Head Light, the Chappaquiddick Island TCP, and the Nantucket NHL. The report concluded that distance and weather conditions render the WDA not visible during many times of the year.   |
| Viewshed       | Visual Effects Assessment for<br>the Vineyard Wind 1 Project<br>under NHPA Section 106 of<br>the National Historic | A report assessing the cumulative visual effects of<br>the Vineyard Wind 1 Project and other reasonably<br>foreseeable offshore wind projects on the three<br>adversely affected historic properties noted in the<br>2020 Historic Properties Visual Impact Assessment<br>A GIS-based cumulative viewshed model was used<br>to quantify the number of WTGs theoretically  | The report determined that the Vineyard Wind 1 Project would account for less than 10% of the cumulative effects on the Gay Head Light, about 25% of the cumulative effects on the Chappaquiddick Island TCP and the Nantucket NHL. The other offshore wind projects accounted for a greater proportion of the cumulative effects on these historic properties. However, both the Vineyard Wind 1 Project and the other offshore wind projects only affect the setting of these historic properties, and the effects to the setting do not diminish the historic properties' integrity to the extent that it would disqualify them from NRHP-eligibility.   |

#### 2.2. Consultation and Coordination with the Parties and Public

## 2.2.1. Early Coordination

Since 2009, BOEM has coordinated OCS renewable energy activities offshore Massachusetts with its federal, state, local, and tribal government partners through its Intergovernmental Renewable Energy Task Force. Additionally, BOEM has met regularly with federally recognized tribes that may be affected by renewable energy activities in the area since 2011, specifically during planning for the issuance of leases and review of site assessment activities. BOEM also hosts public information meetings to help keep interested stakeholders updated on major renewable energy milestones. Information pertaining to BOEM's Massachusetts Intergovernmental Renewable Energy Task Force meetings is available at <a href="https://www.boem.gov/Massachusetts-Renewable-Energy-Task-Force-Meetings/">https://www.boem.gov/Massachusetts-Renewable-Energy-Task-Force-Meetings/</a> and information pertaining to BOEM's stakeholder engagement efforts is at <a href="https://www.boem.gov/renewable-energy/state-activities/public-information-meetings">https://www.boem.gov/renewable-energy/state-activities/public-information-meetings</a>.

### 2.2.2. NEPA Scoping and Public Hearings

On March 30, 2018, BOEM announced its Notice of Intent (NOI) to prepare an environmental impact statement (EIS) for the Vineyard Wind COP. This purpose of the NOI was to solicit input on issues and potential alternatives for consideration in the Vineyard Wind COP EIS. Throughout the scoping process, federal agencies, state, tribal, and local governments, and the general public had the opportunity to help BOEM determine significant resources and issues, impact-producing factors, reasonable alternatives, and potential mitigation measures to be analyzed in the EIS, as well as provide additional information. BOEM also used the NEPA commenting process to allow for public involvement in the NHPA Section 106 consultation process (54 U.S.C. 300101 et seq.), as permitted by 36 CFR 800.2(d)(3). Through this notice, BOEM announced its intention to inform its NHPA Section 106 consultation using the NEPA commenting process and invited public comment and input regarding the identification of historic properties or potential effects to historic properties from activities associated with approval of the Vineyard Wind COP.

Additionally, BOEM held public scoping meetings, which included specific opportunities for engaging on issues relative to NHPA Section 106 for the Vineyard Wind COP at the following places and dates:

- New Bedford, Massachusetts, Monday, April 16, 2018
- Martha's Vineyard, Massachusetts, Tuesday, April 17, 2018
- Nantucket, Massachusetts, Wednesday, April 18, 2018
- Hyannis, Massachusetts, Wednesday, April 18, 2018
- Kingston, Rhode Island, Thursday, April 19, 2018

Through this NEPA scoping process, BOEM received comments related to cultural, historic, archaeological, or tribal resources. These are presented in BOEM's EIS Scoping Report, available at <a href="https://www.boem.gov/VW-EIS-Scoping-Report/">https://www.boem.gov/VW-EIS-Scoping-Report/</a>, and are summarized as follows:

- Potential for visual impacts on Nantucket's economy and historic buildings, places, and districts, especially from Madaket Beach in the west to Sconset Beach in the east.
- Consultation with the Nantucket Historic District and the Nantucket Historical Commission should be performed due to the high cultural and historic sensitivity of the island.

- Coordination with the potentially affected tribes in determining whether any of the proposed lease areas are historically, culturally, or spiritually important.
- BOEM should document coordination pursuant to Executive Order 13175 in the EIS and that BOEM should work with federal agencies involved in the proposed Project to determine the lead agency for consultation for impacts from the proposed Project on land and the ocean.
- Tribes have requested the opportunity to participate when archaeology work is being conducted, as opposed to being invited to discuss results after fieldwork has been completed. The recommendation is for BOEM work to promote this level of coordination for the proposed Project.
- Strobing or blinking nighttime lighting systems, as are standardly installed on WTGs, are incongruous with Nantucket's lighting regulations and would negatively impact the island's cultural identity of historic and environmental preservation.

On December 7, 2018, BOEM published a Notice of Availability for the DEIS for the COP submitted by Vineyard Wind. As part of this process, BOEM held public hearings from February 11-15, 2019, in Rhode Island and Massachusetts at the following places and dates:

- Nantucket, Massachusetts, Monday, February 11, 2019
- Martha's Vineyard, Massachusetts, Tuesday, February 12, 2019
- Hyannis, Massachusetts, Wednesday, February 13, 2019
- New Bedford, Massachusetts, Thursday, February 14, 2019
- Narragansett, Rhode Island, Friday, February 15, 2019

The public comment period closed on February 22, 2019.

On June 12, 2020, BOEM supplemented the 2018 DEIS in response to the comments received during the NEPA process and in coordination with cooperating agencies. This supplement assessed reasonably foreseeable effects from an expanded cumulative activities scenario for offshore wind development, previously unavailable fishing data, a new transit lane alternative, and changes since publication of the DEIS to the Project's design. BOEM held another series of public hearings from June 26-July 9, 2020 on the following dates:

- Friday, June 26, 2020
- Tuesday, June 30, 2020
- Thursday, July 2, 2020
- Tuesday, July 7, 2020
- Thursday, July 9, 2020

Due to the COVID-19 restrictions, all of these public hearings were held virtually. The public comment periods closed on July 27, 2020. The input received via this process was used to inform preparation of the Final EIS (FEIS).

### 2.2.3. NHPA Section 106 Consultations

After receipt of the COP submission from Vineyard Wind, BOEM contacted 65 governments and organizations, providing information on the proposed Project and inviting them to be a consulting party to

the NHPA Section 106 review of the COP (Appendix A-1). Entities that responded to BOEM's invitation or were subsequently made known to BOEM and added as consulting parties are listed in Appendix A-2. BOEM initiated NHPA Section 106 consultation with letters to these entities on June 7, 2018, and held an initial NHPA Section 106 consultation meeting by webinar on June 26, 2018. Additionally, BOEM held government-to-government consultation meetings with the Mashantucket Pequot Tribe, the Mohegan Tribe of Connecticut, and the Narragansett Indian Tribe on August 21 and 22, 2018. BOEM held a government-to-government consultation meeting with the Mashpee Wampanoag Tribe on February 14, 2019, and requested a government-to-government consultation meeting with the Wampanoag Tribe of Gay Head Aquinnah; a staff-level meeting was held on April 3, 2019. In these letters and consultation meetings, BOEM requested information from consulting parties on historic properties that may be potentially affected by the proposed undertaking.

On October 16, 2018, BOEM shared with consulting parties the preliminary terrestrial archaeological resources report, the preliminary marine archaeological resources report, the complete visual impact assessment and visual simulations report, and the complete report assessing effect to historic properties within the viewshed APE. BOEM additionally held a NHPA Section 106 consultation meeting on November 7, 2018, on the island of Nantucket, Massachusetts, to review the results of the visual effects assessment on historic properties.

BOEM held a subsequent NHPA Section 106 consultation meeting on April 2, 2019, in Hyannis, Massachusetts, to discuss options for resolving adverse effects to two historic properties, the Nantucket NHL and the Gay Head Light, and to discuss Project impacts to submerged ancient landforms identified within the marine APE that BOEM has now determined—in consultation—to be contributing elements to the Nantucket Sound TCP or individual historic properties located on the OCS outside of the Nantucket Sound TCP. At the conclusion of the April 2 meeting, the consulting parties requested additional time to provide proposals to mitigate adverse effects to the Nantucket NHL. BOEM agreed, and requested that interested consulting parties submit mitigation proposals for effects to the Nantucket NHL to BOEM by April 19, 2019, so they could be included on the agenda for a follow up discussion on April 30, 2019. In addition, the consulting Native American tribes at the April 2 meeting requested that BOEM organize a webinar for the tribes to discuss the submerged ancient landforms identified within the marine APE, and effects to them as contributing elements to the Nantucket Sound TCP. The tribes requested that during the webinar Vineyard Wind and their cultural resources consultants provide a more detailed review of the ancient landforms identified in the marine APE discuss how the project might adversely affect them.

On April 30, 2019, BOEM held a NHPA Section 106 webinar with consulting parties to discuss the proposals submitted by the consulting parties to mitigate adverse effects to the Nantucket NHL. During the April 30 webinar, BOEM and the consulting parties discussed the proposed mitigation measures for resolving adverse effects to the Nantucket NHL. The consulting parties were unable to reach an agreement on how to mitigate adverse visual effects to the Nantucket NHL.

On May 8, 2019, Vineyard Wind and BOEM held a NHPA Section 106 webinar with the consulting federally recognized tribes. During the May 8 webinar, Vineyard Wind and their consultants provided a detailed review of the ancient landforms identified during geotechnical and geophysical surveys of the marine APE and discussed those that could and could not be avoided. After the Vineyard Wind presentation, BOEM presented a proposal to mitigate adverse effects to submerged ancient landforms by using geotechnical cores collected by Vineyard Wind to develop a paleoenvironmental reconstruction of Nantucket Sound's Late Pleistocene/Early Holocene (ca. 20,000 to 6,000 years ago) landscape.

On June 10, 2019, BOEM held a conference call with the state-recognized Chappaquiddick Wampanoag Tribe regarding their comments on the initial Finding, namely that Chappaquiddick Island should be

treated as a historic property that may be adversely visually affected, as well as concerns over potential effects to salt ponds that could change their fish and shellfish production.

On June 26, 2019, BOEM held a consultation meeting in Hyannis, Massachusetts, with the Mashpee Wampanoag Tribe, Wampanoag Tribe of Gay Head (Aquinnah), and Mashantucket (Western) Pequot Tribal Nation to present and discuss the proposed paleoenvironmental reconstruction research study intended to serve as a mitigation measure for adverse effects on the unavoidable ancient landforms. The consulting tribes in attendance voiced their concerns about the proposed Project and potential future projects. They agreed that the proposal was a good start, but expressed a number of concerns and requests moving forward. The meeting was concluded with a general agreement among the tribes that additional discussions about mitigations, beyond the proposed research study, were needed through government-to-government meetings. The consulting tribes were provided with a deadline of July 2, 2019, for the submission of any additional mitigation proposals or suggestions for improving the paleoenvironmental reconstruction research study mitigation.

On April 24, 2020, BOEM sent a letter via email to all consulting parties, notifying them that the Vineyard Wind 1 Project National Historic Preservation Act NHPA Section 106 consultation process would resume during the upcoming months. In addition, BOEM requested information regarding consulting parties' specific limitations and challenges as a result of the COVID-19 pandemic that would affect their ability to participate in the NHPA Section 106 consultations, any changes to their preferred means of communication, and how they preferred to receive documents.

On May 11, 2020, BOEM made follow-up phone calls to the consulting parties who had not provided responses to the COVID-19 update email.

On July 8th, 2020, BOEM held a NHPA Section 106 consultation meeting webinar to discuss a number topics that included changes to the design envelope since the last meeting, a review of the Historic Properties Visual Impact Assessment and the Historic Properties Cumulative Visual Effects Assessment reports, the status of the paleo-environmental mitigation proposal to resolve adverse effects to submerged ancient landforms, and a review of a BOEM document previously submitted to consulting parties entitled the Best Practices For Drafting Mitigation Proposals To Resolve Adverse Visual Effects As Part Of The National Historic Preservation Act Section 106 Review Process. During the meeting's discussion periods, a number of consulting parties raised additional questions about the studies. At the conclusion of this meeting, BOEM emphasized that revised mitigation proposals were due July 22, 2020. In response to concerns about the tight schedule and outstanding issues pertaining to the proposed Project's visual simulations, BOEM proposed to organize a subsequent webinar with BOEM's landscape architect and Vineyard Wind's consultants. This would allow consulting parties to ask questions about visual impact assessment methodologies and techniques, visual simulations, GIS based viewshed modeling, and other topics related to assessing visual impacts.

On July 20, 2020, BOEM held a facilitated Q&A session via Zoom conference call with the consulting parties to address a number of issues and concerns raised during the July 8, 2020, consultation meeting and answer any additional questions. This session was led and attended by subject matter experts from BOEM, Environmental Resources Management, Inc., Vineyard Wind, Saratoga Associates, and Epsilon Associates, Inc. who presented detailed discussions of topics that included the differences between the NEPA and the NHPA Section 106 processes, visual impact assessments and the associated viewsheds and simulations, and a general discussion of Vineyard Wind's visual impact assessment. This was then followed by facilitated Q&A and listening sessions.

On August 18, 2020, BOEM held a facilitated discussion with the federally recognized tribes, the state-recognized Chappaquiddick Wampanoag Tribe, and the Massachusetts Historical Commission to discuss

BOEM's proposal to mitigate the adverse effects to the 19 ancient landforms affected by the proposed Project. This discussion was used as an opportunity for BOEM to introduce three additional potential mitigation measures and receive feedback from the tribes about these proposals. Several tribal consulting parties offered comments about the proposed mitigation options and also that requested additional archaeological investigations be conducted. The meeting concluded with an understanding that discussions would continue within the respective consulting parties' organizations and additional comments would be offered upon further review of the newly proposed mitigation options.

BOEM intends to have one final consultation meeting with all parties to receive final input about BOEM's plans for mitigations.

# 2.3. Consulting Parties' Comments on Initial Finding of Adverse Effect, June 2019 Revised Finding of Adverse Effect, and Subsequent to these Review Periods

On April 10, 2019, BOEM submitted an initial Finding of Adverse Effect for the Vineyard Wind COP to the NHPA Section 106 consulting parties for review and comment and made this documentation available for public inspection on its website. The initial Finding of Adverse Effect determined that approval of the Vineyard Wind COP would result in adverse effects on the Gay Head Light and the Nantucket NHL. The review and comment period for the initial Finding of Adverse Effect closed on May 15, 2019. Eighteen individual consulting parties or members of the public provided comments on the initial Finding of Adverse Effect. Table 3 provides a summary of comments provided by consulting parties. A more detailed summary of each consulting parties' comments can be found in Appendix B-1.<sup>3</sup> In response to these comments, BOEM made edits to the initial Finding that include the following changes:

- BOEM revised its initial Finding of an indirect adverse visual effect on the Gay Head Light and the Nantucket NHL to be a direct adverse visual effect (see Sections 3.1 and 3.2);
- Based on information provided by the state-recognized Chappaquiddick Wampanoag Tribe, which is a consulting party to the NHPA Section 106 review, BOEM concluded that there would be direct adverse effects visual effects to multiple traditional cultural places comprising the Chappaquiddick Island TCP, a newly identified property potentially eligible for the National Register of Historic Places (NHRP) (see Section 3.3);
- Based on BOEM's review of analysis provided in Epsilon Associates, Inc. 2018, Saratoga Associates 2018, Tuttle et al. 2018, and Tuttle et al. 2019, and based on consultations conducted thus far, BOEM has concluded that there would not be an adverse *visual* effect to the Nantucket Sound TCP.
- BOEM determined that there would be adverse *physical* effects—including irreversible damage—to 19 unavoidable submerged ancient landforms located within the OECC and WDA. Twelve of the unavoidable submerged ancient landforms are located within the Nantucket Sound TCP and are considered contributing elements to the TCP. The remaining seven unavoidable submerged ancient landforms are located outside of the Nantucket Sound TCP on the OCS.

Table 4 provides a summary of the comments provided by consulting parties on these revisions to the Finding. A more detailed summary of each consulting parties' comments can be found in Appendix B-2.

BOEM performed an analysis of alternatives and cumulative effects in its EIS, available at <a href="https://www.boem.gov/Vineyard-Wind-EIS/">https://www.boem.gov/Vineyard-Wind-EIS/</a>, and refers interested parties to Sections 3.4.3 and Appendix C.

<sup>&</sup>lt;sup>3</sup> Appendix B-3 contains the original comments BOEM received prior to issuing the initial Finding.

Finally, in accordance with comments from the Advisory Council on Historic Preservation (ACHP), BOEM will not make a final determination on proposed measures to avoid, minimize, and mitigate adverse effects until after the review period for the revised Finding has elapsed, so that all steps in the NHPA Section 106 process for all portions of the APE are completed. BOEM will continue consultations on appropriate means of resolving adverse effects during the 30-day review period for this Finding and hold one final consultation meeting with all parties during that timeframe. The October 2020 redefinition of the undertaking (see Section 1.2) has resulted in portions of the marine archaeology APE now being located outside of the original marine archaeology survey area. As such, BOEM will include in the MOA for the undertaking a requirement for phased identification and evaluation for the unsurveyed portion of the marine archaeology APE. At this time, BOEM has completed all steps for all other portions of the APE pursuant to §§ 800.3, 800.4, and 800.5.

Table 5 details the organizations that have withdrawn as consulting parties, and the date they formally withdrew from the Section 106 process. Appendix A-2 lists every consulting party that participated in this Section 106 process.

Table 3. Summary of Consulting Party and Public Comments on BOEM's Initial Finding of Adverse Effect on the Nantucket NHL and Gay Head Light

| Commenter   | Summary of Comments  |
|---|--|
| Advisory Council on Historic<br>Preservation (ACHP)       | The ACHP provided written comments that focused on particular issues including the sequencing of consultation; how direct, indirect, and cumulative impacts were assessed, especially related to visual effects; National Historic Landmark responsibilities associated with National Park Service (NPS) guidelines; consideration of alternatives and modification to alternatives; meeting format and mitigation discussions with consulting parties; and time constraints associated with the consultation process.   |
| State-recognized Chappaquiddick<br>Wampanoag Tribe        | Although the Tribe agrees with certain portions of the Finding for Adverse Effect, they stated that Chappaquiddick Island should be treated as a historic property and assessed separately from Martha's Vineyard Island. The Tribe is concerned about potential effects to salt ponds that could change their fish and shellfish production, which the Tribe considers a historic resource.   |
| Gay Head Lighthouse Advisory<br>Board                     | The advisory board is pleased with the NHPA Section 106 Consultation process and the commitment to use Aircraft Detection Lighting Systems to reduce night-time lighting impacts.  |
| Massachusetts Historical<br>Commission (MHC)              | MHC outlined a number of substantive comments concerning the draft Finding of Adverse Effect and the MOA. These comments focused on day and night visual impacts assessments; the proposed mitigation for the Gay Head Light; suitable mitigation for the Nantucket Historic District; the findings, mitigation, and potential research for the Nantucket Sound Traditional Cultural Property and marine archaeological resources; the potential need for additional terrestrial surveys for on-shore activities; and the development of a Post-Review Discoveries protocol. |
| Nantucket Conservation Foundation (NCF)                   | NCF described its change in leadership and inability to provide comments and proposals by the deadline established. They anticipate that proposals could be developed to mitigate effects to their properties. They voiced concern over the timing of the discussion of mitigating actions while the review was still under way. They also support the idea of a community "mitigation fund."  |
| Nantucket Planning and Economic<br>Development Commission | The Commission supports the comments submitted by the NPS and the Town of Nantucket and encourages BOEM to fulfill its mandate and protect the impacted NHL.   |
| Nantucket Preservation Trust (NPT)                        | NPT agrees with BOEM's Finding of Adverse Effect and agrees that off-site mitigation is necessary. They are also concerned that many of the projects being proposed for mitigation are not focused on preservation and object to allocating mitigation funds for unidentified projects.  |

Table 3. Summary of Consulting Party and Public Comments on BOEM's Initial Finding of Adverse Effect on the Nantucket NHL and Gay Head Light (Continued)

| Commenter   | Summary of Comments   |  |
|---|---|--|
| National Park Service   | The NPS agrees with the Finding of Adverse Effect, but not with how BOEM characterized the effects to the NHL. The NPS does not consider the effects to be short-term, and seeks additional analyses of the cumulative effect of additional wind projects. NPS also seeks to review additional information on how blade movement visibility will minimize daytime visibility effects. They also seek to review other actions to minimize other types of nighttime lighting.   |  |
| The Town and County of Nantucket, through its attorneys                               | Attorneys for the Town and County of Nantucket stated that BOEM is rushing the Vineyard Wind Project to completion and failing to address its immediate and long term adverse effects in a meaningful way. The firm asserted that BOEM (1) improperly issued the Finding of Adverse Effect, which is based upon unreliable and incomplete information; (2) required consulting parties, who are still commenting on adverse effects, to suggest resolution measures even before BOEM issued the Finding of Adverse Effect; (3) inadequately considered cumulative effects of the multiple offshore wind farms planned for neighboring lease areas; (4) failed to obtain sufficient input from other federal agencies that are obligated to fulfill statutory and regulatory duties on this Project; and (5) is not yet finished identifying historic and cultural properties potentially affected by the Project. |  |
| U.S. Army Corps of Engineers,<br>Regulatory Division (USACE), New<br>England District | The USACE concurs with the April 10, 2019, Finding of Adverse Effect; however, recognizes that additional determinations will be made and state that their concurrence is limited to the April 10 document.   |  |
| Vineyard Power Cooperative  | The Cooperative supports the Project and believes that it is imperative to the long-term survival of coastal areas in the region. It believes that Nantucket and its residents are engaging in delay tactics.   |  |
| Vineyard Wind   | The Project proponent provided suggested revisions, additions, clarifications, and comments including suggestions for updated figures, clarifications of text, and updates to images.   |  |
| Public Comment 1  | The Nantucket Civic Leagues agrees with suggested physical mitigation measures for the WTGs and believes that additional measures are required for anticipated economic impacts that will affect the island. In addition, the Civil League believes that additional simulations with varying conditions at different locations are needed.  |  |
| Public Comment 2  | Homeowner Cuck Wagner is concerned about the visual and environmental impacts of the Project. He requested the implementation of the proposed visual mitigations and that environmental impacts be studied and mitigated.   |  |
| Public Comment 3  | Wingate Companies Real Estate Firm in Newtown, Massachusetts expressed a general concern about negative impacts for Nantucket.  |  |
| Public Comment 4  | Homeowner Jocelyn Duffy is concerned about negative impacts to the area's resources and requested that the Project be diligently reviewed.  |  |
| Public Comment 5  | Alan Meinke Believes that the Project will have a permanent, damaging impact on Nantucket's economy and historic character and requested that the Project not be permitted to continue.   |  |
| Public Comment 6  | Residents Kathleen and Dan Knise are worried that Nantucket's unique viewshed will be negatively impacted by the Project and requested additional investigation of its impact.  |  |

Table 4. Summary of Consulting Party and Public Comments on BOEM's Revised Finding of Adverse Effect on the Nantucket NHL and Gay Head Light

| Commenter  | Summary of Comments   |  |
|--|---|--|
| U.S. Army Corps of Engineers                       | The U.S. Army Corps of Engineers concurs with BOEM's revised Finding of Adverse Effect for the Vineyard Wind Project on the Gay Head Lighthouse, the Nantucket Island National Historic Landmark, and submerged ancient landforms that contribute to the Nantucket Sound Traditional Cultural Property.   |  |
| Nantucket Historic District                        | The NHDC did not provide any specific comments on the revised Finding of Adverse Effect. The organization reiterated their previous comments and stated their support of the comments provided by Cultural Heritage Partners on behalf of the Town of Nantucket.  |  |
| State-recognized Chappaquiddick<br>Wampanoag Tribe | The Tribe provided both editorial and substantive comments on the content of the revised Finding of Adverse Effect. Editorial comments included clarification on the date the tribe became a consulting party and the use of the Tribe's place names for areas on Chappaquiddick Island. The Tribe agrees with the visual area of potential effect for the Chappaquiddick Traditional Cultural Property as defined by BOEM in the revised Finding of Adverse Effect. The Tribe is still concerned about potential direct impacts to the shoreline and salt pond barriers and fish and oyster populations from construction and installation of the offshore export cable and WTGs.  The Tribe would also like to be party to discussions about adverse effects and potential mitigations to resolve adverse effects to submerged ancient landforms. The Tribe would like to be provided with all of the information previously shared with the Federally recognized Wampanoag Tribes as well as be involved in any discussion regarding the ancient landforms, as they believe the landforms are part of a shared, Wampanoag Traditional Cultural Property. |  |
| Town and County of Nantucket                       | Cultural Heritage Partners, PLLC, and the Law Offices of William J. Cook drafted the Town's response to the request for comments on the revised Finding of Adverse Effect. The Town agrees with a number of the findings in the revised Finding of Adverse Effect, including: that the Project will introduce visual elements that are out of character with the Town's NHL-designated landscape; that the new visual elements constitute a direct, adverse visual effect to the Nantucket Historic District; the inclusion of additional information about the Project's effects on the Chappaquiddick Island TCP; and Vineyard Wind's decision to relocate three WTGs to minimize adverse effects on the Nantucket Historic District.   |  |
|  | The Town's primary objections to the revised Finding of Adverse Effect, and the Project NHPA Section 106 review, include the completeness of the Project's assessment of visual affects; the methodology employed to assess the significance of adverse effects to historic properties; the conclusion that there will not be adverse visual effects to the Nantucket Sound TCP; that BOEM has not met the requirements of Section 110(f) of the NHPA, which requires all possible planning to minimize harm to NHL resources; and that BOEM has not conducted the NHPA Section 106 review in the order stipulated in the NHPA and its implementing regulations by asking consulting parties to discuss mitigation prior to finalizing the Finding of Adverse Effect.   |  |
| Vineyard Wind                                      | Vineyard Wind provided editorial comments on the text and graphics in the revised Finding of Adverse Effect. The comments included minor revisions to the text (example: changing "an export cable to shore" to "two export cables to shore within a single corridor"); comments on the appropriateness of individual map graphics to accurately demonstrate the area of potential effects; revisions to the characterization of visual impacts to the Gay Head Lighthouse and Nantucket NHL; and revising the text describing the number of submerged ancient landforms avoided by the Project from 15 of 34 to 35 of 54 based on the data in Table 6-2 of the final marine archaeology report. <sup>4</sup>   |  |

\_

<sup>&</sup>lt;sup>4</sup> Subsequent to this input, Vineyard Wind and its consultant determined that, of the 54 ancient landforms surveyed, 16 were at depths below the APE, and another 7 were along an OECC route alternative that is no longer part of the undertaking. Of the remaining 31 ancient landforms, the undertaking would be able to avoid 12, and would potentially impact the remaining 19 (see Section 3.4).

Table 5. Consulting Parties that Have Withdrawn from the Section 106 Process

| Consulting Party                                       | Withdrawal Date    |
|--|--------------------|
| Maria Mitchell Association (Dark Skies Initiative)     | August 27, 2020    |
| Nantucket Historic District Commission                 | September 10, 2020 |
| Nantucket Historical Commission                        | September 10, 2020 |
| Nantucket Planning and Economic Development Commission | September 10, 2020 |
| Nantucket Preservation Trust                           | August 27, 2020    |
| Town of and County of Nantucket, MA                    | August 27, 2020    |

### 3. Affected Historic Properties and Undertaking's Effects on Them

This section documents the three affected historic properties within the viewshed portion of the APE; the 31 ancient landforms identified within the marine portion of the APE; and the seven shipwrecks or potential shipwrecks identified within the marine portion of the APE, as well as the undertaking's effects upon them.

As mentioned above, residents, local government officials, and other consulting parties present at the various NHPA Section 106 consultation meetings BOEM hosted on the island of Nantucket; in Hyannis, Massachusetts; and via webinar have expressed that the view of the undeveloped ocean is integral to the character, setting, feeling, and association of the Nantucket NHL and Gay Head Light historic properties. During various NHPA Section 106 meetings, the consulting federally and state-recognized tribes have stated that submerged ancient landforms identified within the marine portion of the APE are culturally significant resources as the lands where their ancestors lived, as locations where events described in tribal histories occurred, and some of these are potentially contributing elements to the Nantucket Sound TCP. Finally, the Chappaquiddick Wampanoag Tribe, a state-recognized tribe, has stated that there exist multiple traditional cultural places potentially affected by the undertaking on the Chappaquiddick Island. Each is discussed below.

## 3.1. Gay Head Light, Martha's Vineyard

Gay Head Light is located on the southwestern most portion of the island of Martha's Vineyard, marking Devil's Bridge rocks, the shoals of the south shore of the island, and the entrance to Vineyard Sound from Buzzard's Bay on the route to Boston Harbor from the south. It was listed on the NRHP in 1987 as part of the Lights of Massachusetts Thematic Resources Area and is significant under the NRHP's Criteria A and C as a historic maritime structure and aid to navigation (DiStefano and Salzman 1981; Unnamed 2015; and Epsilon Associates, Inc. 2020).

Constructed in 1855-1856, the Gay Head Light was once one of the ten most important lights on the Atlantic Coast and originally contained one of the country's first Fresnel lenses. The brick and sandstone tower meets Criterion A for its association with the island's maritime history as an aid to navigation. The structure also meets Criterion C as an example of a 19th century maritime structure constructed of bricks utilizing the clay from the Gay Head Cliffs. The 1856 lighthouse, a brick tower 45 ft in height, is the only remaining structure at the site; the original brick Keeper's House was replaced by a wooden house in 1906 and was later torn down in 1961. Although the lighthouse was moved from its original location 150 ft east in 2015 and its setting and location are partially compromised, the structure retains integrity of design, material, workmanship, feeling, and association (DiStefano and Salzman 1981; Unnamed 2015; and Epsilon Associates, Inc. 2020).

An initial report assessing the visual effects of the proposed Project on Gay Head Light was completed in 2018. This study found that the maritime setting of the Gay Head Light and its viewshed would be altered

through the introduction of new elements. However, they concluded that the undertaking would ultimately have no adverse effect on the Gay Head Light because existing power lines and other modern elements were already within the viewshed, and existing topography and vegetation would partially screen the WDA from view (Epsilon Associates, Inc. 2018).

In 2020, the report referenced above was revised to incorporate a revised PDE (i.e., with the potential use of 14 MW WTGs, etc.), and make changes to their original viewshed methodology. These updated findings changed the assessment of the undertaking's effect on Gay Head Light. Specifically, the revised report concluded that the proposed Project would adversely affect the maritime setting of the Gay Head Light and its viewshed through the introduction of new elements out of character with the historic setting, feeling, and association, thereby diminishing its integrity. Existing power lines and other modern elements already within the foreground of portions of the view are not located on the ocean, the association and historic feeling of which is integral to this property's setting; thus, their existence does not serve to remove nor offset the effect on the property resulting from the introduction of new oceanfounded visual elements proposed in the Vineyard Wind COP (Epsilon Associates, Inc. 2020). Additionally, while existing topography and mature tree growth to the southeast partially obstruct the ocean view, it is estimated that the ocean view from the Gay Head Light to the south and the west would be obstructed by the new ocean-founded visual elements proposed in the COP less than 81 percent of the time during daylight hours in a given year. The 81 percent estimate was calculated using average visibility of 16 km (10 mi) from the coast.<sup>5</sup> Since the nearest proposed WTG would be approximately 38.7 km (24 mi) from the Gay Head Light, BOEM anticipates that the proposed Project would be visible in a given year less than the 81 percent estimate (Epsilon Associates, Inc. 2020).

On June 3, 2019, Vineyard Wind provided BOEM with additional analysis of the visibility of the project using the algorithm presented in OCS Study BOEM 2017-037 "Visualization Simulations for Offshore Massachusetts and Rhode Island Wind Energy Area - Meteorological Report." Based on Vineyard Wind's additional analysis, the project would be visible from the Gay Head Light, on average, 19 percent of the time (39 percent during the day and 0.1 percent at night, when using an Aircraft Detection and Lighting System (ADLS) (see Appendix C-1). These findings were confirmed in the revised Vineyard Wind Historic Properties Visual Impact Assessment (Epsilon Associates, Inc. 2020).

A study comparing the cumulative effects of the Vineyard Wind 1 Project and other reasonably foreseeable offshore wind projects was completed in October 2020 using a cumulative viewshed model to quantify the total number of WTGs theoretically visible from the Gay Head Light during daytime and nighttime analysis. This study concluded that the proposed Project comprised between 8 and 10 percent of all theoretically visible WTG blade tips during daytime, and 10 percent of all theoretically visible WTG nacelle tops during nighttime, depending on location. The study also analyzed the number of WTGs theoretically visible from the Gay Head Light using three different tiered distances (10 to 20, 20 to 30, and 30 to 40 nm). This part of the study found that the proposed Project's WTGs would comprise 19 percent of all WTGs visible at 20 to 30 nm, and none of the WTGs visible within 20 nm or beyond 30 nm. Finally, the cumulative effects report analyzed visual simulations completed by Saratoga Associates. In clear weather, proposed Project WTGs would be visible from the Gay Head Light and the surrounding property in views to the southeast. In views to the south, proposed Project WTGs would be theoretically visible in the extreme far left of the observer's field-of-view, and would be less noticeable to the casual observer than WTGs associated with other projects located in closer proximity to the Gay Head Light. The proposed Project WTGs would disappear from the field of view as the observer turns to the west. Overall, the undertaking will contribute minimally to the cumulative visual effects of offshore wind on Gay Head Light (Saratoga Associates 2020, ERM 2020; ERM, 2020).

<sup>&</sup>lt;sup>5</sup> The average visibility from this location was provided by the National Climatic Data Center. This historical weather data was recorded at the Vineyard Haven Martha's Vineyard Airport and the Nantucket Airport.

In summary, other project WTGs would occupy the majority of the horizon line, and all of the open ocean horizon visible in 124-degree southerly views from the Gay Head Light. WTGs associated with other projects are situated in front of the undertaking's WTGs. While these WTGs would contribute to visual impacts on clear days by creating additional visual clutter on the southeast horizon, they would be visible less often due to weather conditions, and less visually prominent than other project WTGs due to distance (ERM 2020).

#### 3.2. Nantucket Historic District National Historic Landmark

Situated approximately 30 mi (48 km) south of Cape Cod, Massachusetts, the Nantucket NHL comprises the entirety of the islands of Nantucket, Tuckernuck, and Muskeget. Combined, the three islands occupy approximately 28,000 acres, and contain 5,027 contributing resources, nearly half of the total number of resources (contributing and non-contributing) located within the property. In 1955, Nantucket became one of the first two local historic districts in Massachusetts and one of the earliest local historic districts in the nation through special legislation initiated by the town and passed by the Commonwealth of Massachusetts. It was listed on the NRHP in 1967, with several more recent updates, notably in 1975 and 2012 (Chase- Harrell and Pfeiffer 2012, Heintzelman 1975, and Epsilon Associates, Inc. 2020).

According to the 2012 Landmark nomination,

The 1966 National Historic Landmark nomination for Nantucket focused entirely on its association with the American whaling industry (NHL Criterion 1) and the remarkable survival of the architecture and ambiance of an early whaling port (NHL Criterion 4), and the period of significance ended with the decline of whaling on Nantucket. While whaling built Nantucket, other factors preserved it; tourism replaced whaling as the island's economic mainstay, and historic preservation took early root on the island. With the passage of time, the importance of these factors in preserving the island's character has become apparent, and it is the purpose of this update to establish the national significance of tourism and historic preservation as well as whaling on Nantucket and to extend the period of significance to 1975, when the last element of governmental protection of the island was set in place by the expansion of the National Historic Landmark District to include the entirety of the island. This expansion followed the 1971 expansion of the local historic district to encompass the entire island as well as the outlying islands of Tuckernuck and Muskeget. These updates also recognize Nantucket's Native American and African-American communities and the important roles that they played in the whaling industry and the social history of the island (Chase-Harrell and Pfeiffer 2012).

The Nantucket NHL is significant under Criterion A for its association with the development of Nantucket and the whaling industry, Criterion C for architectural examples including Georgian, Federal, Greek Revival, Italianate, Shingle and Colonial Revival, and Criterion D for the potential archaeological remains associated with Native American pre- and post-contact use as well as historical archaeology. Despite modern construction and intrusions, it retains integrity of location, design, setting, material, workmanship, feeling, and association (Chase-Harrell and Pfeiffer 2012; Heintzelman 1975; and Epsilon Associates, Inc. 2020). Additionally, residents, local government officials, and other consulting parties present at the NHPA Section 106 consultation meeting BOEM hosted on the island of Nantucket on November 7, 2018, explained the association of the islands and the ocean, their relative isolation, the extensive preservation of historic elements of the landmark, and the role of these elements in forming and sustaining the cultural identity of community members. It is their position that the view of an undeveloped ocean is integral to the character, setting, feeling, and association of the resource.

An initial report assessing the visual effects of the proposed Project on the Nantucket NHL was completed in 2018. This study found that the maritime setting of the Nantucket NHL and its viewshed

would be altered through the introduction of new elements. However, they concluded that the undertaking would ultimately have no adverse effect on the Nantucket NHL. Specifically, the Epsilon Associates (2018) analysis found that parts of Nantucket and Tuckernuck Islands had existing structures, topography, and vegetation that at least partially screened the WDA from their view. In areas where WDA would be visible, (e.g., southern and western ends of Nantucket Island, portions of Tuckernuck Island, most of Muskeget Island) Epsilon Associates determined that distance and weather would make the WDA only partially visible in ideal weather conditions (Epsilon Associates, Inc. 2018).

In 2020, Epsilon Associates, Inc. revised the above-referenced 2018 report to incorporate changes noted in the revised PDE and make changes to their original viewshed methodology. These updated findings changed their assessment of the undertaking's effect on the Nantucket NHL. They concluded that the maritime setting of the resource and its viewshed would be adversely affected through the introduction of new ocean-founded visual elements proposed in the Vineyard Wind COP that are out of character with the historic setting, feeling, and association of the resource, thereby diminishing its integrity. While the WDA is only partially visible from the Nantucket NHL, and meteorological conditions would often obscure the view of the WDA to only be seen during ideal weather conditions, the existence of the undertaking's visual elements ultimately are out of character and thus adversely affect the NHL (Epsilon Associates, Inc. 2020).

In addition, based on the data collected during the above-referenced historic properties visual impact assessment, it is estimated that the new ocean-founded visual elements proposed in the COP would be visible in the ocean view from the Nantucket NHL less than 72 percent of the time during daylight hours in a given year. The 72 percent estimate was calculated using average visibility of 10 mi (16 km) from the coast.6 Since the nearest proposed WTG would be approximately 14 to 16 mi (23 to 26 km) off the coast of Nantucket, BOEM anticipates that the proposed Project would be visible in a given year less than the 72 percent estimate (Epsilon Associates, Inc. 2020).

On June 3, 2019, Vineyard Wind provided BOEM with additional analysis of the visibility of the project using the algorithm presented in OCS Study BOEM 2017-037 "Visualization Simulations for Offshore Massachusetts and Rhode Island Wind Energy Area - Meteorological Report." Based on Vineyard Wind's additional analysis, the project would be visible from the Nantucket NHL at its closest point, on average, 25 percent of the time (50 percent during the day, and 0.1 percent at night, when using ADLS (see Appendix C-1). These findings were confirmed in the revised Vineyard Wind Historic Properties Visual Impact Assessment (Epsilon Associates, Inc. 2020).

A study comparing the cumulative effects of the Vineyard Wind 1 Project and other reasonably foreseeable offshore wind projects was completed in September 2020 using a cumulative viewshed model to quantify the total number of WTGs theoretically visible from Nantucket NHL during daytime and nighttime analysis. This study concluded that the Project comprised between 9 and 41 percent of all theoretically visible WTG blade tips during daytime, and between 14 and 45 percent of all theoretically visible WTG nacelle tops during nighttime, depending on location. The study also analyzed the number of WTGs theoretically visible from the Nantucket NHL using three different tiered distances (10 to 20, 20 to 30, and 30 to 40 nm). This part of the study found that the proposed Project's WTGs would comprise approximately 66 percent of all WTGs visible at 10 to 20 nm, 5 percent of all WTGs visible within 20 to 30 nm, and none of the WTGs visible beyond 30 nm. Finally, the cumulative effects report analyzed visual simulations completed by Saratoga Associates. The WTGs associated with the undertaking would be visible from the Nantucket NHP in views to the southwest. Views are mostly limited to beachfront areas, and views from the interior portion of the NHL would be rare due to screening by topography and/or vegetation. An observer can experience panoramic views of the open ocean from the beachfront

\_

<sup>&</sup>lt;sup>6</sup> Ibid

and would also potentially experience views of WTGs from more than one project as they travel between the northwest and southeast shoreline. Overall, the undertaking will contribute to greater than half of the cumulative visual effects of offshore wind on Nantucket NHL. However, WTGs will not be visible from 81.2 percent of the Nantucket NHL, which means only 18.8 percent of the island will have adverse visual effects to their southern viewshed (Saratoga Associates 2020, ERM 2020).

In summary, WTGs from other projects would occupy a greater extent of the horizon line but would be more distant and would not be visible as frequently as undertaking's WTGs due to atmospheric and weather conditions. WTGs associated with the undertaking would be visible more frequently, and more noticeable to the casual observer in clear conditions compared to WTGs from other projects (ERM 2020).

### 3.3. Chappaquiddick Island TCP

Based on information provided by the state-recognized Chappaquiddick Wampanoag Tribe, on June 15, 2019, there are multiple locations on Chappaquiddick Island that the state-recognized Chappaquiddick Wampanoag Tribe consider traditional cultural places based on their members' current and past cultural practices. These locations include (but are not limited to) ceremonial viewsheds associated with sunrise and sunset activities; morning and full moon ceremonies; and ceremonies for hunting of marine and land mammals (Appendix C-2). Other significant associations are for subsistence activities (berry picking, fishing, clamming) and sea mammal harvesting for whales and seals. Collecting sage, wild indigo, and herbs also played a role in identifying these properties as significant cultural resources.

As described in the National Park Service Bulletin Guidelines for Evaluating and Documenting Traditional Cultural Properties,

[a] traditional cultural property, then, can be defined generally as one that is eligible for inclusion in the National Register because of its association with cultural practices or beliefs of a living community that a) are rooted in that community's history and b) are important in maintaining the continuing cultural identity of the community (National Park Service, Bulletin #33, 1998).

Collectively, and in accordance with the tribe's assertion that the entire island of Chappaquiddick is a historic property, BOEM considers these eight places to comprise contributing elements of the Chappaquiddick Island TCP, which would be a newly identified property potentially eligible for the NRHP. The TCP would be significant under Criterion A for its association with and importance in maintaining the continuing cultural identity of the community. Each of the eight locations identified as cultural significant by the state-recognized Chappaquiddick Wampanoag Tribe are briefly described below and six are considered to be within the area of potential effect of the undertaking.

## 3.3.1. The Chappaquiddick Lots (North Neck/North Neck—Silver Lots<sup>7</sup>

The area is located on high ground that served multiple purposes for the tribal community including:

- As a burial site to ensure graves were not affected by winds or ocean tides;
- As a lookout for travelers coming from the mainland or Martha's Vineyard;
- A place to watch for storms, fire, tides, stares, and whales; and
- As a ceremonial place to honor ancestors, and the moon and sun.

<sup>7</sup> In a letter to BOEM dated July 20, 2019, the Chappaquiddick Tribe of the Wampanoag Nation provided the preferred names, "North Neck—Silver Lots" and "Woodland Reservation Lots" for two of the Chappaquiddick Lots. BOEM has amended these names accordingly.

The location contributes to the NRHP eligibility of the Chappaquiddick Island TCP due to its association with cultural practices (ceremonial, subsistence) and possible burial sites. Although this area was not initially considered to be in the APE, as described in the original assessment of effects, it is included here because of the potential for panoramic views of Martha's Vineyard, Nantucket Sound, Muskeget Channel, and the Atlantic horizon. The traditional viewshed will be altered by the introduction of man-made structures where no structures have previously existed.

### 3.3.2. Chappaquiddick Lots (Town of Edgartown)/Woodland Reservation Lots<sup>7</sup>

This area served as farmland, and as a protected area for swimming, canoeing, and fishing. It also served as a protected area for burials, as a lookout area, and as an alternate camping area during Nor-Easters and hurricanes. The location contributes to the NRHP eligibility of the Chappaquiddick Island TCP due to its association with cultural practices (ceremonial, subsistence, daily living activities) and possible burial sites. The area is on a southeast sloping hill on Katama Bay with an unobstructed view of Norton Point, to the Atlantic Ocean horizon; the proposed Project will introduce the view of man-made structures where none have previously existed during ceremonial events.

### 3.3.3. Katama Bay

Katama Bay forms the southwestern boundary of Chappaquiddick Island. It extends up to Edgartown to form the northwest boundary of the island with Martha's Vineyard. The bay was used for clamming, fishing, hunting and canoeing, and for ceremonial purposes. The bay is located entirely within the viewshed portion of the area of potential effect defined in the viewshed analysis. The proposed project will introduce the view of man-made structures where none have previously existed during morning and full moon ceremonies.

### 3.3.4. Norton Point

This is a spit of beach land forming the southern boundary of Katama Bay. The beach served as a walkway from Wasque Point. Deer hunting, fishing, and clamming were conducted along the way. Hunting ceremonies, along with sunrise and sunset rituals, will be impacted by the presence of man-made structures in a viewshed that was previously undisturbed. The beach is entirely within the APE, based on the original viewshed analysis.

#### 3.3.5. Poucha Pond

This salt pond is located on the southeastern corner of Chappaquiddick Island. This feature served as an area to congregate after berry picking, fishing, clamming, hunting, and whaling. Animals were processed at the site, while children swam and practiced canoeing. Sage, wild indigo, and herbs were collected at the site, and ceremonies for the sunrise and sea hunting were conducted. The southern half of the pond and its surrounding lands are located within the APE, based on the original viewshed analysis. The traditional views experienced here will be impacted by the presence of man-made structures, at least in a peripheral view.

## 3.3.6. Sampson Hill

This is another high point used as a possible burial ground, and as a lookout point, along with sun and moon ceremonies. It was used during World War II as a coastal watch station. This is one of the high points on the island, and its association with ceremonial rituals is important to the tribal organization. It may also have significance for its association with World War II history as a coastal watch station and could contain burials. This high ground is located near the geographic center of the island, is not located

in the viewshed portion of the APE, and no other portion of the undertaking would be located here. Accordingly, BOEM does not agree that this area is in the APE for the proposed undertaking and, therefore, this contributing element will not be adversely affected by the proposed Project.

### 3.3.7. Wasque Point

This bluff and beach area comprise the southeast corner of the island. This prominent feature served as a look-out and launching point for marine mammal hunting. Ceremonies honoring both the hunters and the hunted, along with ancestors lost during the hunt, were performed before each event. The traditional views experienced during ceremonies offering prayers to ancestors and sunrise rituals here will be impacted by the presence of man-made structures.

## 3.3.8. Effects to Traditional Uses from Sediment Plumes, Coastal Erosion, and Cable Installation

During consultations, the state-recognized Chappaquiddick Wampanoag Tribe raised concerns regarding sediment plumes, coastal erosion, and impacts from cable installation from the Vineyard Wind 1 Project on natural and cultural resources on Chappaquiddick Island. In particular, concerns were raised about potential increase in shoreline erosion along Chappaquiddick Island at the eastern end of Martha's Vineyard. These concerns are relevant to the NHPA Section 106 process because of the traditional cultural uses of hunting, fishing, and shellfishing that the tribe was concerned may be affected by the proposed Project.

Vineyard Wind examined the likelihood of its project forming sediment plumes, and concluding that, given the site characteristics and the planned use of scour protection, surficial sediment plume formation is considered highly unlikely. Vineyard Wind also examined the likelihood of its project to contribute to coastal erosion, concluding that an offshore wind farm may alter wind-driven waves as they pass through the wind farm; however, such changes are likely to reduce wave energy and consequently are not expected to exacerbate shoreline erosion. Since the cable route is at least 1,900 m (6,230 ft) offshore from the shoreline, there also will be no change in the water velocity that could affect beach erosion (see Appendix C-3). These aspects are also analyzed under NEPA in the EIS.

## 3.3.9. Visual Impact Assessment and Cumulative Visual Effects on the Chappaquiddick Island TCP

An initial report assessing the visual effects of the proposed Project on historic resources was completed in 2018. This study was completed prior to BOEM's determination that Chappaquiddick Island was potentially eligible for the NRHP as a TCP, in agreement with state-recognized Chappaquiddick Wampanoag Tribe's assertion. Thus, no analysis was completed or included in the initial report (Epsilon Associates, Inc. 2018).

In 2020, the above referenced 2018 report was updated to incorporate changes noted in the revised PDE, and make changes to the original viewshed methodology. The 2020 report also included Chappaquiddick Island TCP in its assessment and completed photo simulations. After consultation with BOEM, the report found that the TCP's traditional viewshed would be adversely affected by the undertaking because of the introduction of manmade structures where no structures had previously existed, which would diminish its integrity. The 2020 report further found that the WDA will be visible to the south from Norton Point, Katama Bay, and a portion of Chappaquiddick Island. However, views to the north, east, and west from these locations would not be affected and visibility of the WDA is limited to the areas along the coastline and within Katama Bay (Epsilon Associates, Inc. 2020).

A study comparing the cumulative effects of the Vineyard Wind 1 Project and other reasonably foreseeable offshore wind projects was completed in June 2020 using a cumulative viewshed model to quantify the total number of WTGs theoretically visible from Chappaquiddick Island TCP. This study concluded that the proposed Project's WTGs would comprise between 9 and 44 percent of all visible WTGs during daytime analysis and between 13 and 91 percent of all visible WTGs during nighttime analysis (depending on location within the TCP). This study also analyzed the number of WTGs theoretically visible from the Chappaquiddick TCP using three different tiered distances (10 to 20, 20 to 30, and 30 to 40 nm).

This part of the study found that the proposed Project's WTGs would comprise approximately 54 percent of all WTGs visible at 10 to 20 nm, 3 percent of all WTGs visible at 20 to 30 nm, and none of the WTGs visible beyond 30 nm. Finally, the cumulative effects report analyzed visual simulations completed by Saratoga Associates. An observer would be able to experience panoramic views of the ocean from the beachfront and some inland waters of the Chappaquiddick Island TCP. In clear weather, the WTGs associated with the undertaking would be visible from portions of the Chappaquiddick Island TCP in views to the south. Views of undertaking and other project WTGs from the interior of the TCP would be rare, due to screening by topography and/or vegetation. The proposed Project WTGs and other offshore wind project WTGs would appear similar as the observer moves between the east and west beachfront areas of the property. Overall, in clear conditions the undertaking will contribute approximately half of the cumulative visual effects of offshore wind development on Chappaquiddick Island TCP. However, WTGs will not be visible from 59 percent of the Chappaquiddick TCP, which means only 41 percent of the island will have adverse visual effects to their southern viewshed (Saratoga Associates 2020; ERM 2020).

In summary, WTGs from other projects would occupy a greater extent of the horizon line, but many of those would be more distant and would not be visible as frequently as the undertaking's WTGs due to weather and atmospheric conditions. Where the closest proposed Project WTGs and other project WTGs overlap on the open ocean horizon line, they would create increased visual clutter due to additional clusters and lines of WTGs (ERM 2020).

## 3.4. Submerged Ancient Landforms as Contributing Elements to the Nantucket Sound TCP and Other Submerged Ancient Landforms

Documentary and field research conducted as part of the marine APE cultural resource investigations demonstrate that submerged portions of the proposed Project area were subaerial during and immediately following the last glacial maximum. The cultural resources investigations in the marine APE identified 31 ancient landform features (stream channel, lake, and estuarine landscape features) within the marine APE that have the potential to contain pre-contact Native American archaeological sites dating prior to the inundation of the OCS during the late Pleistocene and early Holocene (Tuttle et al. 2019; Figure 8). While the studies performed as part of the efforts to identify historic properties did not find any direct evidence of pre-contact Native American cultural materials, the ancient landforms are considered archaeologically sensitive due to the potential for undiscovered archaeological materials to be present.

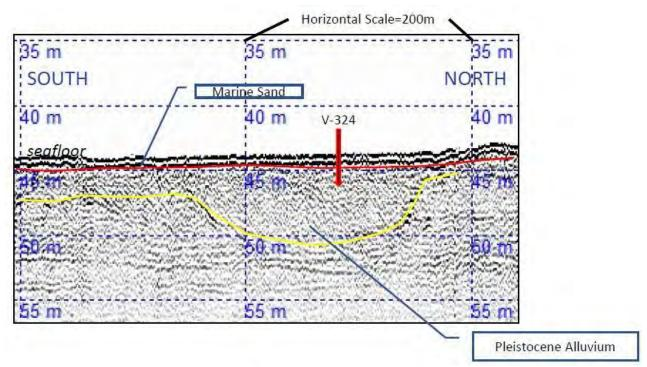


Figure 8: Example of Interpreted Sub-bottom Profile Data from Channel Group 44 in the WDA

Note: Area below the red line is interpreted as a reflector representing an interface between two distinct surfaces or a ravinement surface. The yellow line represents the base of Pleistocene alluvium. The location of Vibracore 324 is also shown. Vertical and Horizontal Scales as shown (Tuttle et al. 2019).

If archaeological resources are present within the identified ancient landforms and they retain sufficient integrity, these resources could be eligible for listing on the NRHP under Criterion D. During the last glacial maximum, at around 24,000 before present (B.P.), sea levels dropped approximately 55 to 26 m (180 to 85 ft) below today's level. Sea level did not reach a near modern level until approximately 3,000 B.P. in the New England area. Consequently, a large amount of land on the OCS was exposed and existed as terrestrial land during the late Pleistocene and early Holocene. Native American oral histories and archaeological evidence demonstrate that Native American populations were present in the New England region, over 160 km (86.89 nm) inland from the coast at the time that the OCS was exposed. It is logical to assume that these people would have also occupied the now-submerged landscape on the OCS (Tuttle et al. 2019). Due to current technological constraints, very little archaeological information has been recovered from Late Pleistocene and early Holocene archaeological sites on the OCS. As a result, very little archaeological material has been recovered related to Native American adaptations and lifeways on the then coastal plain and coast. Any archaeological information preserved within these sites, if present, would likely yield significant information important in the pre-contact history of the region, making the sites eligible for NRHP listing under Criterion D.

In addition to the archaeological potential of these resources, 15 of the 16 ancient landforms identified along the OECC are likely contributing elements to the Nantucket Sound TCP due to their cultural significance to Native American tribes8. Nantucket Sound is eligible for listing in the NRHP as a traditional cultural property and as an historic and archeological property that has yielded and has the potential to yield important information about the Native American exploration and settlement of Cape

<sup>&</sup>lt;sup>8</sup> One of these submerged landform features is located within the OECC, but outside of the Nantucket Sound TCP, and is thereby not a contributing element to the site's NRHP eligibility.

Cod and the Islands. Although the exact boundary is not precisely defined, the ACHP determination indicated that the Sound is eligible as an integral, contributing feature of a larger district under NRHP Criteria A, B, C, and D:

- Criterion A for its associations with the ancient and historic period Native American exploration and settlement of Cape Cod and the islands, and with the central events of Wampanoag stories of Maushop and Squant/Squannit;
- Criterion B for its association with Maushop and Squant/Squannit;
- Criterion C as a significant and distinguishable entity integral to Wampanoag folklife traditions, practices, cosmology, religion, material culture, foodways, mentoring, and narratives; and
- Criterion D for the important cultural, historical, and scientific information it has yielded and/or
  may be likely to yield through archeology, history, and ethnography about access to resources,
  patterns of settlement, mobility, and land use prior to and after 6,000 years ago as a result of the
  inundation of the Sound.

The Nantucket Sound TCP is also important for the significant information it provides and can provide about the cultural practices and traditions of the Native Americans of Cape Cod and the islands in relationship with other peoples since ancient times.

The remaining 15 landforms were identified within the WDA, outside of Nantucket Sound, on the OCS. Although these landforms are not contributing elements to the Nantucket Sound TCP, they have the potential for preserved, pre-contact cultural materials that date back to late Pleistocene and early Holocene. This is particularly true of the small, isolated paleo-streams valleys that were identified in the northern and western portions of the WDA, locations that carry high potential for intact archaeological deposits. Due to their location on the OCS, these landforms would have been exposed during the last glacial maximum, and any cultural materials within these landforms would almost certainly date to the Paleoindian Period—as it is currently defined dating to 12,000 years B.P., if not earlier—and may thus contain the remains of or other cultural materials associated with, some of the first peoples of the Americas.

The consulting federally recognized tribes have stated that all of the submerged ancient landform features identified within the marine APE, regardless of whether or not they contain archaeological data, are significant resources as vestiges of the landscape occupied by their ancestors and as the locations where events from tribal oral histories occurred. As a result, the ancient landform features identified within the marine APE could be eligible for listing on the NRHP under Criterion A of the NRHP Criteria due to their association with significant events, or series of events, significant to the cultural traditions and history of local Native American tribes.

Vineyard Wind has stated that Alternative A of the proposed Project would be able to avoid all but 19 of the ancient landform features present within the marine archaeology APE. Vineyard Wind believes there is the potential for additional ancient landforms to be avoided as a result of ongoing routing and engineering studies. As currently designed, however, construction of Alternative A the proposed Project would result in direct physical effects to the 19 ancient landforms that cannot be avoided (Tuttle et al. 2019). This includes 13 features that are contributing elements to the Nantucket Sound TCP and 6 other features on the OCS that would not contribute to the Nantucket Sound TCP. Direct physical effects to these resources would threaten the viability of the affected portion of these resources as both potential repositories of archaeological information as well as the cultural significance of these landforms to local Native American tribes (Figure 9). The severity of effects would depend on the horizontal and vertical extent of effects relative to the size of the intact submerged ancient landform. Due to the size of the offshore remote sensing survey areas in the OECC and WDA, the full extent or size of individual ancient

landforms cannot be defined. However, based on available information, construction of the proposed Project would result in the physical damage or destruction of at least a portion of each of the ancient of landforms that that cannot be avoided.

Redefinition of undertaking in October 2020 (see Section 1.2) would not change the OECC route. As a result, the undertaking would be unable to avoid 13 paleolandform features that are contributing elements to the Nantucket Sound TCP. The size of the WDA comprising the revised undertaking's APE would change slightly due to the addition of a single WTG location at the southwestern corner of the WDA (see Figure 2). Avoidance of the six WTG positions described as part of this undertaking would not avoid any additional submerged ancient landforms. Vineyard Wind has not determined whether the number of landforms avoided by the undertaking within the WDA would be different from the number identified above for Alternative A. Any previously unsurveyed areas within the WDA that could be impacted by the redefined undertaking will be surveyed in a phased identification and evaluation process specifically provided for in the memorandum of agreement that will be executed for this undertaking, pursuant to 36 CFR 800.6, and as authorized per §800.4(b)(2). As a result, the analysis presented above for Alternative A represents a good faith effort to identify ancient landforms within the APE potentially affected by the undertaking, as defined at 36 CFR 800.4.

# 3.5. Shipwrecks and Potential Shipwrecks

Archaeological surveys within the marine archaeology portion of the APE identified seven shipwrecks and potential shipwrecks (Tuttle et al. 2019). All seven will be avoided with sufficient buffers, by all proposed Project activities that are part of the undertaking, and as a result there will be no adverse effect to these potential historic properties.

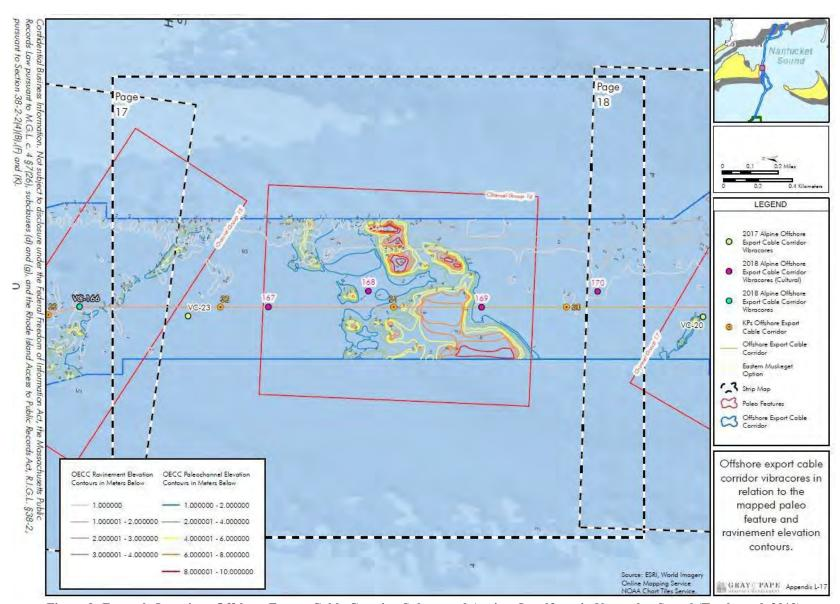


Figure 9: Example Location--Offshore Export Cable Crossing Submerged Ancient Landform in Nantucket Sound (Tuttle et al. 2019)

# 4. Application of the Criteria of Adverse Effect

The Criteria of Adverse Effect under NHPA Section 106 [36 CFR 800.5(a)(1)] states that an undertaking has an adverse effect on a historic property

when an undertaking may alter, directly or indirectly, any of the characteristics of a historic property that qualify the property for inclusion in the NRHP in a manner that would diminish the integrity of the property's location, design, setting, materials, workmanship, feeling, or association...Adverse Effects may include reasonably foreseeable effects caused by the undertaking that may occur later in time, be farther removed in distance or be cumulative (36 CFR 800.5(a)(1)).

According to regulation, Adverse Effects on historic properties include, but are not limited to (36 CFR 800.5(a)(2)):

- i. Physical destruction of or damage to all or part of the property;
- ii. Alteration of a property, including restoration, rehabilitation, repair, maintenance, stabilization, hazardous material remediation, and provision of handicapped access, that is not consistent with the Secretary's standards for the treatment of historic properties (36 CFR part 68) and applicable guidelines;
- iii. Removal of the property from its historic location;
- iv. Change of the character of the property's use or of physical features within the property's setting that contribute to its historic significance;
- v. Introduction of visual, atmospheric or audible elements that diminish the integrity of the property's significant historic features;
- vi. Neglect of a property which causes its deterioration, except where such neglect and deterioration are recognized qualities of a property of religious and cultural significance to an Indian tribe or Native Hawaiian organization; and
- vii. Transfer, lease, or sale of property out of federal ownership or control without adequate and legally enforceable restrictions or conditions to ensure long-term preservation of the property's historic significance.

# 4.1. Adverse Effects to the Nantucket NHL, Gay Head Light, and Chappaquiddick TCP

Based on the information BOEM has available from the studies conducted to identify historic properties within the viewshed APE of the proposed Project, and the assessment of effects upon those properties determined in consultation with the consulting parties, BOEM has found that the proposed Project would have a direct adverse visual effect to the Gay Head Light, Nantucket NHL, and Chappaquiddick TCP. The undertaking would affect the character of the properties' setting that contributes to their historic significance by introducing visual elements that are out of character with the historic setting of the properties. BOEM did, however, determine that due to the distance and open viewshed, the integrity of the properties would not be so diminished as to disqualify any of them for NRHP eligibility.

The adverse effects to the viewshed of the above-ground historic properties would occupy the space for approximately 30 years, but they are unavoidable for reasons discussed in Section 4.3, below. This application of the criteria of adverse effect and determination that the effects are direct is based on pertinent NRHP Bulletins, subsequent clarification and guidance by the National Park Service and ACHP,

and other documentation, including professionally prepared viewshed assessments and computer-simulated photographs and video.

# 4.2. Adverse Effects to Submerged Ancient Landforms

Based on the information BOEM has available from the marine archaeological resources surveys of the marine APE and the assessment of effects upon those properties, BOEM has found that the proposed Project would result in direct adverse physical effects on the 19 submerged ancient landforms that cannot be avoided in the OECC and WDA. The undertaking would result in the permanent, physical destruction of or damage to all or part of each of the 19 ancient landforms. In addition, construction of the proposed Project would impact ancient landforms located in Nantucket Sound that are likely contributing elements to the Nantucket Sound TCP.

# 4.3. Conditions or Future Actions to Avoid, Minimize, or Mitigate Adverse Effects

As part of the NRHP Section 106 process, Vineyard Wind has committed to several mitigations as conditions for approval of issuance of BOEM's permit. These mitigations will be presented in detail in Appendix D of the FEIS and include:

- 1. Removing the three northern most WTG positions from the PDE to reduce the visual impacts on the Nantucket NHL. BOEM notes that this mitigation would be superseded by the removal from the PDE of six WTG positions closest to Martha's Vineyard, Nantucket, and adjacent islands under the October 2020 redefinition of the undertaking (see Section 1.2).
- 2. Painting the WTGs light grey, RAL 7035, to will reduce visibility during daylight hours.
- 3. Funding a restoration and stabilization project at Gay Head Light. Although this measure would not resolve the visual impacts to the sea view, free of modern visual elements, a contributing element to Gay Head Light's NRHP eligibility, it will address the advanced state of corrosion of the lantern curtain wall. This mitigation plan will be pursuant to a NHPA Section 106 Memorandum of Agreement.
- 4. Funding an ethnographic study and prepare a NRHP nomination package for the Chappaquiddick Island TCP, pursuant to a NHPA Section 106 Memorandum of Agreement. Although this measure would not resolve the visual impacts, it will fund the ethnographic study that will document the TCP and prepare the documentation package needed to nominate the TCP for NRHP listing.
- 5. Avoiding identified shipwrecks, debris fields, and 12 of 31 submerged ancient landforms identified in investigations of Alternative A of the proposed Project.
- 6. Funding additional investigations of the 19 submerged ancient landforms identified during marine archaeological surveys that cannot be avoided due to proposed Project design constraints. Although additional investigations will not resolve the impacts to the paleolandforms, the collection of additional vibracore samples will provide invaluable paleoenvironmental and cultural data, if present, about the prehistoric landscape that is currently submerged.
- 7. Avoiding or investigating submerged potential historic properties identified as a result of future marine archaeological resources identification surveys performed in any portions of the APE not previously surveyed. This would include the following:
  - a. Vineyard Wind would avoid any geophysical survey anomalies that have been identified as potential archaeological resources. If it is not possible to avoid these areas, the

- anomaly would be assessed to BOEM's satisfaction through ground-truthing techniques to determine whether it constitutes an archaeological resource.
- b. Any identified archaeological resources would then be avoided, or additional investigations would be required to determine eligibility for listing in the NRHP if the resource could not be avoided.
- c. Any *submerged ancient landform features* that may be contributing elements to the Nantucket Sound TCP or are outside the boundaries of the Nantucket Sound TCP and are considered contributing elements to a cultural landscape would be avoided, or additional mitigations would be required for resolving adverse effects pursuant to 36 CFR § 800.6. If avoidance is not possible, each unavoidable landform feature would be subjected to the same mitigation plan as will be used to resolve effects to the 19 known unavoidable submerged ancient landforms, including additional investigations and the development of educational and documentary materials.
- d. Any archaeological resources determined to be eligible for listing in the NRHP would be avoided or subjected to a Phase III data recovery pursuant to 36 CFR § 800.6.
- 8. Installing an ADLS to reduce the duration of nighttime lighting. The system would activate aviation warning lights only when an aircraft is in the vicinity of the WDA, resulting in nighttime visibility of the project from adversely affected historic properties to an estimated less than four hours annually (less than 0.1 percent of annual nighttime hours).

The NHPA Section 106 consultation process is ongoing for the Vineyard Wind 1 Project, and will culminate in a final MOA detailing measures to resolve adverse effects to historic properties to which the signatories to the MOA agree. BOEM will continue to consult in good faith with the State Historic Preservation Officers and other consulting parties to resolve adverse effects.

Table 6. Measures to Avoid and Minimize Adverse Effects

| Measure  | Result   | Historic Property   |
|--|--|---|
| Remove six northern turbine placement locations  | Although the impact significance level would not be changed, not utilizing these turbine placement options would marginally reduce the proposed Project's overall visual impacts, including the impacts to the Nantucket NHL.  | Nantucket NHL   |
| Apply RAL 7035 Paint Color   | Although the impact significance level would not be changed, painting the WTGs light grey would reduce the proposed Project's overall visual impacts during daylight hours, including the impacts on historic properties.  | Nantucket NHL, Gay Head<br>Light  |
| Fund a restoration and stabilization project at Gay Head Light   | Even with the implementation of a mitigation plan to resolve adverse effects, an uninterrupted sea view free of modern visual elements is a contributing element to NRHP eligibility of the Gay Head Light. As a result, the presence of visible WTGs from the Proposed Action structures would have long-term, continuous, widespread, moderate impacts on this resource.   | Gay Head Light  |
| Fund an ethnographic study and prepare a<br>National Register Nomination Package for<br>the Chappaquiddick Island TCP                                | Even with the implementation of a mitigation plan to resolve adverse effects, an uninterrupted sea view free of modern visual elements is a contributing element to NRHP eligibility of the Chappaquiddick TCP. As a result, the presence of visible WTGs from the Proposed Action structures would have long-term, continuous, widespread, moderate impacts on this resource.   | Chappaquiddick Island<br>TCP  |
| Avoid identified shipwrecks, debris fields, and 12 submerged ancient landforms   | Avoiding these specific resources will result in negligible impacts to the two shipwrecks, five potentially significant debris fields, and 12 submerged ancient landforms identified during marine archaeological surveys.   | Nantucket Sound TCP,<br>individual submerged<br>ancient landforms                               |
| Conduct additional investigations of 19 submerged ancient landforms  | Although impacts to 12 submerged ancient landforms will be avoided (see row above), impacts to the remaining 19 submerged ancient landforms will result in major impacts to marine archaeological resources. Development of a specific treatment plan to mitigate impacts to the 19 submerged ancient landforms will reduce the expected impacts from major to moderate.   | Nantucket Sound TCP,<br>individual submerged<br>ancient landforms                               |
| Avoid or investigate submerged potential historic properties identified as a result of future marine archaeological resources identification surveys | Avoidance of archaeological resources would reduce any impacts to these resources to negligible by not impacting the resource. If resources cannot be avoided additional investigations of submerged archaeological resources and submerged ancient landform features would reduce the expected major impacts to moderate impacts by applying additional mitigation measures developed during the course of NHPA Section 106 consultation. | Nantucket Sound TCP,<br>Chappaquiddick Island<br>TCP, individual submerged<br>ancient landforms |
| Install an Aircraft Detection and Lighting<br>System   | The system would enable aviation warning lights only when an aircraft is in the vicinity of the WDA, reducing nighttime visibility of the project from adversely affected historic properties to an estimated less than 4 hours annually, or 0.1% of annual nighttime hours.   | Nantucket NHL, Gay Head<br>Light  |

# 5. Views of the Consulting Parties

While BOEM's NHPA Section 106 consultation is ongoing, summaries of opinions of the June 2019 revised Finding of Adverse Effect provided by consulting parties and the public to-date are included as Appendix B-1; initial Finding of Adverse Effect provided by consulting parties and the public to-date are included as Appendix B-2; comments received by BOEM prior to the issuance of the initial Finding are included in Appendix B-3.

#### 6. References

- BOEM. 2017. Finding of No Historic Properties Affected. Available online at https://www.boem.gov/sites/default/files/renewable-energy-program/State-Activities/HP/Vinyard-Wind-106-Findings-and-Appendix-A-to-J.pdf. Accessed August 2020.
- Chase-Harrell, Pauline and Brian Pfeiffer. 2012. Nantucket Historic District National Historic Landmarks Program Nomination Form (Updated).
- DiStefano, V. and N. Salzman. 1981. Gay Head Light: Lights of Massachusetts Thematic Group Nomination. Massachusetts Historical Commission.
- Epsilon Associates, Inc. 2018. Vineyard Wind Historic Properties Visual Impact Assessment for the Vineyard Wind Offshore Wind Farm Project. Submitted to Vineyard Wind.
- ---. 2019. Draft Construction and Operations Plan Volume II-C Addendum. Vineyard Wind Project. April 10, 2019.
- ---. 2020. Vineyard Wind Historic Properties Visual Impact Assessment for the Vineyard Wind Offshore Wind Farm Project. June 3, 2020. Submitted to Vineyard Wind, LLC.
- Heintzelman, Patricia. 1975. Nantucket Historic District National Historic Landmarks Program Nomination Form (Updated).
- ERM. 2020. Historic Properties Cumulative Visual Effects Assessment for the Vineyard Wind 1 Project under NHPA Section 106 of the National Historic Preservation Act. Prepared for U.S. Department of the Interior, Bureau of Ocean Energy Management.
- Public Archaeology Laboratory (PAL), Inc. 2017. Vineyard Wind Upland Cabling Routes, Barnstable and Yarmouth, Massachusetts, Archaeological Due Diligence Report PN 3384. November 16, 2017.
- Ritchie, Duncan. 2018a. Archaeological Reconnaissance Survey Vineyard Wind Upland Cabling Project, Barnstable and Yarmouth, Massachusetts. Submitted by the Public Archaeology Laboratory, Inc. May 2018 (Revised September 2018). PAL Report Number 3384.
- ---. 2018b. Intensive Archaeological Survey Proposed Substation Vineyard Wind Upland Cabling Project, Barnstable, Massachusetts. Submitted by the Public Archaeology Laboratory, Inc. December 2018. PAL Report Number 3384.
- ---. 2020. Intensive (Locational) Archaeological Survey Technical Report for the Vineyard Wind 1 Onshore Substation: Results of the Additional Intensive Survey for the Proposed Substation Vineyard Wind 1 Upland Cabling Project Independence Drive, Barnstable, Massachusetts. Submitted by the Public Archaeology Laboratory, Inc. August 2020. PAL Report No. 3384.
- Saratoga Associates. 2018. Vineyard Wind Project Visual Impact Assessment. March 9, 2018. Prepared for Vineyard Wind, LLC.
- ---. 2020. Vineyard Wind Project Visual Impact Assessment: Addendum -1. April 14, 2020. Prepared for Vineyard Wind, LLC.

- Tuttle, Michael C., Christopher Donta, and Nathan Scholl. 2018. Marine Archaeological Services in Support of the Vineyard Wind Construction and Operations Plan OCS-A 0501 Lease Area and Offshore Export Cable Corridor. Prepared by Gray & Pape, Inc., for Vineyard Wind, LLC.
- Tuttle, Michael C., Sara E. Holland, Nathan Scholl, and Kimberly Smith. 2019. Marine Archaeological Services in Support of the Vineyard Wind Offshore Wind Energy Project Construction and Operations Plan for Lease Area OCS-A 0501 and Offshore Export Cable Corridor Offshore Massachusetts. Prepared by Gray & Pape, Inc., for Vineyard Wind, LLC (Revised May 24, 2019).
- Tuttle, Michael C., Christopher Donta, Sara E. Holland, Nathan Scholl, and Kimberly Smith. 2018.

  Marine Archaeological Services in Support of the Vineyard Wind Offshore Wind Energy Project Construction and Operations Plan for Lease Area OCS-A 0501 and Offshore Export Cable Corridor Offshore Massachusetts. Prepared by Gray & Pape, Inc., for Vineyard Wind, LLC. Vol II-C.
- Unnamed. 2015. Technical Amendment to Gay Head Light National Register of Historic Places Nomination Form. Prepared for Vineyard Wind, LLC.

# **Appendix A-1: Entities Invited to be Consulting Parties**

The following is a list of governments and organizations that BOEM contacted and invited to be a consulting party to the NHPA Section 106 review of the Vineyard Wind 1 Project, between June and October 2018. During the consultations, additional parties were made known to BOEM and were added as they were identified (see Appendix B).

- 1. Advisory Council on Historic Preservation
- 2. Alliance to Protect Nantucket Sound
- 3. Barnstable County Board of Commissioners, MA
- 4. Cape Cod Commission
- 5. Charlestown Historical Society
- 6. City of Cranston, RI
- 7. City of East Providence, RI
- 8. City of New Bedford, MA
- 9. City of Pawtucket, RI
- 10. City of Providence, RI
- 11. City of Warwick, RI
- 12. County of Edgartown, MA
- 13. Dukes County Commission, Edgartown, MA
- 14. Maria Mitchell Association (Dark Skies Initiative)
- 15. Martha's Vineyard Commission
- 16. Martha's Vineyard Museum
- 17. Mashantucket Pequot Tribal Nation
- 18. Mashpee Wampanoag Tribe
- 19. Massachusetts Historical Commission
- 20. Massachusetts Historical Society
- 21. Mohegan Tribe of Indians of Connecticut
- 22. Museum of African American History, Boston
- 23. Museum of African American History, Nantucket
- 24. Nantucket Conservation Foundation
- 25. Nantucket Historic District Commission
- 26. Nantucket Historical Association
- 27. Nantucket Historical Commission
- 28. Nantucket Planning and Economic Development Commission
- 29. Nantucket Planning Board
- 30. Nantucket Preservation Trust
- 31. Narragansett Indian Tribe
- 32. National Park Service
- 33. Preservation Massachusetts

- 34. Rhode Island Historical Preservation & Heritage Commission
- 35. Rhode Island Historical Society
- 36. Shinnecock Indian Nation
- 37. South County Historical Center, Kingston, RI
- 38. Town of and County of Nantucket, MA
- 39. Town of Aquinnah, MA
- 40. Town of Barrington, RI
- 41. Town of Bristol, RI
- 42. Town of Charlestown, RI
- 43. Town of Chilmark, MA
- 44. Town of Dartmouth, MA
- 45. Town of East Greenwich, RI
- 46. Town of Gosnold, Cuttyhunk Island, MA
- 47. Town of Jamestown, RI
- 48. Town of Little Compton, RI
- 49. Town of Middletown, RI
- 50. Town of Narragansett, RI
- 51. Town of Oak Bluffs, MA
- 52. Town of Portsmouth, RI
- 53. Town of Shoreham, Block Island, RI
- 54. Town of South Kingston, RI
- 55. Town of South Kinston, Wakefield, RI
- 56. Town of Tisbury, Vineyard Haven, MA
- 57. Town of Tiverton, RI
- 58. Town of Warren, RI
- 59. Town of West Tisbury, MA
- 60. Town of Westerly, RI
- 61. Town of Westport, MA
- 62. US Army Corps of Engineers
- 63. Vineyard Power Cooperative
- 64. Vineyard Wind
- 65. Wampanoag Tribe of Gay Head (Aquinnah)

# Appendix A-2: Consulting Parties to the Vineyard Wind 1 Project

The following is a current list of consulting parties to the NHPA Section 106 review of the Vineyard Wind 1 Project, as of October 14, 2020.

- Advisory Council on Historic Preservation Alliance to Protect Nantucket Sound
- Cape Cod Commission
- Chappaquiddick Tribe of the Wampanoag Nation
- Delaware Tribe of Indians
- Gay Head Light Advisory Board Historic District Commission
- Maria Mitchell Association (Dark Skies Initiative) (withdrew August 27, 2020)
- Mashantucket Pequot Tribal Nation
- Mashpee Wampanoag Tribe
- Massachusetts Commission on Indian Affairs
- Massachusetts Historical Commission
- Mohegan Tribe of Indians of Connecticut
- Nantucket Conservation Foundation Nantucket Historical Association
- Nantucket Historical Commission (withdrew September 10, 2020)
- Nantucket Historic District Commission (withdrew September 10, 2020)
- Nantucket Planning and Economic Development Commission (withdrew September 10, 2020)
- Nantucket Preservation Trust (withdrew August 27, 2020)
- Narragansett Indian Tribe
- National Park Service
- Preservation Massachusetts
- Rhode Island Historical Preservation & Heritage Commission
- Shinnecock Indian Nation
- Town and County of Nantucket (withdrew August 27, 2020)
- US Army Corps of Engineers
- Vineyard Power Cooperative
- Vineyard Wind
- Wampanoag Tribe of Gay Head-Aquinnah

Some of the parties consulted over the course of the NHPA Section 106 review have voluntarily withdrawn from further participation in the consultation, as indicated by the withdrawal date in parentheses for each of those parties.

# Appendix B-1: Public and Consulting Party Comments on Initial Finding of Adverse Effect

Advisory Council on Historic Preservation Submitted: May 15, 2019

#### **Individual Comments from Correspondence**

- There seems to be confusion and concern expressed by the consulting parties over BOEM's sequencing of the NHPA Section 106 process. These concerns seem to stem from BOEM's earlier focus on identifying steps to mitigate adverse effects prior to completing the identification of historic properties and making a Finding of Adverse Effect.
- It is problematic to engage on preliminary discussions of potential mitigation to resolve adverse effects prior to making a Finding of Adverse Effect. This approach did not allow for a complete understanding of how the undertaking would affect historic properties.
- BOEM will be unable to conclude its resolution of adverse effects until it has completed its remaining identification efforts, assessed potential effects, and adjusted the effect finding as appropriate. At that point, BOEM would engage in further discussions with consulting parties on opportunities to avoid, minimize, and mitigate adverse effects.
- BOEM has inaccurately characterized the undertaking's effect to the Nantucket Historic District NHL as "indirect adverse visual effects." "Directly" in NHPA Section 106 and 110(f) of the NHPA refer to causality, and not the physicality, of the effect, which means that if an effect comes from the undertaking at the same time and place without an intervening cause, that it is considered "direct" regardless of the specific type. ACHP advises BOEM to amend its current approach to assessing direct and indirect and to recognize that the visual effects of the undertaking may be direct adverse effects.
- Consider NPS' and other recent consulting parties' comments regarding the assessment of indirect and cumulative effects that may be associated with the proposed undertaking.
- BOEM's final analysis should consider indirect and cumulative effects from the proposed development that may affect historic properties.
- BOEM should review Standard 4 of the guidance set forth in the NPS' Section 110 guidelines, which advises seeking "all
  prudent and feasible alternatives to avoid adverse effect" on a NHL. Alternatives that meet BOEM's goals but also avoid
  adverse effects to NHL should be given a higher level of consideration in the NHPA Section 106 process.
- ACHP encourages BOEM and Vineyard Wind to respond to and document previous responses to comments and
  recommendations put forward by consulting parties on the modification of the existing undertaking, which could in turn
  result in avoiding and/or minimizing effects to the NHL.
- Following a Finding of Adverse Effect, the agency must consult on the resolution of those effects, which includes
  consideration of possible alternatives and modifications to the undertaking that would seek to avoid or minimize those
  effects.
- ACHP encourages BOEM to respond to our recommendations and comments and those of the consulting parties in a
  manner that can conclusively demonstrate that BOEM has considered reasonable ways to avoid and minimize the
  undertaking's adverse effects to historic properties.
- ACHP recommends that BOEM highlight how its NEPA review has addressed historic preservation issues that have been
  raised by consulting parties. BOEM should respond to recent issues raised by consulting parties regarding the
  siting/configuration of alternatives for the proposed WTGs and the lighting of the facility that were considered part of the
  analysis of alternatives included in the NEPA document.
- Provide clarification of the parameters established for the analysis of alternatives, along with documentation of the analysis.
- ACHP was concerned by the restrictive nature and format of the April 30, 2019 meeting, which aimed to discuss mitigation proposals for visual effects that have been submitted by consulting parties. The method used did not clearly seek to connect the proposals with the adverse effect to historic properties, resulting in a disjointed discussion.
- ACHP recommends that BOEM take the lead on the assessment and responses to consulting parties comment and proposals with the material provided by BOEM as far in advance as possible.
- ACHP recommends that BOEM prioritize addressing comments provided by consulting parties regarding alternatives and
  modifications to the undertaking that would avoid or minimize adverse effects. BOEM should then aim to respond to
  mitigation suggestions presented and document those actions it intends to bring forward as the agency works to develop an
  agreement document. This discussion should include BOEM's rationale for evaluating alternatives and potential mitigation
  options, and how these options were considered with regard to the nature of the adverse effect and significance of the
  affected historic properties, and how the concerns of the parties were addressed.
- ACHP advises BOEM to continue informing the consulting parties proactively of its timeline while working with agency leadership to identify efficiencies in its internal administrative and legal review processes to provide additional time for consultation.

#### **Comment Summary**

The ACHP provided written comments that focused on particular issues including the sequencing of consultation; how direct, indirect, and cumulative impacts were assessed, especially related to visual effects; National Historic Landmark responsibilities associated with NPS guidelines; consideration of alternatives and modification to alternatives; meeting format and mitigation discussions with consulting parties; and time constraints associated with the consultation process.

#### Chappaquiddick Tribe of the Wampanoag Nation

#### Submitted: May 8, 2019

#### **Individual Comments from Correspondence**

- The Tribe concurred with the Finding of Adverse Effect for the Vineyard Wind COP on the Gay Head Light and the Nantucket Island National Historic Landmark.
- The Tribe states that Chappaquiddick Island must be added as a historical district along [with] adverse effects findings for this location. They state that although Chappaquiddick Island has been treated as part of Martha's Vineyard Island, it should be treated as a separate island for the research phase of the Project.
- The Tribe is concerned with impacts to the benthic zone (including biogenic habitat), stating that any impact to the seabed and terrestrial area of the island could cause breaks to the barriers of the salt water ponds affecting fish and shellfish production, which they consider a historical resource.
- They state that the "moderate" impacts described in the EIS will cause great deterioration and change to the resources and character of Chappaquiddick Island and its use and features to the Chappaquiddick Wampanoag.

#### **Comment Summary**

Although the Tribe agrees with certain portions of the Finding for Adverse Effect, they state that Chappaquiddick Islands should be treated as a historical district and assessed separately from Martha's Vineyard Island. The Tribe is concerned about potential effects to salt ponds that could change their fish and shellfish production, which the Tribe considers a historic resource.

# Gay Head Light Advisory Board

#### Submitted: May 14, 2019

# **Individual Comments from Correspondence**

- The advisory board commended BOEM for the NHPA Section 106 Consultation process.
- The advisory board is pleased that Vineyard Wind has committed to using the Aircraft Detection Lighting System, which will reduce night-time lighting impacts from the wind farm on their town and island community.

#### **Comment Summary**

The advisory board is pleased with the NHPA Section 106 Consultation process and the commitment to use Aircraft Detection Lighting Systems to reduce night-time lighting impacts.

#### Massachusetts Historical Commission (MHC)

Submitted: May 9, 2019

#### **Individual Comments from Correspondence**

- The MHC concurs with BOEM's determination of the Project area of potential effect for the PDE and BOEM's preliminary finding of adverse effect on Gay Head Light and Nantucket National Historic Landmark.
- MHC disagrees that the adverse visual impacts are indirect, but are in fact direct impacts as defined by 36 CFR 800.5.
- MHC states that the final preferred Project impact area is not yet defined and that identification efforts for significant
  historic and archeological resources are ongoing and looks forward to continuing the consultations once a revised effect
  finding is developed.
- MHC requests that BOEM revise Section 5.1 of its April 2019 determination to describe how the Project has been
  redesigned to minimize visual impacts. MHC requests that BOEM specify the additional impacts associated with removal
  or relocation of the majority of the WTGs. This revised Section 5.1 should explain why relocating structures further
  offshore within the lease area are not feasible to minimize adverse visual effects to significant historic properties.
- MHC agrees with the mitigation measures to minimize adverse visual effects, but request additional information to describe
  the complete Project lighting scheme and how it will minimize adverse visual effects during the day and night.
- MHC holds a Preservation Restriction on the Gay Head Light. This document should be included as an appendix to the draft MOA
- MHC agrees that the proposed mitigation project for mitigating adverse effects to the Gay Head Light are suitable.
- Multiple suitable mitigation measures for the Nantucket Historic District have been proposed, further consultation among
  the consulting parties should be conducted to define suitable, feasible mitigation measures.
- Plans for the rehabilitation of historic properties, including the Maria Mitchell Observatory should be developed to be consistent with Secretary of the Interior Standards (36 CFR 67).
- An opinion of no adverse effect on the Nantucket Sound Traditional Cultural Property for visual adverse effect has been
  provided in the visual assessment. The BOEM preliminary finding does not address visual adverse effects to the TCP.
- The revised finding should describe the adverse effects to the TCP, including contributing marine archeological resources.
- MHC agrees that the Project would assist to refine the cultural history of Massachusetts. The project should incorporate previous relevant research in paleoenvironmental reconstruction in Massachusetts and New England, including information in the MHC's files. The draft research design and methodology should be submitted to the MHC for review and comment.
- The paleolandscape reconstruction project could include targeted systematic close-interval vibracoring for archeologically sensitive locations within the TCP to better define paleosol boundaries, stratigraphy and potential significance. Draft research design should be submitted to BOEM, MHC, Massachusetts Board of Underwater Archaeology, and tribal representatives.
- A potential mitigation measure for cumulative adverse effects on the TCP could include the development and
  implementation of a phased Nantucket Sound paleolandscape survey as part of the overall paleoenvironmental
  reconstruction project. The survey would identify other paleolandscapes able to be preserved and protected elsewhere in
  Nantucket Sound within state or federal waters.
- The draft MOA should include a stipulation to guide further consultation regarding alternatives that would avoid or mitigate adverse effects to significant terrestrial archaeological resources.
- Additional intensive archaeological survey may be required for material storage and/or equipment staging areas outside the proposed terrestrial project APE, if previously disturbed areas cannot be used.
- A written Post-review Discoveries protocol consistent with Massachusetts Unmarked Burial Law should be developed and implemented for the Project. This should be circulated for comment and included as an appendix in the MOA.

# **Comment Summary**

MHC outlined a number of substantive comments concerning the draft Finding of Adverse Effect and the MOA. These comments focused on day and night visual impacts assessments; the proposed mitigation for the Gay Head Light; suitable mitigation for the Nantucket Historic District; the findings, mitigation, and potential research for the Nantucket Sound TCP and marine archaeological resources; the potential need for additional terrestrial surveys for on-shore activities; and the development of a Post-Review Discoveries protocol.

#### Nantucket Conservation Foundation

#### Submitted: May 2, 2019

#### Individual Comments from Correspondence

- The Foundation expressed that the discussion of mitigation measures is premature as the review is ongoing and impacts are still be assessed.
- The Foundation supports the community "Mitigation Fund" approach as the most equitable and appropriate solution to funding local preservation projects to offset long-term impacts from the Vineyard Wind Project on the Nantucket NHL.

#### Comment Summary

The Foundation's comment did not discuss the Findings of Adverse Effect, but rather expressed concern over the timing related to identifying mitigation for impacts to the Nantucket NHL. In addition, they reiterated their support for the community "Mitigation Fund" approach.

# Nantucket Planning and Economic Development Submitted: May 20, 2019

## **Individual Comments from Correspondence**

 The Commission fully supports the comments submitted by the National Park Service on May 8, 2019, and the Town of Nantucket on May 10, 2019, in response to the Finding of Adverse Effect.

## Nantucket Conservation Foundation Submitted: May 2, 2019

#### Individual Comments from Correspondence

The Commission emphasized that BOEM's responsibility is to exercise a higher standard of care when NHLs are directly
and adversely impacted and to take action to minimize such impacts. The Commission encouraged BOEM to fulfill this
responsibility.

#### Comment Summary

N The Commission supports the comments submitted the National Park Service and the Town of Nantucket and encourages BOEM to fulfill its mandate and protect the impacted NHLs.

# Nantucket Preservation Trust (NPT) Submitted: May 3, 2019

#### Individual Comments from Correspondence

- NPT concurs with BOEM's Finding of Adverse Effect on the Nantucket Historic District NHL.
- NPT also agrees that due to the distance and open viewshed, the integrity of the properties in the NHL would not be so diminished as to disqualify any of them from the National Register of Historic Places eligibility.
- NPT concurs with BOEM's assessments that additional offsite mitigation is warranted.
- NPT believes that several of the projects submitted for off-site mitigation are viable, important historic preservation
  projects. However, they are concerned that other projects do not have preservation as their focus. They appear to be more
  appropriate for other funding sources.
- NPT believes that mitigation decisions on specific projects should be made by preservation authorities such as the NPS, MHC, and ACHP and local preservation entities. To allow mitigation funds to be used for unidentified projects would be a disservice to preservation efforts on Nantucket.

## **Comment Summary**

NPT agrees with BOEM's Finding of Adverse Effect and agree that off-site mitigation is necessary. They are also concerned with Project being proposed for mitigation that is not focused on preservation and with allocating mitigation funds for unidentified projects.

#### National Park Service (NPS) Submitted: May 8, 2019

## **Individual Comments from Correspondence**

- NPS agrees with the finding of "adverse effect" for the proposed undertaking.
- NPS disagrees with BOEM's characterization of the effects on the Nantucket National Historic District NHL as "indirect adverse visual effects" as described in the Finding of Adverse Effects.
- NPS disagrees with BOEM's assessment that, due to the anticipated removal of the Project at the end of the 30-year lease, the adverse effect is temporary.
- NPS is concerned about the potential for additional and cumulative adverse effects that could be anticipated with the future development of additional adjacent and nearby wind project lease areas. NPS seeks information or analysis that supports the conclusion on avoidance measures in Section 5.1.
- It is difficult to judge the effectiveness of paint color as a minimization proposal to reduce daytime visibility of the ocean-based Project elements, particularly with regard to the effects of blade movement on the visibility of the Project from the NHL.
- NPS would like to review any additional visual analyses or simulations that address blade movement.
- Given the importance of dark skies to the NHL setting, NPS agrees that installation and use of an Automatic Detection and Lighting System is an important minimization for the FAA required lighting. NPS looks forward to seeing what is proposed to address other nighttime lighting issues with the Project.

#### **Comment Summary**

The NPS agrees with the Finding of Adverse Effect, but not with how BOEM characterized the effects to the NHL. The NPS does not consider the effects to be short-term, and seeks additional analyses of the cumulative effect of additional wind projects. NPS also seeks to review additional information on how blade movement visibility will minimize daytime visibility effects. They also seek to review other actions to minimize other types of nighttime lighting.

#### Town and County of Nantucket via their Attorneys

Submitted: May 10, 2019

#### **Individual Comments from Correspondence**

- BOEM is rushing through the NHPA Section 106 and related processes, giving insufficient time for meaningful community
  and stakeholder input. BOEM has expedited the process for no legitimate reasons. It appears that the process is being
  driven by a power purchase agreement that did not provide sufficient time for an adequate consideration of the Project's
  impacts.
- BOEM has required consulting parties to recommend appropriate resolution measures prior to its issuance of the Finding of Adverse Effect, notwithstanding the otherwise-applicable 30-day comment period. The Town of Nantucket never agreed to this less than 2-week curtailed deadline to review the Finding of Adverse Effect, consult with the State Historic Preservation Office and ACHP, and prepare comprehensive mitigation proposals.
- BOEM is taking the required NHPA Section 106 steps out of sequence. BOEM must go back and complete the NHPA Section 106 process steps in the correct order to comply with the NHPA.
- BOEM prematurely attempted to introduce discussions about how to resolve adverse effects before those adverse effects
  have been thoroughly identified; indeed BOEM intended to decide mitigation for adverse effects on the webinar held on
  April 30, 2019. It is inconsistent with both the letter and the intent of the NHPA to jump to mitigation when resource
  identification is incomplete and consulting parties have not finished commenting on adverse effects.
- The Town of Nantucket is a pre-eminent maritime and preservation tourism destination. The visual effects of the Vineyard WTGs promise to be substantial and are currently being inadequately and inaccurately characterized by Vineyard Wind and BOEM
- The visual effect simulations are internally inconsistent and do not meet current standards developed by federal agencies with expertise in visual resource impacts analysis.
- Several uncertainties regarding Project design increase the challenge of making an accurate determination of visual effects for this Project. Vineyard wind is seeking approval for 106 WTG positions and would install up to 100, and the BOEM Preferred Alternative is 84 WTGs (Finding of Adverse Effect).
- Additionally, visual simulations do not take into account the fact that several other wind energy projects are contemplated in partial view of Nantucket.
- While BOEM is characterizing these WTGs as creating temporary impacts with an expected duration of its 30-year lease, it seems likely that this lease will be extended, due to the investment of time and resources in building this Project, the submarine cables' projected shelf-life of 50-80+ years, and the nation's growing interest in alternative energy.
- This Project represents the first step to a more industrialized horizon for this historic area, and future offshore wind energy
  projects can be reasonably be expected to present comparable visual impacts. BOEM has not satisfactorily accounted for
  cumulative effects of these developments.
- BOEM recognized the likely significance of visual impacts in 2014 when the agency developed a regional meteorological report and series of visual impacts simulations for the Massachusetts Wind Energy Area leases, including multiple visual effects analysis reports; however these were labelled as "hypothetical and not to be used to determine the effects of any specific project." Subsequent Project-specific visual effects assessments have been flawed in several ways: they have been inconsistent with previous work; the night- time simulations are insufficient and do not fully encompass elements of concern; the visual effects from marine vessels are not considered; and the impact analysis does not address all potential Project designs and outcomes.
- Comparing BOEM's 2014 analyses and those submitted by Vineyard Wind in the 2018 COP presents additional concerns with regard to the way the Vineyard Wind visual impacts assessments simulations have been created: (1) the focus on hazy conditions in the Saratoga Associate report minimizes the visual effect, but the meteorological report characterizes Nantucket and nearby areas as having high visibility; (2) a direct comparison between BOEM's visual impact analysis from 2014 and the Saratoga Associates Clear Day simulations shows that the Vineyard Wind simulations greatly reduces the presumed visual impact in a way that cannot be attributed to changes to WTG design; (3) BOEM's models are for towers substantially shorter than what is being proposed; (4) visual simulations should include views from various heights on Nantucket and should be expanded to include a wide representation of the effects of any potentially affected National Register properties; and (5) simulations should include back, front, and side lit conditions and each set should replicate lighting conditions over the course of a day.
- Appropriate mitigation cannot be adequately assessed until the differences between the original BOEM analysis and the Vineyard Wind submission are considered and the visual impact analysis methods are assessed.
- The simulations created to predict impact of the towers at dusk and overnight, when aviation obstruction lighting will be visible along the horizon, are deeply flawed. The sunset hour is important on Nantucket, as it is one of the few place on the East Coast where the sun sets over the ocean. No simulation has been done for this time of day.
- BOEM's simulations are only available as 24-hour time-lapse videos, which do not accurately characterize how the backlit
  towers will appear during the iconic sunset hour, nor the impact of the lighting system every time a plane is within range.

9

<sup>&</sup>lt;sup>9</sup> Note that this comment references a previous finding and does not necessarily reflect the present status of the project.

#### Town and County of Nantucket via their Attorneys

Submitted: May 10, 2019

#### Individual Comments from Correspondence (Continued)

- All of the simulations focus on viewshed from Nantucket to the wind farm and fail to consider visual effects toward the Nantucket Historic District and Nantucket Sound TCP. This oversight is significant because Nantucket is has been and continues to be a marine environment where travel by sea and marine activities are common ways of experiencing the landscape. Assessment of the visual effects of the Nantucket area should consider common paths of the marine travel and historically significant view of the island from sea vessels including such areas as the Nantucket Shoals and other historically significant views from the ocean.
- BOEM has a duty to avoid harm to the maximum extent possible to the NHL and TCP with sacred sites listed in the National Register of Historic Places.
- BOEM has failed to analyze adverse effects on the Nantucket Historic District as required by Section 110(f) of the NHPA. When an agency's undertaking directly adversely affects an NHL, the agency should consider all prudent and feasible alternatives to avoid an adverse effect on the NHL. By not considering how to minimize adverse effects on the NHL to and from the island within its viewshed and skipping steps in the NHPA Section 106 process, BOEM has failed to comply with the mandate of Section 110(f).
- We strongly disagree with BOEM's conclusion that visual effects have somehow been adequately minimized. BOEM has
  not undertaken all possible planning to avoid harm to the NHL as Section 110(f) requires, including the removal or
  relocation of select WTGs.
- BOEM has a heightened duty because NHLs represent the most significant historic properties in the National Register of Historic Places. BOEM has not yet complied with this duty. BEM must revise its adverse effects analysis so as to find ways to minimize harm to the NHL in accordance with the heightened duty that Section 110(f) requires.
- BOEM has failed to consider adequately how to address adverse effects on the TCP, which should be considered in
  connection with the NHL because of the resource's immediate proximity to one another as well as their connections to each
  property's historic viewsheds and shorelines. BOEM has ignored these connections in the NHPA Section 106 process.
- Just as the Cape Wind project failed to consider adequately the adverse effects on the Nantucket Sound TCP, BOEM has
  done the same here by failing to analyze completely the adverse visual effects of the WTG field to and from the NHL and
  Nantucket's Sounds interconnected viewsheds. Vineyard Wind's proposed Project will introduce visual elements that are
  out of character with the area's historic properties and will change the character of the historic properties' setting in ways
  that inextricably contribute to their historic significance.
- BOEM does not yet understand how the nighttime illumination of the WTGs immediately adjacent to the Sound and within
  close proximity to the Nantucket Historic District will affect the historic resources and the traditional cultural practices that
  support the Keeper's determination of eligibility of the TCP.
- The adverse effects stem from the partial obstruction of long-distance, open-to-the-horizon views historically associated with the Nantucket Historic District and TCP. These are adverse effects that cannot be avoided and cannot be satisfactorily mitigated. BOEM must take a step back in the NHPA Section 106 process and consider how all of the direct, indirect, and cumulative impacts of the Vineyard Wind's proposal will affect the NHL and TC and determine how to avoid them.
- BOEM has not adequately considered the cumulative effects of offshore wind farms planned for adjacent lease areas. The
  cumulative impact of seven neighboring wind farms in total would be far greater than adverse effects of the Vineyard Wind
  Project alone; while BOEM "need not speculate about all conceivable impacts" associated with the installation of a group
  of seven wind farms, the agency "must evaluate the reasonably foreseeable significant effects of the proposed action."
- Viewing Vineyard Wind's proposed wind farm as a standalone project is illogical and has no independent justification.
   Avoiding a thorough analysis of cumulative effects of the seven adjacent wind farms planned in and around Lease Area
   OCS-A 501 violates BOEM's responsibilities under NEPA by artificially segmenting a major federal undertaking into
   smaller components and ignoring the extent the proposed offshore wind projects will set a precedent for future large-scale
   wind farms in the United States.
- It appears that not all agencies with a permitting or consultation role have been consulted. The Town is deeply concerned that those agencies will not have sufficient time or information to provide meaningful feedback. In particular, BOEM must consult with the US Army Corps of Engineers (USACE), the ACHP, NPS, FAA, and the US Coast Guard (USCG).
- The plans and timing for the USACE involvement, and methods for its compliance with its review obligations, are unclear.
  The USACE must meet its own statutory obligations under the NHPA and has an independent legal obligation to ensure the requirements of NHPA Section 106 have been met by the lead agency before issuing a permit or signing a Memorandum of Agreement.
- The ACHP should have been involved at the earliest stages of BOEM's work. BOEM has clearly ignored the ACHP's
  guidelines designed to guide energy development within the historic preservation regulatory framework.
- ACHP has not yet satisfied its legal obligation, and BOEM has not adequately consulted with the ACHP on the Project.
- BOEM has not made NPS consultation a priority. While NPS is listed as a Consulting Party, the Town has not seen
  documentation or evidence of meaningful consultation with NPS, other than its initial comments on adverse effects sent to
  BOEM on May 8, 2019.

#### Town and County of Nantucket via their Attorneys

Submitted: May 10, 2019

#### Individual Comments from Correspondence (Continued)

- The FAA is not listed as a Consulting Party, nor is it listed as a signatory on the draft MOA. In short, we have no information regarding BOEM's consultation with FAA or Vineyard Wind's plans to apply for FAA permits or approvals.
- The USCG has an important role to play with respect to offshore wind farms, through participation in BOEM's state
  renewable task forces. USCG's consultation role is not clear from the available documents. BOEM should disclose
  information on how the USCG is involved.
- The recent focus on mitigation is premature considering the first step of NHPA Section 106—identification of historic properties—is incomplete. This is a glaring gap in the process to-date. Our client cannot finalize a decision on mitigation without a complete inventory.
- The Town of Nantucket has not received copies of the draft archaeological reports submitted and shared with some consulting parties on October 16, 2018. Identification of properties should include not only archaeological eligible for the National Register, but also properties eligible as TCPs associated with local tribes.
- The COP does not clearly state whether any onshore facilities may have an effect on historic properties.
- It seems the agencies are conflating a Visual Effects Assessment with a cultural resource effects assessment. While the Vineyard Wind Project Historic Properties Visual Assessment refers to historic properties, the NHL- status historic district is the only property mentioned in the Nantucket Section, compared to the several individual properties call out on Martha's Vineyard. Greater care is necessary in listing and enumerating historic properties.
- The MOA section that refers to the implementation of a discovery plan is not sufficiently detailed, as they do not define whether consulting parties will be notified in the event of a discovery and whether adjustments to mitigation are possible.
- The MOA should address unanticipated impacts on visual, cultural, and historic resources, on tourism and otherwise, both during the projected 18 month construction period and during the length of the lease period.
- BOEM asks consulting parties to accept certain measures as mitigation that are in fact better defined as minimum best practices for off-shore wind farms.
- BOEM should implement best practices for the Vineyard Wind and adjacent projects. This Project will set a precedent for all future offshore wind projects.
- BOEM is rushing the parties toward a premature and arbitrary decision on mitigation. BOEM required consulting parties to
  provide appropriate resolution measures prior to its issuance of the Finding of Adverse Effect, consulting parties have not
  yet finished commenting on adverse effects, BOEM has failed to consider cumulative effects of multiple offshore wind
  farms planned for adjacent areas, BOEM has not obtained sufficient input from other federal agencies with statutory
  obligations, resource identification has not been completed.
- A full understanding of the adverse effects on the NHL is fundamental to any mitigation discussion, and mitigation for the NHL cannot be considered in isolation from other adverse effects on historic resources.
- Mitigation discussed during the April 30, 2019 meeting pales in comparison to mitigation paid in other comparable
  projects, indicating that BOEM and Vineyard Wind are taking advantage of consulting parties who are inexperienced in
  these matters.
- BOEM should not classify Automatic Detection and Lighting System as a mitigation because the Vineyard Wind Lease
  Area at its nearest point is only 12.2 nautical miles from the southeast corner of Martha's Vineyard and a similar distance to
  Nantucket Historic District. Because BOEM can require compliance with FAA advisory circular 70/7460-1L CHG1 on
  projects more than 12 nautical miles offshore, this measure should be a minimum standard for offshore wind projects rather
  than mitigation to lessen adverse effects.
- BOEM should explain the grounds for its rejection of a mitigation fund. Ongoing mitigation funding is appropriate for a
  project whose adverse effects will be long-term and cannot be reasonably minimized and whose impacts cannot be fully
  understood before Project construction.
- The Town continues to believe that a community mitigation fund is the most appropriate and equitable solution for funding local preservation projects to offset impacts to the NHL and TCP.
- BOEM has not explained why it changed position and rejected the proposal for a mitigation fund. BOEM's refusal to
  support an unspecified mitigation approach where parties agree to a dollar amount and parties subsequently select projects
  is shortsighted. BOEM and Vineyard Wind need to ensure that Nantucket will have the means to cope with the adverse
  effects the wind farm causes over the next 30-80 years or longer.
- The Town also request various documentation in the comment letter pg. 17

#### **Comment Summary**

CHP states that BOEM is rushing the Vineyard Wind Project to completion and failing to address the immediate and long term adverse effects in a meaningful way. BOEM: (1) improperly issued the Finding of Adverse Effect, which is based upon unreliable and incomplete information; (2) required consulting parties, who are still commenting on adverse effects, to suggest resolution measures even before BOEM issued the Finding of Adverse Effect; (3) inadequately considered cumulative effects of the multiple offshore wind farms planned for neighboring lease areas; (4) failed to obtain sufficient input from other federal agencies that are obligated to fulfill statutory and regulatory duties on this project; and (5) is not yet finished identifying historic and cultural properties potentially affected by the Project..

#### U.S. Army Corps of Engineers (USACE)

#### Submitted: May 10, 2019

#### **Individual Comments from Correspondence**

- The USACE concurs with BOEM's Finding of Adverse Effect for the Vineyard Wind Project on the Gay Head Light and the Nantucket Island National Historic Landmark.
- It is the USACE understanding that the identification of additional historic properties is ongoing and additional effects determinations will be made for any historic properties identified in the APE. The USACE concurrence is based on the Finding of Adverse Effect dated April 10, 2019.

#### **Comment Summary**

The USACE concurs with the April 10, 2019 Finding of Adverse Effect; however recognizes that additional determinations will be made and state that their concurrence is limited to the April 10 document.

#### **Vineyard Power Cooperative**

#### Submitted: May 15, 2019

#### **Individual Comments from Correspondence**

- The Cooperative thanked BOEM for the time and effort it has put into the process of leasing the Outer Continental Shelf.
- The Cooperative believes that the Project is imperative to counter the threat of increased carbon in the atmosphere.
- The Cooperative highlighted that BOEM in response to public comments increased the allowed distance from the coast for wind farms from 9 nautical miles to 12. The Cooperative asserts that at a September 13, 2017 meeting, the Nantucket Select Board expressed support for this plan.
- The Cooperative contends that over the last 8 years, the Town of Nantucket and its residents had the opportunity to participate in planning activities and failed to do so, and believes they are engaging in delay tactics. The Cooperative urges that the NHPA Section 106 Process proceed.

#### **Comment Summary**

The Cooperative supports the Project and believes that it is imperative to the long-term survival of coastal areas in the region. It believes that Nantucket and its residents are engaging in delay tactics.

#### Vinevard Wind

#### Submitted: April 30, 2019

#### **Individual Comments from Correspondence**

- The proponent suggested revisions, additions, clarification, changes, and comments to BOEM's April 10, 2019 Finding of Adverse Effect.
- The suggestions included updated figures, clarifications of text, and updates to images.

#### **Comment Summary**

The proponent provided comments and suggested revisions to the April 10, 2019 Finding of Adverse Effect.

# Public: Alan Meinke

#### Submitted: May 6, 2019

# **Individual Comments from Correspondence**

- Mr. Meinke claims that the Project's negative impacts on Nantucket's tourist dependent economy are immeasurable and irreversible.
- Mr. Meinke believes that the Project alters the historic character of Nantucket, in particular the navigable waters where the Project will be located.
- Mr. Meinke requested that the Project not be approved.

#### **Comment Summary**

Mr. Meinke believes that the Project will have a permanent, damaging impact on Nantucket's economy and historic character and requested that the Project not be permitted to continue.

#### Public: Kathleen and Dan Knise

#### Submitted: May 6, 2019

#### **Individual Comments from Correspondence**

- The residents are concerned about the impacts on the natural resources of Nantucket and the viewshed.
- The residents believe that the Project will negatively impact the historic nature of Nantucket.
- The residents requested that impacts of the Project be further investigated and mitigation measures implemented, including removing the first few rows of WTGs and limiting nighttime lighting

#### **Comment Summary**

The residents are worried that Nantucket's unique viewshed will be negatively impacted by the Project and requested additional investigation of its impact.

#### Public: Nantucket Civic League

#### Submitted: May 10, 2019

#### **Individual Comments from Correspondence**

- The Civic League believes that that BOEM should require the following mitigation: 1) painting the WTG a "camouflaging" gray color; 2) installation of an Aircraft Detection Lighting System; and, 3) relocating or removing the first several rows of WTGs closet to Nantucket.
- The Civic League requests that the Project conduct visual simulations at different elevations and from different historic properties, at different times of day, and in varied weather conditions. It believes that the current simulations are an inadequate representation of the visual impacts, which impedes an informed mitigation process.
- The Civic League requests mitigation measures to address the economic impact on the entire island.

#### **Comment Summary**

The Civic Leagues agrees with suggested physical mitigation measures for the WTGs and believes that additional measures are required for anticipated economic impacts that will affect the island. In addition, the Civil League believes that additional simulations with varying conditions at different locations are needed.

#### Public: Clark Wagner, homeowner

#### Submitted: May 10, 2019

#### **Individual Comments from Correspondence**

- The homeowner is concerned about the negative visual impact on Nantucket.
- The homeowner is requesting the implementation of proposed visual mitigations, including painting the WTGs gray, installation of an Aircraft Detection Lighting System, and relocating the first few rows of WTGs.
- The homeowner is also concerned about the environmental impact of the windfarm and requested that environment impacts by studied and mitigated.

#### **Comment Summary**

The homeowner is concerned about the visual and environmental impacts of the Project. He requested the implementation of the proposed visual mitigations and that environmental impacts be studied and mitigated.

# **Public: Wingate Companies**

#### Submitted: May 8, 2019

# **Individual Comments from Correspondence**

The firm asserts that the Project will create adverse impacts for Nantucket (no further details was provided).

#### **Comment Summary**

The firm expressed a general concern about negative impacts for Nantucket.

# Public: Jocelyn Duffy

# Submitted: May 8, 2019

#### **Individual Comments from Correspondence**

- The homeowner is concerned about potential negative impacts to the area's historic nature, land, water, and human and non-human inhabitants.
- The homeowner requested diligence when reviewing the Project.

#### **Comment Summary**

The homeowner is concerned about negative impacts to the area's resources and requested that the Project be diligently reviewed.

# **Appendix B-2: Public and Consulting Party Comments on June 2019 Revised Finding of Adverse Effect**

#### U.S. Army Corps of Engineers

Submitted: June 27, 2019

#### **Summary of Individual Comments from Correspondence**

• The U.S. Army Corps of Engineers concurs with BOEM's revised Finding of Adverse Effect for the Vineyard Wind Project on the Gay Head Light, the Nantucket Island National Historic Landmark, and ancient landforms that contribute to the Nantucket Sound Traditional Cultural Property.

#### **Comment Summary**

The U.S. Army Corps of Engineers concurs with BOEM's Finding of Adverse Effect for the Vineyard Wind Project.

# Chappaquiddick Tribe of the Wampanoag Nation

Submitted: July 20, 2019

#### **Summary of Individual Comments from Correspondence**

- The Tribe states that they did not become a consulting party to the Vineyard Wind NHPA Section 106 review until April 9, 2019, and would like the revised Finding of Adverse Effect revised to state as such.
- The Tribe agrees with the inclusion of the entirety of Chappaquiddick Island as part of a National Register of Historic Places eligible Traditional Cultural Property.
- The Tribe agrees with the inclusion of the Chappaquiddick Lots of North Neck and Town of Edgartown to areas that will be visually affected by the Vineyard Wind Project and the exclusion of the Cape Poge Light and Sampson Hill areas from consideration. The Tribe would also prefer if the Chappaquiddick names for the Chappaquiddick Lots of North Neck and Town of Edgartown were used in the Finding of Adverse Effect. The preferred name for the Chappaquiddick Lots of North Neck is "North Neck-Sliver Lots" and for Town of Edgartown the preferred name is "Woodland Reservation Lots."
- The Tribe has still not received any data, studies, or other analysis that would allay their concerns about damage to the landshelf, shoreline, and salt pond barriers as well as their fishing and clamming subsistence rights from the seafloor excavations associated with export cable and WTG installation.
- The Tribe expressed concern that they have not been party to the discussions and agreements related to impacts to submerged ancient landforms. The Tribe expects to be treated in the same manner and have access to the same information as the Federally recognized Wampanoag Tribes, as the ancient landforms are significant to all Wampanoag Peoples.
- The Tribe stated that on May 8, 2019, they requested the opportunity to review all of the same materials shared with the Federally recognized Tribes and that BOEM stated a webinar could be organized to share the information. The Tribe states they have not received an invitation to a follow-up webinar.

#### **Comment Summary**

The Tribe provided both editorial and substantive comments on the content of the revised Finding of Adverse Effect. Editorial comments included clarification on the date the tribe became a consulting party and the use of the Tribe's place names for areas on Chappaquiddick Island. The Tribe agrees with the visual area of potential effect for the Chappaquiddick Traditional Cultural Property as defined by BOEM in the revised Finding of Adverse Effect. The Tribe is still concerned about potential direct impacts to the shoreline and salt pond barriers and fish and oyster populations from construction and installation of the offshore export cable and WTGs.

The Tribe would also like to be party to discussions about adverse effects and potential mitigations to resolve adverse effects to submerged ancient landforms. The Tribe would like to be provided with all of the information previously shared with the Federally recognized Wampanoag Tribes as well as be involved in any discussion regarding the ancient landforms, as they believe the landforms are part of a shared, Wampanoag Traditional Cultural Property.

# Nantucket Historic District Commission (NHDC)

Submitted: July 20, 2019

#### Summary of Individual Comments from Correspondence

- The NHDC states that the organization wants to reiterate their concerns as provided in their letter proposing mitigation measures for the Vineyard Wind Project dated April 19, 2019 (enclosed with this letter).
- The NHDC also registers its full support of concerns submitted by Cultural Heritage Partners by letter dated July 20, 2019, on behalf of the Town of Nantucket and related parties.

# Comment Summary

The NHDC did not provide any specific comments on the revised Finding of Adverse Effect. The organization reiterated their previous comments and stated their support of the comments provided by Cultural Heritage Partners on behalf of the Town of Nantucket.

#### Town and County of Nantucket (the Town)

# Submitted: July 20, 2019

#### **Summary of Individual Comments from Correspondence**

- The Town requests that BOEM provide more information on the "additional feedback" BOEM received that caused BOEM to issue an email dated July 15, 2019, stating that additional feedback needed to be incorporated into the Final Environmental Impact Statement before moving forward and that this will affect possible next steps for the NHPA Section 106 review. The Town believes the lack of information provided about the additional feedback potentially affects consulting parties' ability to comment on the revised Finding of Adverse Effect.
- The Town strongly supports BOEM's revised finding that visual effects to and from Nantucket's coastline constitute a direct, adverse visual effect to the Nantucket Historic District.
- The Town states that BOEM's revised finding is incomplete, as it does not provide a full accounting of the historic properties listed on the National Register of Historic Places (NRHP) that will be adversely affected. A complete list of historic properties contributing to the Nantucket National Historic Landmark (NHL) as of November 2018 is attached to the letter
- The Town disagrees with BOEM's conclusion that "[d]ue to the distance and open viewshed, the integrity of the properties would not be so diminished as to disqualify any of them for NRHP eligibility." In the Town's opinion, disqualification is not the test for determining whether BOEM may disregard a loss of integrity. The Town believes that BOEM must fully disclose and consider all known direct, indirect, and cumulative effects.
- The Town agrees with BOEM's inclusion of additional information about Project's effects on the Chappaquiddick Island Traditional Cultural Property (TCP), a newly identified property potentially eligible for the NRHP, along with BOEM's finding that the Project would cause direct adverse visual effects to multiple traditional cultural places within the TCP.
- The Town disagrees with BOEM's conclusion that there will not be an adverse visual effect to the Nantucket Sound TCP, even though BOEM has identified adverse physical effects to 19 submerged ancient landforms as contributing elements to the Nantucket Sound TCP that cannot be avoided. Unimpeded views to and from the Nantucket Sound TCP contribute to the Sound's high degree of integrity. The Project will impede these views, just as it will adversely affect in direct, indirect, and cumulative ways the currently unimpeded views to and from the Nantucket Historic District.<sup>10</sup>
- The Town agrees with BOEM that the Project will introduce visual elements that are out of character with the Town's NHL-designated landscape, which in turn affect the future maintenance of the Town's setting within the Nantucket Historic District. It is the Town's opinion, however, that this potential loss of integrity does not comport with the requirements of Section 110(f) of the National Historic Preservation Act (NHPA), which requires all possible planning to minimize harm.
- The Town appreciates Vineyard Wind's decision to relocate three WTGs to minimize adverse effects on the Nantucket Historic District
- The Town, however, is of the opinion that it is impossible for the Town, other consulting parties, and the public to understand the true nature of the Project's adverse visual effects because of problems previously identified with BOEM's visual simulations of daytime and nighttime visual effects.
- The Town objects to Vineyard Wind's characterization that its advocacy in the NHPA Section 106 process amounts to a tactic to delay the Project's permit.
- The Town is of the opinion that earlier information provided by BOEM to the consulting parties about adverse effects to the Nantucket Historic District and other resources listed in or eligible for listing in the NRHP was incomplete.
- The Town believes that BOEM has forced consulting parties to move forward with discussions on mitigation when a true
  accounting of adverse effects was not and still is not known. The letter states that BOEM must conduct NHPA Section 106
  in the order required by the NHPA Section 106 regulations, with information and conclusions at earlier stages informing
  later stages.

#### **Comment Summary**

Cultural Heritage Partners, PLLC, and the Law Offices of William J. Cook drafted the Town's response to the request for comments on the revised Finding of Adverse Effect. The Town agrees with a number of the findings in the revised Finding of Adverse Effect, including: that the Project will introduce visual elements that are out of character with the Town's NHL-designated landscape; that the new visual elements constitute a direct, adverse visual effect to the Nantucket Historic District; the inclusion of additional information about the Project's effects on the Chappaquiddick Island TCP; and Vineyard Wind's decision to relocate three WTGs to minimize adverse effects on the Nantucket Historic District. The Town's primary objections to the revised Finding of Adverse Effect, and the Project NHPA Section 106 review, include the completeness of the Project's assessment of visual affects; the methodology employed to assess the significance of adverse effects to historic properties; the conclusion that there will not be adverse visual effects to the Nantucket Sound TCP; that BOEM has not met the requirements of Section 110(f) of the NHPA, which requires all possible planning to minimize harm to NHL resources; and that BOEM has not conducted the NHPA Section 106 review in the order stipulated in the NHPA and its implementing regulations by asking consulting parties to discuss mitigation prior to finalizing the Finding of Adverse Effect.

<sup>&</sup>lt;sup>10</sup> As discussed in Section 3.4, the undertaking would affect 19 total submerged ancient landforms, of which 13 would contribute to the Nantucket Sound TCP.

Vineyard Wind Submitted: July 20th, 2019

#### **Summary of Individual Comments from Correspondence**

• Figure 2: The current figure is not intended to be a representation of the area of potential affect. The APE is represented in the figures in Appendix N of the Marine Archaeology Report. A better one-page visual representation of the APE can be found on Figure 3.1-19 from Construction and Operations Plan (COP) Volume I.

- Figure 3: The current figure is not intended to be a representation of the export cable corridor APE (the current figure shows the Offshore Export Cable Corridor centerline, not the full corridor width that is the APE). The APE is represented in the figures in Appendix N of the Marine Archaeology Report. A better 1-page visual representation of the APE can be found on Figure 3.1-15 from COP Volume I.
- Figure 5: The southern end of the cable route should enter the green shaded portion of the parking lot, instead of extending beyond the green shaded area. Did the Geographic Information System files provided in early May with the comments on the first version of the Finding of Adverse Effects help resolve this?
- Table 1: Since the table appears to be listing the marine archaeology reports chronologically, Vineyard Wind recommends
  that BOEM list the addendum prior to the final marine archaeology report, as the final report includes all the information in
  the addendum.
- Table 1: The 2019 report is a final, complete report that incorporates and supersedes the information previously provided in the 2018 report and the 2019 addendum.
- Visual impacts to the Gay Head Light: The phrase "during daylight hours" in relation to the 76 percent number should be deleted. The airport visibility this is referring to is reported over full 24-hour periods.
- Visual impacts to the Gay Head Light: Vineyard Wind believes this sentence should use similar language as is used in Section 3.2 of the Finding when describing the Nantucket National Historic Landmark (NHL), which states that "the new ocean-founded visual elements proposed in the COP would be visible in the ocean view from the Nantucket NHL..."

  Vineyard Wind does not believe the term "obstructed" is the most appropriate characterization of potential impacts to the ocean view from the Gay Head Light. As described in Section 8.0 of the Visual Impact Assessment (Appendix III-H.a of the COP), the location of the Wind Development Area more than 23 kilometers (14 miles) offshore eliminates all foreground, midground, and even near background views from visually sensitive public resources and population centers. Therefore, the ocean view will not be "obstructed"; however, project components will be visible on limited occasions. Vineyard Wind recommends using the same approach in this sentence as is used in Section 3.2 of the Finding of Adverse Effects, so that this reads, "it is estimated that the new ocean-founded visual elements proposed in the COP would be visible in the ocean view to the south and west from the Gay Head Light less than 76 percent..."
- Visual impact assessment for Gay Head Light: Vineyard Wind recommends adding this additional clarifying sentence:
   "Additionally, the calculated visibility measurements presented here and in the previous paragraph do not account for wind and wave induced sea spray and salts, so the visibility estimates may be considered conservative since they do not account for this light-reducing factor."
- Adverse effect on Nantucket NHL: The phrase "during daylight hours" in relation to the 68 percent number should be deleted. The airport visibility this is referring to is reported over full 24-hour periods.
- Adverse effects on Nantucket NHL: Vineyard Wind recommends adding this additional clarifying sentence: "Additionally,
  the calculated visibility measurements presented here and in the previous paragraph do not account for wind and wave
  induced sea spray and salts, so the visibility estimates may be considered conservative since they do not account for this
  light-reducing factor."
- Reducing adverse effects to submerged ancient landforms: The avoidance areas are more fully described by Table 6-2 of
  the final marine archaeology report, which indicates that the project will avoid 35 of 54 ancient landforms.

#### **Comment Summary**

Vineyard Wind provided editorial comments on the text and graphics in the revised Finding of Adverse Effect. The comments included minor revisions to the text (example: changing "an export cable to shore" to "two export cables to shore within a single corridor"); comments on the appropriateness of individual map graphics to accurately demonstrate the area of potential effects; revisions to the characterization of visual impacts to the Gay Head Light and Nantucket NHL; and revising the text describing the number of submerged ancient landforms avoided by the Project from 15 of 34 to 35 of 54 based on the data in Table 6-2 of the final marine archaeology report. 11

<sup>&</sup>lt;sup>11</sup> Subsequent to this input, Vineyard Wind determined that, of the 54 ancient landforms surveyed, 16 were at depths below the APE, and another 7 were outside of the APE for the current undertaking. Of the remaining 31 ancient landforms, the undertaking would be able to avoid 12, and would impact the remaining 19 (see Section 3.4).

| Appendix B-3: Public and Consulting Party Comments Prior to the Initial Finding |
|---|
|---|



December 19, 2017

Rachel Pachter

Vice President, Permitting Affairs The Commonwealth of Massachusetts

Vineyard Wind, LLC 700 Pleasant Street, Suite 510 William Francis Galvin, Secretary of the Commonwealth

New Bedford, MA 02740

Massachusetts Historical Commission

RE: Vineyard Wind Offshore Wind Energy Project, Massachusetts, BOEM Lease Area OCS-A 0501. MHC # RC.62940

Dear Ms. Pachter:

Staff of the Massachusetts Historical Commission (MHC), office of the Massachusetts State Historic Preservation Officer, have reviewed the Project Notification Form (PNF), submitted by the PAL, Inc., for the Upland Cabling aspect of the project referenced above in Barnstable and Yarmouth.

The MHC will continue to review the project pursuant to the Programmatic Agreement with the Bureau of Ocean Energy Management (BOEM) for Section 106 of the National Historic Preservation Act of 1966, as amended (36 CFR 800). The MHC looks forward to consultation with the involved federal and state agencies. A copy of the Environmental Notification Form (ENF) should be submitted to the MHC for review and comment when it is filed with the MEPA office.

The MHC looks forward to reviewing additional project information, including scaled existing and proposed conditions project plans, sized no larger than 11" by 17" for the preferred project alternative to assist BOEM in determining what effect, if any, the proposed project may have on significant historic and archaeological resources. Project information should also be submitted by project planners concurrently to the Massachusetts Board of Underwater Archaeological Resources (MBUAR). Project plans should show all proposed terrestrial and marine project impact areas, including materials staging and equipment storage areas, intertidal horizontal directional drilling entrance and/or exit pits, cable routes, turbine foundation and associated vessel anchorage locations within state and/or federal waters.

The State Archaeologist's permit (950 CMR 70) has been issued to the PAL to conduct the terrestrial archaeological reconnaissance survey for the Upland Cabling aspect of the project. The marine archaeological reconnaissance survey for the Export Cable aspect of the project is being conducted by Gray & Pape, Inc., in consultation with the MHC and MBUAR. The draft technical archaeological reports for the terrestrial upland cabling and marine export cable aspects of the project should be submitted to the MHC for review and comment.

These comments are offered to assist in compliance with Section 106 of the National Historic Preservation Act of 1966, as amended (36 CFR 800), Massachusetts General Laws Chapter 9, Sections 26-27C (950 CMR 70-71) and MEPA (301 CMR 11). If you have any questions concerning this review, please contact Jonathan K. Patton, at this office.

Sincerely,

Brona Simon

State Historic Preservation Officer

Executive Director State Archaeologist

Massachusetts Historical Commission

xc: Richard Warner, BOEM

Barbara Newman, USACOE-New England District Kate Atwood, USACOE-New England District

Bettina Washington, Tribal Historic Preservation Officer, Wampanoag Tribe of Gay Head (Aquinnah)

Ramona Peters, Mashpee Wampanoag Tribe

Victor Mastone, MBUAR

Deborah C. Cox, PAL, Attn: Duncan Ritchie

Mike Tuttle, Gray & Papc, Inc.

# RECEIVED

NOV 27 2013

Office of Renewable Energy Programs



# The Commonwealth of Massachusetts

William Francis Galvin, Secretary of the Commonwealth Massachusetts Historical Commission

November 21, 2018

Brandi Carrier
Deputy Federal Preservation Officer
Environmental Branch for Renewable Energy
Bureau of Ocean Energy Management,
Department of the Interior
760 Paseo Camarillo, Suite 102 (CM-102)
Camarillo, CA 93010

RE: Vineyard Wind Offshore Wind Energy Project, Massachusetts, BOEM Lease Area OCS-A 0501. MHC #RC.62490. EEA #15787.

Dear Ms. Carrier:

Staff of the Massachusetts Historical Commission (MHC), office of the Massachusetts State Historic Preservation Officer, have participated in a BOEM webinar on November 7, 2018 for the project referenced above. The MHC looks forward to receiving a copy of the webinar and meeting minutes from the November 7, 2018 presentation for review and comment. The MHC has also received a copy of the draft Construction and Operations Plan (COP) for the project on October 5, 2018. The MHC continues to coordinate the state and federal historic preservation reviews for the project. The project proponent should continue to submit Massachusetts Environmental Policy Act Environmental Impact Reports to the MHC for review and comment as they are developed.

Documents submitted by BOEM and reviewed by MHC include the Vineyard Wind Historic Properties Visual Impact Assessment prepared by Epsilon Associates, Inc., COP Appendix III-H.a, Vineyard Wind Project Visual Impact Assessment, COP Appendix III-G, Preliminary Terrestrial Archaeology Resource Report and Permit Application, and the archaeological report, Marine Archaeological Services in Support of the Vineyard Wind Offshore Wind Energy Project Construction and Operations Plan OCS-A 0501 Lease Area and Export Cable Corridors Offshore Massachusetts, prepared by Gray & Pape, Inc.

Information conveyed during the webinar indicates that BOEM intends to make a finding of adverse effect for the project for adverse visual effects to multiple historic properties within the project viewshed, including the Nantucket Historic District and the Gay Head Lighthouse. The MHC looks forward to reviewing BOEM's findings and determinations for the project's visual effects. The MHC recommends that BOEM continue to consult with the Nantucket Historic District Commission, Town of Aquinnah, Martha's Vineyard Museum and National Park Service regarding effects to these National Historic Landmarks. Please also continue to consult with the Tribal Historic Preservation Officers of the Wampanoag Tribe of Gay Head (Aquinnah) and Mashpee Wampanoag Tribe regarding effects to Nantucket Sound and other Traditional Cultural Properties.

Identification efforts for archaeological resources have not yet been completed. Information conveyed during the webinar indicates that two historical period shipwrecks have been identified within the project area of potential effect. The marine archaeological report indicates that one shipwreck has been identified (report Figure 5-11; pg. 62), although the wreck size, location and opinion of potential significance is not included in the report text or Side Scan Sonar Contact Tables (report Appendix D).

According to the marine archaeological report (pp. 70-71), two vibracore locations (VC-40, 41) contain intact peat layers characteristic of intact terrestrial deposits with radiocarbon dates corresponding to the Archaic Period (approximately 8,000 to 3,000 years ago). As the preferred project alternative is refined, project planners and archaeological consultants should continue to coordinate archaeological terrestrial and marine survey efforts. Previous relevant archaeological research, including information in the MHC's files such as recorded archaeological site records and cultural resource management survey reports within the middle Cape and Nantucket Sound related to the Nantucket Sound Traditional Cultural Property, should be incorporated into the draft marine archaeological report in order to provide preliminary opinions of significance. The results of the final BOEM Best Practices for Developing Protocols for Reconstructing Submerged Paleocultural Landscapes and Identifying Ancient Native American Archaeological Sites in Submerged Environments which is in preparation by the University of Rhode Island should also be reviewed and referenced.

Coordination of survey methodologies should ensure that any identified archaeological resources, including intact paleosols that may contain significant ancient Native American archaeological resources, are consistently evaluated and interpreted in appropriate historical contexts within the cultural history of Massachusetts. Draft marine archaeological survey reports should be submitted to the MHC for review and comment as they are developed. Avoidance of shipwrecks and intact paleosols is recommended where feasible. If avoidance is not feasible, then site examination methodologies. such as systematic vibracoring, may be required to define the horizontal and vertical extent of archaeological resources. site contents, and significance.

I have issued a State Archaeologist's permit (950 CMR 70) to the PAL, Inc., to conduct intensive (locational) archaeological survey and a program of archaeological monitoring for the upland cable aspect of the project in Barnstable and Yarmouth. The MHC looks forward to reviewing the draft archaeological report(s) for the upland cable aspect of the project, and to consult regarding alternatives that would avoid or mitigate adverse effects to significant archaeological resources. A written Post-Review Discoveries protocol should also be developed and implemented for the project consistent with the Massachusetts Unmarked Burial Law (Massachusetts General Laws, Chapter 38, Section 6; Chapter 9, Section 26A and 27C; and, Chapter 7, Section 38A; all as amended). Implementation of the protocol will facilitate any future consultation that may be required to avoid, minimize or mitigate adverse effects to any significant archaeological resources, including unmarked human burials, identified during project construction.

These comments are offered to assist in compliance with Sections 106 of the National Historic Preservation Act of 1966 (36 CFR 800) as amended. If you need information or have any questions concerning these comments, please contact Jonathan K. Patton of my staff.

Sincerely,

Brona Simon

State Historic Preservation Officer

Executive Director
State Archaeologist

Massachusetts Historical Commission

xc: see attached 

AND SECURITY OF THE SECURITY O

xc:

Richard Warner, BOEM

Rachel Pachter, Vineyard Wind

Barbara Newman, USACOE-NED, Regulatory

Kate Atwood, USACOE-NED

Marc Paiva, USACOE-NED

Bettina Washington, Wampanoag Tribe of Gay Head (Aquinnah)

Ramona Peters, Mashpee Wampanoag Tribe

Bonnie Halda, NPS-National Historic Landmarks Program-Philadelphia

Reid Nelson, Advisory Council on Historic Preservation

Secretary Secretary Matthew A. Beaton, Executive Office of Energy & Environmental Affairs Attn: Purvi Patel, MEPA Unit

Bruce K. Carlisle, Director, Massachusetts Coastal Zone Management

Victor T. Mastone, Massachusetts Board of Underwater Archaeological Resources

Lauren Sinatra, Town of Nantucket

Stephen Welch, Nantucket Historic District Commission

Peter Temple, Aquinnah Planning Board

Phil Wallis, Martha's Vineyard Museum

Deborah C. Cox, PAL, Attn: Duncan Ritchie

Mike Tuttle, Gray & Pape, Inc.



# RECEIVED

JAN 29 3019

Office of Renewable Energy Programs

# The Commonwealth of Massachusetts

William Francis Galvin, Secretary of the Commonwealth
Massachusetts Historical Commission

January 15, 2019

Secretary Matthew A. Beaton Executive Office of Energy & Environmental Affairs Attn: Purvi Patel, MEPA Unit 100 Cambridge Street, Suite 900 Boston, MA 02114

RE: Vineyard Wind Offshore Wind Energy Project, Massachusetts, BOEM Lease Area OCS-A 0501. MHC #RC.62490. EEA #15787.

# Dear Secretary Beaton:

Staff of the Massachusetts Historical Commission (MHC) have reviewed the Final Environmental Impact Report (FEIR) prepared and submitted by Epsilon Associates, Inc., for the project referenced above. The MHC received and reviewed the archaeological report, *Intensive Archaeological Survey Proposed Substation Vineyard Wind Upland Cabling Project, Barnstable, Massachusetts*, prepared and submitted by the PAL for a portion of the Upland Cable portion of the overall project. The FEIR indicates that the Covell's Beach Route in Barnstable has been selected as the preferred project cable landfall route. The FEIR includes a response to MHC comments on the SDEIR on page 6-47.

The Bureau of Ocean Energy Management (BOEM) is reviewing the Construction and Operations Plan (COP) for the project. The MHC expects to participate in further consultation under Section 106 of the National Historic Preservation Act of 1966, as amended (36 CFR 800) with BOEM to assist in determining project effects to significant historic and archaeological resources. The MHC has also received a copy of the federal National Environmental Policy Act Draft Environmental Impact Statement for the project.

Results of the archaeological survey conducted for the substation aspect of the project identified the Vineyard Wind Findspot 1 and 2 ancient Native American archaeological sites, consisting of a quartz Small Stemmed-style projectile point and a single piece of quartz by-product of stone tool maintenance and/or manufacture. No additional artifacts, features or soil deposits were identified during substantial close-interval archaeological testing. In the MHC's staff opinion, additional archaeological investigation within the substation aspect of the project is unlikely to contribute additional significant archaeological data. Because the information content of the findspots are limited, it is the opinion of MHC staff that the Vineyard Wind Findspots 1 and 2 do not meet the Criteria of Evaluation (36 CFR 60) for listing in the National Register of Historic Places due to a lack of research potential.

The MHC looks forward to reviewing the complete marine archaeological survey results, and the results of archaeological monitoring for the archaeologically sensitive portions of the upland cable route from Covell's Beach in Barnstable. A written Post-Review Discoveries protocol should also be developed and implemented for the project consistent with the Massachusetts Unmarked Burial Law (Massachusetts General Laws, Chapter 38, Section 6; Chapter 9, Section 26A and 27C; and, Chapter 7, Section 38A; all as amended). The draft protocol should be submitted to the MHC for review and comment. Implementation of the protocol will facilitate any future consultation that may be required to avoid, minimize or mitigate adverse effects to any significant archaeological resources, including unmarked human burials, identified during project construction.

These comments are offered to assist in compliance with Section 106 of the National Historic Preservation Act of 1966, as amended (36 CFR 800), M.G.L Chapter 9, Sections 26-27C (950 CMR 70-71) and MEPA (301 CMR 11). If you have any questions or require additional information, please contact Jonathan K. Patton at this office.

Sincerely,
Brown Suran

Brona Simon

State Historic Preservation Officer

CLEVILLEY

Executive Director

State Archaeologist

Massachusetts Historical Commission

xc:

Richard Warner, BOEM
Barbara Newman, USACOE-New England District
Kate Atwood, USACOE-New England District
Bettina Washington, Wampanoag Tribe of Gay Head (Aquinnah)
David Weeden, Mashpee Wampanoag Tribe
Victor Mastone, MBUAR
Rachel Pachter, Vineyard Wind, LLC
Brian Lever, Epsilon Associates, Inc.
Deborah C. Cox, PAL, Attn: Duncan Ritchie
Mike Tuttle, Gray & Pape, Inc.



# TOWN AND COUNTY OF NANTUCKET

16 Broad Street Nantucket, Massachusetts 02554

Telephone (508) 228-7255 Facsimile (508) 228-7272 www.nantucket-ma.gov

April 30, 2018

Bureau of Ocean Energy Management Office of Renewable Energy Programs 45600 Woodland Road (VAM-OREP) Sterling, Virginia 20166

# INITIAL WRITTEN COMMENTS FROM THE TOWN OF NANTUCKET

RE: Public Scoping for the Draft Environmental Impact Statement for the Vineyard Wind Offshore Wind Energy Project

To Whom It May Concern:

The Town of Nantucket appreciates the opportunity to provide comments on the Vineyard Wind Offshore Wind Energy Project to the Bureau of Ocean Energy Management. As an island community, most vulnerable to the effects of climate change and rising sea levels, the Town of Nantucket supports viable, renewable energy projects—assessed to be competitive and reasonable, which support long-term price stability with the least economic impacts for local ratepayers.

In reviewing the Vineyard Wind Construction and Operations Plan, we have identified three topics of concern that could potentially impact our local community, economy, and environment, for which we offer the following comments:

# 1. Nighttime Lighting System

In order to preserve and protect Nantucket's nighttime environment and our heritage of dark skies, we strongly urge the use of FAA-approved "Aircraft Detection Light Systems" (ADLS), as the most environmentally-responsible lighting option.

In 2005, Nantucket adopted a lighting bylaw specifically "to preserve the rural nature of the countryside, enhance nighttime enjoyment of property, to protect property values by controlling light trespass, and to enhance the enjoyment of the night sky."

Strobing or blinking nighttime lighting systems, as are standardly installed on wind turbine generators (WTGs), are incongruous with Nantucket's lighting regulations

and will negatively impact the Island's cultural identity of historic and environmental preservation.

In selecting nighttime lighting systems for the wind turbine generators, it is imperative to balance the need for safety with the importance of protecting the Island's dark sky qualities, which significantly contribute to Nantucket's unique historical character and astronomical heritage.

The ADLS is designed to mitigate the impact of nighttime lights by deploying a radar-based system around a wind farm, turning lights on only when low-flying aircraft are detected. This smart activation feature allows aviation lights to remain off for an average 98% of the time, which makes this type of system the safest, most effective, and appropriate nighttime lighting solution for the Vineyard Wind project.

# 2. Daytime Visual Impacts

Nantucket's economy is seasonal in nature and tourism driven. Not only are visitors attracted to the Island's preservation of historic buildings, places, and districts, but also to its world-class, public beaches.

We are therefore sensitive to any potential visual impacts to the ocean horizon and sunset views, especially from the Island's southern coastline: from Madaket Beach in the west to Sconset Beach in the east.

To minimize the daytime visual impacts of the multiple wind turbine generators, which may result in negative local impacts to the character of the Island, we urge the following considerations:

- a. Reduce the development footprint by moving the first rows of turbines further from Nantucket's shore. In referencing the map of the "Wind Development Area for COP Review," we strongly advocate for the developer to relocate the closest thirteen WTGS from the first three rows, to the rear of the development area (see enclosed map markings). This design modification of essentially "pushing back" the closest, most visible WTGs from Nantucket, would minimize the local visual impact, without reducing the power output potential of the lease area.
- b. Defer development of the closest WTGs to allow technological advancements that could lessen the visual impacts. Based on public feedback of the visual simulations, we understand that that the most negative reactions to the WTG visuals are primarily associated with the *number* of turbines visible from the coastline, and not necessarily the size of the turbines. With the prospect of larger turbines (10-12MW) being available to developers in the near future, a lesser number of turbines will soon be required in order to achieve the same power output. We therefore strongly urge Vineyard Wind to defer the development of the lease area closest to Nantucket to allow for the future construction of fewer visible turbines.

# 3. Engagement of Nantucket Historical Review Boards in the Massachusetts Historical Commission Project Review

At over 30,000 acres, the Nantucket Historic District, which encompasses the entire island of Nantucket as well as the islands of Tuckernuck and Muskeget, is the largest conventional "National Historic Landmark District" by area in the contiguous United States. The Island's historic distinction is recognized in the National Register of Historic Places, the Massachusetts State Register of Historic Places, and the Inventory of Historic and Archaeological Assets of the Commonwealth.

Since 1955, the Nantucket Historic District Commission (HDC) has played a central role in the "preservation and protection of the Island's historic buildings, places and districts of historic interest through the development of an appropriate setting for these buildings, places and districts and through the benefits resulting to the economy of Nantucket in developing and maintaining its vacation-travel industry through the promotion of these historic associations."

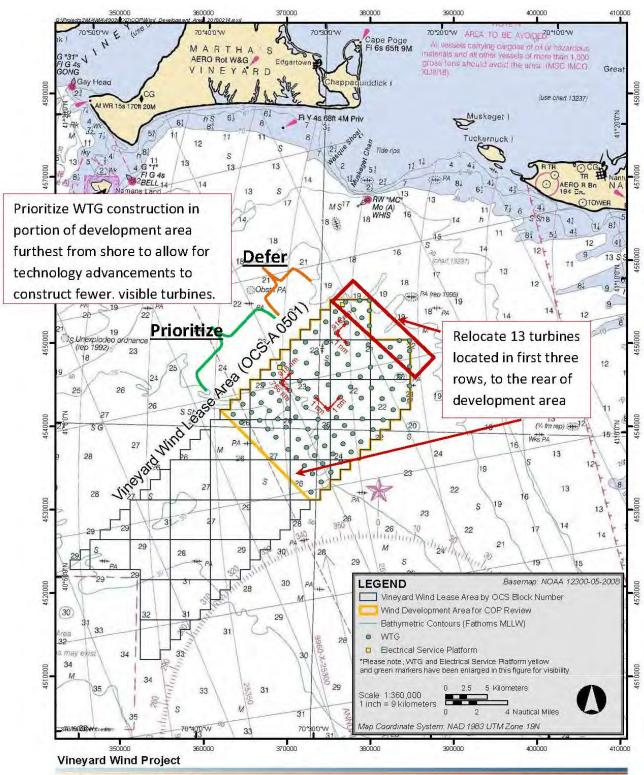
Due to the high cultural and historic sensitivity of the Island, and its proximity to the development site and cable routes, we strongly urge that Nantucket's historical and cultural review boards and stakeholders, such as the Nantucket HDC and the Nantucket Historical Commission, be consulted and engaged in any historic or archaeological review process of the Project.

We appreciate the opportunity to weigh in on this matter and look forward to engaging in productive efforts and discussions with Vineyard Wind, BOEM, and other stakeholders to help advance clean, affordable, resilient energy projects in the Commonwealth, which align with Nantucket's best interests.

Sincerely,

Jason Bridges, Chair Nantucket Select Board

Jan Refe



# Town and County of Nantucket Select Board • County Commissioners

Jason Bridges, Chair Matt Fee Rita Higgins Dawn E. Hill Holdgate James R. Kelly



16 Broad Street Nantucket, Massachusetts 02554

Telephone (508) 228-7255 Facsimile (508) 228-7272 www.nantucket-ma.gov

C. Elizabeth Gibson Town & County Manager

February 22, 2019

Program Manager Office of Renewable Energy Bureau of Ocean Energy Management 45600 Woodland Road Sterling, Virginia 20166

# Dear Program Manager:

The Town of Nantucket appreciates the opportunity to provide comments to the Bureau of Ocean Energy Management (BOEM) in response to the Draft Environmental Impact Statement (DEIS) for Vineyard Wind's proposed Construction and Operations Plan (Lease Number OOCS-A-0501). These written comments supplement the oral comments presented by the Town of Nantucket's Energy Coordinator at the February 11, 2019 Public Hearing held in Nantucket.

The Town of Nantucket supports the responsible development of cost-effective offshore wind as an opportunity to help the Commonwealth meet its Greenhouse Gas (GHG) emission reduction mandate, address the retirement of aging power plants, provide economic development opportunities for Massachusetts businesses, and job creation for Massachusetts residents.

The Town of Nantucket acknowledges the important benefits that the Vineyard Wind project (the Project) may specifically provide, such as:

- Improved reliability of the regional power system,
- Electricity cost savings, and
- Reduced air emissions from fossil fuel fired plants

The following comments should only be construed as constructive, aimed at assisting BOEM with this important analysis. The Town appreciates the significance of getting this first project right, as it will serve as an important precedent for future projects. At this stage of development, it is vital that historic and ecological impacts are clearly recognized and mitigated to the fullest extent.

Notwithstanding the general support that the Town of Nantucket has for cleaner energy alternatives, we have identified, in close consultation with numerous local stakeholder groups, several areas of concern, which may adversely impact Nantucket's natural environment,

maritime economy, and rich cultural heritage. These concern, based on input from the community and reached in agreement with key local stakeholders, are as follows:

# Requiring Higher Standards for Nighttime Lighting Systems

In order to preserve and protect Nantucket's nighttime environment and heritage of Dark Skies, we strongly urge for BOEM to formally require the utilization of FAA-approved "Aircraft Detection Light Systems" (ADLS), the most environmentally-responsible and locally appropriate lighting option available, as part of the COP approval.

In selecting nighttime lighting systems for the wind turbine generators (WTGs), it is imperative to balance the need for safety with the importance of protecting the Island's Dark Sky qualities, which significantly contribute to Nantucket's unique historical character and astronomical heritage. Strobing or blinking nighttime lighting systems, as are standardly installed on WTGs, are incongruous with Nantucket's lighting regulations and will negatively impact the Island's cultural identity of historic and environmental preservation.

Aircraft Detection Light Systems should become the new standard for all offshore wind developments, especially those sited within the viewsheds of historic landmarks.

# Addressing the visual impacts on Nantucket, a National Historic Landmark

The Nantucket Historic District was designated a National Historic Landmark (NHL) by the Federal Department of the Interior on November 13, 1966, and it remains one of only 2,600 places in the nation with that distinction. We are deeply concerned with the maintenance of the Island's character in this regard.

We disagree with the DEIS conclusion that the project's visual effects on Nantucket would be "minor," or adequately mitigated by paint color or ADLS lighting alone. The size and scale of the project within the viewshed of the Island (as illustrated by the photos in Appendix III-H-a of the COP) will negatively affect Nantucket's designation as a National Historic Landmark.

As was concluded in the "Findings of Adverse Effect" of the Cape Wind project on the Nantucket Historic District:

"The interruption of the natural horizon line by the WTGs and related structures will alter the historic Nantucket Sound setting of the Nantucket Historic District NHL, a historic early settlement, maritime and premier whaling village, and summer resort. These changes constitute an alteration of the historic character, setting, and viewsheds that make Nantucket nationally significant and eligible for conclusion in the National Register and a NHL.<sup>2</sup>"

We note that the NHL for the Nantucket Historic Landmark District encompasses the entire island of Nantucket, as well as the islands of Tuckernuck and Muskeget, and the definition of a

<sup>&</sup>lt;sup>1</sup> National Historic Landmarks Program-nps.gov

<sup>&</sup>lt;sup>2</sup>Cape Wind DEIS, Appendix 5.10-F, p. 42

National Historic Landmark "is a building, district, object, site or structure that is officially recognized by the United States government for its outstanding historical significance."<sup>3</sup>

To minimize the visual impacts of WTGs, the Town of Nantucket supports a reduction of the project's development footprint (Alternative E), in part by removing or relocating the northernmost rows of turbines, closest to Nantucket's shore (Alternative C).

The removal of *at least* the six closest WTGs from Nantucket would "reduce indirect (i.e., visual) impacts on the historic properties on Martha's Vineyard, the Nantucket Historic District, and Nantucket Sound, from which the proposed Project would be visible (see Section 3.4.3.3)."

This design modification of essentially "pushing back" the closest, most visible WTGs from Nantucket, would minimize the adverse visual impacts upon the Nantucket Historic District, without reducing the power output potential of the lease area.<sup>5</sup>

Because of the large size and height of the Project's preferred 9.5MW MHI Vestas WTGs, the visual impact of the structures on the Nantucket viewshed is a significant environmental impact requiring careful assessment, minimization, and mitigation, above and beyond the limited scope of the Section 106 Review.

## Failure to Assess the Project's Specific Impacts on the Unique History and History-Related Tourism of Nantucket

Tourism is the lifeblood of Nantucket's economy, with economic activity related to tourism accounting for over 70% of the Island economy. Notwithstanding the European experience with windfarms, there are no relevant precedents in the U.S., and certainly none with the historical preservation and significance of Nantucket.

Nantucket's unique appeal is firmly rooted in its historic character and pristine environmental characteristics. The size and scale of the Project within the viewshed of the Island is a source of concern for the preservation of the Island's cultural character. The DEIS does not adequately address the impacts on Nantucket-specific tourism related to its historical significance, remote sense of place, natural preservation, or pristine setting of island beaches.

Furthermore, the DEIS fails to evaluate the viewshed impact on the quality of life for the residents of Nantucket. As evidenced by Figure 3.4.4-1<sup>7</sup>, the Project will be visible from all vantage points on the southern coast of Nantucket, and neighboring islands such as Tuckernuck. Many local residents, such as those who live in Madaket, just 14.7 miles from the closest proposed WTGs, treasure the unobstructed ocean views, a resource that has remained unspoiled by industrial elements for thousands of years.<sup>8</sup>

<sup>&</sup>lt;sup>3</sup> National Historic Landmarks Program-nps.gov

<sup>&</sup>lt;sup>4</sup> DEIS, p 3-143

<sup>&</sup>lt;sup>5</sup> DEIS, p 2-14

<sup>&</sup>lt;sup>6</sup> Monitoring the Nantucket Economy: An Update to the 1993 Nantucket Economic Base Study, June, 2002, Sponsored by the Nantucket Planning and Economic Development Commission and the Nantucket Island Chamber of Commerce, p 7 & 8

<sup>&</sup>lt;sup>7</sup> DEIS, p 3-154

<sup>&</sup>lt;sup>8</sup> Madaket Residents Association DEIS Comments, 22 February 2019.

As recognized in the DEIS, under the National Environmental Policy Act, care must be taken to avoid adverse impacts, and in particular "Irreversible commitments occur when the primary or secondary impacts from the use of a resource either destroy the resource or preclude it from other uses." BOEM must carefully consider the impacts on Nantucket's unique character which we contend is a "resource" both to the Island's economy and under NEPA's definition.

These potential adverse effects must be further analyzed and quantified.

#### **Inadequate Visual Simulations**

The current simulations are incomplete and inadequate to show the actual impact of the WTGs, which is necessary to fairly assess adverse impacts and to determine appropriate minimization and mitigation measures. The DEIS does not include photosimulations showing the aesthetic impacts of the Project. Instead, these are contained in a separate document located on BOEM's Vineyard Wind webpage, in a format and quality impossible to accurately judge or interpret. For certain vantage points, such as the Madaket Beach and Surfside Beach locations, the simulations were taken from the most advantageous beach-level elevations rather than on the bluffs or more elevated popular public-viewing locations along Nantucket's south shore, such as Sanford Farm. As a result, the visual simulations provide a "best case" representation of the Project's visual impact upon the Island's southern horizon, a key contributing element of Nantucket's nationally-significant maritime history.

Photosimulations during sunset—a well-known tourist and resident asset—remain missing. The video simulations simply do not capture the extraordinary experience of a Madaket Sunset. Additional simulations representing each season, with strict adherence to best practice guidelines and methodology, as identified by BOEM's Compendium Report for the New York Call Area, are necessary.

We also seek updated visual simulations that reflect any change in final WTG placement or layout, such as the scenarios presented in Alternative D.<sup>11</sup>

#### **Export Cable in Nantucket Coastal Jurisdiction**

One of the options included in the DEIS is an export cable route through Nantucket's coastal water jurisdiction ("Eastern Muskeget" route). The final report should identify, demonstrate, and enumerate what specific mitigation measures and benefits would accrue to Nantucket if this option is exercised, especially if this option is determined to disrupt fisheries and local commercial fishing activities. At this time, we recognize the numerous comments and recommendations provided by the Massachusetts Division of Marine Fisheries in their February 5, 2019 letter to the Nantucket Conservation Commission (Appendix A), which warrant further analysis and consideration. As stated in their letter, the Division of Marine Fisheries recognizes that the export cable route area is significant to many marine fisheries species and therefore requirements aimed at monitoring and restoration must be imposed.

<sup>&</sup>lt;sup>9</sup> DEIS, p. ES-5.

<sup>10</sup> https://www.boem.gov/Vineyard-Wind-Nantucket-Visuals/

<sup>&</sup>lt;sup>11</sup> DEIS, p 2-11

#### Impacts to Commercial and Recreational Fishing Activities

Nantucket has a robust fishing industry which is threatened by the overall project and in particular the export cable route through Nantucket's coastal waters. The design of the wind farm conflicts with commercial fishing methods creating a safety hazard to both commercial fishermen and recreational boaters. Additionally, as stated above, there is potential damage to commercial fisheries, including those for squid, river herring, shad, sea herring, striped bass, lobster, Jonah crab, horseshoe crab, and conch, which have not been addressed in the DEIS.

#### **Vessel Traffic**

The DEIS indicates a planned maintenance schedule requiring 392 vessel trips in a typical year. This incremental vessel traffic, over 30 years, can have a material impact on Nantucket and its surrounding waters well beyond the 2-3-year proposed installation period. Vessel routes should be established in advance to minimize these impacts.

#### **Need for Consistent Best Practices and Minimum Guidelines**

Lastly, we are concerned over the lack of minimum guidelines and best practice standards established to date for US offshore wind projects, *especially* as relates to adverse visual impacts upon National Historic Landmarks. This project, and how it is evaluated and permitted, will set the precedent for all future projects off our southern shore and along the entire Atlantic Coast. We are concerned with this project serving as a "learning exercise" for all other offshore wind projects to follow and placing Nantucket in the unfortunate role of a guinea pig.

It is therefore essential that there be consistency in the criteria applied to this project and subsequent future sites. Due to the high cultural and historic sensitivity of the Island, and its close proximity to the development site and cable routes, we insist that best practice criteria be applied, however and wherever possible. These minimum standards would include:

- Clear guidelines for Visual Impact Assessments and Visual Simulations, such as:
  - O Standards and methodology, as identified in the "Renewable Energy Viewshed Analysis and Visualization Simulation for the New York Outer Continental Shelf Call Area: **Compendium Report**" 12
  - o Panoramic Photomontages, such as Trueview Simulations
  - O Single Frame simulations per season and during specific times of local concern (i.e. sunset), from nondeceptive angles or perspectives (i.e. beach level vs. bluff). The public should be able to easily compare the visual simulations from different developers "apples to apples" for projects within the same viewshed.
  - O Use of 3D software that permits the viewer to create custom views, such as submitted in the 400-page visual simulation assessment within the DEIS for Deep Water Wind's Block Island Wind Farm.<sup>13</sup>
- Requiring the least impactful nighttime lighting, such as Aircraft Detection Lighting Systems, as part of the COP Approval Process.
- Requiring all windfarms in a specific region to use the same paint color, determined to be most effective in minimizing the visual impacts, per specific atmospheric/geographical conditions of the lease sites.

http://dwwind.com/wp-content/uploads/2014/08/Appx-S1-Visual-Impact-Assessment.pdf

<sup>12</sup> https://www.boem.gov/Compendium-Report-Final/

- Establishing minimum set-back standards from land, with specific considerations for historic landmarks and areas with tourism-driven economies. The distance from Nantucket's shores is 14.7miles, which is arbitrary as a measure, and admittedly less than the "break even" point for social acceptability as analyzed by the University of Delaware. We propose that 17.65 miles, or half of the 35.3-mile visual buffer (limit of WTG visibility) be considered as a more appropriate and reasonable initial benchmark for a minimum setback. The proposed 14.7 miles is too close a distance to a National Historic Landmark and sets a dangerous and irresponsible precedent for the industry.
- For communities with historical significance, BOEM should help ensure that local stakeholders receive fair and direct access to any state and federal agencies or resources, which may provide critical regulatory guidance on how best to avoid, minimize, and mitigate the local impacts of offshore windfarms. This support would be provided independent of the Section 106 process, and would, for example, identify and encourage dialogue between communities with their State Historic Preservation Officer (SHPO) and the Advisory Council on Historic Preservation (ACHP), connections the Town has been unsuccessful in establishing to date.
- Requiring appropriate project mitigation measures to offset the impacts to communities, such as community benefit agreements, offshore wind mitigation trust funds, or other economic development arrangements, as are standard in the offshore wind industry. This is a critical juncture in the development of the U.S. offshore wind industry, and we believe the citizens and businesses of Nantucket are open minded, if not supportive, of a successful industry. For this to be the case, there must be a meaningful sharing of the benefits from this development. At present, unlike arrangements with Barnstable, Martha's Vineyard, and the Rhode Island Fishing Advisory Board, there are no proposed tangible benefits in terms of electric rates, grants or other mitigation measures to balance the impacts borne upon Nantucket.

The Town of Nantucket is supportive of the responsible development of wind energy as an alternative to traditional sources and means to achieve the State's clean energy goals, improve air quality and human health, reduce the need for additional fossil fuel power plants, and mitigate climate change.

We believe, however, that there are sufficient unknowns about the potentially permanent consequences of the Project to warrant a most cautious approach to permitting the largest such facility in the world, especially regarding viewshed impacts upon nationally historic properties.

We once again thank BOEM for this opportunity to comment.

Sincerely,

Jason Bridges, Chair Nantucket Select Board

<sup>14</sup> DEIS, p 3-153

APPENDIX A:



Director

## Commonwealth of Massachusetts

### **Division of Marine Fisheries**

251 Causeway Street, Suite 400 Boston, Massachusetts 02114 (617)626-1520 fax (617)626-1509

February 5, 2019

Nantucket Conservation Commission Town Building Annex – 1<sup>st</sup> Floor 37 Washington Street Nantucket, MA 02554



#### Dear Commissioners:

The Division of Marine Fisheries (MA DMF) has reviewed the Notice of Intent (NOI) by Vineyard Wind LLC for the Vineyard Wind Connector project for the portions of the offshore transmission that are in Nantucket waters, as part of a broader offshore wind project. Vineyard Wind identified a western and eastern option for the laying of two (2) offshore export cables situated within Muskeget Channel between Martha's Vineyard and Nantucket. This letter is to comment on the 3.1 mile portion of the "eastern" Offshore Export Cable Corridor (OECC) that travels through Nantucket's municipal waters. The two cables traversing Nantucket waters will most likely be jet-plowed approximately 330 feet apart and buried between 5 – 8 feet under the substrate. If cable protection is needed (approximately 10' across), a layer of rock, concrete mattresses, grout/sand bags, or half-shell pipes will be laid over the exposed cables. If the dredging of sand waves is necessary, jetting or trailer suction hopper dredging will be used. Construction methodologies have not been finalized. In our recommendations we attempt to identify the methodologies that minimize impact. If other methodologies are selected, additional conditions to avoid or minimize impacts may be necessary.

The project site lies adjacent to mapped shellfish habitat for surf clam (*Spisula solidissima*). Subtidal waters bordering the project site have habitat characteristics suitable for this species. Land containing shellfish is deemed significant to the interest of the Wetlands Protection Act (310 CMR 10.34) and the protection of marine fisheries.

This portion of the project is located in Muskeget Channel, one of 3 major channels of Nantucket Sound. This channel is utilized by many marine fisheries species, more notably squid, river herring, shad, sea herring, striped bass, lobster, Jonah crab, horseshoe crab, and conch. Muskeget Channel is known to be a major thoroughfare for many migratory fish and marine mammals, including endangered turtles (Leeney et al. 2010). In this high current area, there are many challenges with sampling for these animals, so there is little known about where and when they use the channel (Leeney et al. 2010). Unique benthic and hydrographic features in the channel may be used by marine resources for specific life history behaviors.

MA DMF offers the following comments for your consideration:

- MA DMF has requested in previous communications that all cable laying within Nantucket waters should avoid the spring season (April-June) due to high concentrations of fishing activities and natural resource events (spawning and egg laying). A meeting with Vineyard Wind on 1/31/2019 laid out a sequencing of cable-laying that results in fall cable laying in the northern part of the offshore export cable, alleviating our primary time of year concerns. However, the Muskeget Channel portion is planned to be laid in the spring (April-June) of 2021. Specific actions on the part of Vineyard Wind may be necessary to mitigate conflicts with vessels and fishing activities in Nantucket waters. There are ongoing conversations regarding both compensatory mitigation for fishermen as well as communication protocols during cable laying.
- Turbidity, particularly in the event of dredging, can impact both benthic and pelagic marine fisheries resources. High turbidity levels could affect migrations through Muskeget Channel and sedimentation could smother benthic organisms. We recommend methods be used that minimize turbidity (for example, controlled flow excavation) and habitat alteration.
- Closures around the cable laying vessel are expected per USCG regulations. It is conceivable that a cable laid on the seafloor is protected via a closure until it is buried. This could have adverse impacts on fishing access and depending on the specific time of year and the length of the closure these impacts could be severe. We strongly recommend simultaneous lay and burial to ensure minimal closure of the cable laying area to other activities.
- Some sections of the cable will pass over hard bottom, which may serve as lobster settlement habitat. We recommend the proponent monitor the presence of young of the year lobster in these areas before and after construction to assess impact.
- Once the cable is energized, a potential impact to marine fisheries resources is the electromagnetic field (EMF) emitted by the cable. Some marine fisheries resources are sensitive to these fields (e.g., flounders, see McCann, 2012). The planned burial of the cable to ~1.5-2.5 m will minimize the impact of EMF. We recommend burial of at least 1.5 m and monitoring cable burial continuously via temperature monitoring or other insitu method. If continuous monitoring cannot be done, then geophysical surveys should occur at least annually (which is more frequently than is currently described in the Construction Operations Plan) and always after major storm events such as hurricanes and nor'easters.
- Some sections of the cable may need to be armored for long-term protection. We recommend using natural materials that mimic the surrounding seafloor. Mitigation for habitat conversion may be needed.
- A mechanism to compensate fishermen for lost gear during construction and operation has not been established but has been discussed.
- The Benthic Habitat Monitoring Plan submitted as part of this NOI is inadequate both in terms of sample sizes and collection methods to assess any potential changes to seafloor infauna or bathymetry following cable installation. Only 10 sites from five habitat types are proposed for assessment. It is unclear if any of these sites are in Nantucket waters.
- The Benthic Habitat Monitoring Plan is insufficient to assess project impacts to important food for wildlife (e.g. shallow submerged lands with high densities of polychaetes, mollusks, or macrophytic algae), distribution of sediment grain size, and changes in natural relief and elevation caused by cable laying. The samples taken to assess these impacts need to be taken at a relevant scale and with quantitative methods. As we have stated in other letters, the Benthic Habitat Monitoring Plan needs to be fully revised with guidance from the agencies. Some specific recommendations that we have made include:

- The benthic stations where infauna are being sampled should also be sampled for grain size.
- o Sediment profile imaging (SPI) images should be taken pre- and post-construction.
- o The entire cable pathway should be re-imaged with multibeam post-construction; those data should be incorporated in a post-construction impact analysis.
- o Video surveys should use high resolution video and be georeferenced.
- o The timeline of sampling, including the season, should be clarified.
- The benthic monitoring plan needs additional detail with respect to how change will actually be measured and may need additional sampling stations for a quantitative assessment.
- o The plan should state the hypotheses being tested.
- The plan identifies reports as the primary product; we recommend all data be made available in regional database management systems and directly to requesting agencies.

Questions regarding this review may be directed to Eileen Feeney in our New Bedford office at (508) 742-9721.

Sincerely,

Eileen M. Feeney
Eileen M. Feeney

Fisheries Habitat Specialist

cc: Jack Vaccaro, Epsilon Associates, Inc. Erich Stephens, Vineyard Wind LLC

JC Johnsen, Shellfish Constable

Sue Tuxbury, NMFS

Robert Boeri, CZM

Barbara Newman, ACOE

Derek Standish, David Wong, DEP

Richard Lehan, DFG

David Pierce, Kathryn Ford, Ryan Nuttall, DMF

KF/EF/jl/rn

#### References

MA DMF (2018) Recommended regional scale studies related to fisheries in Massachusetts and Rhode Island-Massachusetts offshore Wind Energy Areas. Report to the Massachusetts Fisheries Working Group. 57 pp.

Leeney RH, Nichols OC, Sette L, Wood LaFond S, Hughes PE (2010) Marine megavertebrates and fishery resources in the Nantucket Sound - Muskeget Channel area: ecology and effects of renewable energy installations. Report to Harris Miller Miller & Hanson Inc., September 2010. Provincetown Center for Coastal Studies, Provincetown, MA, USA. 88 pp.

McCann, J. (2012). Developing Environmental Protocols and Modeling Tools to Support Ocean Renewable Energy and Stewardship. U.S. Dept. of the Interior, Bureau of Ocean Energy Management, Office of Renewable Energy Programs, Herndon, VA., OCS Study BOEM 2012-082, 626 pp.

Appendix C-1: Memorandum from Vineyard Wind to BOEM regarding Visibility of Project Structures, June 3, 2019

#### **MEMORANDUM**

Date: June 3, 2019

To: Meredith Lilley, BOEM

From: Maria Hartnett, Epsilon

Subject: Vineyard Wind, Visibility and April 10, 2019 Finding of Adverse Effect

As we have discussed, BOEM's April 10, 2019 Finding of Adverse Effect for the Vineyard Wind Project Construction and Operations Plan ("the Finding") overstates the visibility of the project on the Nantucket Historic District National Historic Landmark and the Gay Head Lighthouse. This memo provides a more accurate interpretation of the visibility data contained in the Visual Impact Assessment (VIA) included as Appendix III-H.a of the Construction and Operations Plan (COP) and the effect of Vineyard Wind's proposed mitigation measures to substantially mitigate the visibility of the project.

#### **Nantucket Historic District National Historic Landmark**

Section 4.2 of the Finding states that elements will be visible at the Nantucket Historic District National Historic Landmark up to 68% of the time (all hours of the year). This overstates the conclusions of the VIA for the following reasons:

- The Finding appears to reference Table 2 of the VIA, which summarizes visibility measurements from the Nantucket Airport meteorological station. In those measurements, visibilities greater than 10 statute miles are still reported as 10 miles<sup>1</sup>. Therefore, given that the nearest shoreline vantage point is more than 14 statute miles away from the single nearest WTG, it is reasonable to conclude that the project will be obscured from coastal vantage points more frequently than identified in Table 2. [VIA Section 4.3]
- The on land visibility measurements do not account for wind and wave induced sea spray and salts. The presence of sea spray and salts in the air over the ocean affects visibility but is not accounted for in Table 2. Therefore, calculated visibilities should be considered conservative since they do not account for this light-reducing factor. [VIA Section 4.3]

<sup>&</sup>lt;sup>1</sup> Airports provide visibility data for the benefit of pilots, who are only interested in whether visibility is limited to less than ten miles.



- The ocean elements of the Project can be visible from only a small fraction of the Nantucket
  Historic District National Historic Landmark. Views of Project ocean elements will be blocked by
  intervening terrain and vegetation for the vast majority of Nantucket, including the entirety of
  the historic harbor and town. Where visible, most ocean elements will be much farther than 14
  miles away. [VIA Figure 5]
- At over 14 miles from shore there is no land-based vantage point that will view an entire Wind Turbine Generator (WTG). Some portion of each of the structures will always fall below the visible horizon, and the presence of waves further reduces the portion of structures visible. [VIA Section 4.2]
- Even when and where visible, the ocean elements of the Project will not affect the overall character of the resource. The perceived width of the WTG tower at over 14 miles distance would be roughly equivalent to viewing a pencil from 100 feet away. Similarly, the perceived width of the blade would be roughly equivalent to viewing a coffee straw at the same distance. [VIA Section 6.2]

Importantly, Vineyard Wind's proposed actions will substantially mitigate the visibility of the ocean elements.

- Subject to approval from BOEM and the FAA, Vineyard Wind will install and use an Automatic
  Detection and Lighting System (ADLS) to reduce nighttime lighting and thus minimize nighttime
  visibility of the ocean-based project elements. Such a lighting system will only be activated a
  tiny fraction of the time (estimated at less than 4 hours/year). Accordingly, nighttime lighting
  will be almost completely eliminated, and in the absence of lighting, the Project will not be
  visible from shore at night.
- Vineyard Wind will paint the WTGs using an off-white / grey color, to reduce contrast with the sea and sky and thus minimize daytime visibility of the ocean-based project elements. The conservative threshold for visibility as used in Table 2 of the VIA is "the greatest distance at which an observer can just see a black object viewed against the horizon sky". [VIA, Appendix C Section 4.2] The WTGs will not be black; instead, the neutral off-white color will be highly compatible with the hue, saturation and brightness of the background sky. [VIA Section 6.2] This lack of contrast between the structures and the background means that the percentage of the time the structures might be visible is greatly reduced.

#### **Gay Head Lighthouse**

Similarly, the Findings overstate the conclusions of the VIA regarding impacts to Gay Head Lighthouse on Martha's Vineyard. The Gay Head Lighthouse is located on the extreme western tip of Martha's Vineyard; it is approximately 24 statute miles from the nearest Project ocean element (a WTG on the western edge of the wind array). The Findings state "it is estimated that the ocean view from the Gay Head Lighthouse

to the south and the west will be obstructed by the new ocean-founded visual elements proposed in the COP up to 76% of the time." Notably:

- At no time will ocean view be "obstructed." The location of the WDA more than 23 km (14 miles) offshore eliminates all foreground, mid-ground, and even near background views from visually sensitive public resources and population centers. [VIA Section 8.0] Objects in the far background should not be characterized as obstructions.
- Gay Head Lighthouse is 24 statute miles from any Project ocean elements; basing visual impact
  conclusions on the frequency of 10-mile visibility greatly overestimates how often structures
  could be visible.
- As previously explained for Nantucket, visibility measurements do not account for sea spray and salts, some portion of the structures will always fall below the visible horizon, and the presence of waves further reduces the portion of structures visible.
- The use of ADLS will virtually eliminate nighttime visibility, and the lack of contrast between the structures and the background mean that the daytime percentage of the time the structures might be visible is greatly reduced.

#### **Times Potentially Visible**

During our call on Thursday afternoon May 30, you requested an update to the VIA Table 2 separating daytime and nighttime visibility. Table A below provides that update, with seasons and daytime hours asdefined in VIA Appendix C Section 2.0.

Table A: Frequency of Reported Visibility Ranges from Martha's Vineyard and Nantucket Airports (Not Equivalent to Visibility of the Project from the Shoreline)

| Percentage of Time Airport Visibility is 10 Statute Miles or Greater |        |        |        |        |      |        |  |
|--|--------|--------|--------|--------|------|--------|--|
| Location   | Time   | Winter | Spring | Summer | Fall | Annual |  |
|  | Day    | 80%    | 82%    | 80%    | 84%  | 81%    |  |
| Martha's Vineyard Airport  | Night* | 0%     | 0%     | 0%     | 0%   | 0%     |  |
|  | Total  | 40%    | 41%    | 40%    | 42%  | 41%    |  |
| Nantucket Airport  | Day    | 71%    | 71%    | 69%    | 76%  | 72%    |  |
|  | Night* | 0%     | 0%     | 0%     | 0%   | 0%     |  |
|  | Total  | 35%    | 36%    | 35%    | 38%  | 36%    |  |

<sup>\*</sup>Unlit objects will not be visible at >10 miles at night. The use of ADLS reduces expected nighttime lighting to less than 4 hours/year, which is <0.1% of annual nighttime hours and is rounded to 0% in this table.

However, for the reasons discussed above, the percentages in Table A should <u>not</u> be taken as times when project structures will be visible.

BOEM addressed one key limitation of the airport data – the fact that airports don't report visibility greater than 10 statute miles – in OCS Study BOEM 2017-037 "Visualization Simulations for Offshore Massachusetts and Rhode Island Wind Energy Area - Meteorological Report." In Section 4.2 of that study, BOEM presents a method to calculate visibility distances past 10 statute miles using relative humidity data. BOEM developed the method by performing a regression analysis of Martha's Vineyard visibility and relative humidity observations.

Table B below applies the methodology from the BOEM study to Martha's Vineyard and Nantucket airport data. For Martha's Vineyard, Table B shows the amount of time visibility is greater than 24 miles (the distance from Gay Head Lighthouse to the closest Project structures). For Nantucket, Table B shows the amount of time visibility is greater than 14.7 miles (the distance from the **closest** Nantucket locations to the closest Project structures – all other Nantucket locations are further away).

Table B: Visibility Estimates using Algorithm in BOEM 2017-037

| Percentage of Time Visibility is 14.7 Statute Miles or Greater for Nantucket, 24 Statute Miles or Greater for Martha's Vineyard using BOEM Methodology |        |     |     |     |     |     |  |
|--|--------|-----|-----|-----|-----|-----|--|
| Location Time Winter Spring Summer Fall Annual   |        |     |     |     |     |     |  |
| Martha's Vineyard<br>(Gay Head Lighthouse)   | Day    | 46% | 44% | 28% | 37% | 39% |  |
|  | Night* | 0%  | 0%  | 0%  | 0%  | 0%  |  |
|  | Total  | 23% | 22% | 14% | 19% | 19% |  |
| Nantucket  | Day    | 60% | 52% | 36% | 54% | 50% |  |
| (Closest Point on Nantucket Historic District National   | Night* | 0%  | 0%  | 0%  | 0%  | 0%  |  |
| Historic Landmark)   | Total  | 30% | 26% | 18% | 27% | 25% |  |

<sup>\*</sup>Unlit objects will not be visible at >10 miles at night. The use of ADLS reduces expected nighttime lighting to less than 4 hours/year, which is 0.1% of annual nighttime hours and is rounded to 0% in this table.

Table B shows that, on average for all conditions, project structures **might** be visible 19% of the time from Gay Head Lighthouse, and **might** be visible 25% of the time from the **closest** location on Nantucket. Again, because of sea spray, low-contrast paint color, and other factors, the actual amount of time structures would be visible is lower.

#### **Conclusion and Request**

Taking into consideration the fact that the visual impacts are less than what is stated in the Finding, and the proposed mitigation substantially reduces the visual impacts, we respectfully request that BOEM clarify that the structures will not be visible most of the time, and that the Project would result in minimal change to landscape conditions for viewers along the Martha's Vineyard and Nantucket coastlines [VIA, Section 8.0].

Appendix C-2: Memorandum from Chappaquiddick Wampanoag Tribe to BOEM, June 16, 2019

Alma Gordon, White Sky

Chappaquiddick Wampanoag Tribe

Colma Sordon be Of The Wampanoag Nation

. MA 02539

To: Bureau of Ocean Energy Management

June 16,

2019

Brandi M. Carrier, MA RPA, Archaeologist, Deputy Preservation Officer 45600 Woodland Rd, Sterling, VA 20166

### Chappaquiddick Island - Visual Impact Study

The following list details the traditional cultural properties for the prehistoric and historic time periods connected to the Chappaquiddick People. It is important to note that Chappaquiddick unlike Martha's Vineyard and Nantucket have a limited number of man-made structures and the majority of the water views of the Island have pristine views of the ocean, sound, or bay without man-made impacts. Even the islands residential properties are well regulated and homes typically have only one or two levels. When looking from most high elevations on the island you see very few homes or other man-made structures. So adding the windmills on the horizon will have more impact to the view than on the islands that have more man-made, multi-level structures like Martha's Vineyard and Nantucket.

| Property   | Property Notes  | Visual<br>Impact | Visual Notes   | Impact  |
|--|---|------------------|--|---|
| Cedar Forest -  Cape Poge - Tom's Neck  Pre-contact significance                       | Traditional ceremonies, collection of cedar for smudge, and area to lunch in the shade after clamming and fishing on the north shore of Poge and Nantucket Sound.   | No               | Northeast edge of Cape Poge.<br>Low elevation views of Poge<br>Bay & Gut, Shear Pin Pond,<br>sand dunes, and Lighthouse  | Not applicable  |
| Chappaquiddick Lots -<br>Sliver (Fynbo)<br>North Neck<br>Pre/post-contact significance | Highest ground would serve multiple purposes to the tribal community.  1) Burial sight to ensure graves were not affected by winds or ocean tides. 2) Lookout for travelers coming from the mainland or Noepe (Martha's Vineyard). 3) Storm, fire, star, whale, and tides watch. 4) Ceremonies to honor ancestors, moon, and sun. | Yes              | Panoramic view of Martha's Vineyard, highest point on Island. Clear views of Nantucket Sound, Muskeget Channel and Atlantic Ocean horizon.  Not listed on map as impact area, elevation must be considered | Visibility Level 6 - Dominates the view.  The windmills will place a man-made structure on the horizon that has been seen by the Chappaquiddick People for over 10,000 years. 1) All ceremonies that offer prayers for our ancestors lost off of Wasque Point or further points on the Atlantic or Pacific (post-contact) on the hunt on the ocean will have the windmills directly in their views.  2) Any ceremonies that honor the rising sun will have the windmills to the South in their peripheral view, again this landscape has never had man-made structures in the view.  3) All photos of this formerly pristine untouched panorama will include the windmills in the view 4) Future generations will not know this view without the impact of the windmills on the horizon |

| Multiple purposes for tribal community.  1) Farming area without direct exposure to ocean winds or water.  2.) Protected area for swimming, canoeing, and fishing lessons for young tribal members  3) Lookout for travelers coming from the mainland or Noepe (Martha's Vineyard).  4.) Burial sight to ensure graves were not affected by winds or ocean tides.  5) Camp also used when Nor-Easters or hurricanes hit the Island and Tribal Clans to cover in the woodlands from North Neck's exposed elevation. | Yes  | Southeast sloping hill on<br>Katama Bay unobstructed<br>view of Norton Point to<br>Atlantic Ocean horizon.   | Visibility Level 6 - Dominates the view.  Again, ceremonies to the hunt of marine and land mammals will have the windmills front and center. Any photos taken will have views of the windmill again the view has no manmade structures.  This property is on the Southeast slope and it's view will forever include windmills.  |
|--|--|--|---|
| Multiple purposes for tribal community.  1) Summer camp grounds 2)Farming area without direct exposure to ocean winds or water.  3. Protected area for swim, canoe, and fishing lessons for young tribal members  4.) Burial sight to ensure graves were not affected by winds or ocean tides.   | No   | Mid-level elevation North-east<br>slope view of Cape Poge Bay<br>and Nantucket Sound, and<br>north-east horizon.   | Not applicable  |
| Farm lands pre-contact, post contact school and meeting house  | No   | Low level, mid-Island sight<br>enclosed by Woodlands.  | Not applicable  |
| Birding and rabbit hunting grounds for young hunters, pre-contact. Trustee property,tours are available to visit Cape Poge, Tom's Neck, and the Lighthouse.  | Yes  | Clear unobstructed panoramic<br>views of Nantucket Sound,<br>Muskeget Channel, and out to<br>the Atlantic Ocean horizon.   | Visibility Level 4 - Plainly visible. A formerly unobstructed view of the Atlantic Ocean horizon and all futures photos will include the windmills  |
| _  | 1) Farming area without direct exposure to ocean winds or water.  2.) Protected area for swimming, canoeing, and fishing lessons for young tribal members  3) Lookout for travelers coming from the mainland or Noepe (Martha's Vineyard).  4.) Burial sight to ensure graves were not affected by winds or ocean tides.  5) Camp also used when Nor-Easters or hurricanes hit the Island and Tribal Clans to cover in the woodlands from North Neck's exposed elevation.  Multiple purposes for tribal community.  1) Summer camp grounds 2)Farming area without direct exposure to ocean winds or water.  3. Protected area for swim, canoe, and fishing lessons for young tribal members  4.) Burial sight to ensure graves were not affected by winds or ocean tides.  Farm lands pre-contact, post contact school and meeting house  Birding and rabbit hunting grounds for young hunters, pre-contact.  Trustee property, tours are available to visit | 1) Farming area without direct exposure to ocean winds or water.  2.) Protected area for swimming, canoeing, and fishing lessons for young tribal members  3) Lookout for travelers coming from the mainland or Noepe (Martha's Vineyard).  4.) Burial sight to ensure graves were not affected by winds or ocean tides.  5) Camp also used when Nor-Easters or hurricanes hit the Island and Tribal Clans to cover in the woodlands from North Neck's exposed elevation.  Multiple purposes for tribal community.  1) Summer camp grounds 2)Farming area without direct exposure to ocean winds or water.  3. Protected area for swim, canoe, and fishing lessons for young tribal members  4.) Burial sight to ensure graves were not affected by winds or ocean tides.  Farm lands pre-contact, post contact school and meeting house  Birding and rabbit hunting grounds for young hunters, pre-contact.  Trustee property, tours are available to visit | 1) Farming area without direct exposure to ocean winds or water. 2.) Protected area for swimming, canoeing, and fishing lessons for young tribal members 3) Lookout for travelers coming from the mainland or Noepe (Martha's Vineyard). 4.) Burial sight to ensure graves were not affected by winds or ocean tides. 5) Camp also used when Nor-Easters or hurricanes hit the Island and Tribal Clans to cover in the woodlands from North Neck's exposed elevation.  Multiple purposes for tribal community. 1) Summer camp grounds 2)Farming area without direct exposure to ocean winds or water. 3. Protected area for swim, canoe, and fishing lessons for young tribal members 4.) Burial sight to ensure graves were not affected by winds or ocean tides.  Mid-level elevation North-east slope view of Cape Poge Bay and Nantucket Sound, and north-east horizon.  No  Low level, mid-Island sight enclosed by Woodlands.  Birding and rabbit hunting grounds for young hunters, pre-contact. Trustee property, tours are available to visit Cape Poge, Tom's Neck, and the Lighthouse.  Yes  Southeast sloping hill on Katama Bay unobstructed view of Norton Point to Atlantic Ocean horizon.  Mid-level elevation North-east slope view of Cape Poge Bay and Nantucket Sound, north-east horizon.  Mid-level elevation North-east slope view of Cape Poge Bay and Nantucket Sound, north-east horizon.  No  Low level, mid-Island sight enclosed by Woodlands. |

|                                   | <del></del>  |           |  |  |  |
|-----------------------------------|--|-----------|--|--|--|
| gov/AssetDetail/NRIS/<br>87002040 |  |           |  |  |  |
| Cape Poge                         |  |           | 1  |  |  |
| Post contact                      |  |           |  |  |  |
| Cape Poge Refuge                  |  |           | 1  |  |  |
| Cape Poge                         | Birding and rabbit hunting grounds for young       | No        | Low elevation views of Poge<br>Bay & Gut, Shear Pin Pond,              | Not applicable   |  |
| post - pre-contact                | hunters, pre-contact.                              | NO        | sand dunes, and Lighthouse   | пос аррисавсе  |  |
| East Beach                        |  |           | Clear unobstructed panoramic   |  |  |
| post - pre-contact                | Striper fishing                                    | No        | views of Nantucket Sound,<br>Muskeget Channel, and<br>eastern horizon. | Not applicable   |  |
| Jeffer's Structures               |  |           | Low to mid level elevation,  |  |  |
| Three Pond                        | Farm lands pre-contact                             | No        | some views of Cape Poge & Gut and Nantucket Sound,                     | Not applicable   |  |
| pre & post-contact                |  |           | mid-Island sight.  |  |  |
| Katama Bay                        |  |           | 1  | Visibility Level 6 - Dominates the view.  All morning and full moon ceremonies for clamming will   |  |
| Pre-contact                       | Clamming, fishing, hunting, canoeing and kayaking. | Yes       | Clear view past Norton's Point<br>and Atlantic Ocean horizon           | include views of the windmills on the horizon.  Early morning sunrise and sunset activities include views of windmills with views of the Atlantic. Another pristine view with beach plums, bay or the ocean will be dominated by the windmills |  |
| Marshall Farm                     |  |           | Low to mid level elevation, some views of Cape Poge &                  |  |  |
| Three Ponds                       | Farm lands, pre-contact                            | No        | Gut and Nantucket Sound,<br>mid-Island sight.                          | Not applicable   |  |
| Post-contact                      |  | <u></u> ' | illia istalia siglic.  | 1  |  |

|  | <del> </del>  |     | T  | Т  |
|--|---|-----|--|--|
| Meeting House  North Neck  Post-contact                  | Built on pre-contact Tribal lands.  | No  | Mid-level elevation North-<br>west slope view of Cape Poge<br>& Gut and Nantucket Sound,<br>and the mainland   | Not applicable   |
| Norton Point  Katama  Pre-contact                        | Walking path from Wasque to hunt deer on Katama, and fishing and clamming all the way to Great Pond.  | Yes | Clear view Atlantic Ocean<br>horizon   | Visibility Level 6 - Dominates the view.  Again, ceremonies to the hunt of marine and land mammals will have the windmills front and center and any photos taken will have views of the windmill again the view has no man-made structures. Early morning sunrise and sunset views of windmills with views of the Atlantic. Another pristine view of the Atlantic Ocean horizon, impacted  |
| Poucha Pond  Wasque  Pre-contact                         | Area to congregate after berry picking, fishing, clamming hunting, whaling or sealing. The animals killed would be dressed and transported from the site. Children swam, practiced canoeing Ceremonies for sunrise, whale and seal hunt, and berry picking. Collection of sage, wild indigo, and healing herbs have always been collected from this area. | Yes | View from south-east side of pond, past Wasque Point, otherwise view can be obstructed by treeline   | Visibility Level 4 - Plainly visible. All ceremonies that offer prayers for our ancestors lost off of Wasque Point or further points on the Atlantic or Pacific (post-contact) on the hunt on the ocean will have the windmills. Days spent on Poucha present day will after berry picking, fishing, and swimming or kayaking will include a peripheral view of the windmills. Visitors kayaking to the inlet will view the windmills.   |
| Sampson Hill - Three Ponds Pre/Post contact significance | Another high point on the Island used as consistent with other high grounds. Ceremonies for planting on this high hill overlooking the farmland from this hill to Poge's high ground. Burial sight to ensure graves were not affected by winds or ocean tides. WWII, lookout sight for coastal watch  | Yes | Elevated point, panoramic view. Clear views of Nantucket Sound, Muskeget Channel, and Atlantic Ocean horizon. Not listed on map as impact area, elevation must be considered | Visibility level 3 - Visible Adds windmills to the view, this sight does have homes in the surrounding area. 1) All ceremonies that offer prayers for our ancestors lost off of Wasque Point or further points on the Atlantic or Pacific (post-contact) on the hunt on the ocean will have the windmills directly in their views.  2) Any ceremonies that honor the rising sun will have the windmills to the South in their peripheral view  3) All photos of this area will include windmills |
| Wasque Point Wasque Pre-contact                          | Look out and launching point for marine mammals hunt. Ceremonies to honor Whalers/Sealers before the hunt, the whales and seals to be hunted, and those ancestors lost in the from the hunt honored before each hunt and present.   | Yes | Clear view of the Atlantic's<br>horizon  | Visibility Level 6 - Dominates the view.  All ceremonies that offer prayers for our ancestors lost off of Wasque Point or further points on the Atlantic or Pacific (post-contact) on the hunt on the ocean will have the windmills. Sunrise ceremonies, will include a peripheral view of the windmills, Visitors kayaking to the inlet will view the windmills.  |

|                  | Home of Black whaling captain, married to a<br>Chappaquiddick women. Built on pre-contact<br>Tribal lands | No | Mid-level elevation North-<br>west slope view of Cape Poge<br>Gut and Nantucket Sound, and | Not applicable |
|------------------|---|----|--|----------------|
| Pre/post-contact | iridal lands  |    | the mainland   |                |

A statement from Penny Gamble Williams, Spiritual Leader, Tribal Council Member

#### We are The People of Tchepi Aquidenent, The Separate Land!

When we step foot on the land of our Ancestors, we are transformed! We know why we are there. We have a strong Spiritual relationship with our Sacred land. Just breathing the air, taking in the aroma of the salt water, the wild flowers in the summer, feeling the soil and sand connects us. This is Ceremony to us.

The Original Instructions were given to us by The Great Spirit to be the Keepers of the Land. At the turn of the Century many Chappaquiddick People were living in other places in order to make a living. These were difficult times for them because they did not want to leave. Through all of the generations we have found ways to live up to those duties and strengthen our People. Although it has been challenging we have in our own way made sure to follow the instructions.

In our Spiritual practices we honor the Seven Directions of Life and acknowledge the teachings. The East is the direction of the First Light of dawn, the place where the sun rises. The South represents the spirit of generosity, the place to learn and grow. The West is where we go within the darkness to the unknown to gain insight. The North is where we gain wisdom from past experiences. After facing the cardinal directions we gesture to the sky and send our prayers throughout the universe. We point to Ohke, our Mother Earth, and finally place our hands to our hearts recognizing ourselves. This completes the Prayer for the Seven Directions.

We remember our relatives from the beginning of time. As Chappaquiddick People, we know our story, and we know the land. We understand our connection to the natural elements that makes Tchipi Aquidnet the island that it is.

#### A statement from Alma Gordon, Sonksq

We are the keepers and defenders of the land. According to our Moshup legends, Chappaquiddick existed prior to Nantucket. Our people inhabited Chappaquiddick Island, Cape Pogue and Muskeget Island for thousands of years. Between 1692 and 1870, we filed numerous petitions with the Massachusetts Bay Colony and the State of Massachusetts to address encroachment and land disputes and delivered a petition to King George of Great Britain in 1772. In 1788, Chappaquiddick Island was divided between the settlers and our people. We were designated two reservations at that time. Based on available information, Chappaquiddick Island meets the criteria for eligibility for the National Register of Historic Places.

An Archaeological Reconnaissance Survey of the Town of Edgartown including Chappaquiddick Island was conducted in 2000 for the Martha's Vineyard Commission and Massachusetts Historical Commission. Chappaquiddick Island is designated as a location of high archaeological sensitivity for prehistoric and historic time periods. Due to the sensitive nature of this survey, it cannot be released. You can verify the existence of this survey with the Massachusetts Historical Commission.

It is interesting that an attempt was made to designate Chappaquiddick as a District of Critical Planning Concern in 2001 by the Martha's Vineyard Commission (MVC) shortly after the release of the Reconnaissance Survey due to special features and archaeological significance. State archaeologist, Brona Simon is quoted as follows:

"The cultural resources that contribute to the unique heritage of Chappaquiddick include archaeological sites of the pre-contact and historic periods, buildings, landscapes, burial grounds and Native American traditional sacred and cultural properties... Chappaquiddick's preserved open space reflects its rural heritage. Prior to European contact, Native Americans lived off the land, hunting, gathering, fishing and farming. Europeans settled in Edgartown in 1642, and for more than one hundred years they used the island primarily for grazing cattle and procuring wood... A recent reconnaissance survey of Edgartown recorded four known burial grounds on Chappaquiddick and two possible unmarked Euro-American burying grounds related to Native American habitation on the island. There may also be unmarked Euro-American burying grounds associated with a British camp and a smallpox hospital on Cape Poge Refuge. It is anticipated that additional unrecorded Euro-American family plots and unmarked Native American grave-sites will be located on the island. Native American burial grounds are considered properties of traditional religious and cultural importance. ...."

Pahkehpunnassoo, the Chappaquiddick sachem born circa 1595, was critical of the relationship that Hiacoomes, the first Wampanoag convert to Christianity, had with the colonists. Pahkehpunnassoo later converted to Christianity after being rescued by a Native convert after nearly being struck by lightning. In 1651, Hiacoomes led the first Native Christian assembly.

With regard to the Chappaquiddick reservation period, there are 5 recorded archaeological sites. They include two burial grounds, the entire area that covers all the Chappaquiddick Wampanoag Cleared Lands Reservation, and two other sites related to our people. The lands that were our Woodlands Reservation have not been surveyed to date. There are also other archaeological sites on Chappaquiddick Island with post contact and pre-contact materials. Our people inhabited the entire island prior to first contact; the entire island is our ancestral homeland. Our tribe has viewed a sampling of the pre and post contact artifacts. They are being stored for the tribe by an archaeology firm until we have our own proper facilities for storage. We have a complete accounting of the materials being stored.

Two of our tribal members participated in an Archaeological Reconnaissance Survey in 2000. One of those individuals is Penny Gamble Williams, our Spiritual Leader and a Tribal Council Member. She was also a previous Sonksq. Penny Gamble Williams recalls responding to the archaeological firm's outreach to provide information about Chappaquiddick Island, and provided information about sacred sites, areas where ceremony is practiced. In the District of Critical Planning Concern document or Chappaquiddick, the state archaeologist mentions ....."

There are standing structures on Chappaquiddick Wampanoag traditional lands:

There is a structure on North Neck from the 1700s that we believe to be used for religious meetings, and a location of pre contact settlement. The holder of this location is agreeable to having this location placed on the national historic register and having an archaeological study. It is perhaps the oldest structure on Chappaquiddick Island.

- The William Martin House; William Martin, a Black whaling captain was married to Sarah Brown, a Chappaquiddick Wampanoag. An application was submitted to record this structure in 2006. New owners purchased the property after the application was filed so the application has not moved forward. Based upon our historic maps, 1851 and 1869, this location was occupied by the Brown tribal family in 1851, perhaps earlier.
- · Properties owned by the Jeffers family

The Martha's Vineyard Commission has also designated the Cape Poge District has a District of Critical Planning Concern. It encompasses Cape Poge, the peninsula leading to Wasque, and Norton Point. Most of which are areas that will have a view of the Vineyard Wind Project.

We conduct ceremonies on Chappaquiddick Island and continue to practice our cultural activities as our Ancestors have in the past. Our current view and that of our Ancestors from time immemorial has been of an open view of the Atlantic ocean. Therefore, future generations will be met with the imposing view of the wind farm, and our people will not experience the horizon to the South of the island. Large portions of Chappaquiddick Island contain conservation lands; our experiences in ceremony are our connection to our ancestors. The view of the largest wind farm off the coast of the United States will forever be looming to the South.

Our people will also be affected the placement of the cable as planned impacting archaeological pre contact settlements and possible desecration of remains within the predefined coastal boundaries of lands adjacent to Chappaquiddick. Since we were not included in the webinar with the Federally recognized tribes to discuss this facet of the project and mitigation, we ask that it be addressed separately with the us. Based on archaeological assumptions, the location of the placement and digging for the cable contain areas that were previously above water, and were possible dwelling places for the Wampanoag, People of the First Light. We ask to be formally included in any mitigation, research or community financial settlements, on the same level as our sister Wampanoag tribes to recognize the damages to our people from disturbance of paleo land forms. We are the closest tribe to the landshelf disturbance; it affects us that the possible destruction of ancient locations and disturbance of resting places of our ancestors will take place during our watch.

We have indigenous rights according to the United Nations Declaration on the Rights of Indigenous Peoples.

Alma Gordon White Sky Sonksq Chappaquiddick Wampanoag Tribe

cc: Massachusetts Historical Commission

Appendix C-3: Memorandum from Vineyard Wind to BOEM regarding Sediment Plumes, Coastal Erosion, and Impacts from Cable Installation, June 18, 2019

# Responses to Questions Regarding Sediment Plumes, Coastal Erosion, and Impacts from Cable Installation for the Vineyard Wind Project

J. Craig Swanson, PhD
Swanson Environmental Associates
18 June 2019

# 1.0 Properties of Surface Sediment Plumes Generated by Wind Turbine Monopile Foundations

Surface sediment plumes have been observed down current from some wind turbine monopiles in the United Kingdom (UK), particularly at the Thanet and London Array wind farms in the Thames Estuary off the east coast of the UK. These plumes range from 30 to 150 m (100 to 500 ft) wide and can extend down current more than 2 km (1.2 mi) based on analyses of satellite observations (Vanhellemont and Ruddick, 2014). The plumes are embedded in the local current and therefore move with the tide (speed and direction). In other UK wind farm areas, e.g., the Humber and the offshore Irish Sea (Forster, 2018), plumes are absent or rare. Sediment plumes could arise in locations when the following three key criteria exist: shallow water, significant tidal current speed, and mobile sediments. As described further below and in the Project's Construction and Operations Plan (COP), the conditions necessary to create sediment plumes are largely absent at the Vineyard Wind Project site. In contrast to the Thames Estuary projects, the Vineyard Wind site has deeper water, slower currents, and very low sediment mobility, as well as being far from any riverine sediment load such as occurs in the Thames Estuary. In addition, Vineyard Wind is proposing to use scour protection around each monopile, which further diminishes the potential for sediment plumes to form (the Thames Estuary projects do not have scour protection at their monopile foundations). Thus, the Vineyard Wind Project does not have the characteristics to produce the sediment plumes seen at the Thames Estuary projects.

The hydrodynamic processes of flow around a stationary pile are complex. A vortex forms at the bottom of the upstream face that includes a rotational velocity next to the face that can erode the bottom sediments. Then horizontal pressure accelerates the flow (and the sediment) around the sides of the pile and lee wake vortices (eddies) form that may shed from the downstream portion of the pile. Each of these three processes generates random short-term motion known as turbulence which can mix the flow (and sediment) from the bottom of the pile upward. If conditions are such that the water depth is sufficiently shallow, the flow is sufficiently fast, the pile sufficiently large, and the sediment sufficiently mobile, it is possible to bring the sediment to the surface and form visible sediment plumes such as those seen at wind farms located in the Thames Estuary.

The Thanet wind farm located in the Thames River Estuary has been extensively studied. It has 100 turbines in water depths ranging from 20 to 25 m (66 to 82 ft) with tidal currents that vary up to 0.8 to 1+ m/s (1.5 to 2+ kn) (Vanhellemont and Ruddick, 2014 and Appendix III-K of the COP). The London Array is

also located in the Thames River Estuary with 175 turbines in water depths ranging from 0-25 m (Vanhellemont and Ruddick, 2014).

In contrast, the Vineyard Wind site located south of Martha's Vineyard is planned to have 84 turbines in water depths between 37 and 49.5 m (120 and 160 ft; see Section 2.1 of COP Volume I), 1.5-2 times the depths at Thanet and the London Array. In addition, tidal currents at the Vineyard Wind site are much lower at 0.3 m/s (0.6 kn; see Section 2.2.4 of COP Volume II), which is one third the current speed at Thanet and the London Array. As described in Appendix III-K of the COP, sediment mobility and transport is low given the low currents at the site. These key site characteristics are expected to dramatically reduce or eliminate altogether the potential for surficial sediment plumes to form.

Additionally, unlike the Thanet and London Array wind farms<sup>1</sup>, the Vineyard Wind project will have scour protection extending around each wind turbine foundation with a radius of approximately 22-26 m (72-85 ft) that will further decrease the likelihood of sediment plume formation. The planned use of scour protection means that the major source of sediment that could give rise to a sediment plume, the local scour pit around the base of the monopile, is not available for the Vineyard Wind project as it is for the Thanet and London Array projects. For Vineyard Wind, only a much smaller edge scour area along the outer perimeter of the scour protection, much further away radially from the active horseshoe vortex, could potentially provide a smaller source, if any, for a potential surface sediment plume. Accordingly, given the site characteristics and the planned use of scour protection at Vineyard Wind, surficial sediment plume formation is considered highly unlikely.

# 2.0 Estimated Impacts of Changes in Wave Environment on Shoreline Change from the Vineyard Wind Project

An offshore wind farm may alter wind-driven waves as they pass through the wind farm; however, such changes are broadly expected to reduce wave energy and consequently are not expected to exacerbate shoreline erosion. As noted by Christensen et al. (2013), a wave field passing through an offshore wind farm can be altered by three processes: (1) the dissipation (reduction) of the waves due to drag resistance by the monopiles; (2) the reflection (bouncing back from the front of the monopile) and diffraction (bending around behind the monopile) of the wave energy around the monopiles; and (3) the reduced water surface friction of the winds on the waves within and on the lee (downwind) side of the wind farm caused by the turbines extracting energy and serving as obstacles to the wind.

Considering these processes, Christensen et al. (2014) developed a general assessment of effects from an offshore wind farm on the wave environment and subsequent shoreline change using a two-part computer modeling approach. The first model was a wind-wave model that explicitly included the second and third processes described above (reflection/diffraction and reduced water surface friction); however,

<sup>&</sup>lt;sup>1</sup> Vanhellemont and Ruddick (2014) report that "scour protection is currently only installed for cable crossings and offshore sub-stations at the London Array, and for certain sections of the export cable at Thanet."

it was subsequently determined that the first process (dissipation) was the least influential process and it was therefore not included in the modeling.

The results from the wind-wave model were utilized in a second model to simulate the long-term change along a straight shoreline in response to changes in the wave field due to the wind farm. Calculations were made of wave characteristics as the wave field progressed from the lee of the wind farm to the shoreline including shoaling and breaking. Longshore wave-induced currents were then determined and a sand transport model calculated the resulting non-cohesive sand transport due to the combination of waves and currents. Shoreline evolution (erosion or accretion) was calculated based on the gradient of the longshore transport. The longshore sediment transport model was set up with a shoreline 45 km (28 mi) long. The median diameter of the shoreline sand was 0.14 mm (0.0055 in), which is characterized by Wentworth as fine sand. Three distances - 5, 10, and 20 km (3, 6, and 12 miles) - separating the lee of the wind farm and shore were modeled. Each model run extended for 100 years. Overall, it was predicted that a wind farm located 5, 10 or 20 km (3, 6, and 12 miles) away would have a positive but progressively smaller effect, respectively, on shoreline accretion.

While the generic model set up by Christensen et al., (2014) made some estimates about project and site characteristics (such as wind turbine spacing, water depths, fetch, shoreline length, and sand size on the shoreline) that may not be directly comparable to the Vineyard Wind project, the general principle shown by the modeling is that a wind farm at any distance from shore will serve to decrease wave energy, with effects expected to be similar to a breakwater. Accordingly, the Vineyard Wind project is not expected to exacerbate shoreline erosion and may potentially cause limited shoreline accretion.

# 3.0 Potential Water Velocity Changes at Chappaquiddick Island from Cable Burial Operations

Concern has been raised regarding a potential increase in shoreline erosion along Chappaquiddick Island at the eastern end of Martha's Vineyard resulting from proposed offshore export cable burial operations by the Vineyard Wind Project. The Project plans to bury the two offshore export cables approximately 1.9 km (1.2 mi) east and parallel to the shoreline in water depths between 3 and 15 m (9.8 and 49 ft ). The cables will be buried using a jet plow tool, which typically has one or two arms, or booms, which extend into the seabed and discharge pressurized seawater as the tool moves along the cable route, fluidizing the sediment and allowing the cable to sink by its own weight to the appropriate depth or to be placed at depth by the tool. A minimal amount of sediment is suspended, which then quickly settles out of suspension, thereby backfilling the narrow trench when the cable is installed.

The forward speed of the jet plow burial equipment is a maximum of 300 m/hr (980 ft/hr) or 0.08 m/s (0.27 ft/s); the jet plow will typically travel at speeds significantly slower than the maximum. This speed compares to the maximum ambient tidal flow of 2.4 m/s (7.9 ft/s) in the Muskeget Channel, as described in the Project's Construction and Operations Plan (COP Volume II Section 2.3.3), just south of the area off Chappaquiddick Island. It is likely that the tidal velocity off the Island would be significantly less.

From a hydrodynamic perspective, the slower speed of the jet plow can be ignored (since it is 3% of the maximum tidal flow) and the jet plow can be assumed to be stationary in a tidal flow moving around it. When the tidal flow encounters the jet plow, the flow is forced to move around it. As it moves around the jet plow, the flow velocity will increase near the jet plow and the flow velocity will then diminish farther away from the jet plow back to ambient flow. This velocity disturbance is dependent on the ambient flow speed and the size of the jet plow. Since the ambient tidal flow is north/south coincident with the cable route, the jet plow equipment facing the flow is about 1 m (3.3 ft) wide. The resulting point of diminishment to zero of the increased velocity is approximately three times the width of the jet plow or 3 m (9.8 ft) (Koo et al., 2014). Since the cable route is at least 1,900 m (6,230 ft) offshore from the shoreline, there will be no change in the water velocity that could affect beach erosion. A lower ambient tidal flow would show a similar insignificant effect.

#### 4.0 References

Christensen, E.D., Johnson, M., Sørensen, O.R., Hasager, C.B., Badger, M., Larsen, S.E., 2013. TRANSMISSION OF WAVE ENERGY THROUGH AN OFFSHORE WIND TURBINE FARM. Coast. Eng. 82, 25-46.

Christensen, Erik & Kristensen, Sten & Deigaard, Rolf. (2014). IMPACT OF AN OFFSHORE WIND FARM ON WAVE CONDITIONS AND SHORELINE DEVELOPMENT. Coastal Engineering Proceedings. 1(34): 87, January 2014.

Forster, RM., 2018. THE EFFECT OF MONOPILE-INDUCED TURBULENCE ON LOCAL SUSPENDED SEDIMENT PATTERNS AROUND UK WIND FARMS: FIELD SURVEY REPORT. An IECS report to The Crown Estate. ISBN 978-1-906410-77-3; November 2018.

Koo, B., Jianming, Y., Yeon, S., and Stein, F., 2014. REYNOLDS AND FROUDE NUMBER EFFECT ON THE FLOW PAST AN INTERFACE-PIERCING CIRCULAR CYLINDER. Int. J. Nav. Archit. Ocean Eng. (2014) 6:529-561.

Vanhellemont, Quinten & Ruddick, Kevin. TURBID WAKES ASSOCIATED WITH OFFSHORE WIND TURBINES OBSERVED WITH LANDSAT 8. Remote Sensing of Environment 145 (2014) 105-115.