

# **BOEM's Renewable Energy Leasing Process**

Area Identification Phase December 8, 2022

Tershara Matthews, SMWG

### **Gulf of Mexico Outer Continental Shelf Renewable Energy**

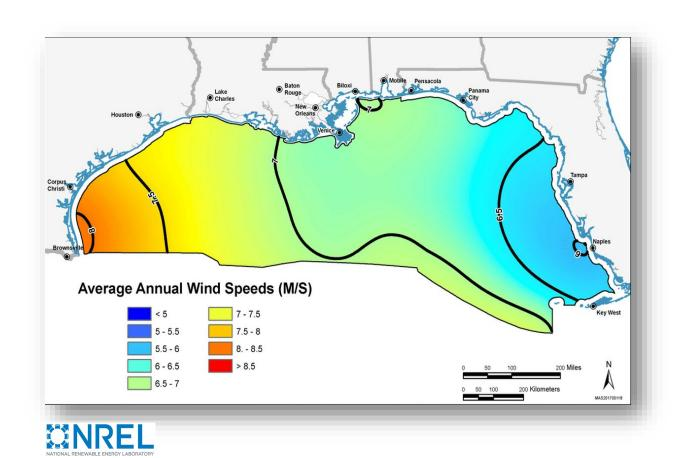
### <u>Agenda</u>

- Background
- Renewable Leasing Process
- Next Steps



## **Gulf of Mexico Renewable Energy**

- Louisiana Governor Edwards requested a Task Force on October 26, 2020.
- December 2020, Gulf of Mexico Region responded to the LA Task Force Request Letter with a regionbased Task Force approach. The inaugural GOM Regional Task Force Meeting was held on June 15, 2021.
- Conducting outreach and engagement to collect data and information.
- Advantages: Proximity to oil and gas supply chain leverage existing capabilities
- Challenges: Hurricanes major hurricanes could increase turbine and substructure costs







### **BOEM's Renewable Energy Process:** Overview





#### **Planning & Analysis**

#### ~ 2 YEARS

- Intergovernmental Task Force
- Request for Information or Call for Information and Nominations
- Area Identification
- Environmental Reviews

#### Leasing

#### ~ 1-2 YEARS

- Publish Leasing Notices
- Conduct Auction or Negotiate Lease Terms
- Issue Lease(s)



#### Site Assessment

#### **UP TO 5 YEARS**

- Site Characterization
- Site Assessment Plan



#### **Construction & Operations**

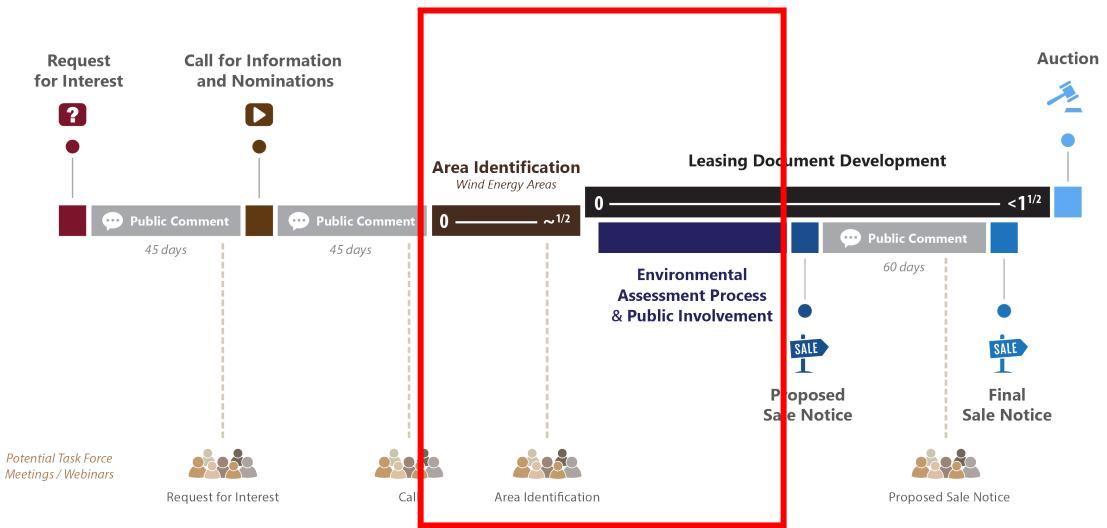
#### ~ 2 YEARS (+25)

- Construction & Operations Plan
- Facility Design Report and Fabrication & Installation Report
- Decommissioning
- Environmental and Technical Reviews





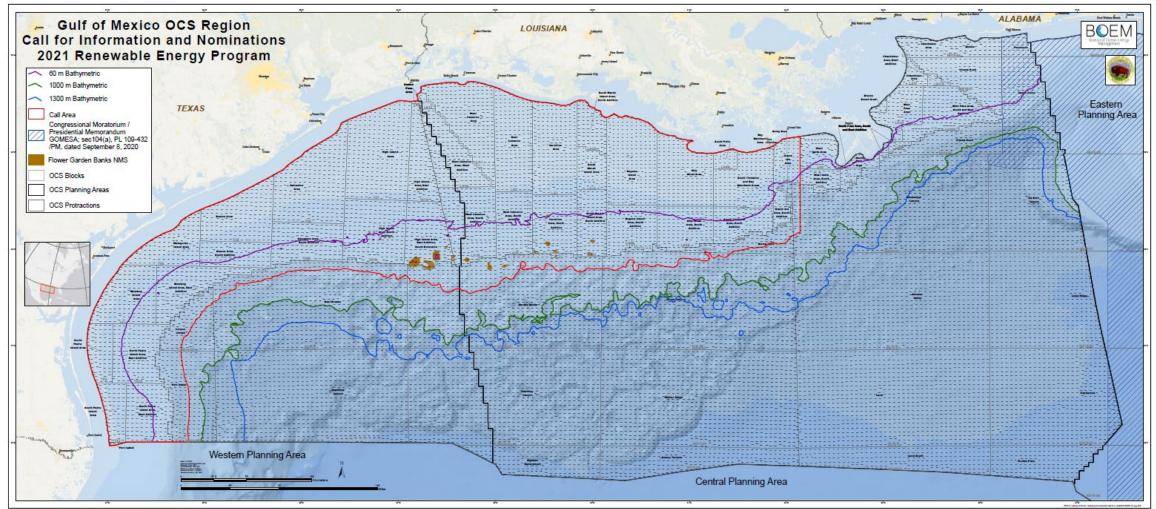
## Renewable Energy Process: Focus on Pre-Lease Activities







## **Call for Information Area**





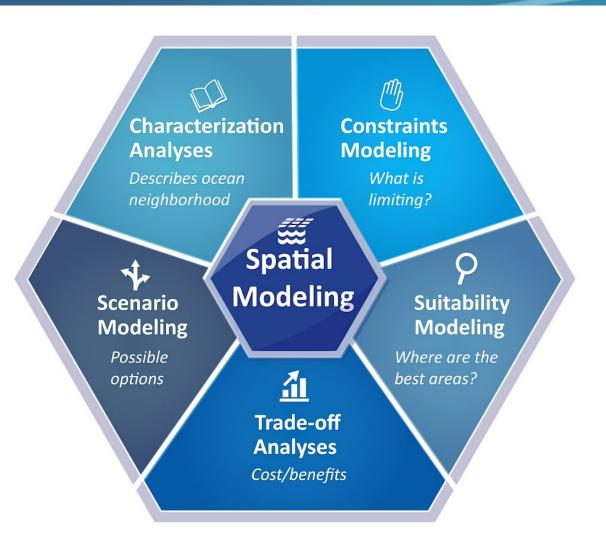
### Some Major Comments Received on the Call for Information

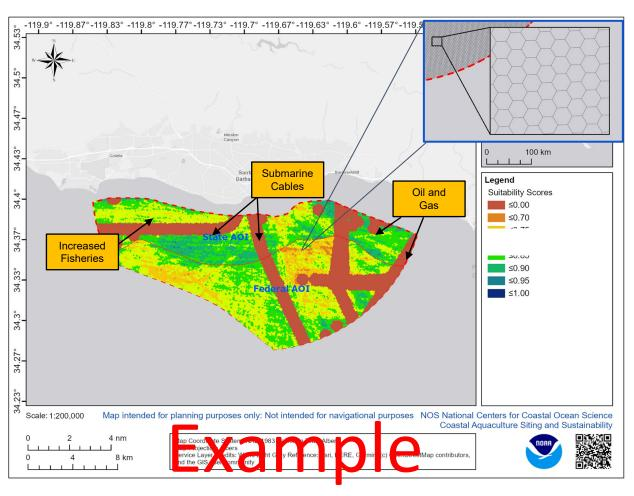
- Request for 20 nm Coastline Buffer for Migratory Birds
- Request for 20 nm Coastline Buffer for Menhaden Fisheries for flyovers
- Protection for the Significant Sediment Resource Areas (SSRAs)
- Request for 100-400 m Buffer for Rice's Whale
- Request for exclusion of high-moderate high shrimping areas
- Request for 2 nm buffer for navigation fairways
- Removal of areas located near low-altitude training areas for DoD



## Ocean Planning Model

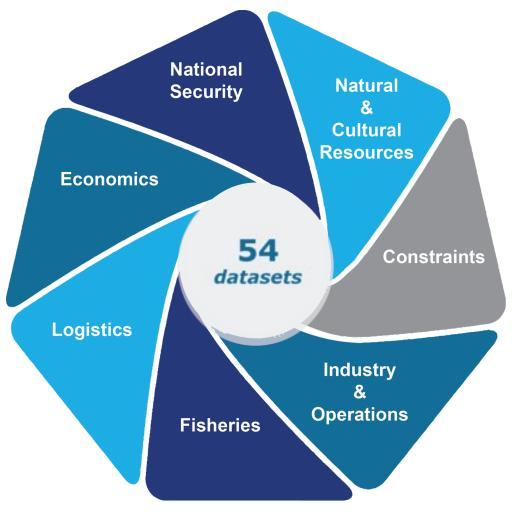
An **ocean planning model** weights locations relative to each other based on a given criteria.







## Ocean Planning - Deconflicting Model structure

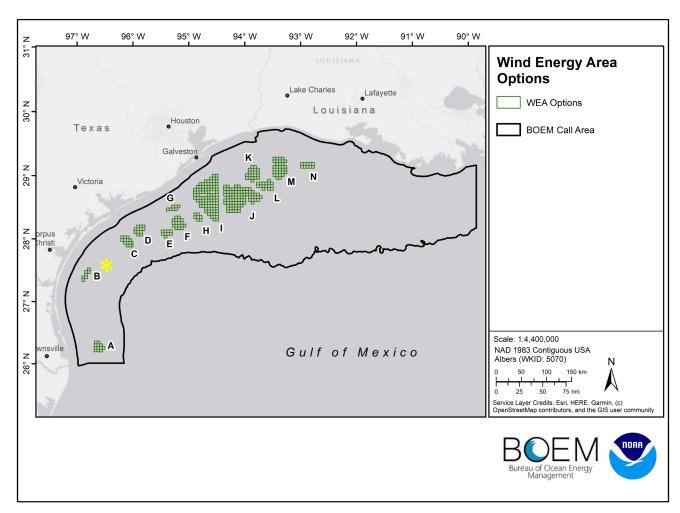






## **Deconflicting Process**

- 13 deconflicted areas ranging from:
  39,840 to 546,645 acres
- 2 million acres total
- Top scoring clusters at the p=.05 significance level (approx. top 5%)



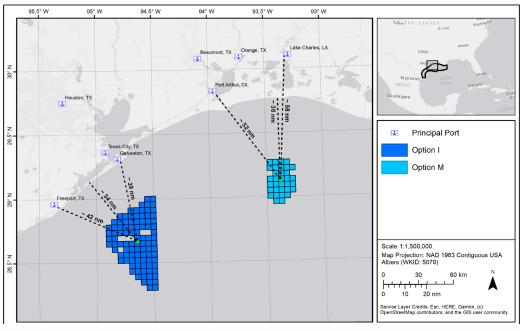
<sup>\*</sup>Area B is no longer an option due a later DoD assessment requesting removal.

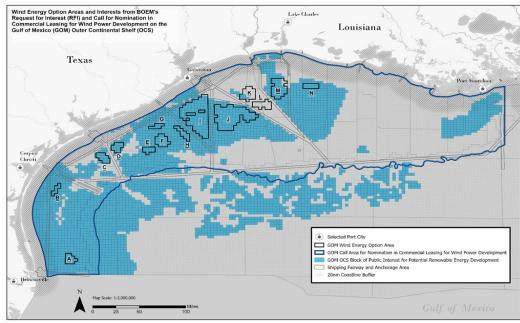
## **GOM Recommended WEAs**

- 1. Galveston (Option I) 546,645 acres
- 2. Lake Charles (Option M) 188,023 acres

### **Rationale for WEA Recommendations:**

- Competitive Interest
- Less National Security Concerns
- Proximity to Points of Interconnection
- Proximity to Shore
- Less than 10% Moderate-High Shrimping
- Enough acreage







### Some Major Comments Received on the Preliminary WEAs

- Impacts to potential size of the WEAs
- USCG has concerns with lightering zones in the southern portion of Option I
- Department of the Navy recommended only utilizing the northern portion of Option I
- Environmental Concerns (Birds, Bats)
- o USFWS and NGOs commended BOEM on the 20 nm but there are still concerns for Trans-migratory birds and bats
- Texas Parks Wildlife Department would like to have 1 nm buffer artificial reefs instead of 1000 ft buffer
- NOAA plans to publish a proposed rule for the green sea turtle critical habitat in 2023. Option I and Option M may overlap with this designation
- General Comments
- Recommend Lease Area Size 100,000 acres
- Additional WEAs near Port Fourchon, LA
- Concern about the cable routes from the WEAs
- Positive Comments on the CBA used for California PSN

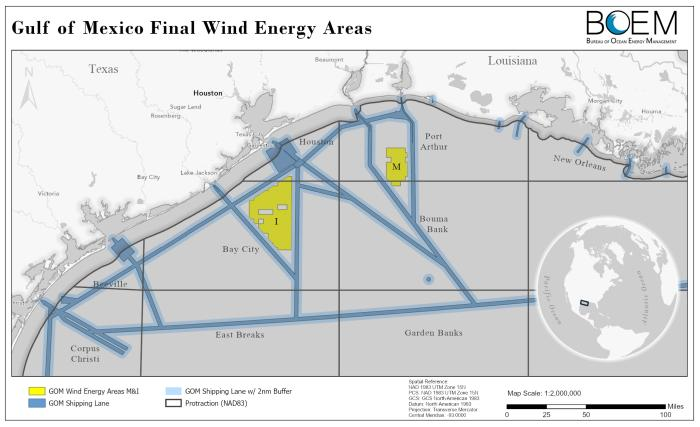


### **GOM Final WEAs**

- 1. Galveston (Option I) 508,265 acres
- 2. Lake Charles (Option M) 174,275 acres

### **Rationale for Final WEAs:**

- Removal of 6 blocks in the southern portion of Option I
- Proximity to Points of Interconnection
- Proximity to Shore
- Less than 10% Moderate-High Shrimping
- Enough acreage to further divide into smaller lease sale areas





### **GOM Offshore Wind Energy Leasing Milestones**

- June 11, 2021: Request for Interest (RFI) published in the Federal Register.
- **June 15, 2021:** BOEM GOM Inaugural Intergovernmental Renewable Task Force Meeting to present and gather information.
- July 26, 2021: Comment Period for the RFI Closed.
  - BOEM received 39 RFI comments.
- November 1, 2021: BOEM published the Call for Information and Nominations (Call) in the Federal Register. Docket Number BOEM-2021-0077
- **December 16, 2021:** Comment Period for the Call Closed.
  - BOEM received 40 Call comments.
- January 19 and 20, 2022: Fisheries Summit
- February 2, 2022: Held 2<sup>nd</sup> GOM Intergovernmental Renewable Task Force Meeting
- July 20, 2022: Draft Wind Energy Areas Published. Comment period closed September 2, 2022
  - BOEM received 107 Draft WEA comments.
- July 20, 2022: Draft Environmental Assessment Published. Comment period closed September 2, 2022

October 31, 2022: Final Wind Energy Areas Published.



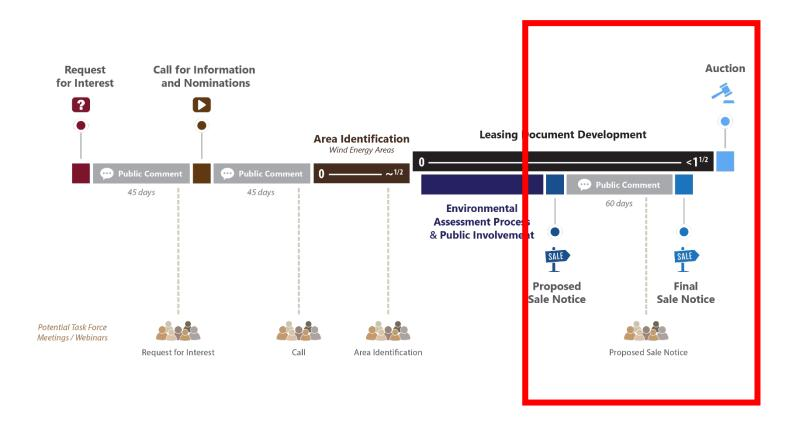
### **Future Action: Next Few Months**

### **Next Steps**

 Identify lease areas, auction format, and publish Proposed Sale Notice (PSN)

**Final EA** 

- Final Sale Notice (FSN)
- Proposed Lease Auction







BOEM.gov f





Tershara Matthews tershara.matthews <u>@boem.gov</u> | 504-736-2676