Louisiana Shelf Dredge Pit **Geophysical Studies**

Kevin Xu

PI: Sam Bentley, Chunyan Li, Carol Wilson, George Xue, Kanchan Maiti, John White and Sibel Bargu

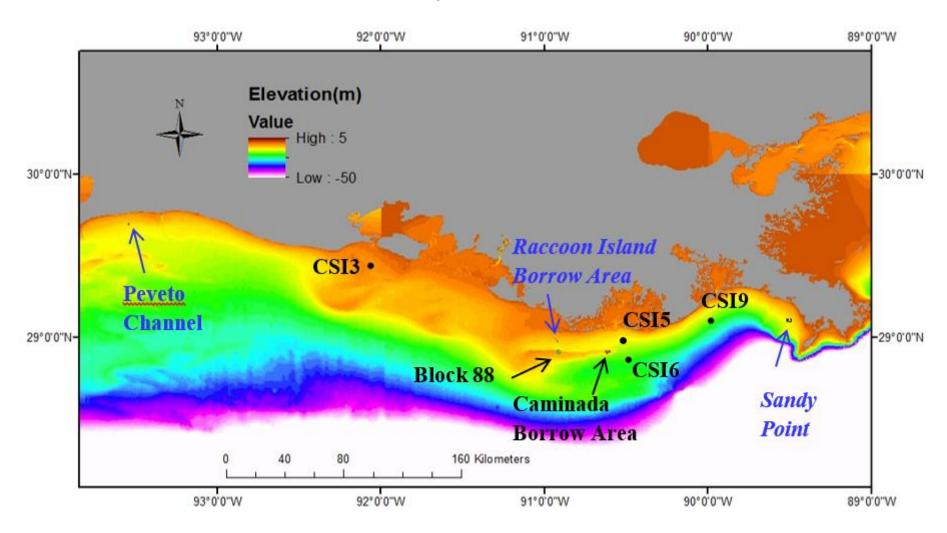
Students: Jeffrey Obelcz, Jiaze Wang, Patrick Robichaux, Haoran Liu, Kelli Moran, Nazanin Chaichitehrani, Meg O'Connor, Zehao Xue, Monique Boudreaux, Yanda Ou, Laura Thompson, Matthew Barley, Robert Bales



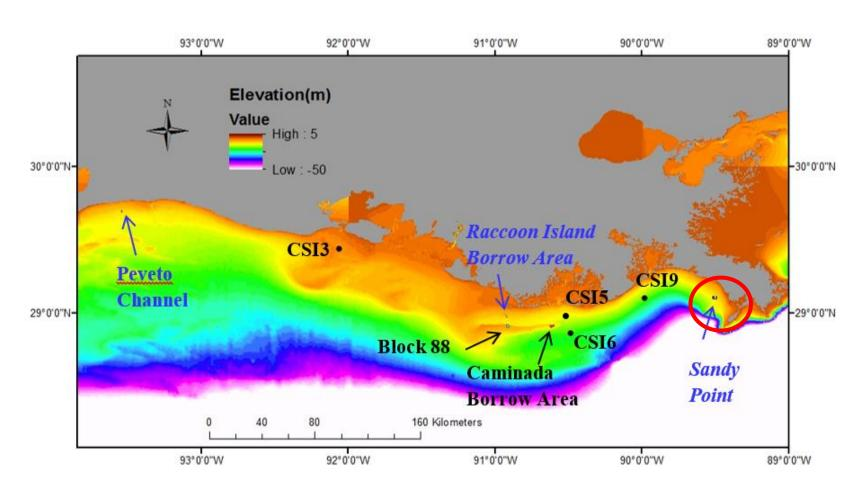
L5U Coastal Studies Institute




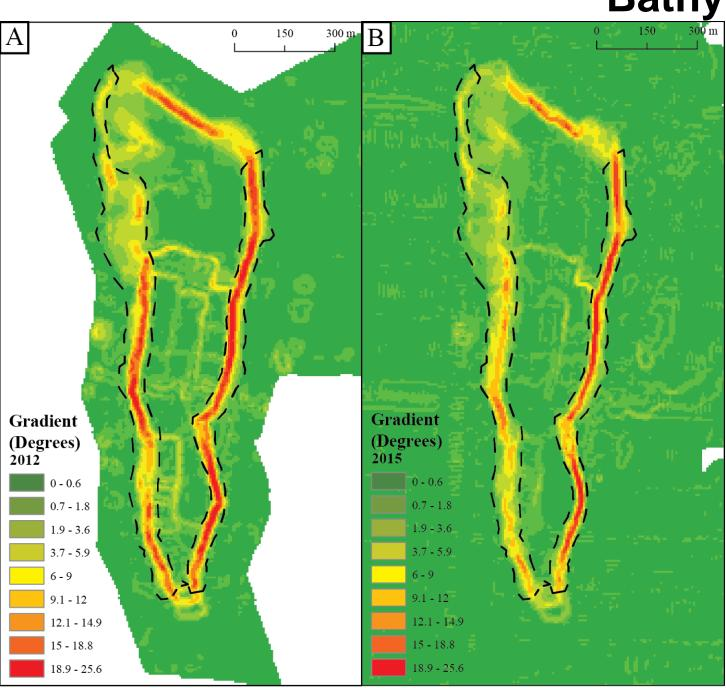
Paleo River Channel and Sandy Shoal Sites

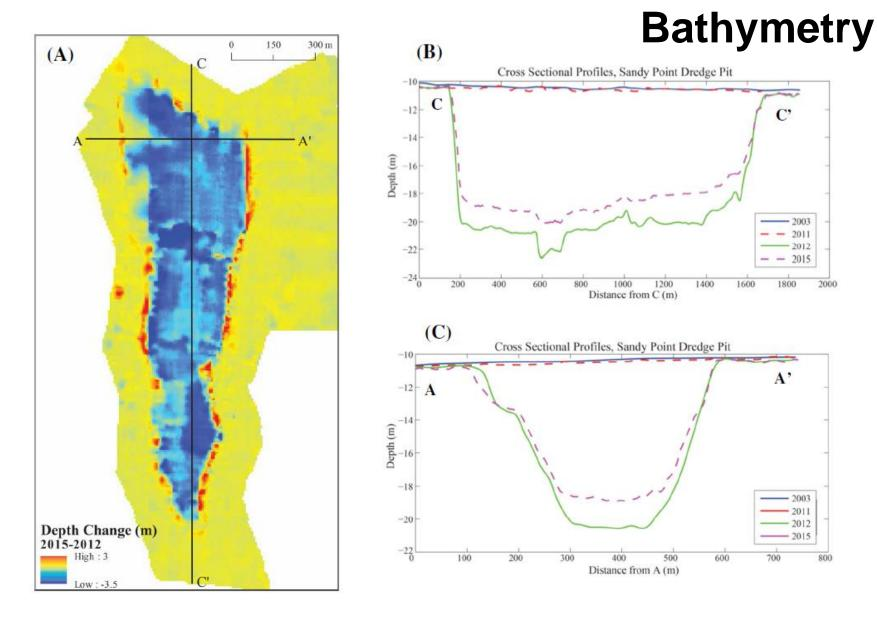


Sandy Point Dredge Pit (east, paleo river channel)









(A) Differences of depths between 2012 and 2015 bathymetric data sets collected at Sandy Point dredge pit; (B) and (C), topographic profiles along A-A' and C-C' transects collected in 2003, 2011, 2012 and 2015, respectively.

ADCP

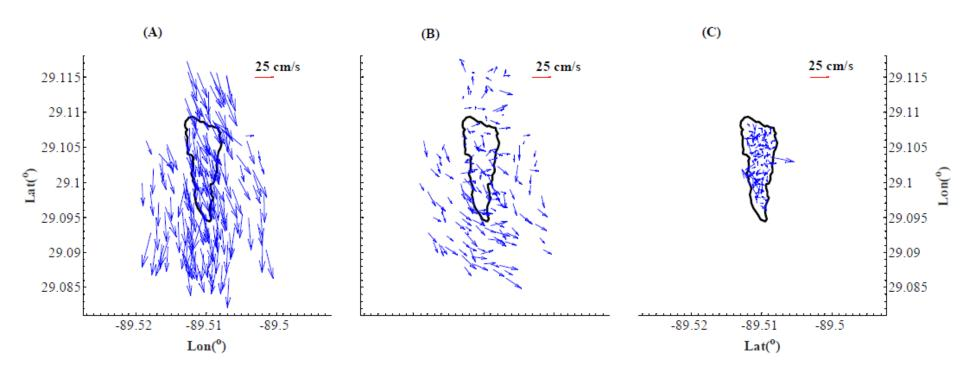
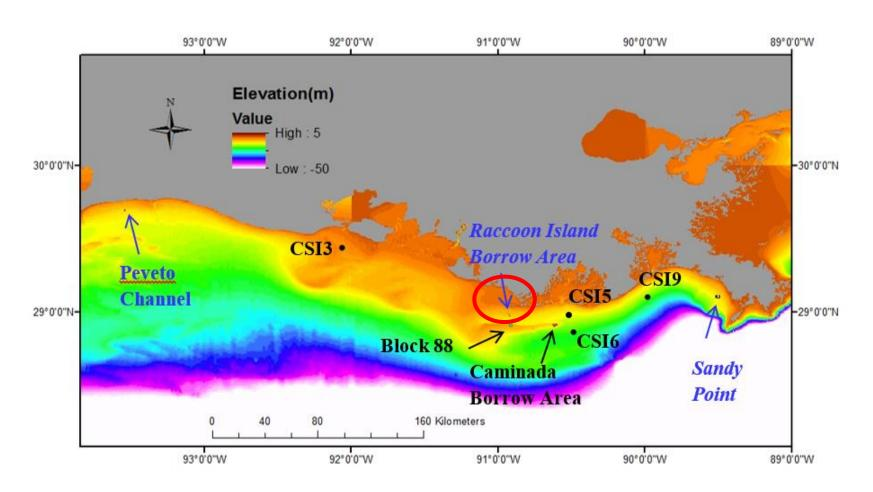


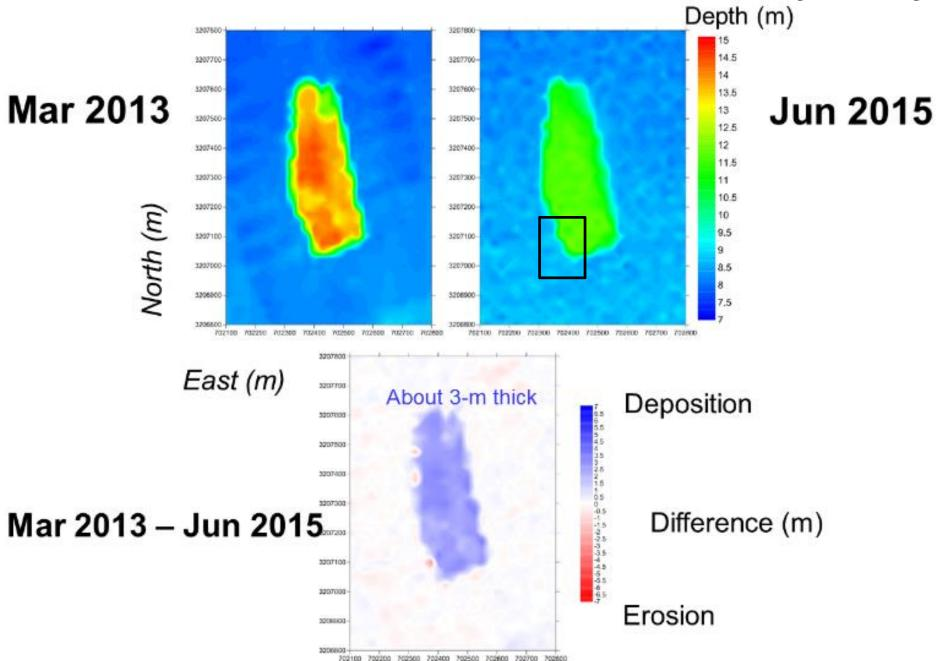
Figure 3. Subsurface current velocity (**A**) 2.75 m below the surface; (**B**) 7.75 m subsurface; (**C**) 16.50 m subsurface at Sandy Point Dredge Pit, and the black line is the edge of the pit in 2015.

Take-home Messages


- Pit wall gets more gentle
- Infilling rate around 0.5-1 m/year
- Fast currents at sea surface but slow ones on pit bottom


Raccoon Island Dredge Pit (middle, paleo river channel)

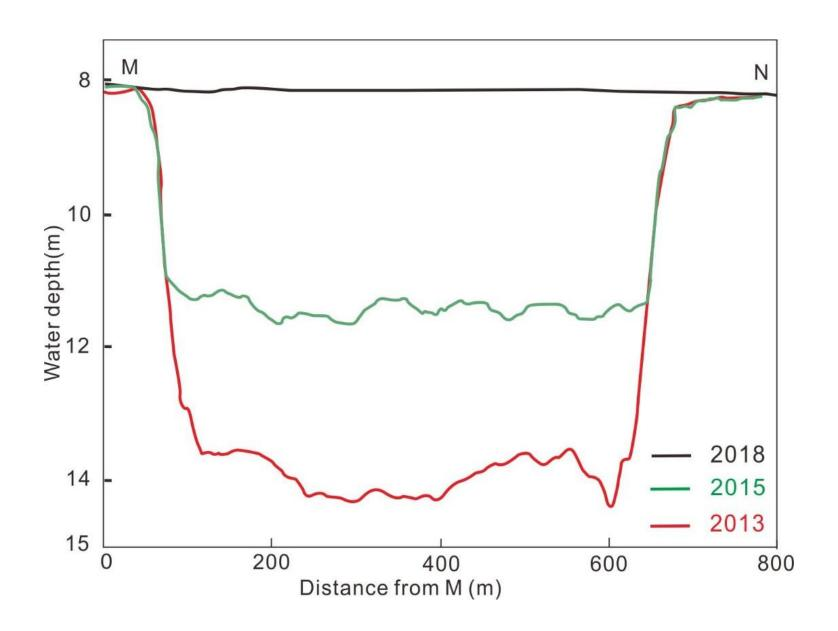




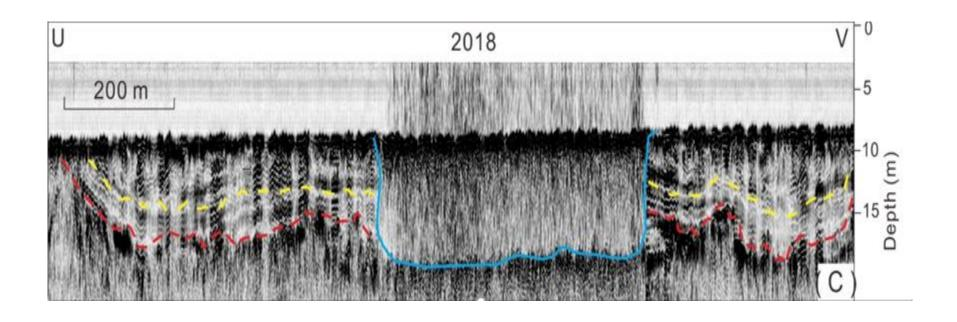
SideScan







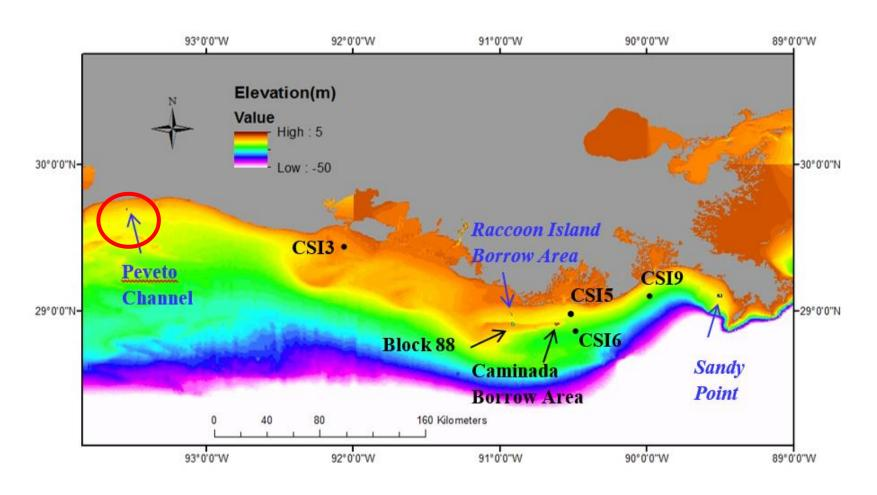
Subbottom



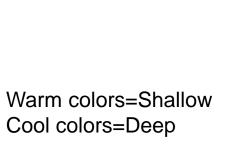
Take-home Messages

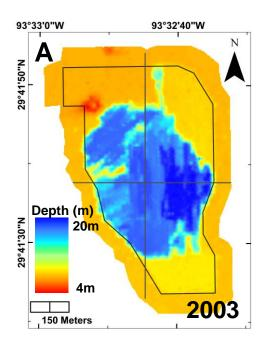
- Rough and sharp pit walls
- Surprising fast infilling from 2015-2018
- Flat surface with biogenic gas escaping

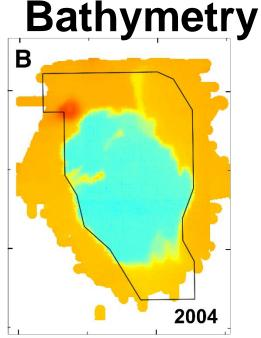
Peveto Channel Dredge Pit (west, paleo river channel)

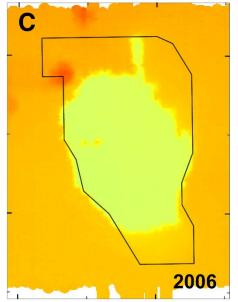


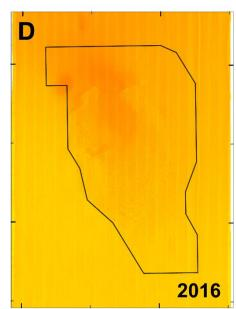
- Complete infilling in 13 years
- Pit floor evens out over time
- Positive relief in 2016
- Rough pockmarked surface



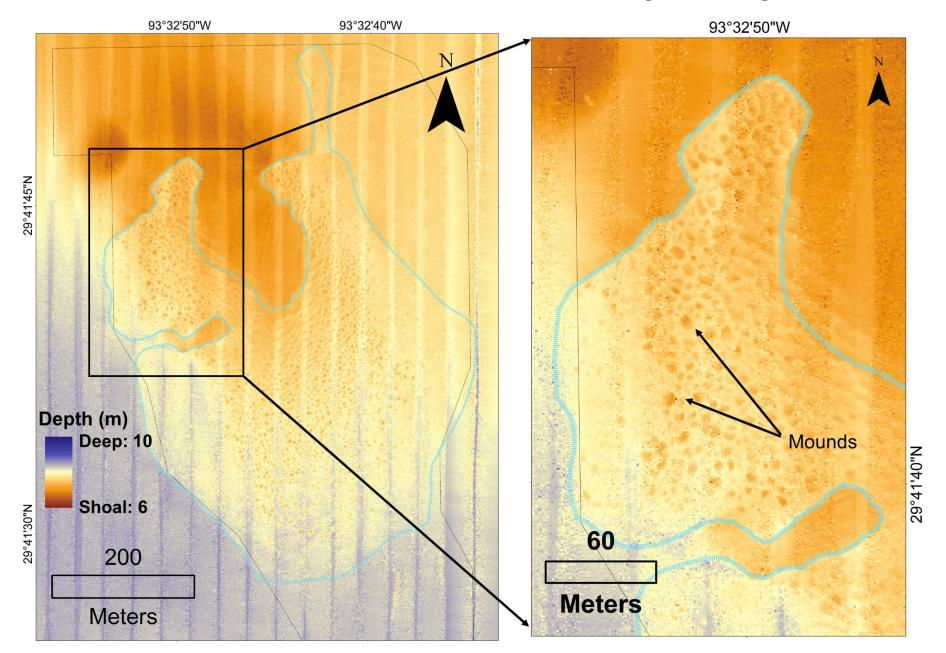








Bathymetry in 2016



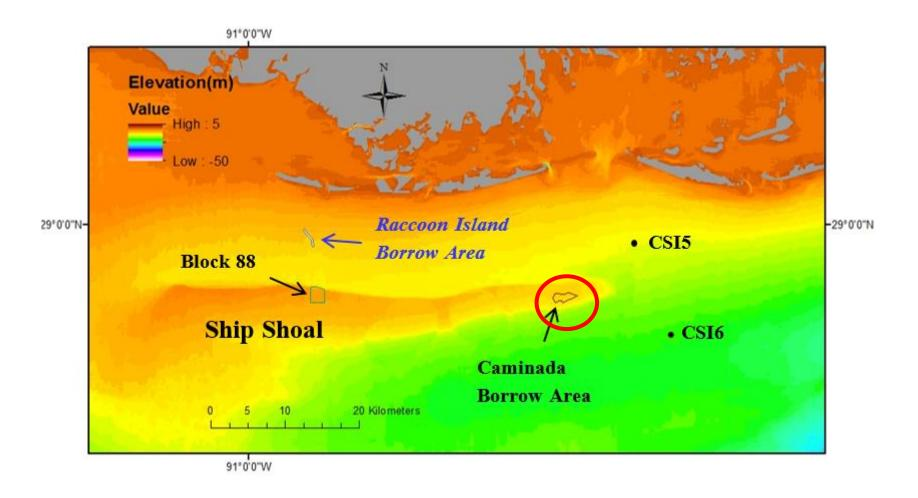
Sidescan in 2016

93°33'0"W 93°32'30"W **Dredge Spoil Trawl Marks** Relative **Backscatter Dredge Pit Floor** Intensity 29°41'30"N High: 8.42 Low: 0.07 **Ambient Seafloor** 210 Meters

Take-home Messages

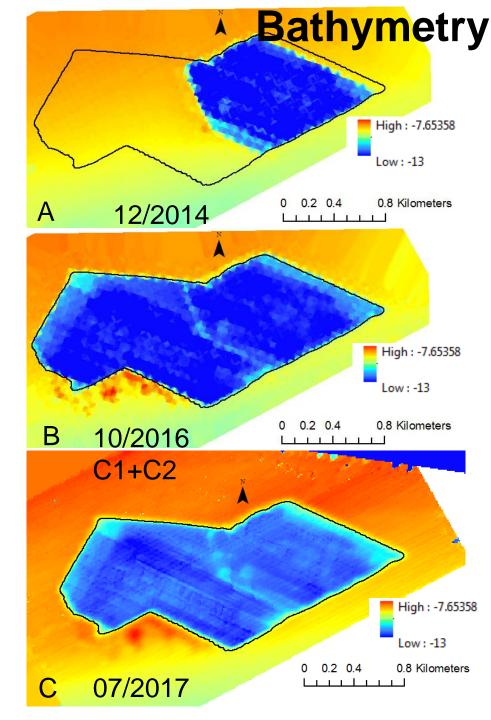
- Mud volcanos
- Continuing degassing and consolidation
- Not ready to build new structure yet

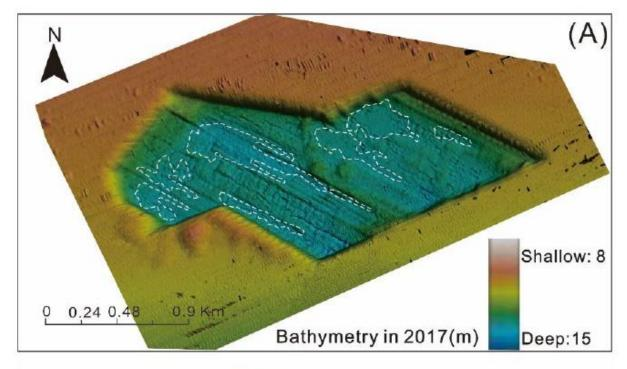
Caminada Dredge Pit (mid, sandy shoal)

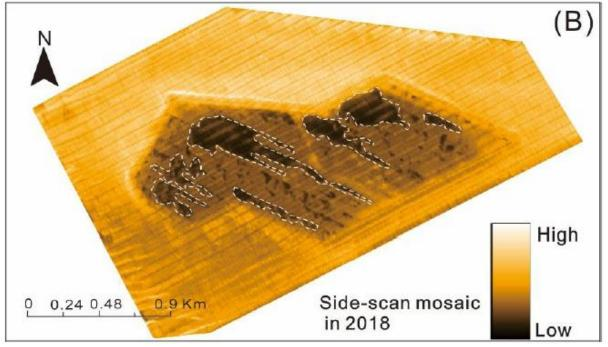


Bathymetric Data

- Sand is borrowed for the restoration of Caminada Headland.
- Increments I and II.

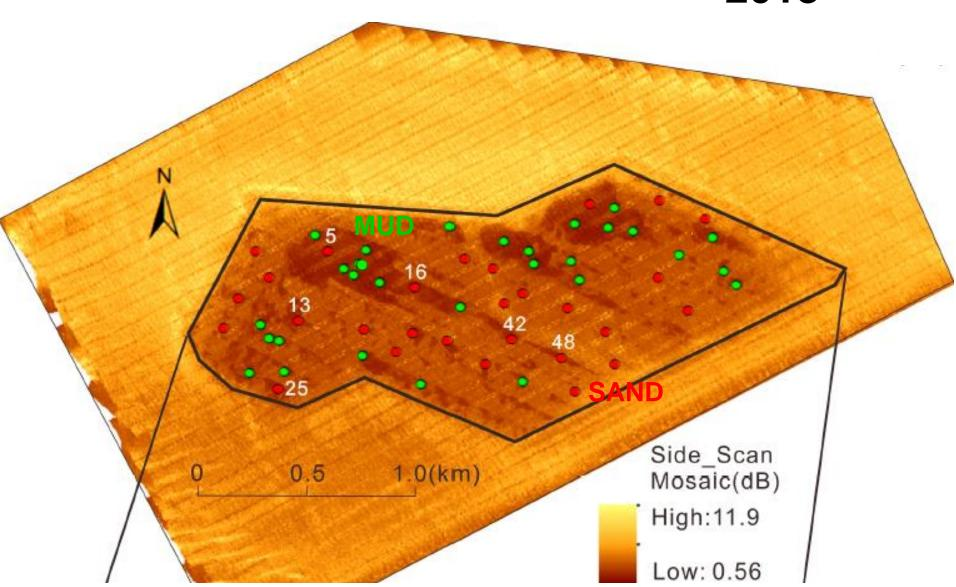






Sidescan 2018

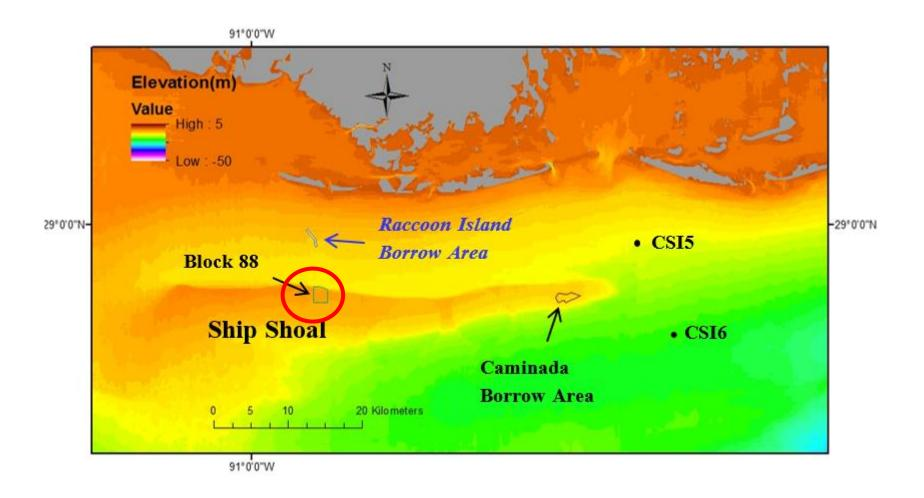
Sidescan 2018

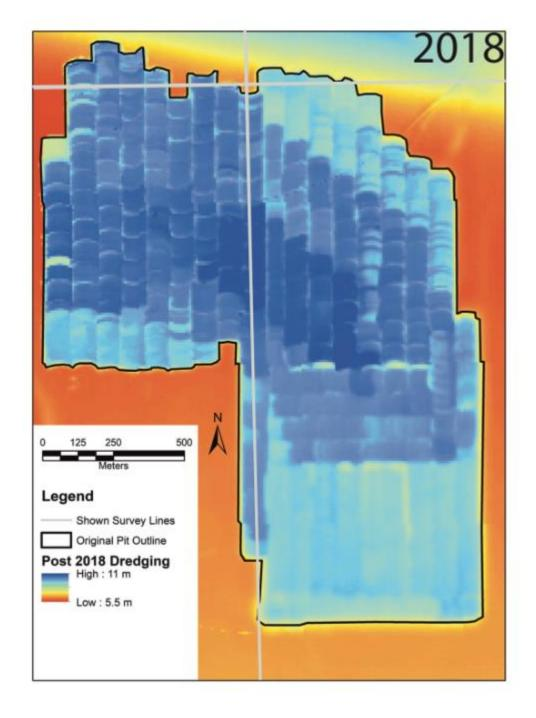


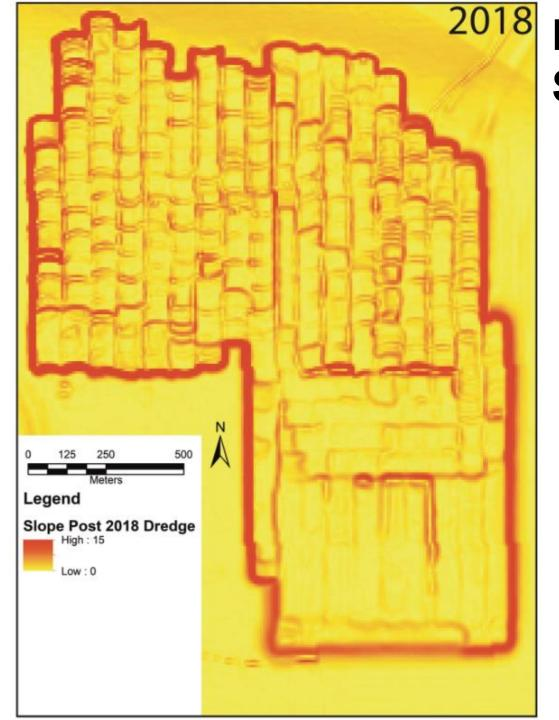
Take-home Messages

- Sand + mud
- Topographic low → mud
- Slow accumulation

Block88 Dredge Pit (mid, sandy shoal)







Bathymetric Slope

2019 Legend Original Pit Outline Sidescan Mosaic 2019 Value High: 9.37307 Low: 0.140314

Sidescan

Take-home Messages

- Dredging "cuts"
- Low backscatter in topographic low

What is next?

