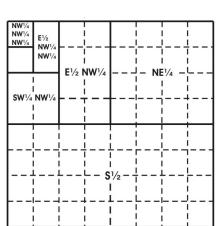


Mercator Grid System based on the Geodetic Reference System (GRS) 1980 Ellipsoid.

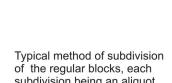
Main Map background and Location Diagram background from Esri Ocean Basemap. Accessed February, 2023. For more information visit https://services.arcgisonline.com/arcgis/rest/services/Ocean/ World\_Ocean\_Base/MapServer

Areas and dimensions of the irregular blocks along the zone boundary are indicated.

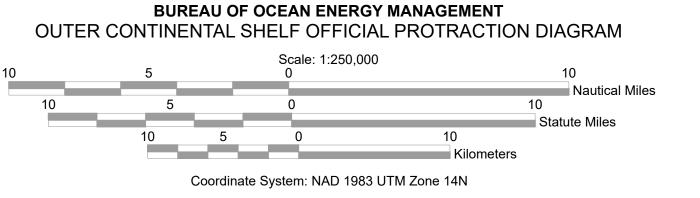
Copies of these diagrams are available for download in PDF format from https://www.boem.gov/gom83-cadastral-data.

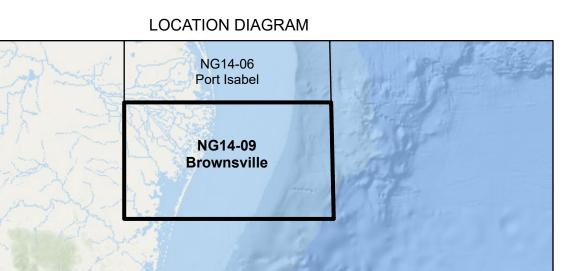


- NE1/4 -



of the regular blocks, each subdivision being an aliquot part of the total, based on midpoint subdivision throughout.





LE
Featured
Protracti
 Submer

## ed Protraction Outline ction Outline

erged Lands Act Boundary Limit of "8(g) Zone"

Maritime Boundary



Sterling, Virginia

NG14-09

This diagram is prepared in accordance with 30 CFR 256.8 For the Director

Joh & Winshaw

Chief, Geospatial Services Division, Office of Strategic Resources Date: 11/1/2022

BROWNSVILLE

Beth A. Wenstrom