



KOP 18: Allenhurst | Season: Winter | Time of Day: Late-Noon

Base Photographic Documentation

Date (MM/DD/YYYY):	1/27/2023
Time (24hr):	13:47
GPS Longitude:	-73.995185
GPS Latitude:	40.23626594
Viewpoint Elevation (ft):	22.387
Camera Height (ft):	5.41
Camera Heading (°):	99
Camera Direction:	E

Camera Information

Camera Make & Model:	Canon EOS 5DS R
Camera Sensor Size:	36mm x 24mm
Lens Make & Model:	Sigma F1.4 DG HSM A018
Lens Focal Length:	20mm
Field of View:	65.47° (H) / 46.397° (V)

Sun And Weather Information

Sun Azimuth:	206.3
Sun Elevation:	27.11
Lighting Angle (On Turbines):	Top-Right Lit
Weather Conditions:	Overcast
Maximum Visibility (NM):	25.64
Temperature (°F):	42
Temperature (°C):	5.56
Humidity (%):	43

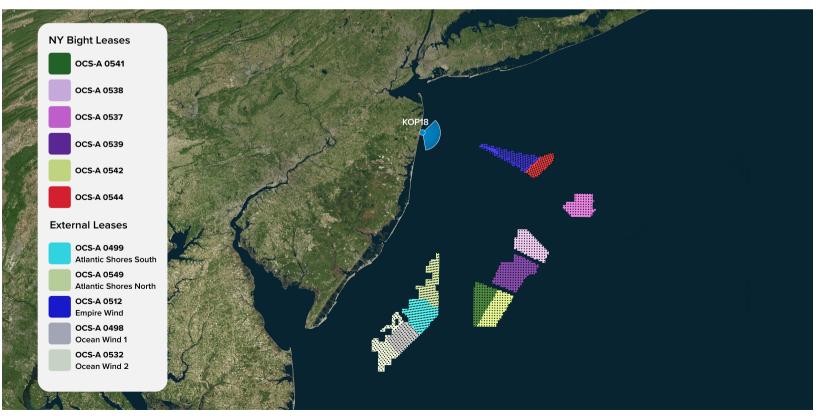
Viewing Instructions

11 x 17 inch Printed Display: On-Screen Display:

Distance is 19.7 inches (500mm) Distance is 19.7 inches (500mm)



Context Map



• Key Observation Point (KOP)

• Turbines







NY Bight Turbine Information - 1312ft (399.9m)

Lease Area	Distance to	Turbines Visible			
	Nearest Turbine in Miles (km)	Blade Tip	Hub	Mid Tower	
Total	-	111	0	0	
OCS-A 0544	42.53 (68.44)	80	0	0	
OCS-A 0537	61.24 (98.56)	0	0	0	
OCS-A 0538	48.14 (77.48)	31	0	0	
OCS-A 0539	53.26 (85.71)	0	0	0	
OCS-A 0541	55.88 (89.93)	0	0	0	
OCS-A 0542	63.38 (102.01)	0	0	0	

Blade tip counts are a summation of only blade tips visible, only hubs visible, and mid-towers visible. Hub counts are a summation of only hubs visible and mid towers visible.

Turbine Visibility	Turbine Visibility & Percentage
Amount of Nearest Turbine Hidden in ft (m)	867.6 (264.4)
Percent of Nearest Turbine Hidden (%)	66.1%
Amount of Nearest Turbine Visible in ft (m)	135.5 (444.4)
Percent of Nearest Turbine Visible (%)	33.9%

NY Bight Turbine Specifications

	-
Turbine Components	Measurements ft (m)
Rotor Diameter in ft (m)	1212 (369.4)
Total Height to Tip of Blade in ft (m)	1312 (399.9)
Hub Height in ft (m)	706 (215.2)
Support Structure Height in ft (m)	25 (7.6)
Service Platform in ft (m)	100 (30.5) x 200 (61.0) Steel Platform above MWS
Total Number of Turbines	1481

NY Bight Turbine Information - 853ft (260m) No Simulation

Lease Area	Distance to	Turbines Visible		
	Nearest Turbine in Miles (km)	Blade Tip	Hub	Mid Tower
Total	-	0	0	0
OCS-A 0544	89.80 (144.51)	0	0	0
OCS-A 0537	94.48 (152.05)	0	0	0
OCS-A 0538	67.37 (108.42)	0	0	0
OCS-A 0539	53.52 (86.14)	0	0	0
OCS-A 0541	43.80 (70.49)	0	0	0
OCS-A 0542	46.66 (75.10)	0	0	0

Lease Area	Distance to	Tur	bines Vis	ible
	Nearest Turbine in Miles (km)	Blade Tip	Hub	Mid Tower
Total	-	187	54	N/A
OCS-A 0499	N/A	0	0	N/A
OCS-A 0549	39.0 (62.8)	30	0	N/A
OCS-A 0512	24.4 (39.3)	157	54	N/A
OCS-A 0498	N/A	0	0	N/A
OCS-A 0532	N/A	0	0	N/A

Blade tip counts are a summation of only blade tips visible, only hubs visible, and mid-towers visible. Hub counts are a summation of only hubs visible and mid towers visible

Turbine Visibility	Turbine Visibility & Percentage
Amount of Nearest Turbine Hidden in ft (m)	853 (260)
Percent of Nearest Turbine Hidden (%)	100%
Amount of Nearest Turbine Visible in ft (m)	0.0 (0.0)
Percent of Nearest Turbine Visible (%)	0.0%

NY Bight Turbine Specifications

0	P
Turbine Components	Measurements ft (m)
Rotor Diameter in ft (m)	722 (220.1)
Total Height to Tip of Blade in ft (m)	853 (260)
Hub Height in ft (m)	361 (110)
Support Structure Height in ft (m)	25 (7.6)
Service Platform in ft (m)	100 (30.5) x 200 (61.0) Steel Platform above MWS
Total Number of Turbines	1481

(Total WTG Count for NY Bight + External Leases)					
1312ft (399.9m)			853ft (2	60m) - No Sii	mulation
lade Tip	Hub	Mid Tower	Blade Tip	Hub	Mid Tower
298	54	0	187	54	0

					/
1312ft (399.9m)		853ft (2	60m) - No Sii	mulation	
Blade Tip	Hub	Mid Tower	Blade Tip Hub Mid T		
298	54	0	187 54		0

The cumulative mid tower counts for both turbine heights are conservative values due to having no mid tower data for the external leases.

Lease Area	Rotor Diameter in ft (m)	Total Height to Tip of Blade in ft (m)	Hub Height in ft (m)	Support Structure Height in ft (m)
OCS-A 0499	918.6 (279.9)	1049 (319.7)	577 (176)	25 (7.6)
OCS-A 0549	918.6 (279.9)	1049 (319.7)	577 (176)	25 (7.6)
OCS-A 0512	853 (259.9)	951 (290)	525 (160)	25 (7.6)
OCS-A 0498	788 (240.1)	906 (276)	512 (156)	25 (7.6)
OCS-A 0532	788 (240.1)	906 (276)	512 (156)	25 (7.6)

Truescape

External Turbine Information No Simulation

Cumulative Turbine Visibility at fau NV Dialat I East

External Turbine Specifications



KOP 18, Allenhurst, Late-Noon, Heading 99° **- Existing View**

40.23626594 -73.995185 22.387 5.41 1/27/2023 at 13:47 CORRECT VIEWING OF TRUEVIEW[™] PHOTO SIMULATIONS ⊴<u>19.7 in</u> ⇒ 59.25 in ⇒ -f------Viewpoint locations have been precision surveyed by Structure design and placement are subject to final engineering. No part of this photo simulation shall be altered in any way. Photo Simulation Created Using TrueView™ Technology (Patent No.: US 8,184,906 B2) Provided by Truescape® truescape.com



KOP 18, Allenhurst, Late-Noon, Heading 99° - Proposed View - NY Bight Leases (1312ft) - Predicted Visibility

Structure design and placement are subject to final engineering No part of this photo simulation shall be altered in any way. Photo Simulation Created Using TrueView™ Technology (Patent No.: US 8,184,906 B2) Truescape®

truescape.com

40.23626594

-73.995185

22.387

5.41



truescape.com


40.23626594

-73.995185

22.387

5.41


KEY OBSERVATION POINT 18 - ALLENHURST PROPOSED VIEW - NY BIGHT LEASES (1312 FT) - PREDICTED VISIBILITY - 50MM CROP - (WINTER / LATE-NOON)



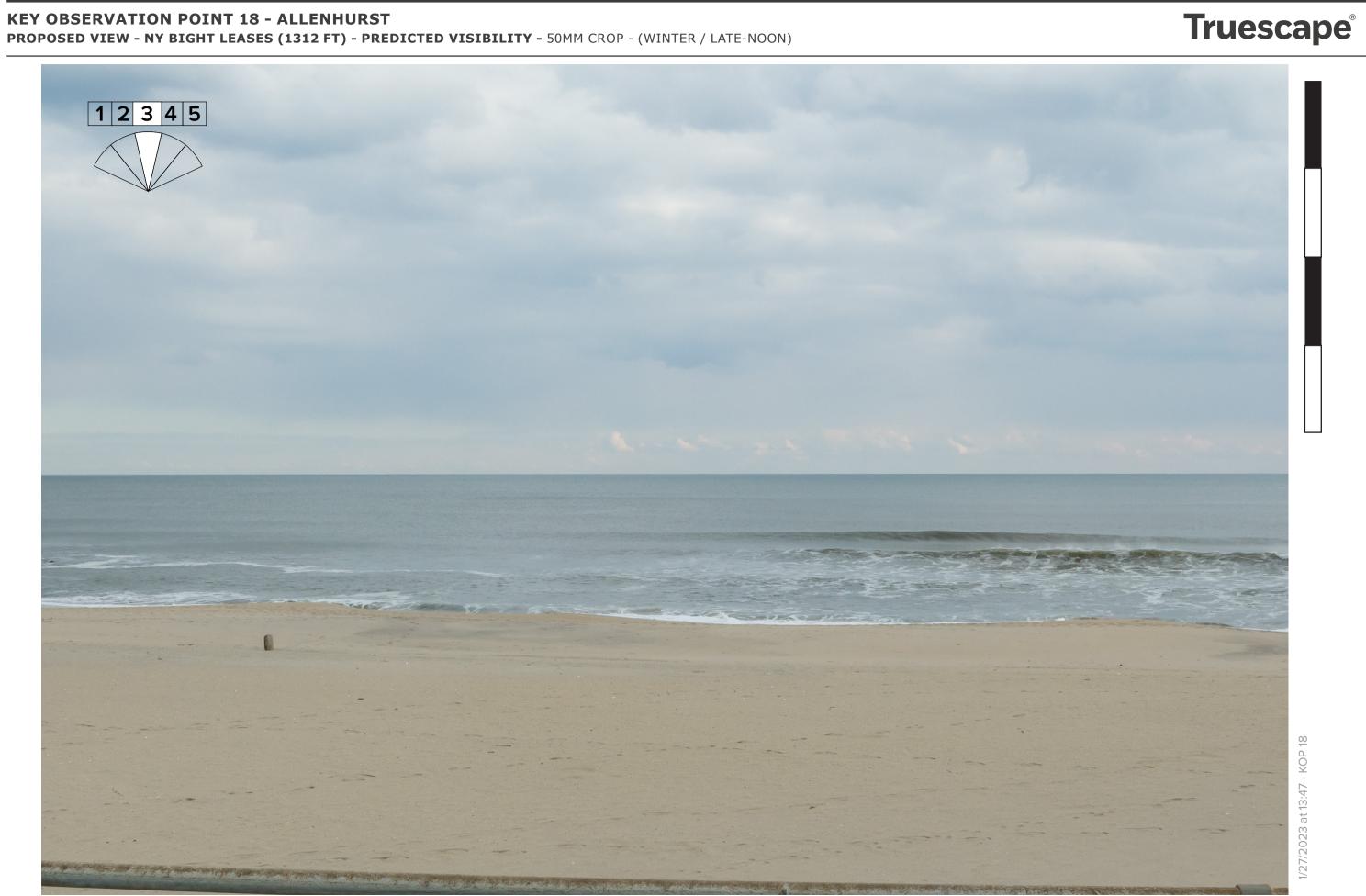
1/27/2023 at 13:47 - KOP 18

For on-screen display: Scale bar to be 4 inches wide Viewing distance 19.7 inches

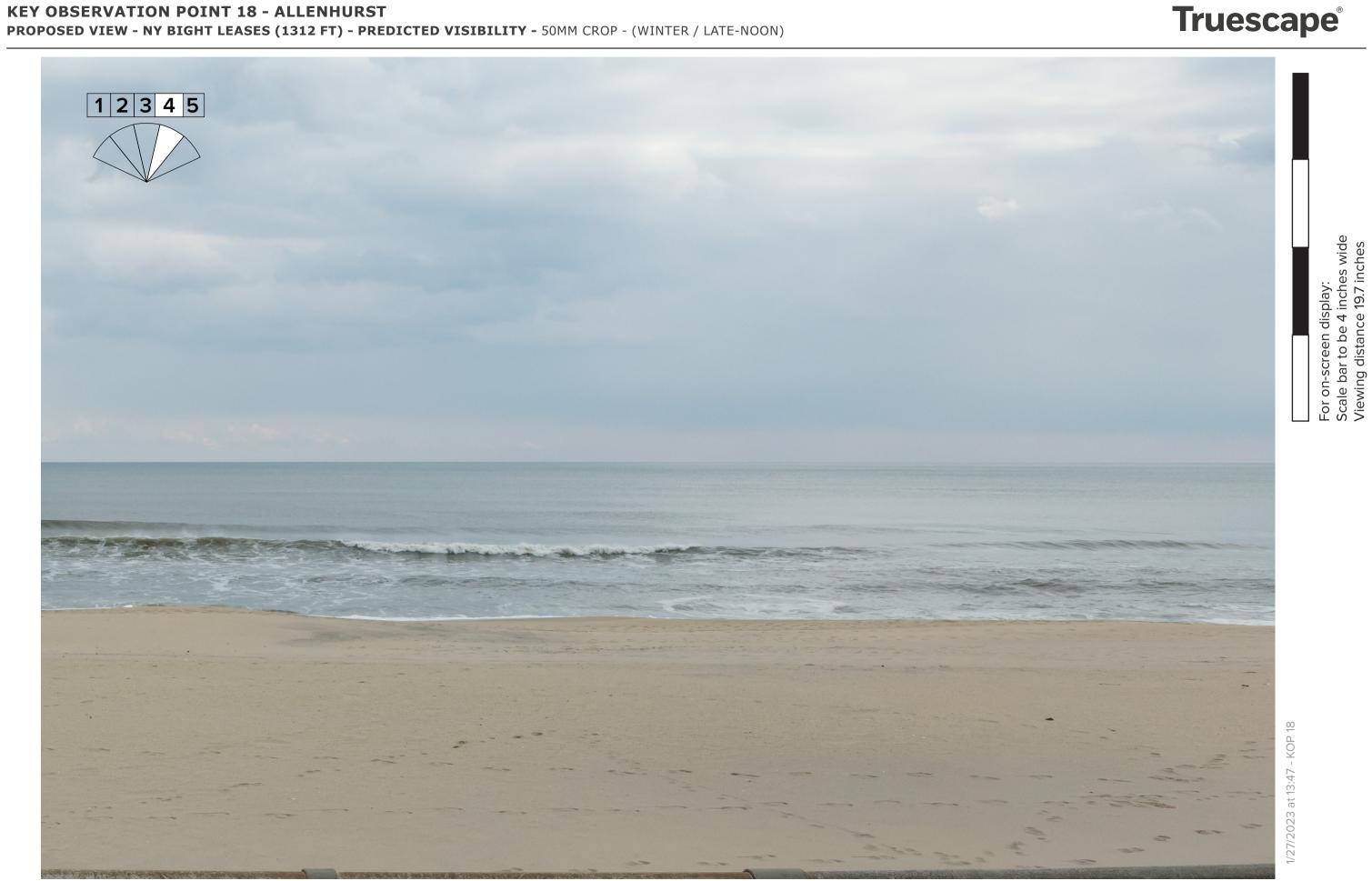
KEY OBSERVATION POINT 18 - ALLENHURST PROPOSED VIEW - NY BIGHT LEASES (1312 FT) - PREDICTED VISIBILITY - 50MM CROP - (WINTER / LATE-NOON)

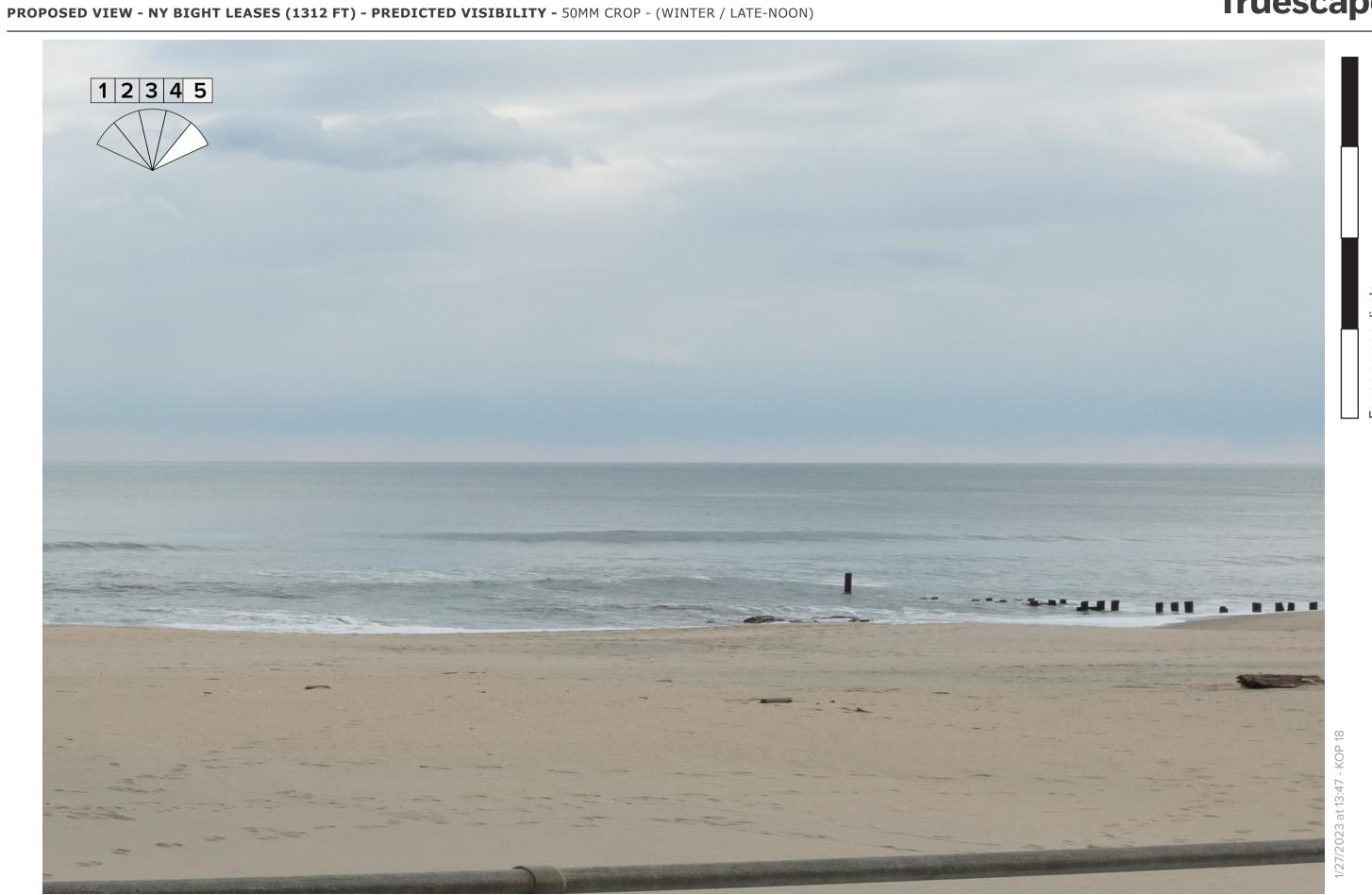


For on-screen display: Scale bar to be 4 inches wide Viewing distance 19.7 inches



1/27/2023 at 13:47 - KOP 18





For on-screen display: Scale bar to be 4 inches wide Viewing distance 19.7 inches



KOP 18, Allenhurst, Late-Noon, Heading 99° **- Proposed View - NY Bight Leases (1312ft) - Maximum Visibility**

Structure design and placement are subject to final engineering. No part of this photo simulation shall be altered in any way. Photo Simulation Created Using TrueView™ Technology (Patent No.: US 8,184,906 B2) Truescape®

40.23626594

-73.995185

22.387

5.41

truescape.com



truescape.com


40.23626594

-73.995185

22.387


5.41

KEY OBSERVATION POINT 18 - ALLENHURST PROPOSED VIEW - NY BIGHT LEASES (1312 FT) - MAXIMUM VISIBILITY - 50MM CROP - (WINTER / LATE-NOON)




1/27/2023 at 13:47 - KOP 18

For on-screen display: Scale bar to be 4 inches wide Viewing distance 19.7 inches



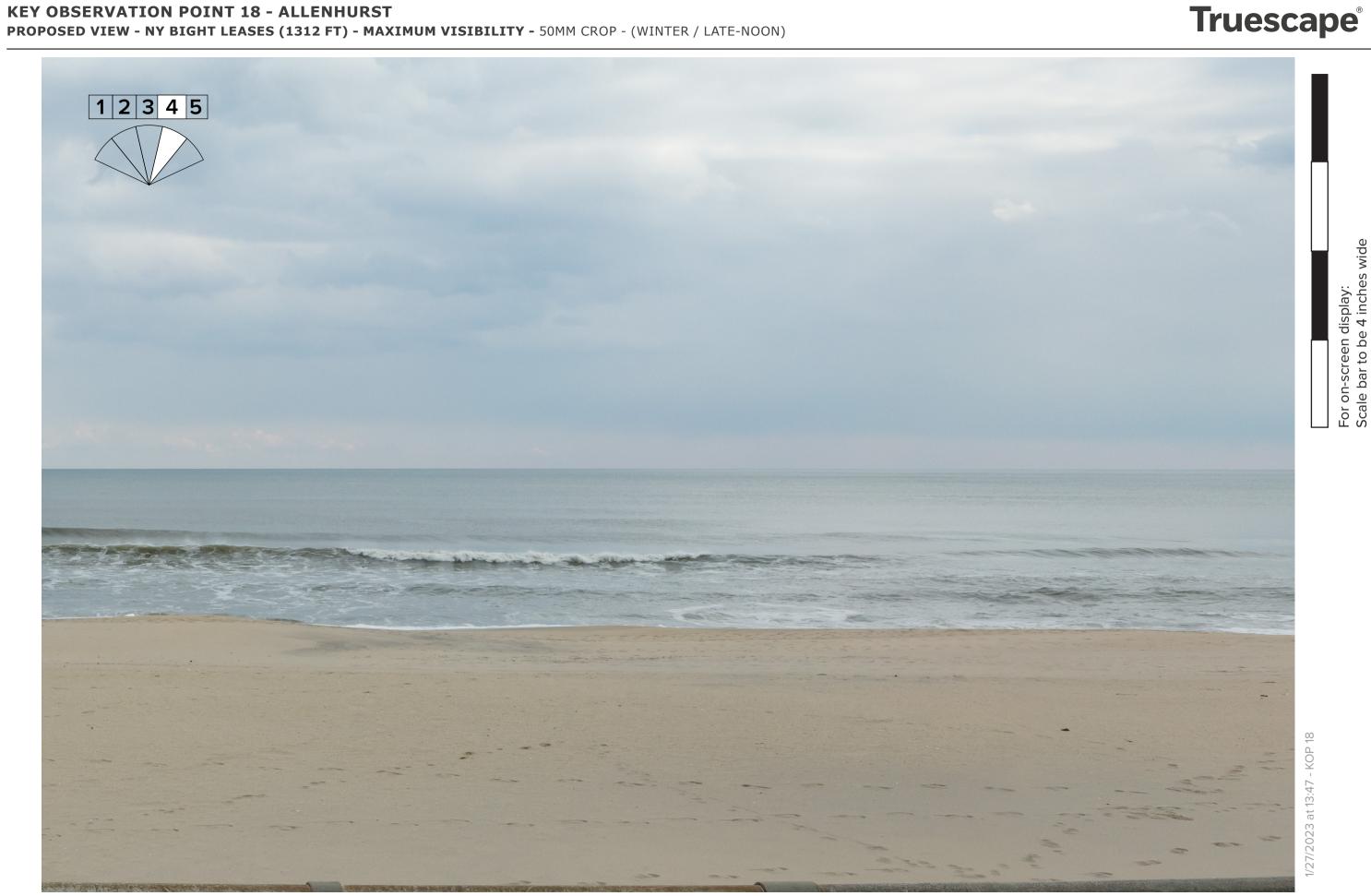
For on-screen display: Scale bar to be 4 inches wide Viewing distance 19.7 inches

KEY OBSERVATION POINT 18 - ALLENHURST PROPOSED VIEW - NY BIGHT LEASES (1312 FT) - MAXIMUM VISIBILITY - 50MM CROP - (WINTER / LATE-NOON)

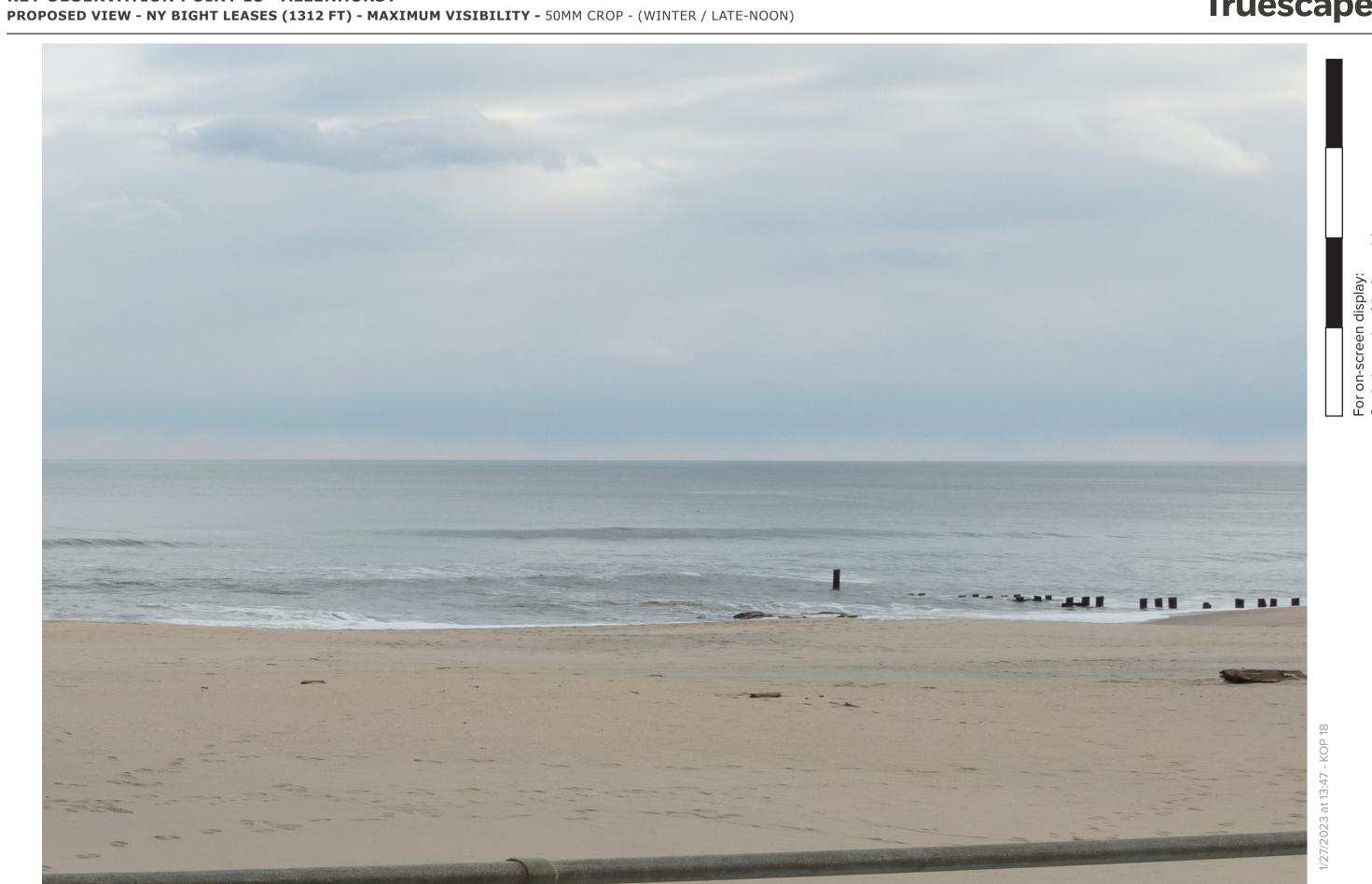


1/27/2023 at 13:47 - KOP 18

For on-screen display: Scale bar to be 4 inches wide Viewing distance 19.7 inches



For on-screen display: Scale bar to be 4 inches wide Viewing distance 19.7 inches



For on-screen display: Scale bar to be 4 inches wide Viewing distance 19.7 inches