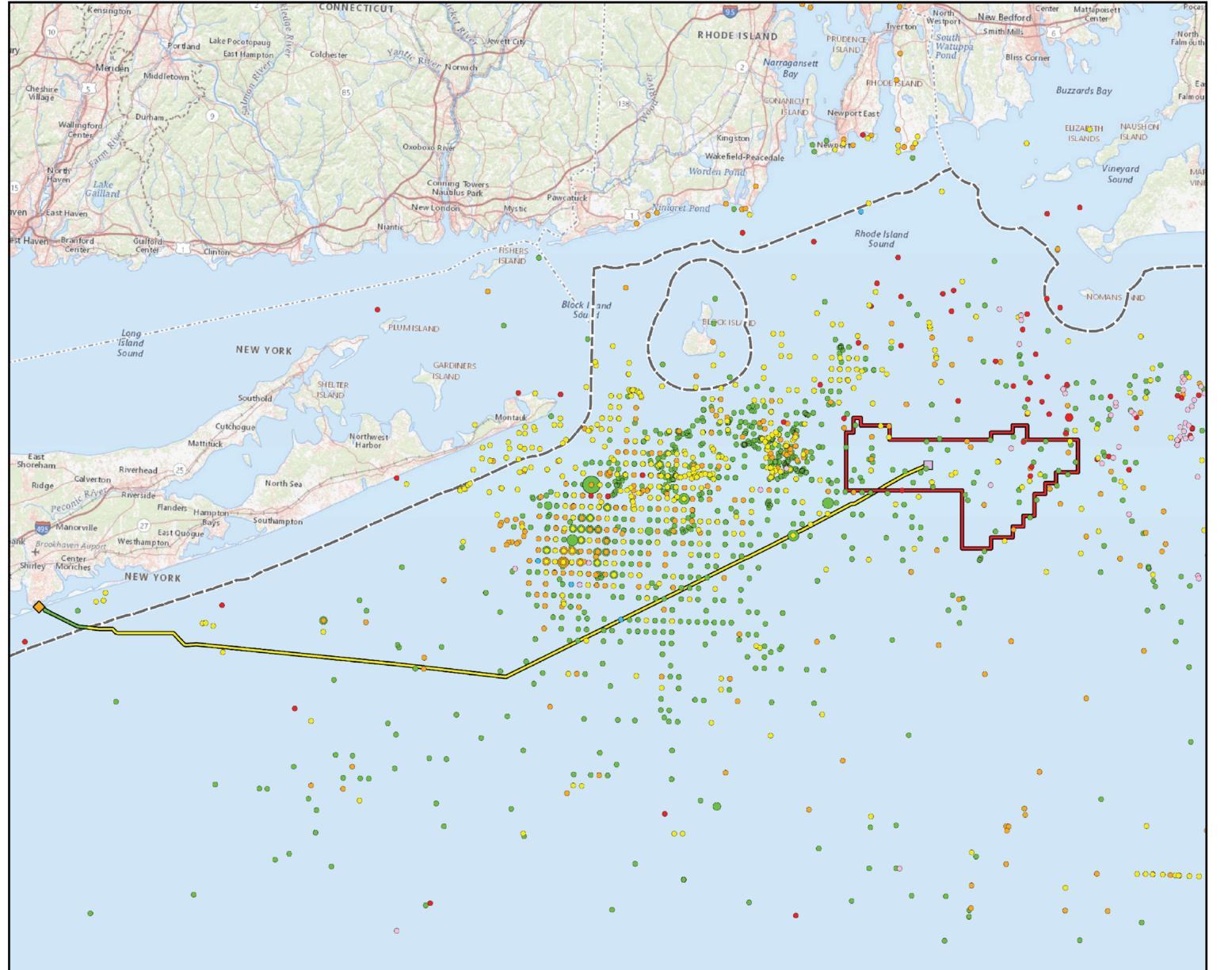


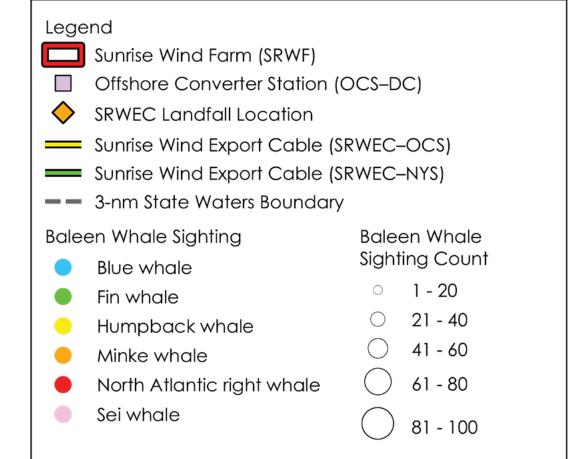


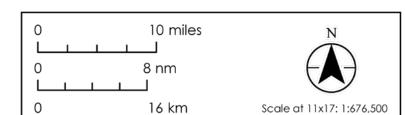
Sunrise Wind Offshore Wind Farm

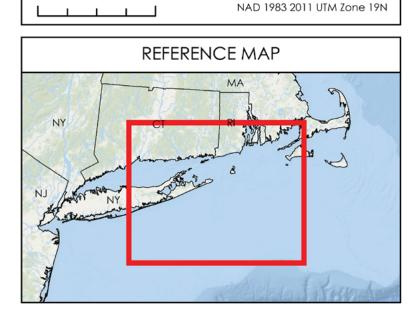
Marine Mammals & Sea Turtles

Baleen Whale Sightings Data 1960 – 2019









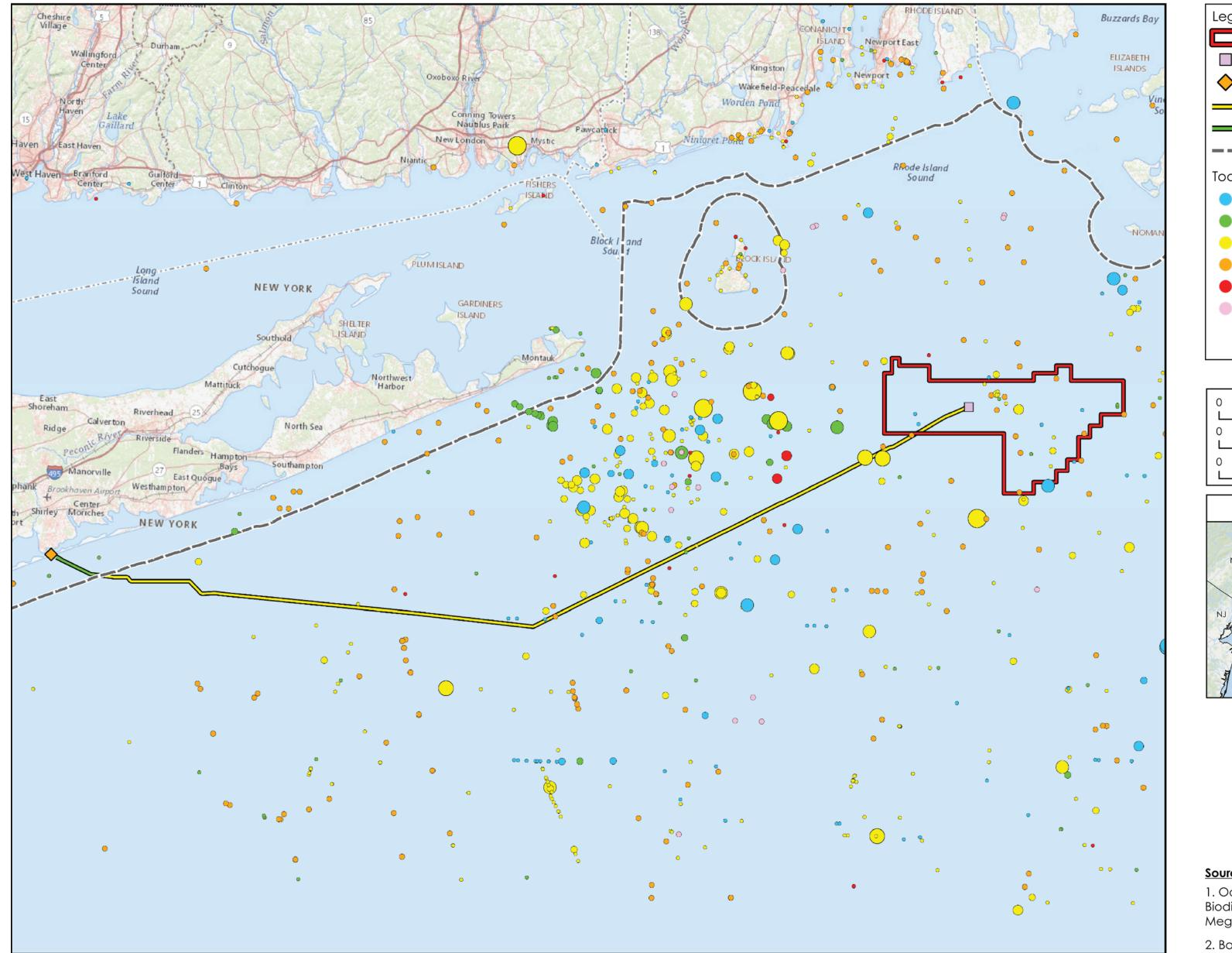
<u>Sources</u>

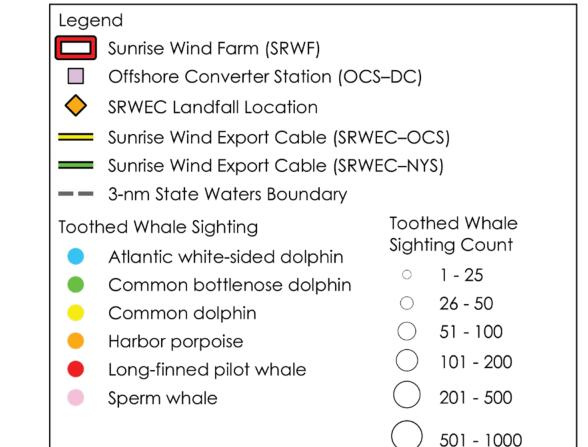
1. Mysticeti data extracted on 7/22/2020 from the Ocean Biodiversity Information System Spatial Ecological Analysis of Megavertebrate (OBIS-SEAMAP).

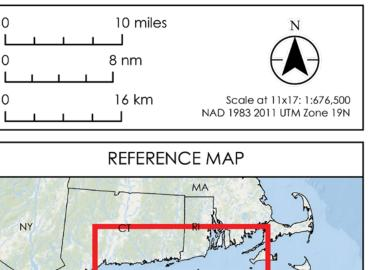
2. Base map: USGS The National Map

Toothed Whale Sightings Data 1974 – 2019

Ť







<u>Sources</u>

1. Odontoceti data extracted on 7/22/2020 from the Ocean Biodiversity Information System Spatial Ecological Analysis of Megavertebrate (OBIS-SEAMAP).

2. Base map: USGS The National Map

For more information on BOEM's Renewable Energy Program, visit www.boem.gov/Renewable-Energy

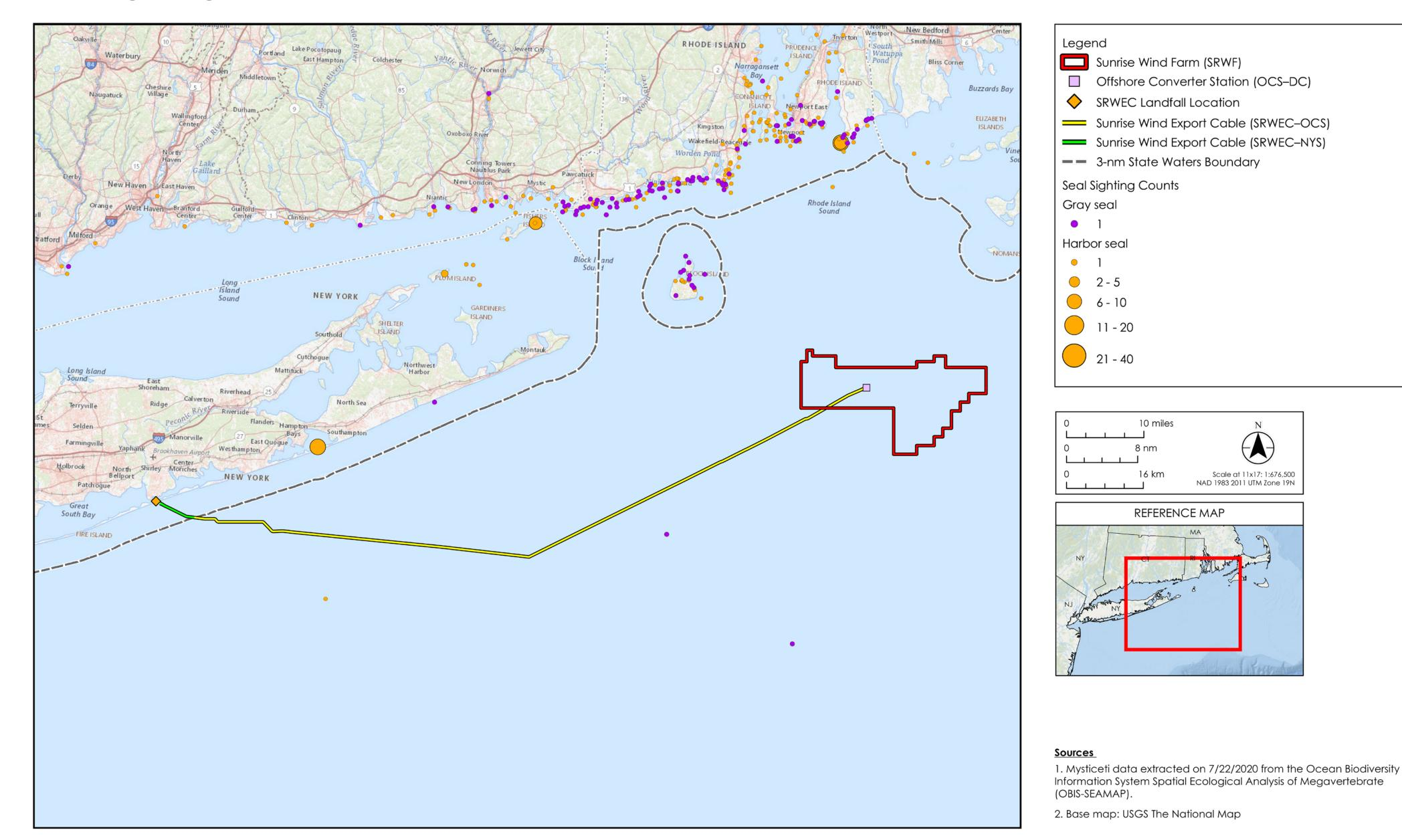




Sunrise Wind Offshore Wind Farm

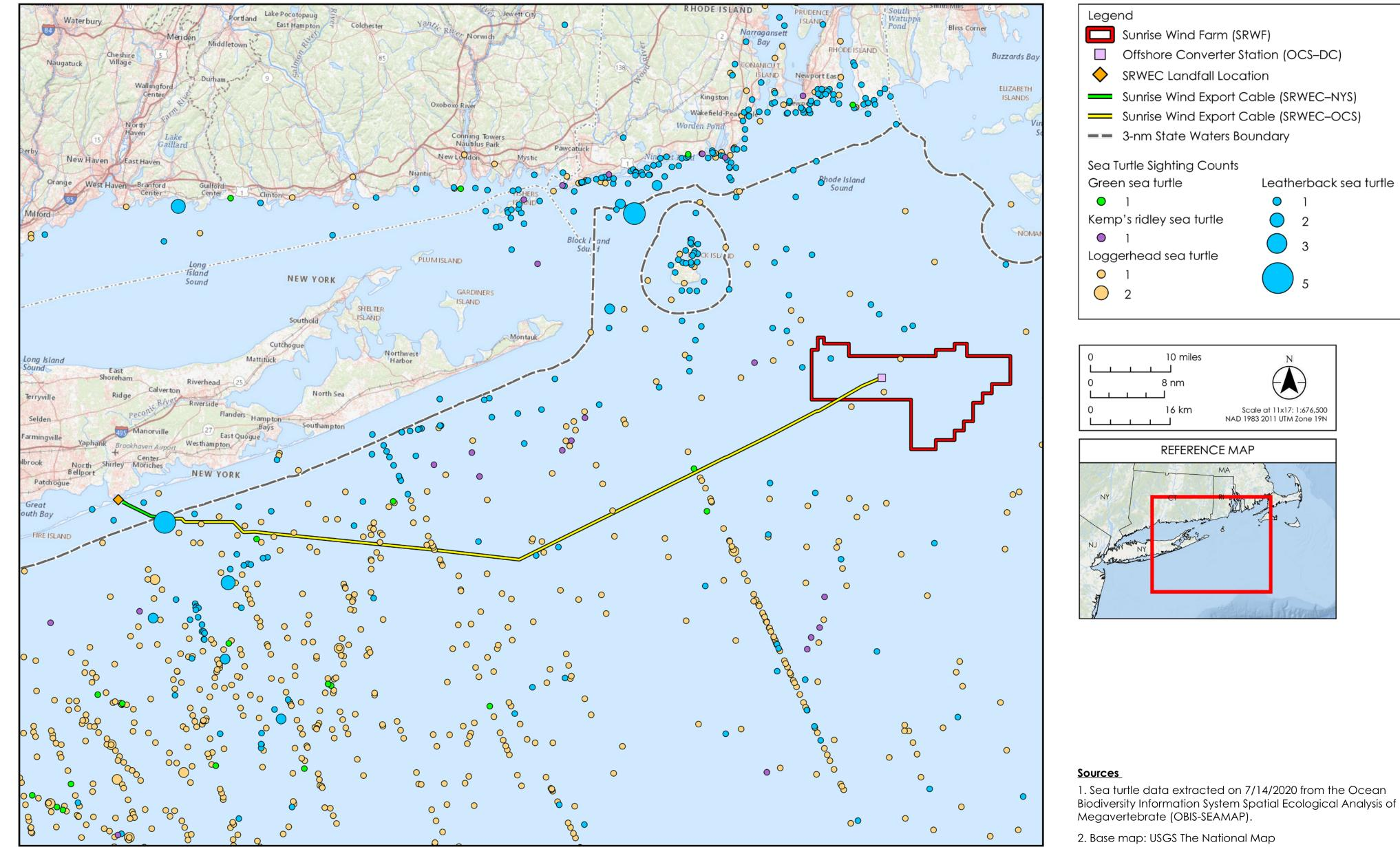
Marine Mammals & Sea Turtles

Seal Sightings Data 1979 – 2019





1



For more information on BOEM's Renewable Energy Program, visit www.boem.gov/Renewable-Energy