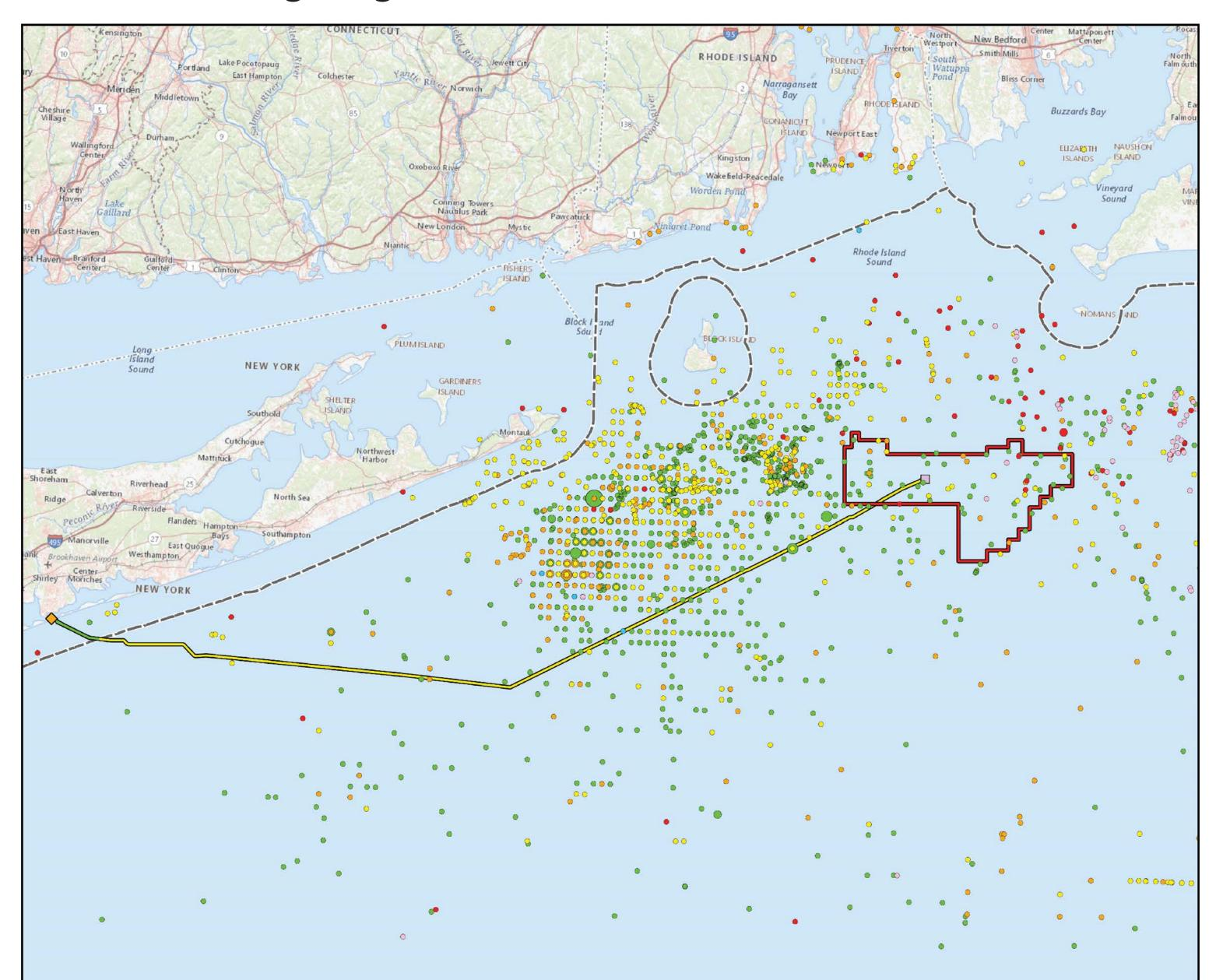

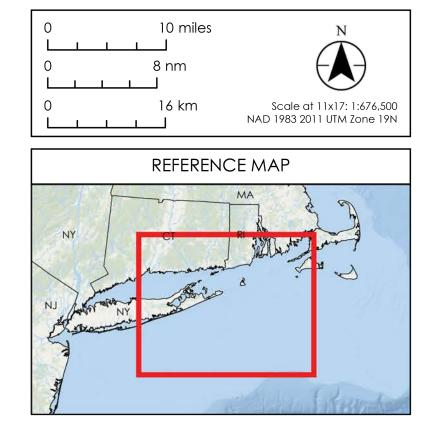
**Sunrise Wind Offshore Wind Farm** 

# Marine Mammals & Sea Turtles

## Baleen Whale Sightings Data 1960 – 2019





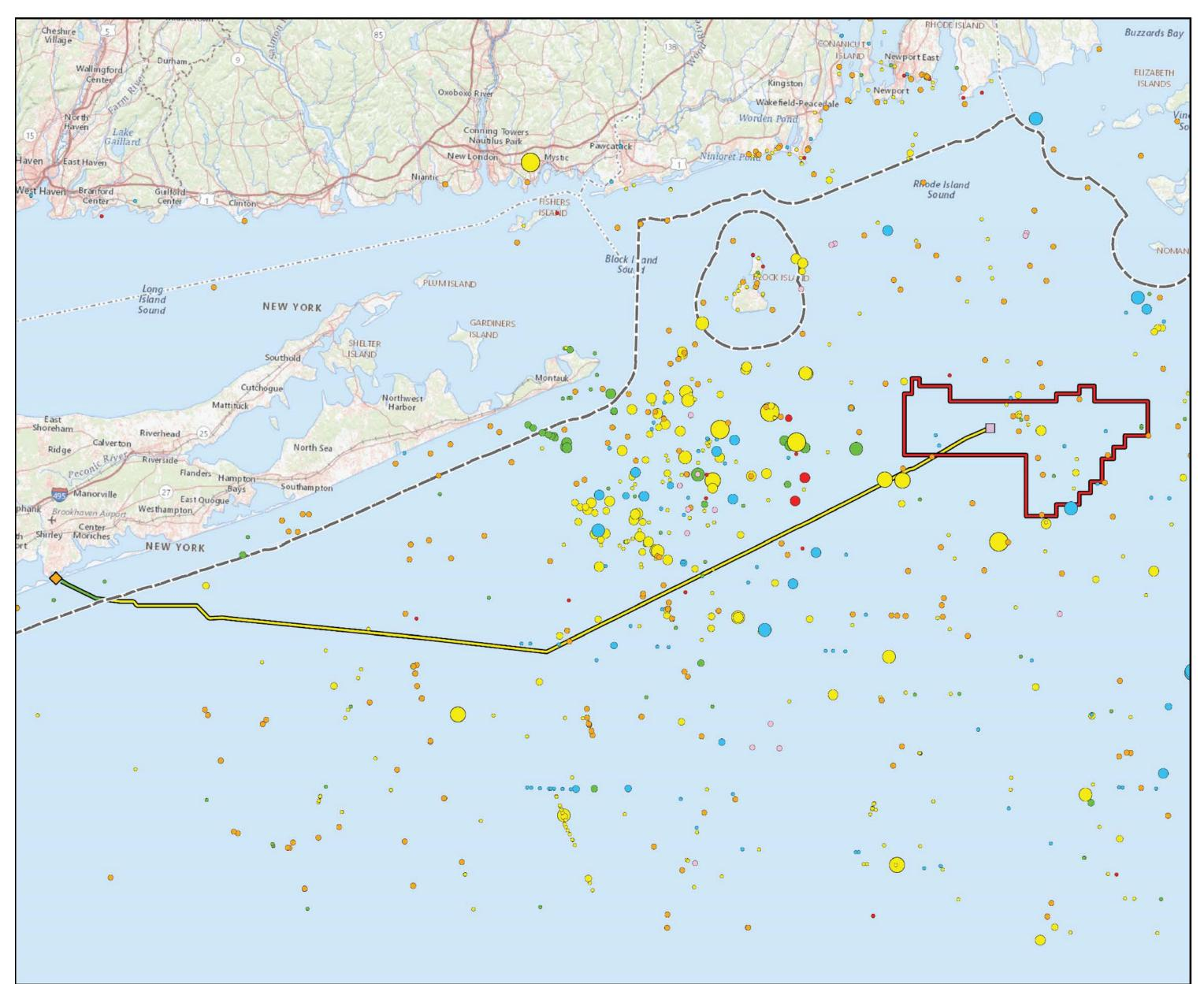



#### Sources

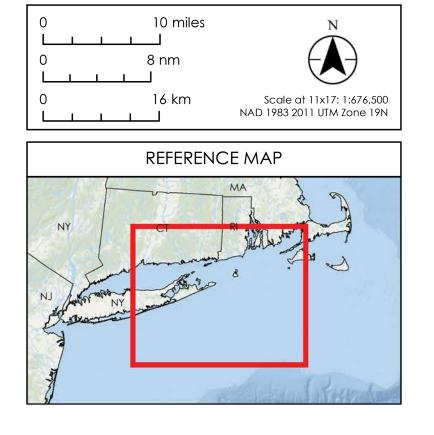
1. Mysticeti data extracted on 7/22/2020 from the Ocean Biodiversity Information System Spatial Ecological Analysis of Megavertebrate (OBIS-SEAMAP).

2. Base map: USGS The National Map

### **Toothed Whale Sightings Data 1974 – 2019**







### Sources

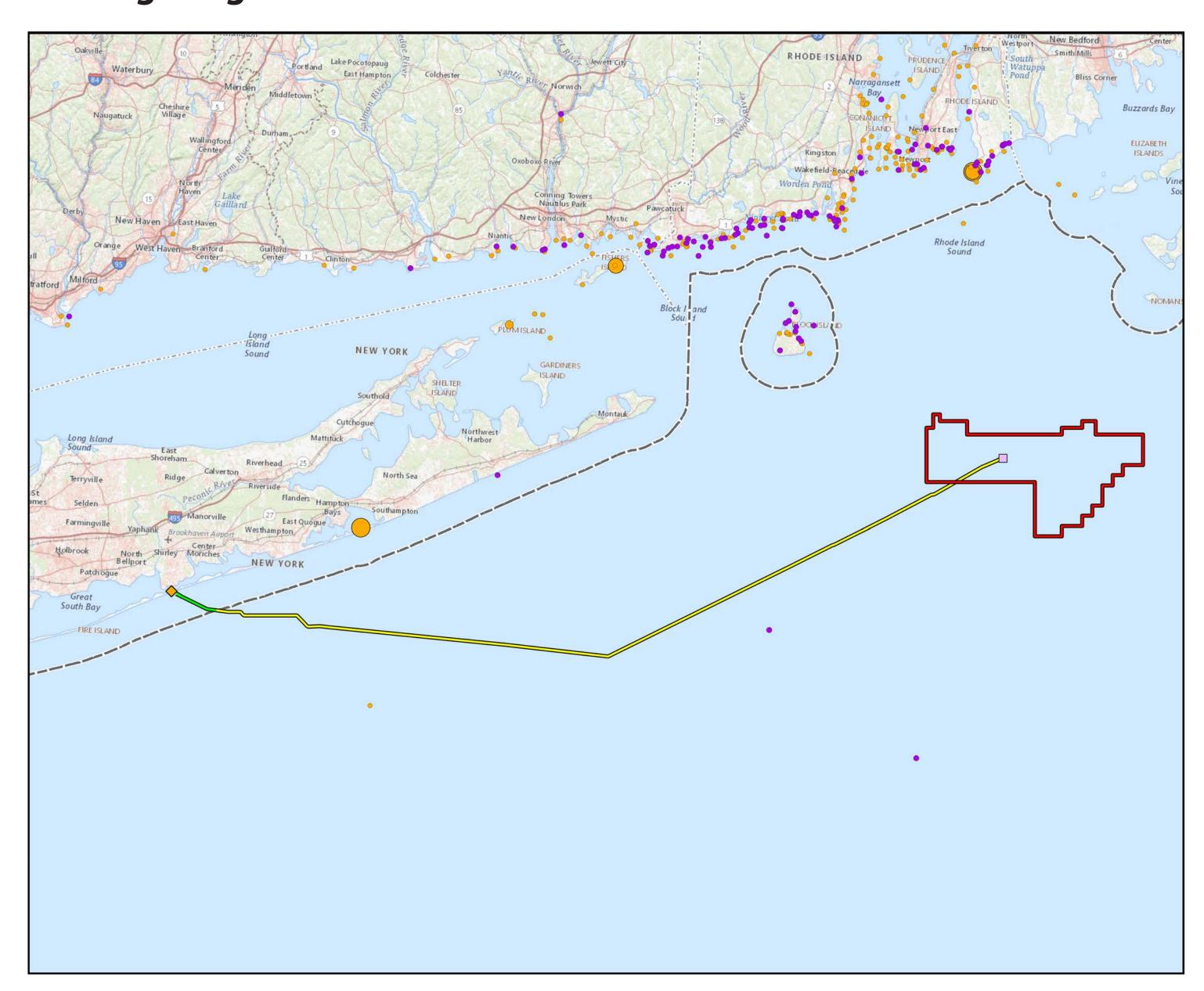
1. Odontoceti data extracted on 7/22/2020 from the Ocean Biodiversity Information System Spatial Ecological Analysis of Megavertebrate (OBIS-SEAMAP).


2. Base map: USGS The National Map

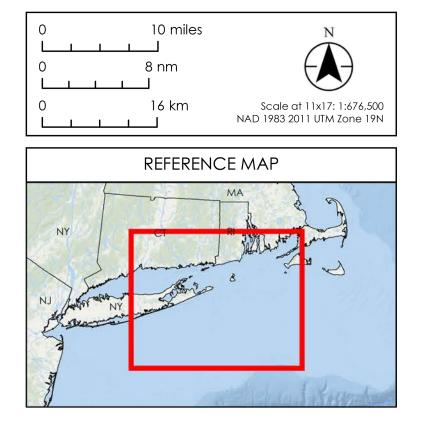
**Sunrise Wind Offshore Wind Farm** 

# Marine Mammals & Sea Turtles

## Seal Sightings Data 1979 – 2019





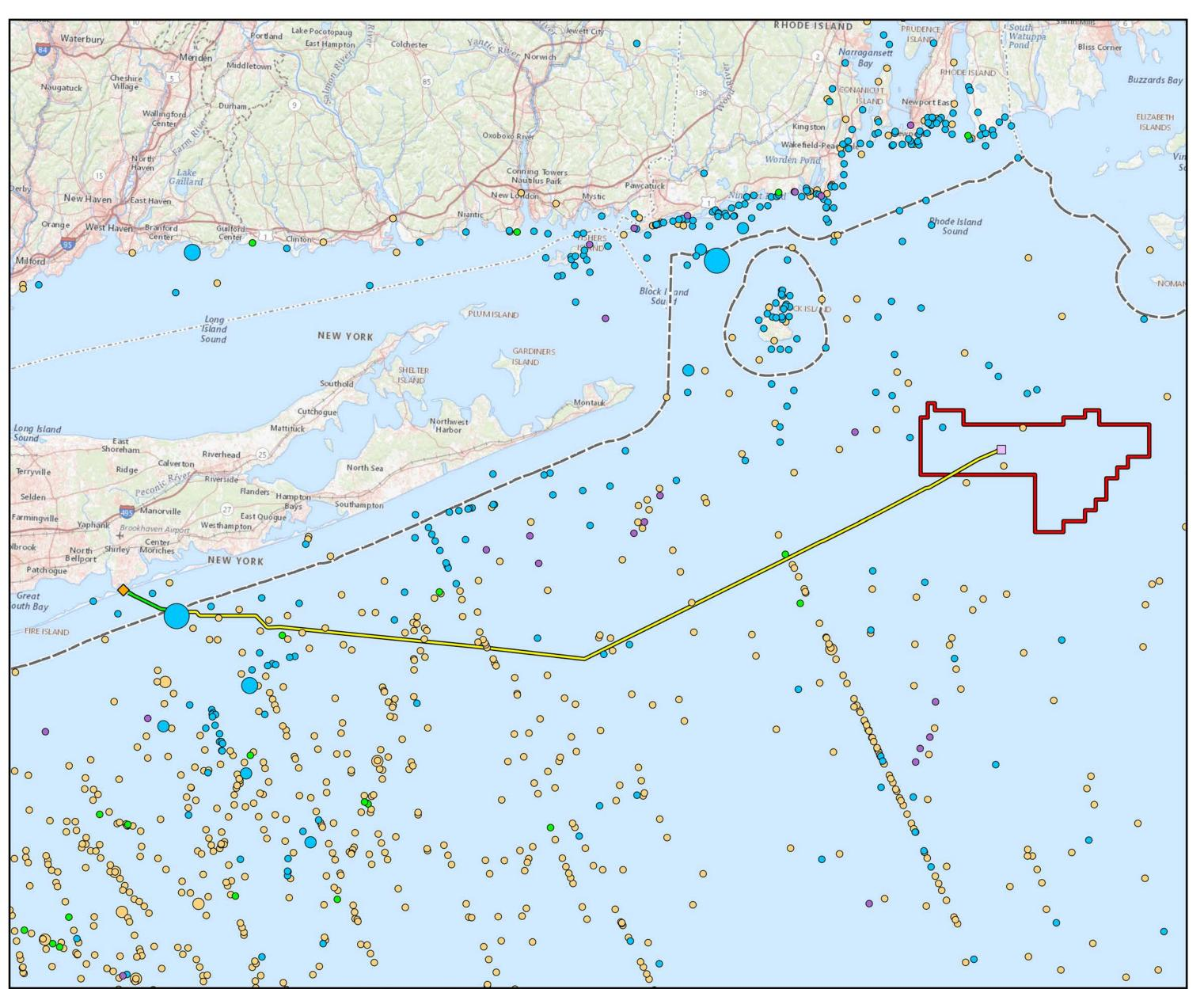


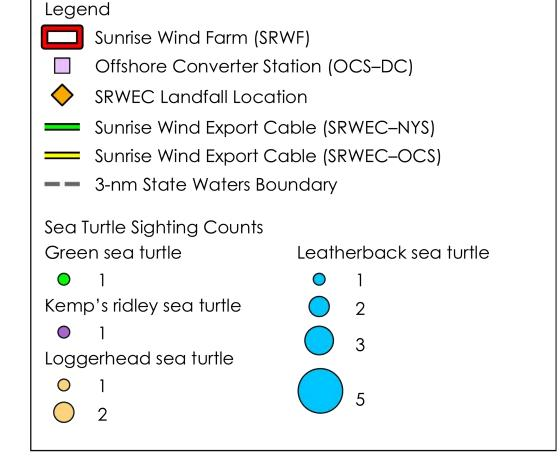
#### Sources

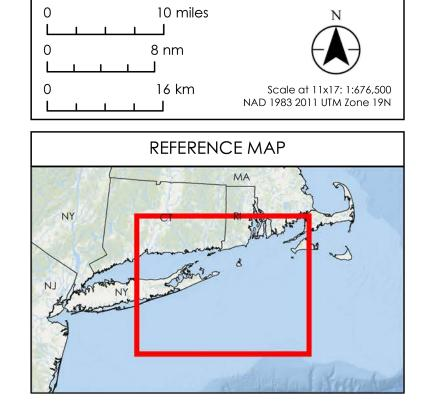
1. Pinniped data extracted on 7/22/2020 from the Ocean Biodiversity Information System Spatial Ecological Analysis of Megavertebrate (OBIS-SEAMAP).

2. Base map: USGS The National Map

## Sea Turtles Sightings Data 1963 – 2019







### Sources

1. Sea turtle data extracted on 7/22/2020 from the Ocean Biodiversity Information System Spatial Ecological Analysis of Megavertebrate (OBIS-SEAMAP).

2. Base map: USGS The National Map