
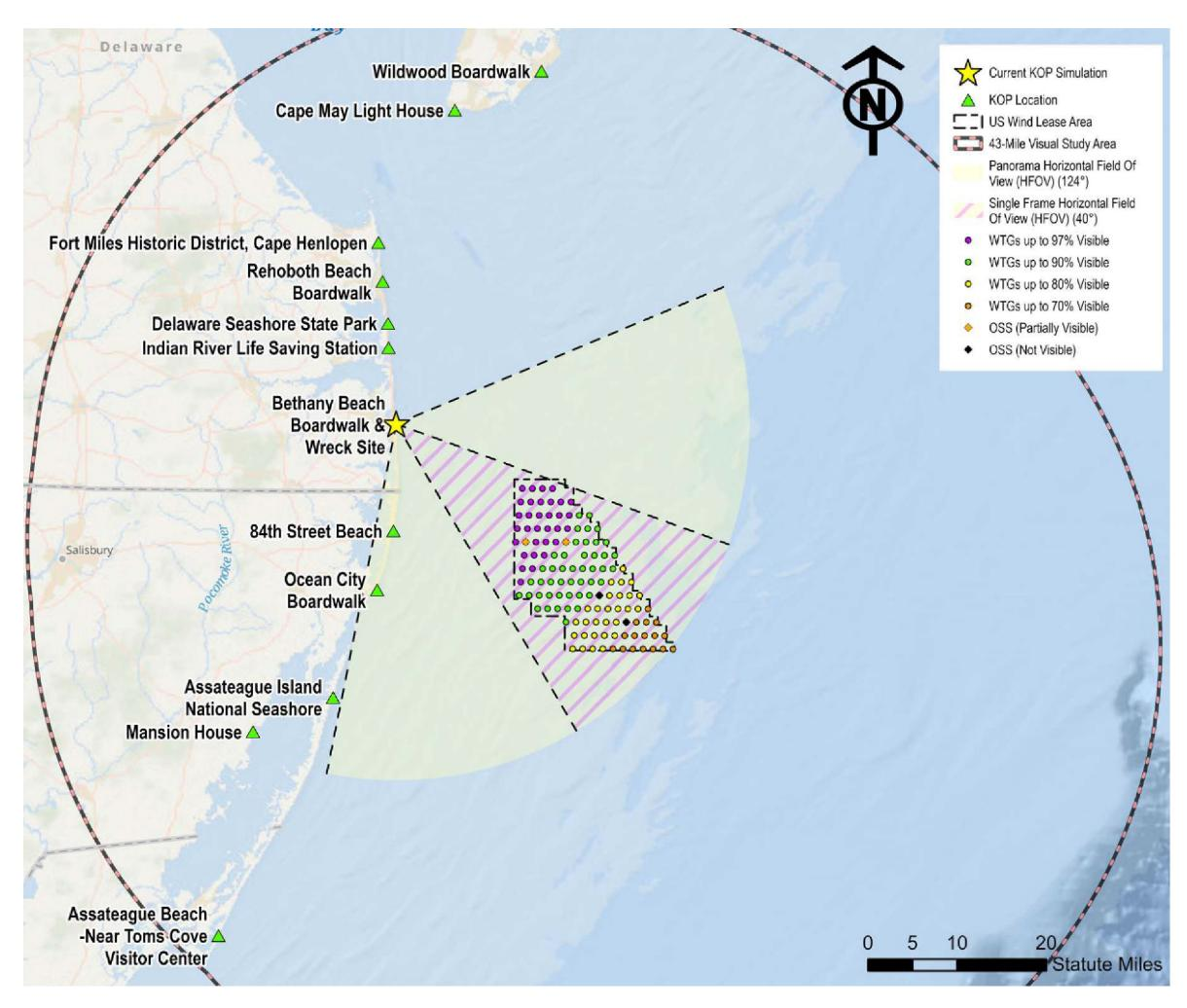
MARYLAND OFFSHORE WIND PROJECT

Visual Simulations of the Proposed Action from KOP 15: Bethany Beach, Delaware

Bethany Beach, Delaware Single Frame Simulation, Morning (9:20 am) and Mid-Day (12:23 pm) Distance to Nearest Turbine: 12.4 Statute Miles







To view video simulations, please visit:

https://www.boem.gov/renewable-energy/state-activities/maryland-offshorewind and select the "Visual Impact Assessment" tab.





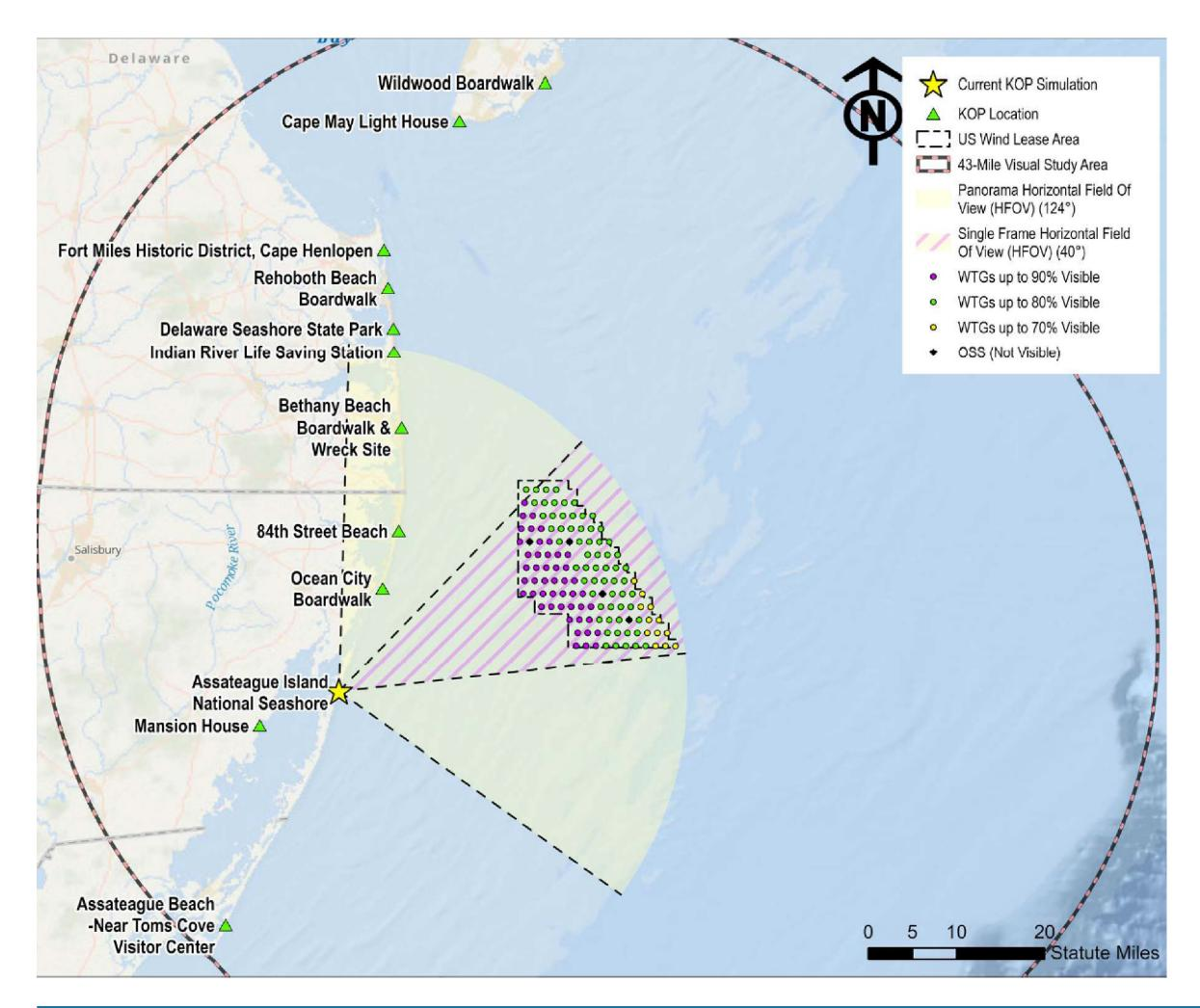
MARYLAND OFFSHORE WIND PROJECT

Visual Simulations of the Proposed Action from KOP 3: Assateague Island National Seashore, Maryland

Assateague Seashore, Maryland Single Frame Simulation, Mid-Day (2:52PM) and Late Afternoon (5:00pm) Distance to Nearest Turbine: 16.4 Statute Miles







To view video simulations, please visit:

https://www.boem.gov/renewable-energy/state-activities/maryland-offshorewind and select the "Visual Impact Assessment" tab.



