

Appendix II-E1

Habitat Suitability Assessment Report – Cardiff and O&M Facility Study Areas

Habitat Suitability Assessment Report

Atlantic Shores Offshore Wind – Cardiff and O&M Facility Study Areas

City of Atlantic City, City of Pleasantville and Egg Harbor Township, Atlantic County, New Jersey

Prepared for:



Atlantic Shores Offshore Wind, LLC Dock 72 Brooklyn, NY 11205

Prepared by:



Environmental Design & Research, D.P.C. 217 Montgomery Street, Suite 1100 Syracuse, New York 13202 www.edrdpc.com

January 2021

Revised: December 2021, August 2022, March 2023, and December 2023

TABLE OF CONTENTS

1.0	INTRODUCTION	1
1.1	Regulatory Framework	2
1.2	Purpose	3
2.0	AGENCY CONSULTATION AND PUBLIC RECORDS REVIEW	3
2.1	USFWS Information for Planning and Consultation	3
2.2	NJDEP Landscape Project and NJDEP Natural Heritage Program	8
2.3	Descriptions of Habitat Types Mapped within the Cardiff Study Area	13
2.4	Descriptions of Habitat Types Mapped within the O&M Facility Study Area	16
3.0	FIELD INVESTIGATIONS	17
3.1	Vernal Pool Methodology	17
3.2	Habitat Suitability Assessment Methodology	17
4.0	RESULTS	18
4.1	Habitat Types within Study Areas	18
4.2	Vernal Pool Survey Results	20
4.3	Observed Habitat Suitability for Federal and State-Listed Species	20
4.4	Habitat Suitability for Migratory and Resident Wildlife Species	
5.0	CONCLUSIONS	24
6.0	References	25
	LIST OF EXHIBITS	
Exhibit	t 1: Cardiff Study Area Location (not drawn to scale)	2
	LIST OF TABLES	
Table	1. Results of IPaC Review – Endangered Species Act Species	4
Table	2. Results of IPaC Review – Migratory Bird Species	7
Table	3. Results of NJDEP Landscape Project (Atlantic Coastal, Piedmont Plains and Pinelands) and N	IHP9
Table 4	4. Federal- and State-Listed Species – Critical Habitat Assessment Summary	20
	LIST OF APPENDICES	
Apper	ndix A. Figures	
Fig	gure 1. USGS Project Location Map	
Fiç	gure 2. Landscape Project Mapping	
Fiç	gure 3. Land Use/Land Cover	
Apper	ndix B. USFWS IPaC, NHP Consultation Results, and NJDEP Landscape Project Records	
Apper	ndix C. Photo Documentation	

Appendix D. American Chaffseed Habitat Survey Memorandum

Appendix E. Swamp Pink Habitat Survey Memorandum

Appendix F. Habitat Assessment Mapping

ACRONYM LIST

ACE Atlantic City Electric

ASS Active Season Sighting

Atlantic Shores Atlantic Shores Offshore Wind, LLC

BS Breeding Sighting

DFW Division of Fish & Wildlife

E Endangered

EDR Environmental Design & Research, Landscape Architecture, Engineering &

Environmental Services, D.P.C.

ESA Endangered Species Act

F Foraging

IPaC Information for Planning and Consultation

N Nest

NBS Non-Breeding Sighting

NC Nesting Colony

NJDEP New Jersey Depart of Environmental Protection

NJDOT New Jersey Department of Transportation

NOAA National Oceanic and Atmospheric Administration

OH Occupied Habitat

POI Point of Interconnection
PT Proposed Threatened

ROW Right-of-Way

SP Special Concern

T Threatened UN Urban Nest

USFWS United States Fish & Wildlife

1.0 INTRODUCTION

Atlantic Shores Offshore Wind, LLC (Atlantic Shores) is a 50/50 joint venture between EDF-RE Offshore Development, LLC (a wholly owned subsidiary of EDF Renewables, Inc. [EDF Renewables]) and Shell New Energies US LLC (Shell). Atlantic Shores is developing a Construction and Operations Plan for submittal to the Bureau of Ocean Energy Management for two offshore wind energy generation projects within the southern portion of Lease Area OCS-A 0499 (the Lease Area) off the coast of New Jersey with onshore interconnections in two areas of New Jersey.

Environmental Design & Research, Landscape Architecture, Engineering & Environmental Services, D.P.C. (EDR), was contracted by Atlantic Shores to conduct a wildlife habitat suitability assessment (including habitat for federal and state threatened & endangered species) associated with the onshore infrastructure necessary to support the Projects' interconnection to the existing Cardiff Substation located in Egg Harbor Township, Atlantic County, New Jersey. The wildlife habitat suitability assessment study area (herein referred to as the Cardiff Study Area) includes the proposed onshore interconnection route rights-of-way (ROWs) from the proposed Atlantic Landfall in the City of Atlantic City, Atlantic County, New Jersey; the proposed onshore substation and/or converter station site options located in Egg Harbor Township, New Jersey; and the Cardiff point of interconnection (POI). In addition, this report also includes the results of the wildlife habitat suitability assessment associated with Atlantic Shores' proposed Operations and Maintenance (O&M) Facility site (referred to herein as the O&M Facility Study Area) also located in Atlantic City, New Jersey. Collectively the Cardiff and O&M Facility Study Areas are referred to as the Study Areas.

General land use within the Cardiff Study Area consists of transportation (New Jersey Department of Transportation [NJDOT], Atlantic County, and municipal roadways), public utilities such as Atlantic City Electric (ACE) power line ROWs, railroads, commercial services, and industrial/residential development. Land use within the O&M Facility Study Area consists of vacant urban lots, paved streets, and bulkheaded/developed waterfront on the Atlantic City Harbor.

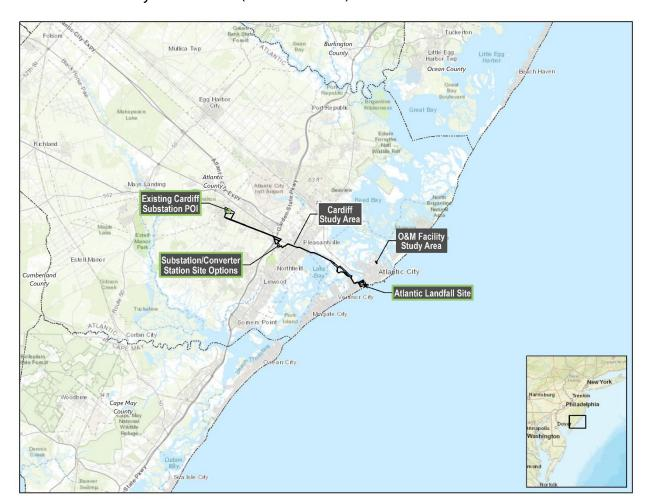


Exhibit 1: Cardiff Study Area Location (not drawn to scale)

1.1 Regulatory Framework

The Endangered Species Act (ESA) was passed in 1973, with the purpose of protecting and recovering imperiled species and the ecosystems upon which they depend. The U.S. Fish and Wildlife Service (USFWS) and the National Oceanic and Atmospheric (NOAA) Fisheries administer the ESA. The USFWS has primary responsibility over terrestrial and freshwater organisms and the NOAA Fisheries oversees marine wildlife such as whales and anadromous fishes. The ESA allows a species to be listed as endangered or threatened and includes subspecies, varieties, and/or distinct population segments. An "endangered" species is in danger of extinction throughout a significant portion or all of its range. A "threatened" species is marked as likely to become endangered in the foreseeable future (USFWS 2020a).

The Migratory Bird Treaty Act was passed in 1918 and prohibits the take, including killing, capturing, selling, trading, and transporting of protected migratory bird species without prior authorization by the USFWS. A migratory bird species is included on the list if it meets one or more of the following criteria (USFWS 2020d):

- 1. It occurs in the United States or U.S. territories as the result of natural biological or ecological processes and is currently, or was previously listed as, a species or part of a family, protected by one of the four international treaties or their amendments.
- 2. Revised taxonomy results in it being newly split from a species that was previously on the list, and the new species occurs in the United States or U.S. territories as the result of natural biological or ecological processes.
- 3. New evidence exists for its natural occurrence in the United States or U.S. territories resulting from natural distributional changes and the species occurs in a protected family.

New Jersey's assumption of the Clean Water Act's regulatory authority allows the USFWS to play a more formal role in the review of permit applications requested under the New Jersey Wetlands Protection Act (State of New Jersey 2019). The USFWS is authorized through the federal ESA to regulate activities that may result in the "take" of federal-listed threatened or endangered species. Together, the New Jersey Department of Environmental Protection (NJDEP) Division of Fish & Wildlife (DFW) and USFWS develop guidance on how to minimize or mitigate impacts when a project is regulated under the Waterfront Development Act, the Coastal Area Facility Review Act, or the Flood Hazard Protection Act and have the potential to adversely affect any federally listed species (State of New Jersey 20192019). In addition, the New Jersey Endangered and Nongame Species Conservation Act of 1973 (N.J.S.A. 23:2A et. seq.) details a list of wildlife species determined by the state as threatened and endangered protecting designated species from impacts such as harassing, hunting, capturing, killing, or attempting to kill.

1.2 Purpose

The purpose of this report is to provide a summary of the type of habitat observed within the Cardiff and O&M Facility Study Areas and provide an assessment of the suitability of the habitat to support wildlife species, particularly threatened & endangered species.

2.0 AGENCY CONSULTATION AND PUBLIC RECORDS REVIEW

EDR consulted the USFWS Information for Planning and Consultation (IPaC) online system to determine the documented presence of threatened & endangered species protected by Section 7 of the ESA under their jurisdiction. EDR also used NJDEP's Pinelands and Atlantic Coastal Landscape Project data to determine the documented occurrence of state (and federal) listed species and their general locations. Further, EDR requested information regarding state threatened and endangered species and habitats through the NJDEP Natural Heritage Program (NHP) to confirm the results of the Landscape Project review. The results of the IPaC, NJDEP Landscape Project review, and NHP database searches are provided in Appendix B and are summarized in Subsections 2.1, and 2.2 respectively. Typical habitat descriptions mapped within the Cardiff Study Area are provide in Subsection 2.3.

2.1 USFWS Information for Planning and Consultation

The USFWS IPaC identified 10 species within the Cardiff Study Area and/or O&M Facility Study Area that ranged from "Candidate" to "Endangered" status. The species identified included: two mammals—the northern long-eared bat (*Myotis septentrionalis*) and the tricolored bat (Perimyotis subflavus); three birds—

eastern black rail (*Laterallus jamaicensis* ssp. *jamaicensis*), piping plover (*Charadrius melodus*), and the red knot (*Calidris canutus rufa*); one insect—the monarch butterfly (*Danaus plexippus*); and four plants—American chaffseed (*Schwalbea americana*), Knieskern's beaked-rush (*Rhynchospora knieskernii*), seabeach amaranth (*Amaranthus pumilus*), and swamp pink (*Helonias bullata*). No critical habitat for these species was designated within the Study Areas. Typical habitat for each species is summarized in Table 1. The USFWS identified potential habitat for American chaffseed and swamp pink within and adjacent to the Cardiff Study Area. Field investigations were conducted within these areas to evaluate the suitability of the habitat to support American chaffseed and swamp pink habitat. Summary memorandums were prepared describing the species, typical habitat, onsite observations and a determination of habitat suitability and presented in Appendix D and Appendix E, respectively.

Table 1. Results of IPaC Review - Endangered Species Act Species

Species	Common Name	Status ¹	Typical Habitat	Mapped Habitat in Cardiff Study Area
Myotis septentrionalis	Northern Long- eared Bat	E	Summer Habitat: roost underneath bark, in cavities or in crevices of both live and dead trees. May also roost in caves and mines. Winter: hibernate in caves and mines with large passages, large entrances, constant temperature and high humidity. Feeding: understory of forested hillsides and ridges (USFWS 2020b).	No
Perimyotis subflavus	Tricolored Bat	PE	Foraging: most foraging occurs in mature stands of trees or buffer zones along perennial streams. Generally riparian areas are ideal for foraging. Maternity/Summer Roost: mainly in dead or live tree foliage. Rock crevices, caves and mines are also used for resting places. Maternity roots can also be found in man-made structures such as buildings and bridges. Hibernation: caves, mines or cave-like tunnels. (NatureServe 2023).	No
Laterallus jamaicensis ssp. jamaicensis	Eastern Black Rail	Т	Breeding Habitat: tidal or non-tidal marsh that can range in salinity from salt to brackish to fresh water. Typically found in salt and brackish marshes with dense vegetation. Can also be found in upland areas directly adjacent to marshes.	No

Species	Common Name	Status ¹	Typical Habitat	Mapped Habitat in Cardiff Study Area
			Migratory Habitat : wet prairies, wet meadows, and hay fields (USFWS 2020).	
Charadrius melodus	Piping Plover	Т	Breeding and Nesting Habitat: beaches; nest sites are simple depressions or scrapes in the sand about 6 to 8 cm in diameter. Arrive from March-May and migrate as late as mid-August to southern wintering habitat (NatureServe 2020b).	No
Calidris canutus rufa	Red Knot	Т	Migratory Habitat: stopover areas, generally along the coast, that have an abundance of food; such as small crabs, mussels, snails, crustaceans, marine worms, and horseshoe crab eggs. Migration is timed to coincide with the spawning season of horseshoe crabs (USFWS 2019).	No
Donaus plexippus	Monarch Butterfly	С	Breeding Habitat: eggs are layed on the obligate milkweed host plant, after larvae emerge, they feed on the milkweed plants before pupating into a chrysalis. Butterflies emerge and the process is repeated until adults migrate to warmer areas to overwinter (USFWS 2022).	No
Schwalbea americana	American Chaffseed	E	Habitat: sandy (sandy peat or sandy loam), acidic, seasonally moist to dry soils. It is generally found in habitats described as open, moist pine flatwoods, fire-maintained savannas, ecotonal areas between peaty wetlands and xeric sandy soils, and other open grass-sedge systems (Buchanan and Finnegan 2010).	No

Species	Common Name	Status ¹	Typical Habitat	Mapped Habitat in Cardiff Study Area
Rhynchospora knieskernii	Knieskern's Beaked-rush	Т	Habitat: endemic to 5 counties in the NJ Pine Barrens. Restricted to early successional habitats in pitch pine lowland forests within pine barrens. Prefers a substrate that is nutrient poor, highly acidic, fine grained mineral soils and can frequently be found over clay deposits and sometimes found on bog iron deposits. Prefers areas with a fluctuating water level, bare or sparsely vegetated areas that remain open due to disturbances either natural or human-caused (NatureServe 2020m).	No
Amaranthus pumilus	Seabeach Amaranth	Т	Habitat: occurs on barrier islands, usually on coastal over-wash flats at the accreting ends of the islands and lower foredunes and on ocean beaches above mean high tide. Prefers areas that are not well vegetated (NatureServe 2020).	No
Helonias bullata	Swamp Pink	Т	Habitat: swampy forested wetlands bordering meandering streams; headwater wetlands; sphagnous hummocky, dense, Atlantic white cedar swamps; blue ridge swamps; meadows; bogs and spring seepage areas. In conjunction with these areas the species also requires a permanently saturated, but not inundated, by floodwaters. There must be a water table near the surface that fluctuates slightly during spring and summer months. Prefers areas with 20-100% canopy cover (USFWS 2020c).	No

^{1:} Federal Conservation Status: C = Candidate, T = Threatened, E = Endangered, PT = Proposed Threatened

The IPaC review also includes a list of migratory bird species that are protected under one or more of the following:

- The Migratory Bird Treaty Act of 1918
- The Bald and Golden Eagle Protection Act of 1940

• 50 Code of Federal Regulations Sec. 10.12 and 16 United States Code Sec 668(a)

Activities that will impact migratory birds, eagles or their critical habitats should follow the applicable regulations and consider applying conservation measures according to the USFWS guidance. Table 2 summarizes migratory bird and eagle species that have mapped habitat within or proximate to the Study Areas.

Table 2. Results of IPaC Review - Migratory Bird Species

Species	Common Name	Status	Breeding Season
Haematopus palliatus	American Oystercatcher	Bird of Conservation Concern (BCC)	Apr 15 to Aug 31
Haliaeetus leucocephalus	Bald Eagle	Not a BCC	Oct 15 to Aug 31
Melanitta nigra	Black Scoter	Not a BCC	Breeds elsewhere
Rynchops niger	Black Skimmer	BCC	May 20 to Sep 15
Coccyzus erythropthalmus	Black-billed Cuckoo	ВСС	May 15 to Oct 10
Vermivora pinus	Blue-winged Warbler	BCC	May 1 to June 30
Dolichonyx oryzivorus	Bobolink	ВСС	May 20 to Jul 31
Pelecanus occidentalis	Brown Pelican	Not a BCC	Jan 15 to Sep 30
Cardellina canadensis	Canada Warbler	BCC	May 20 to Aug 10
Dendroica cerulea	Cerulean Warbler	BCC	Apr 29 to Jul 20
Chaetura pelagica	Chimney Swift	BCC	Mar 15 to Aug 25
Somateria mollissima	Common Eider	Not a BCC	Jun 1 to Sep 30
Gavia immer	Common Loon	Not a BCC	Apr 15 to Oct 31
Phalacrocorax auritus	Double-crested Cormorant	Not a BCC	Apr 20 to Aug 31
Alle alle	Dovekie	Not a BCC	Breeds elsewhere
Antrostomus vociferus	Eastern Whip-poor-will	BCC	May 1 to Aug 20
Aquila chrysaetos	Golden Eagle	Not a BCC	Breeds elsewhere
Puffinus gravis	Great Shearwater	Not a BCC	Breeds elsewhere
Gelochelidon nilotica	Gull-billed Tern	BCC	May 1 to Jul 31
Limosa haemastica	Hudsonian Godwit	BCC	Breeds elsewhere
Oporornis formosus	Kentucky Warbler	BCC	Apr 20 to Aug 20
Rallus elegans	King Rail	BCC	May 1 to Sep 5
Tringa flavipes	Lesser Yellowlegs	BCC	Breeds elsewhere
Asio otus	Long-eared Owl	BCC	Mar 1 to Jul 15
Clangula hyemalis	Long-tailed Duck	Not a BCC	Breeds elsewhere
Dendroica discolor	Prairie Warbler	BCC	May 1 to Jul 31
Protonotaria citrea	Prothonotary Warbler	BCC	Apr 1 to Jul 31
Calidris maritima	Purple Sandpiper	BCC	Breeds elsewhere
Alca torda	Razorbill	Not a BCC	Jun 15 to Sep 10
Phalaropus fulicarius	Red Phalarope	Not a BCC	Breeds elsewhere

Species	Common Name	Status	Breeding Season
Mergus serrator	Red-breasted Merganser	Not a BCC	Breeds elsewhere
Melanerpes erythrocephalus	Red-headed Woodpecker	ВСС	May 10 to Sep 10
Phalaropus lobatus	Red-necked Phalarope	Not a BCC	Breeds elsewhere
Gavia stellata	Red-throated Loon	BCC	Breeds elsewhere
Larus delawarensis	Ring-billed Gull	Not a BCC	Breeds elsewhere
Thalasseus maximus	Royal Tern	Not a BCC	Apr 15 to Aug 31
Arenaria interpres morinella	Ruddy Turnstone	ВСС	Breeds elsewhere
Euphagus carolinus	Rusty Blackbird	BCC	Breeds elsewhere
Limnodromus griseus	Short-billed Dowitcher	BCC	Breeds elsewhere
Melanitta perspicillata	Surf Scoter	Not a BCC	Breeds elsewhere
Melanitta fusca	White-winged Scoter	Not a BCC	Breeds elsewhere
Tringa semipalmata	Willet	BCC	Apr 20 to Aug 5
Hylocichla mustelina	Wood Thrush	BCC	May 10 to Aug 31

2.2 NJDEP Landscape Project and NJDEP Natural Heritage Program

The New Jersey Landscape Project was developed to guide strategic wildlife habitat conservation. It is an ecosystem-level approach with the goal of long-term protection for imperiled species and their important habitats within New Jersey (NJDFW 2018). Habitat is ranked 1 through 5 based on the Landscape Project criteria:

- Rank 1 Habitat Specific Requirements
- Rank 2 Special Concern
- Rank 3 State Threatened
- Rank 4 State Endangered
- Rank 5 Federal Listed

Records of federally listed species occur within some Rank 4 and Rank 5 sections. For specific ESA species documented within the Cardiff Study Area, a request for information from the USFWS would initially be required through the IPaC online tool (Section 2.1). However, many federal-listed species are also statelisted species. The review of the NJ Landscape Project is a publicly available database that provides specific species of NJ Conservation focus that have been documented within specific, mapped habitats. The Natural Heritage Database is a continuously updated inventory of rare plants and animal species and representative ecological communities in New Jersey. It is the state's most comprehensive, centralized source of information on rare plants, animals, and natural communities. (NJDEP 2020). A consultation request was submitted to NJDEP NHP to provide information on the presence of threatened and endangered species within the Cardiff Study Area.

The review of the NJ Landscape Project and the NHP response provided a species list of NJ Conservation focus that have been documented within mapped habitats. Species that are documented within and/or proximate to the Study Areas are listed in Table 3 and the NHP response is presented in Appendix B.

Table 3. Results of NJDEP Landscape Project (Atlantic Coastal, Piedmont Plains and Pinelands) and NHP

Species	Common Name	NJ State Conservation Status ¹	Typical Habitat	Habitat Type Mapped in Cardiff Study Area ²
Haliaeetus leucocephalus	Bald Eagle	General: usually found in areas close to open water. Nesting: area that is safe from human disturbance, usually in a tree (CWF 2020).		F
Strix varia	Barred Owl	Т	T General: Dense woodland and forests, swamps, wooded river valleys, frequently in areas bordering streams, marshes and meadows. Also commonly found in upland areas. Preference is given to areas large mature forests with trees that provide suitable nesting cavities and that contain an open understory (NatureServe 2020o).	
Nycticorax nycticorax	Black- Crowned Night- Heron	Т	Feeding: along the edges of ponds or creeks and in marshes. Nesting and Roosting: Forests, scrub/shrub, marshes and ponds that provide cover. Open areas are avoided. Tend to nest in similar areas along with other species in areas with low vegetation (CWF 2020a).	F
Rynchops niger	Black Skimmer	E	Nesting: from Sandy Hook to Cape May along the Atlantic Coast. Nest in open sandy beaches, inlets, and offshore islands with sparse vegetation. May also nest on wrack mats on marsh islands. Foraging: shallow water tidal creeks, inlets and ponds. Coastal and estuarine habitats are used throughout the year (CWF 2020b).	F
Hydroprogne caspia	Caspian Tern	SC	Nesting: salt marshes, coastal estuaries with a preference for open, flat and sparsely vegetated areas. May nest on sand, pebbly shores or marshy soil. Winter: beaches, impoundments, isolated spits, and managed wetlands (CWF 2020c).	F

Species	Common Name	NJ State Conservation Status ¹	Typical Habitat	Habitat Type Mapped in Cardiff Study Area ²
Bubulcus ibis	Cattle Egret	Т	General: Only occur in New Jersey in the summer months. Preferred habitat consists of wet agricultural land and marshy areas. Nesting: nest in colonies often with other species starting in March to mid-April. The season usually ends by mid-September (CWF 2012).	F
Sterna hirundo	hirundo Common Tern Common Tern Common Tern SC SC SC Westing: in colonies on bar barrier beaches, promontor the mainland, salt marshes occasionally freshwater ma substrates of sand, shell, co with sparse vegetation. Wil nest in artificial substrate if are not available. Staging (rest and feed): inlareas on undisturbed beach		Nesting: in colonies on barrier islands, barrier beaches, promontories attached to the mainland, salt marshes and occasionally freshwater marshes on substrates of sand, shell, cobble or gravel with sparse vegetation. Will occasionally nest in artificial substrate if natural ones are not available. Staging (rest and feed): inlets and offshore areas on undisturbed beaches and sand flats near tidal inlets (CWF 2020d).	F
Plegadis falcinellus	Glossy Ibis	SC	Nesting: in colonies with other species on the ground of marshes or in small trees and bushes near water. General: found in marshes, swamps, lagoons, pond margins, lakes, flooded pastures and in fresh, brackish or salt water (NatureServe 2020l).	F
Ardea herodias	Ardea Great Blue herodias Heron SC No.		General: freshwater and brackish marshes, lake edges, rivers, bays, lagoons, ocean beaches, fields and meadows. Nesting: high in trees in swamps and forested areas. Occasionally on bushes or the ground. Generally located close to foraging habitats (NatureServe 2020a).	F
Gelochelidon nilotica	Gull-Billed Tern	SC	General: coastlines, salt marshes, estuaries, plowed fields, and occasionally along rivers, lakes, and in freshwater marshes. Breeding: sandy barrier islands, beaches and sandy shores of saline marshes and dredge spoil islands. (NatureServe 2020h).	F, NC
Sternula antillarum	Least Tern	E	Breeding: seacoasts, beaches, bays, estuaries, lakes and rivers. Nests in shallow depression on level ground in sparsely vegetated areas on sandy/gravelly beaches and banks of rivers or lakes. Will habitat artificial areas similar to the natural ones	F

Species	Common Name	NJ State Conservation Status ¹	Typical Habitat	Habitat Type Mapped in Cardiff Study Area ²
			like dredge spoil areas and flat rooftops covered with gravel. Nests are generally found in areas above the high tide mark on beaches (NatureServe 2020n).	
Egretta caerulea	Little Blue Heron	SC	General: marshes, ponds, lakes, meadows, mudflats, streams, and other bodies of calm shallow water. Prefers freshwater areas. Nesting: above the ground or water in trees and shrubs. (NatureServe 2020d).	F
Myotis septentrionalis	Northern Myotis	E	Summer Habitat: roost underneath bark, in cavities or in crevices of both live and dead trees. May also roost in caves and mines. Winter: hibernate in caves and mines with large passages, large entrances, constant temperature and high humidity Feeding: understory of forested hillsides and ridges (USFWS 2020b).	ASS
Pandion haliaetus	Osprey	Т	General: primarily located along rivers, lakes, reservoirs and seacoasts. Typically build nests consisting of sticks on living or dead trees and will also utilize man-made structures such as utility poles. Nests are usually located near or above water (NatureServe 2020k).	F, N
Falco peregrinus	Peregrine Falcon	E	General: various open situations especially where there are suitable nesting cliffs. When not breeding occurs in areas where prey concentrate (farmlands, marshes, lakeshores, river mouths, tidal flats, dunes and beaches, cities). Nesting: often on a ledge or hole on a face of a rocky cliff or crag. River banks, open bogs, large stick nests of other species, tree hollows, and man-made structures. Ideal locations include undisturbed areas with a wide view, near water and close to plentiful prey. Man-made sites include tall buildings, bridges, rock quarries and raised platforms (NatureServe 2020g).	UN
Dryophytes andersonii	Pine Barrens Treefrog	E	General Habitat: specialized acidic habitat such as pitch pine lowlands and Atlantic	OH, BS

Species	Common Name	NJ State Conservation Status ¹	Typical Habitat	Habitat Type Mapped in Cardiff Study Area ²
			white cedar swamps that are covered in dense mats of sphagnum moss. Breeding : temporary woodland ponds, white cedar bogs, and seepage areas along tributaries to major rivers and streams. Preference for water that has sphagnum moss, sedges, grasses or other aquatic plants within densely forested/shrubby areas.	
Egretta thula	Snowy Egret	SC	General: Marshes, lakes, ponds, and shallow coastal habitats. Nesting: trees or shrubs over water or ground. Will occasionally nest on the ground or in marsh vegetation (NatureServe 2020e).	F
Clemmys guttata	Spotted Turtle	SC	General: unpolluted, shallow bodies of water that have a soft bottom and aquatic vegetation. Small marshes, marshy pasture, bogs, fens, woodland streams, swamps, small ponds, vernal pools, and lake margins. Can occur in brackish tidal streams. Favorable areas are ponds surrounded by generally undisturbed meadow or undergrowth. Will move seasonally among different wetland types and spend significant amounts of time on land during summer. Hibernation: muddy bottoms of waterways or bogs in communal hibernacula. With water depths ranging from 22 to 37 inches with a slow but steady flow of water. Can also occur where there is a water flow through densely vegetated wetlands with a deep and soft mucky substrate. Nesting: well-drained soils or marshy pastures with grass of sedge tussock or mossy hummocks, in open areas at the edge of thick vegetation or similar areas that are exposed to sun. Favorable nesting sites are in sandy, sparsely vegetated strips and washouts along agricultural fields (NatureServe 2020c).	ОН

Species	Common Name	NJ State Conservation Status ¹	Typical Habitat	Habitat Type Mapped in Cardiff Study Area ²
Egretta tricolor	Tricolored Heron	SC	General: Marshes, ponds, rivers, islands and found in salt and freshwater habitats. Nesting: usually near salt water in thickets of tidal marshes and rushes of freshwater marshes (NatureServe 2020f).	F
Helmitheros vermivorum	Worm- Eating Warbler	SC	Breeding: Well-drained upland deciduous forests with understory patches of shrubs, drier portions of stream swamps with an understory of mountain laurel, deciduous woods near streams, heavily associated with hillsides. Nests on the ground against roots or stems of shrubs or saplings in a small cavity. Nests can also be found against rock outcrops. Non-Breeding: various forests, woodlands, scrub and thicket habitats. In winter it lives in undergrowth and subcanopy layers of forests (NatureServe 2020i).	BS
Nyctanassa violacea	Yellow- Crowned Night- Heron	Т	General: marshes, swamps, lakes, mainly coastal habitats. Nesting: Trees in wooded areas near water, occasionally in shrubs or on the ground NatureServe 2020j).	F, NC

^{1:} NJ State Conservation Status: SP = Special Concern, T = Threatened, E = Endangered

2.3 Descriptions of Habitat Types Mapped within the Cardiff Study Area

The Cardiff Study Area ranges from shallow, flat shorelines to dunes, to the east to open water back bay tidal marshes, to deciduous and mixed forests along the onshore interconnection cable corridors and substations. This section describes the common characteristics of coastal terrestrial habitats that occur within and directly adjacent to the Cardiff Study Area.

• Deciduous and Mixed Forest/Scrub Shrub/Herbaceous Field: Deciduous and mixed forests are the dominant habitat type in this region of New Jersey. Forested land is relatively young (two-thirds is less than 60 years old) and encompasses approximately 45% of the State of New Jersey (2.1 million acres); however, these areas are not distributed evenly across all counties. The average forest patch size in Atlantic County is approximately 53 acres (USDA 2004). The most common cover type of forest in the state is an Oak/Hickory forest which consists of common species such as white oak (Quercus alba), northern red oak (Quercus rubra), hickory (Carya sp.), white ash (Fraxinus)

^{2:} Habitat Type Mapped in Cardiff Study Area: ASS = Active Season Sighting, BS = Breeding Sighting, F = Foraging, N = Nest, NC = Nesting Colony, NBS = Non-Breeding Sighting, OH = Occupied Habitat, UN = Urban Nest (Atlantic City)

americana), yellow poplar (Liriodendron tulipifera), and red maple (Acer rubrum). The shrub understory is also characteristic for the region and includes species such as huckleberry (Gaylussacia sp.), blueberry (Vaccinium sp.), sweet pepperbush (Clethra alnifolia), and sheep laurel (Kalmia angustifolia). Some wildlife species that prefer younger deciduous forests include the American goldfinch (Carduelis tristis), cedar waxwing (Bombycilla cedrorum), and eastern cottontail (USDA 2004). More mature forests are more likely to house black bears (Ursus americanus), porcupines (Erethizon dorsatum), and pileated woodpeckers (Dryocopus pileatus).

- o Freshwater rivers and other waterbodies are also part of the deciduous forest patches that provide habitat for fish and freshwater wetlands. Some common species of fish that are found throughout freshwater, perennial streams include large/smallmouth bass (*Micropterus salmoides/Micropterus dolomieu*), northern pike (*Esoc lucius*), yellow perch (*Perca flavescens*), and carp (*Cyprinus carpio*) among many others.
- Typical scrub-shrub/herbaceous fields in New Jersey occur along, and are generally associated with, active fallow or abandoned agricultural practices. This habitat provides suitable habitat to grassland bird species and a diversity of herbaceous and woody shrub vegetation; however, these habitats are not suitable for many wildlife species along the edges, particularly where active human influence is persistent such as highways, railroads and other forms of residential, commercial, and industrial development.
- Pinelands Mixed Forest: The Pinelands is a designated and protected ecoregion in southern New Jersey that consists of approximately 1.1 million acres in portions of Atlantic, Burlington, Camden, Cape May, Cumberland, Gloucester, and Ocean counties. These mixed forest communities contain low to high density stands of pine trees (mostly pitch pine [Pinus rigida]) with ribbons of Atlantic cedar (Chamaecyparis thyoides) and other hardwood trees found in deciduous forests and wetlands (State of New Jersey 2021a). A unique characteristic of the Pinelands ecoregion is the natural conditions that allow for regular and cyclical forest fires to occur. These fires are a necessary component to maintain the characteristic of the Pinelands vegetation. This community is comprised of over 850 species of plants including many rare plants only found within the Pinelands. Rare and unique flora depend on the frequency of fires to maintain the required soil nutrients. The Pinelands also supports 39 species of mammals, 299 birds, 59 reptiles and amphibians, and 91 fish species (State of New Jersey 2021b).
 - The Pinelands reserve is managed by the Pinelands Commission and is defined by three separate zones: protected areas, managed use areas, and zones of cooperation. The only portion of the Cardiff Study Area that occurs within the Pinelands is the onshore facilities of Cardiff within Egg Harbor Township, west of the Garden State Parkway. The Pinelands ecosystem extends beyond the boundaries of the reserve. Forested wetlands characteristic of the Pinelands ecosystem occurs adjacent to the Cardiff Study Area and have been previously discussed under the deciduous/mixed forest habitat type.

- Within the overall Pinelands ecosystem, 43 animal species are known to occur within the Pinelands are listed as threatened or endangered by the New Jersey Division of Fish and Wildlife. Because the location of the onshore facilities is in developed/disturbed areas, very few of these species, or their critical habitat, are documented within the Cardiff Study Area.
- Tidal Marsh/Back-Bay/Coastal River: Tidal salt marshes can be found throughout coastal New Jersey
 and contain numerous plant and animal species, particularly avian and fish species, that have
 adapted to saline conditions and temperature extremes (MTEC 1995). Tidal marsh creeks have tidal
 currents that continuously deposit sediment and nutrients from bays into rivers making the salinity
 change rapidly from salt to brackish water. This deposition of sediment and nutrients also allows
 specially adapted plant species to thrive in these areas.
 - Plant species typical of these back-bays and salt marshes include: Annual salt marsh aster (Aster subulatus), big cordgrass (Spartina cynosuroides), saltmarsh cordgrass (Spartina alterniflora), salt hay (Spartina patens) marsh elder (Iva frutescens), and common reed (Phragmites australis) (MTEC 1995).
 - O Common wildlife species, including fish, that occur within these areas include white perch (Morone americana), striped bass (Morone saxatilis), bluefish (Pomatomus saltatrix), alewife (Alosa pseudoharengus), blueback herring (Alosa aestivalis) diamondback terrapin (Malaclemys terrapin), snapping turtle (Chelydra serpentina), mud turtle (Kinosternon subrubrum), raccoon (Procyon lotor), and muskrat (Ondatra zibethicus). The striped bass, alewife and blueback herring are among a small group of fish that are anadromous, living predominantly in marine or brackish waters but migrate into fresh water in the spring to spawn.
 - o Salt marsh habitats provide nesting and foraging habitat for resident and seasonal avian species. In addition, during the spring and fall migration, many avian species use this habitat as a stopover to rest and feed. Some representative bird species found in these coastal habitats include American Bittern (*Botaurus lentiginosus*), Great Blue Heron (*Ardea herodias*), Snowy Egret (*Egretta thula*), Willet (*Catoptrophourus semipalmatus*), Laughing Gull (*Larus atricilla*), and Seaside Sparrow (*Ammospiza maritima*), among many others. In addition to common bird species found in salt marsh habitats, several federal and statelisted threatened and endangered species utilize these habitats.

Although not within the Cardiff Study Area, dune and beach habitat occur immediately adjacent to the east of the eastern extent of the Cardiff Study Area in Atlantic City, New Jersey:

• Shoreline: The sandy, coastal shoreline consists of dunes made up of the foredune and secondary dunes leading seaward to the beach berm or backshore (the flat, dry section of the beach normally used for recreation above the high tide line), to the foreshore (area that is exposed to constant wave action, intertidal areas between mean low water to the high tide zone) continuing under water to the nearshore area, submerged area below mean water to 29.5 feet (Wootton et al. 2016). These

coastal, terrestrial habitats are subject to constant change due to wave and wind action, currents, and storm activities. The constant change, open environment, lack of freshwater, and sparse vegetation makes this habitat inhospitable to most species except those specifically adapted to these conditions or for species who utilize the area as transients for foraging purposes such as gulls (*Larus* spp.), sand crabs (*Emerita* spp.) and plovers/lapwings (*Charadrius* spp.).

- **Dune.** Westward of the shoreline is the dune habitat. Dunes, much like a typical beach profile, are also constantly changing in response to short- and long-term processes associated with wind and wave action, storms, and seasonal variations. Throughout New Jersey, dune heights reach 8 to 15 feet high and lie above the backshore of the beach (Wootton et al. 2016).
 - o Common wildlife species that inhabit dunes are whitetail deer (*Odocoileus virginianus*), rabbits (*Sylvilagus floridanus*), common terns (*Sterna* spp.), and other ground-nesting shorebirds among many others. These species typically graze, nest or rest amongst the American beachgrass (*Ammophila breviligulata*), seaside goldenrod (*Solidago sempervirens*), and Asiatic sand sedge (*Carex kobomugi*). Although dunes along the coast make up a very narrow stretch of land in NJ, a small number of highly specialized species with adaptations to thrive in such harsh conditions inhabit these areas. Due to their specialized adaptations and the limited available habitat, many are either state or federally listed threatened or endangered species.

2.4 Descriptions of Habitat Types Mapped within the O&M Facility Study Area

The O&M Facility Area is characterized as a vacant urban lot adjacent to the waters of Atlantic City Harbor. There is no natural habitat within the O&M Facility Study Area and only urban adapted avian and mammal species would be expected.

3.0 FIELD INVESTIGATIONS

Field investigations of vernal pools were conducted within the Cardiff Study Area by EDR on April 2, 2020, and habitat assessment studies were conducted on June 22 through June 24, 2020, September 14, 2021, July 11 and 12, 2022, and February 2023. Vernal pool surveys were also conducted during June 2020, September 2021, and August 11, 2022, field surveys for the additional portions of the Cardiff Study Area and O&M Facility Study Area. Since the September 2021 and August 2022 field surveys of the O&M Facility Study Area and project-modifications to the Cardiff Study Area were conducted outside of the survey window for vernal pools, additional vernal pool surveys will be conducted during spring 2023, and supplemental findings will be provided as appropriate. During all field studies, wildlife species observed, including threatened and endangered species, within the Study Areas were noted.

3.1 Vernal Pool Methodology

Vernal pool surveys consisted of systematically investigating the entire Cardiff Study Area. For each potential vernal pool area, data was collected that included photographs, documenting existing conditions within and adjacent to potential vernal pool areas, and collecting geographic location data for vernal pool features (as applicable) using a Global Positioning System [GPS] with reported sub-meter accuracy. Vernal pools were identified based on a variety of biological, hydrological, and physical characteristics including the following:

- Evidence suggesting inundation for at least two consecutive months between March and September
- 2. Hydrological isolation (no permanent inlets or outlets of flowing surface water)
- 3. Observed absence of fish species within the pool
- 4. Presence of standing water
- 5. Sparse or no vegetation growing within the pool
- 6. Water-stained leaves within/adjacent to the pool
- 7. Evidence of moss trim lines/buttressing/watermarks on nearby trees
- 8. Connectivity to adjacent upland forest habitat
- 9. The presence of obligate and/or facultative indicator species within and/or near the pools.

3.2 Habitat Suitability Assessment Methodology

Habitat surveys were performed within the Cardiff Study Area and immediately adjacent areas. The O&M Facility Study was only assessed from publicly accessible areas such as North Maryland Avenue. Visual assessments were conducted to determine the type of habitats observed based on vegetation community types, as well as immediately adjacent areas wherever possible. Wildlife species observed during field investigations, including threatened and endangered species, were GPS located and habitat usage noted.

4.0 RESULTS

This section presents the habitats observed within the Cardiff Study Area and summarizes the results of the vernal pool survey and an assessment of the observed habitats to support regulated wildlife species.

4.1 Habitat Types within Study Areas

Generally, the Cardiff Study Area occurs within established linear development ROWs such as roadways, railroads, transmission line ROWs, and recreational trails. As a result, many of the habitats observed have experienced some level of past and ongoing disturbance, particularly established populations of non-native invasive species. The following habitat types were observed within the Cardiff Study Area:

- Developed/Disturbed Areas. This type of habitat included areas such as roads, recreational trails, railroad corridors, buildings (residential, commercial, or industrial) maintained landscapes, and other areas associated with the built environment.
- Forest Mixed. This habitat type generally occurred inland along the pedestrian bike path/transmission line ROW and was dominated by white oak (*Quercus alba*), pitch pine (*Pinus rigida*), black gum (*Nyssa sylvatica*), red oak (*Quercus rubra*), black oak (*Quercus velutina*), and red maple (*Acer rubrum*) in the canopy. The understory was dominated by pitch pine, spicebush (*Lindera benzoin*), honeysuckle (*Lonicera japonica*), raspberry (*Rubus idaeus*), and eastern red cedar (*Juniperus virginiana*). The herbaceous layer was dominated by grasses, round greenbrier (*Smilax rotundifolia*), Canada goldenrod (*Solidago canadensis*), and spotted knapweed (*Centaurea stoebe*).
- **Shrub Deciduous.** This habitat type generally occurred inland along the pedestrian bike path. The shrub layer was dominated by black oak saplings, wild cherry saplings (*Prunus avium*), as well as shining sumac (*Rhus copallinum*), sassafras saplings (*Sassafras albidum*), and silver maple saplings (*Acer saccharinum*). The understory was dominated by wild grape (*Vitis* sp.), pokeweed (*Phytolacca decandra*), and goldenrod.
- **Shrub-Evergreen**, This habitat type occurred primarily in upland areas adjacent to tidal wetland areas along artificial berms such as the railroad and roadway corridors. The shrub layer was dominated by eastern red cedar and high tide bush (*Iva frutescens*). The herbaceous layer was dominated by common reed (*Phragmites australis*), poison ivy, and goldenrod.
- Herbaceous Field. This habitat type was mainly located in heavily disturbed areas within the ROW. Dominant herbaceous species included grasses, Chinese bush clover (*Lespedeza cuneata*), roundleaf greenbrier, deer tongue (*Dichanthelium clandestinum*), Canada goldenrod, mugwort (*Artemisia vulgaris*), wrinkle-leaf goldenrod (*Solidago rugosa*), spotted knapweed, white clover (*Trifolium repens*), asters (*Symphyotrichum novae*), poison ivy, pokeweed, crown vetch (*Securigera varia*), Virginia creeper, and wild grape. Shrubs occurred occasionally and usually in small patches and included red cedar, multiflora rose and holly (*Ilex aquifolium*). Trees lined the outskirts of the fields and were dominated by red oak, white oak, black oak, sassafras and wild cherry.

- Forested Wetlands. This habitat type was mainly found in wooded areas within a gully along the
 pedestrian bike path. The canopy is dominated by red maples, with spicebush, black gum, red maple
 saplings, and blueberry (Vaccinium corymbosum) in the understory. The herbaceous layer is
 dominated by a sparse cover of cinnamon fern (Osmundastrum cinnamomeum) and black gum
 seedlings.
- **Scrub-Shrub Wetlands**. This habitat type occurred along the ACE transmission line ROW and in disturbed areas. The shrub layer was dominated by eastern red cedar and multiflora rose. Herbaceous species consisted of grasses, Virginia creeper and poison ivy.
- **Herbaceous Wetlands**. This habitat type occurred throughout the Cardiff Study Area and consisted of freshwater and tidal wetland areas within the Cardiff Study Area.
 - o Tidal areas were dominated by smooth cordgrass (*Spartina alterniflora*), glasswort (*Salicornia depressa*), seaside goldenrod (*Solidago sempervirens*), saltmeadow cordgrass (*Spartina patens*), sea lavender (*Limonium carolinianum*), and common reed.
 - Freshwater areas were dominated by reed canary grass (*Phalaris arundinacea*), broadleaf cattail (*Typha latifolia*), marsh-mallow (*Althaea officinalis*) and hairgrass (*Deschampsia cespitosa*)
- **Streams**. Cedar Branch, Maple Run, Mill Branch and an additional unnamed tributary are channelized swales that flow via culverts under a pedestrian bike path from north to south.
- **Rivers/Thorofare's**. The Inside Thorofare, the Beach Thorofare, and the Great Thorofare are within the Cardiff Study Area and are all interconnected and influenced by the Atlantic Ocean tidal fluctuations.
- Ponded Areas. Open water areas influenced by tidal fluctuations and man-made barriers.

Developed/Disturbed areas were the most abundant within the Cardiff Study Area (59.4%), and the only terrestrial habitat type observed at the O&M Facility Study Area (80%). The remainder of habitat types occurred along roadways, railroads, transmission line ROWs, as well as pedestrian/bike lanes. Therefore, few species were observed. Wildlife species that were observed include transient individuals flying overhead and included species such as the herring gull (*Larus argentatus*), laughing gull (*Leucophaeus atricilla*), house sparrow (*Passer domesticus*), mourning dove (*Zenaida macroura*) and other common avian species adapted to developed/disturbed habitat types. A pair of horseshoe crabs (*Limulidae* spp.) were observed on the bank of a tidal tributary along the railroad spur and electric transmission line. No reptile, amphibian or mammal species were observed. No federal- or state-listed threatened and endangered species were observed within the Cardiff Study Area during field studies. Each of these habitats' location and extent within the Cardiff Study Area is shown on the mapping presented in Appendix F.

4.2 Vernal Pool Survey Results

An evaluation based on the methodology presented in Section 3.1 and conducted in August 2022 determined one area within the Cardiff Study Area may satisfy the criteria to be classified as a vernal pool. However, during the field investigation, it was noted that the area is an excavation likely for the purpose of stormwater management (Photographs 28 through 30). The excavation was lined with a thick clay layer surrounded by significant soil disturbance. Further investigation will be conducted to determine if this area is a vernal pool. There are no areas of potential vernal pools within the O&M Study Area.

4.3 Observed Habitat Suitability for Federal and State-Listed Species

As described in Section 4.1, most of the habitat observed within the Cardiff and O&M Facility Study Areas are disturbed and influenced by human activity and/or degraded due to non-native invasive species and does not provide critical habitat for any of the federal- or state-listed threatened and endangered species documented to occur in this area. The USFWS defines critical habitat as areas that are essential to the conservation of an endangered or threatened species and that may require special management and protection. Table 4 summarizes the federal- and state-listed threatened and endangered species and provides an assessment if any critical habitat was observed within the Cardiff Study Area based on the requirements presented in Tables 1 and 3. No critical habitat is located within the O&M Facility Study Area.

Table 4. Federal- and State-Listed Species – Critical Habitat Assessment Summary

Species	Common Name	Federal/State Status	Critical Habitat in Cardiff Study Area	Comments
Myotis septentrionalis	Northern Long-Eared Bat	Federal – Endangered State - Endangered	No	Individuals could utilize the Cardiff Study Area for foraging opportunities.
Perimyotis subflavus	Tricolored Bat	Federal – Proposed Endangered State - Endangered	No	Individuals could utilize the Cardiff Study Area for foraging opportunities.
Laterallus jamaicensis ssp. jamaicensis	Eastern Black Rail	Federal – Proposed Threatened	No	Tidal wetlands adjacent to Cardiff Study Area could support this species, but not within Cardiff Study Area.
Charadrius melodus	Piping Plover	Federal – Threatened	No	Habitat does not occur within or adjacent to the Cardiff Study Area.
Calidris canutus rufa	Red Knot	Federal – Threatened	No	Habitat does not occur within or adjacent to the Cardiff Study Area.
Danaus plexippus	Monarch Butterfly	Federal – Candidate	No	Individuals could utilize the Cardiff Study Area for breeding where milkweed occurs.

Species	Common Name	Federal/State Status	Critical Habitat in Cardiff Study Area	Comments
Schwalbea americana	American Chaffseed	Federal - Endangered	No	Habitat does not occur within or adjacent to the Cardiff Study Area (see Appendix D).
Rhynchospora knieskernii	Knieskern's Beaked-Rush	Federal – Threatened	No	Habitat does not occur within or adjacent to the Cardiff Study Area.
Amaranthus pumilus	Seabeach Amaranth	Federal – Threatened	No	Habitat does not occur within or adjacent to the Cardiff Study Area.
Helonia bulltata	Swamp Pink	Federal – Threatened	No	Habitat does not occur within or adjacent to the Cardiff Study Area (See Appendix E).
Haliaeetus leucocephalus	Bald Eagle	State – Endangered	No	Foraging habitat occurs within and adjacent to the Cardiff Study Area.
Strix varia	Barred Owl	State – Threatened	Yes	Breeding Habitat occurs within Cardiff Study Area. Only large contiguous forest breeding habitat occurs around the Cardiff Substation, adjacent to the Cardiff Study Area.
Nycticorax nycticorax	Black- Crowned Night-Heron	State – Threatened	No	Foraging habitat occurs within and adjacent to the Cardiff Study Area.
Rynchops niger	Black Skimmer	State – Endangered	No	Foraging habitat occurs within and adjacent to the Cardiff Study Area.
Bubulcus ibis	Cattle Egret	State – Threatened	No	Foraging habitat occurs within and adjacent to the Cardiff Study Area.
Hydroprogne caspia	Caspian Tern	State – Special Concern	No	Foraging habitat occurs within and adjacent to the Cardiff Study Area.
Sterna hirundo	Common Tern	State – Special Concern	No	Foraging habitat occurs within and adjacent to the Cardiff Study Area.
Plegadis falcinellus	Glossy Ibis	State – Special Concern	No	Foraging habitat occurs within and adjacent to the Cardiff Study Area.
Ardea herodias	Great Blue Heron	State – Special Concern	No	Foraging habitat occurs within and adjacent to the Cardiff Study Area.

Species	Common Name	Federal/State Status	Critical Habitat in Cardiff Study Area	Comments
Gelochelidon nilotica	Gull-Billed Tern	State – Special Concern	No	Foraging habitat occurs within and adjacent to the Cardiff Study Area.
Sternula antillarum	Least Tern	State – Endangered	No	Foraging habitat occurs within and adjacent to the Cardiff Study Area.
Egretta caerulea	Little Blue Heron	State – Special Concern	No	Foraging habitat occurs within and adjacent to the Cardiff Study Area.
Pandion haliaetus	Osprey	State – Threatened	Potentially	Transmission structures associated with ACE transmission line provide opportunity for osprey to nest within the Cardiff Study Area. Nests were not observed with the Cardiff Study Area at the time of field investigations.
Falco peregrinus	Peregrine Falcon	State – Endangered	Potentially	The tall buildings of Atlantic City provide opportunity for nesting pairs within proximity to the Cardiff Study Area. No nests or nesting pairs were observed within the Cardiff Study Area at the time of field investigations.
Egretta thula	Snowy Egret	State – Special Concern	No	Foraging habitat occurs within and adjacent to Cardiff Study Area.
Clemmys guttata	Spotted Turtle	State – Special Concern	No	No areas of perennial freshwater wetlands were observed within the Cardiff Study Area.
Egretta tricolor	Tricolored Heron	State – Special Concern	No	Foraging habitat occurs within and adjacent to Cardiff Study Area.
Helmitheros vermivorum	Worm-Eating Warbler	State – Special Concern	No	Foraging habitat occurs within and adjacent to Cardiff Study Area.
Nyctanassa violacea	Yellow- Crowned Night-Heron	State – Threatened	No	Foraging habitat occurs within and adjacent to Cardiff Study Area. Three individuals were observed within and adjacent to the Cardiff Study Area foraging

Species	Common Name	Federal/State Status	Critical Habitat in Cardiff Study Area	Comments
				in the tidal creeks at the time of field investigations.

Although no critical habitat was identified within the Cardiff Study Area, many of these species (particularly avian species) could occur within the Cardiff Study Area as transient individuals for foraging opportunities or during migrations. The least tern, yellow-crowned night-heron, great blue heron, common tern, and osprey were all observed within and adjacent to the Cardiff Study Area and largely exhibit foraging behaviors.

4.4 Habitat Suitability for Migratory and Resident Wildlife Species

As previously described, the Cardiff and O&M Facility Study Areas are characterized by significant development and disturbed vegetation habitats. While these habitats do not provide critical habitat for any federal- or state-listed threatened and endangered species, these habitats provide nesting, cover, foraging and other life cycle stages for species adapted to human development and disturbance.

Migratory bird species identified in Section 2.1 could occur within the Cardiff Study Area during their spring and autumn migration and use the forested and tidal wetland areas within the Cardiff Study Area. Species using habitats within the Cardiff Study Area would be temporary and for short durations. Migratory bird species could occur as transient individuals within the O&M Facility Study Area; however, this area exhibits a distinct lack of natural vegetation to support most wildlife species, including migrating bird species.

Resident wildlife species occur through the Cardiff and O&M Facility Study Area in developed and natural areas. These species are well adapted to use of disturbed and natural habitats and transition between these areas as needed.

5.0 CONCLUSIONS

EDR conducted a vernal pool survey in April 2020 and August 2022 and a habitat suitability assessment in June 2020, September 2021, June 2022, February 2023. Based on the vernal pool surveys, one area potentially satisfied the criteria of being classified as vernal pool habitat within the Cardiff Study Area; however, it appeared this area was associated with excavations for stormwater management facilities onsite. No potential vernal pools occur within the O&M Facility Study Area. The habitat suitability assessment identified nine habitat types within the Cardiff and O&M Facility Study Areas. The most abundant habitat type was developed/disturbed (59.4%) in the Cardiff and O&M Study Areas due to the location of these Study Areas within highway and railroad corridors and within the urban landscape of Atlantic City, City of Pleasantville and/or Egg Harbor Township. The remainder of the habitat types are considered marginal because of the edge effect being within or adjacent to existing linear development (e.g., highways, railroads, utility transmission lines, and pedestrian/bike lanes) and other commercial, residential, and industrial development. These habitats have been disturbed from previous development and is subject to ongoing disturbance in the form of high-traffic use of roads, railroads, and pedestrian/bike lanes.

The habitats observed were not determined to be critical habitat for any of the federal- or state-listed threatened and endangered species; however, several state-listed species were observed foraging within or directly adjacent to the Cardiff Study Area. Wildlife species that were observed include transient individuals flying overhead and included species such as the herring gull (*Larus argentatus*), laughing gull (*Leucophaeus atricilla*), house sparrow (*Passer domesticus*), mourning dove (*Zenaida macroura*) and other common avian species adapted to developed/disturbed habitat types. The barred owl is documented to use the forested areas surrounding the Cardiff Substation as nesting habitat. Continued discussions with the USFWS and NJDEP DFW will continue to occur to determine the need for any avoidance/mitigation measures. No state-or federal-listed threatened or endangered species or their habitat were observed within or proximate to the O&M Facility Study Area.

6.0 REFERENCES

Buchanan, M.F. and J.T. Finnegan. 2010. Natural Heritage Program List of the Rare Plant Species of North Carolina. NC Natural Heritage Program, Raleigh, NC.

Conserve Wildlife Foundation of New Jersey (CWF). 2012. New Jersey Endangered and Threatened Species Field Guide – Cattle Egret. Available

at: http://www.conservewildlifenj.org/species/fieldguide/view/Bubulcus%20ibis/#:~:text=Cattle%20egrets%20only%20occur%20in,wet%20pastureland)%20and%20marshy%20areas. (Accessed March 2021).

CWF. 2020. New Jersey Endangered and Threatened Species Field Guide – Bald Eagle. Available at: http://www.conservewildlifenj.org/species/fieldguide/view/Haliaeetus%20leucocephalus/. (Accessed September 2020).

CWF. 2020a. New Jersey Endangered and Threatened Species Field Guide – Black-Crowned Night Heron. Available at: http://www.conservewildlifenj.org/species/fieldguide/view/Nycticorax%20nycticorax/. (Accessed September 2020).

CWF. 2020b. New Jersey Endangered and Threatened Species Field Guide – Black Skimmer. Available at: http://www.conservewildlifenj.org/species/fieldguide/view/Rynchops%20niger/. (Accessed September 2020).

CWF. 2020c. New Jersey Endangered and Threatened Species Field Guide – Caspian Tern. Available at: http://www.conservewildlifenj.org/species/fieldguide/view/Hydroprogne%20caspia/. (Accessed September 2020).

CWF. 2020d. New Jersey Endangered and Threatened Species Field Guide – Common Tern. Available at: http://www.conservewildlifenj.org/species/fieldguide/view/Sterna%20hirundo/. (Accessed September 2020).

Middletown Township Environmental Commission (MTEC). 1995. Coastal Habitats of the Middletown Bayshore: A Natural Resource Inventory of the Bayshore Region: Middletown, Monmouth County, New Jersey. Middletown (NJ): Middletown Township Environmental Commission. [accessed 2021 Jan 26]. https://rucore.libraries.rutgers.edu/rutgers-lib/29668/PDF/1/play/.

NatureServe Explorer (NatureServe). 2020. *Amaranthus pumilus*. Available at: https://explorer.natureserve.org/Taxon/ELEMENT_GLOBAL.2.141860/Amaranthus pumilus. (Accessed September 2020).

NatureServe. 2020a. *Ardea herodias*. Available at: https://explorer.natureserve.org/Taxon/ELEMENT_GLOBAL.2.100203/Ardea herodias. (Accessed September 2020).

NatureServe. 2020b. Chardrius melodus Piping Plover. Available at:

https://explorer.natureserve.org/Taxon/ELEMENT_GLOBAL.2.106046/Charadrius_melodus. (Accessed September 2020).

NatureServe. 2020c. Clemmys guttata. Available at:

https://explorer.natureserve.org/Taxon/ELEMENT_GLOBAL.2.100580/Clemmys_guttata. (Accessed September 2020).

NatureServe. 2020d. Egretta caerulea. Available at:

https://explorer.natureserve.org/Taxon/ELEMENT_GLOBAL.2.106018/Egretta_caerulea. (Accessed September 2020).

NatureServe. 2020e. Egretta thula. Available at:

https://explorer.natureserve.org/Taxon/ELEMENT_GLOBAL.2.100485/Egretta_thula. (Accessed September 2020).

NatureServe. 2020f. Egretta tricolor. Available at:

https://explorer.natureserve.org/Taxon/ELEMENT_GLOBAL.2.102427/Egretta_tricolor. (Accessed September 2020).

NatureServe. 2020g. Falco peregrinus. Available at:

https://explorer.natureserve.org/Taxon/ELEMENT_GLOBAL.2.102654/Falco_peregrinus. (Accessed September 2020).

NatureServe. 2020h. Gelochelidon nilotica. Available at:

https://explorer.natureserve.org/Taxon/ELEMENT_GLOBAL.2.102273/Gelochelidon_nilotica. (Accessed September 2020).

NatureServe. 2020i. Helmitheros vermivorum. Available at:

https://explorer.natureserve.org/Taxon/ELEMENT_GLOBAL.2.104782/Helmitheros_vermivorum. (Accessed September 2020).

NatureServe. 2020j. Nyctanassa violacea. Available at:

https://explorer.natureserve.org/Taxon/ELEMENT_GLOBAL.2.106355/Nyctanassa_violacea. (Accessed September 2020).

NatureServe. 2020k. Pandion haliaetus. Available at:

https://explorer.natureserve.org/Taxon/ELEMENT_GLOBAL.2.105808/Pandion_haliaetus. (Accessed September 2020)

NatureServe. 20201. Plegadis falcinellus. Available at:

https://explorer.natureserve.org/Taxon/ELEMENT_GLOBAL.2.101242/Plegadis_falcinellus. (Accessed September 2020).

NatureServe. 2020m. Rhynchospora knieskernii. Available at:

https://explorer.natureserve.org/Taxon/ELEMENT GLOBAL.2.134727/Rhynchospora knieskernii. (Accessed September 2020).

NatureServe. 2020n. Sternula antillarum. Available at:

https://explorer.natureserve.org/Taxon/ELEMENT_GLOBAL.2.101508/Sternula_antillarum. (Accessed September 2020).

NatureServe. 2020o. Strix varia. Available at:

https://explorer.natureserve.org/Taxon/ELEMENT_GLOBAL.2.103621/Strix_varia. (Accessed September 2020).

NatureServe. 2023. Perimyotis subflavus. Available at:

https://explorer.natureserve.org/Taxon/ELEMENT_GLOBAL.2.102580/Perimyotis_subflavus. (Accessed February 2023).

New Jersey Department of Environmental Protection (NJDEP). 2020. The New Jersey Natural Heritage Program. Available at: www.nj.gov/dep/parksandforests/natural/heritage/. (Accessed January 2021)

New Jersey Division of Fish & Wildlife (NJDFW). 2018. New Jersey's Landscape Project. Available at: https://www.state.nj.us/dep/fgw/ensp/landscape/. (Accessed September 2020).

State of New Jersey. 2019. The Division of Land Use Regulation & US Fish and Wildlife Service. Available at: https://www.nj.gov/dep/landuse/lu_fgw.html. (Accessed September 2020).

State of New Jersey. 2021a. Pinelands National Reserve, Plants. New Lisbon (NJ); Pinelands Commission. https://nj.gov/pinelands/reserve/plants/. (Accessed 2021 Jan 26).

U.S. Fish and Wildlife Service (USFWS) 2019. Rufa Red Knot (*Calidris canutus rufa*). Available at: https://fws.gov/northeast/red-knot/. (Accessed September 2020).

USFWS), 2020. Eastern Black Rail. Available: https://www.fws.gov/southeast/wildlife/birds/eastern-black-rail/. (Accessed September 2020).

USFWS. 2020a. Endangered Species Act Overview. Available at: https://www.fws.gov/endangered/laws-policies/. (Accessed September 2020).

USFWS. 2020b. ECOS Environmental Conservation Online System: Northern Long-Eared Bat (*Myotis septentrionalis*). Available at: https://ecos.fws.gov/ecp/species/9045. (Accessed September 2020)

USFWS. 2020c. ECOS Environmental Conservation Online System Swamp pink (Helonias bullata). Available at: https://ecos.fws.gov/ecp/species/4333. (Accessed September 2020).

USFWS. 2020d. Migratory Bird Treaty Act. Available at: https://www.fws.gov/birds/policies-and-regulations/laws-legislations/migratory-bird-treaty-

<u>act.php#:~:text=The%20Migratory%20Bird%20Treaty%20Act%20prohibits%20the%20take%20(including%20killing,U.S.%20Fish%20and%20Wildlife%20Service</u>. (Accessed September 2020).

USFWS. 2022. monarch butterfly (*Danaus plexippus*). Available: https://ecos.fws.gov/ecp/species/9743. (Accessed July 2022).

USDA Forest Service. 2004. Forests of the Garden State. Newtown Square (PA): USDA Forest Service; Updated 2004 Oct 04.

https://www.fs.fed.us/ne/newtown square/publications/resource bulletins/pdfs/2005/ne rb163.pdf. (Accessed 2021 Jan 26)

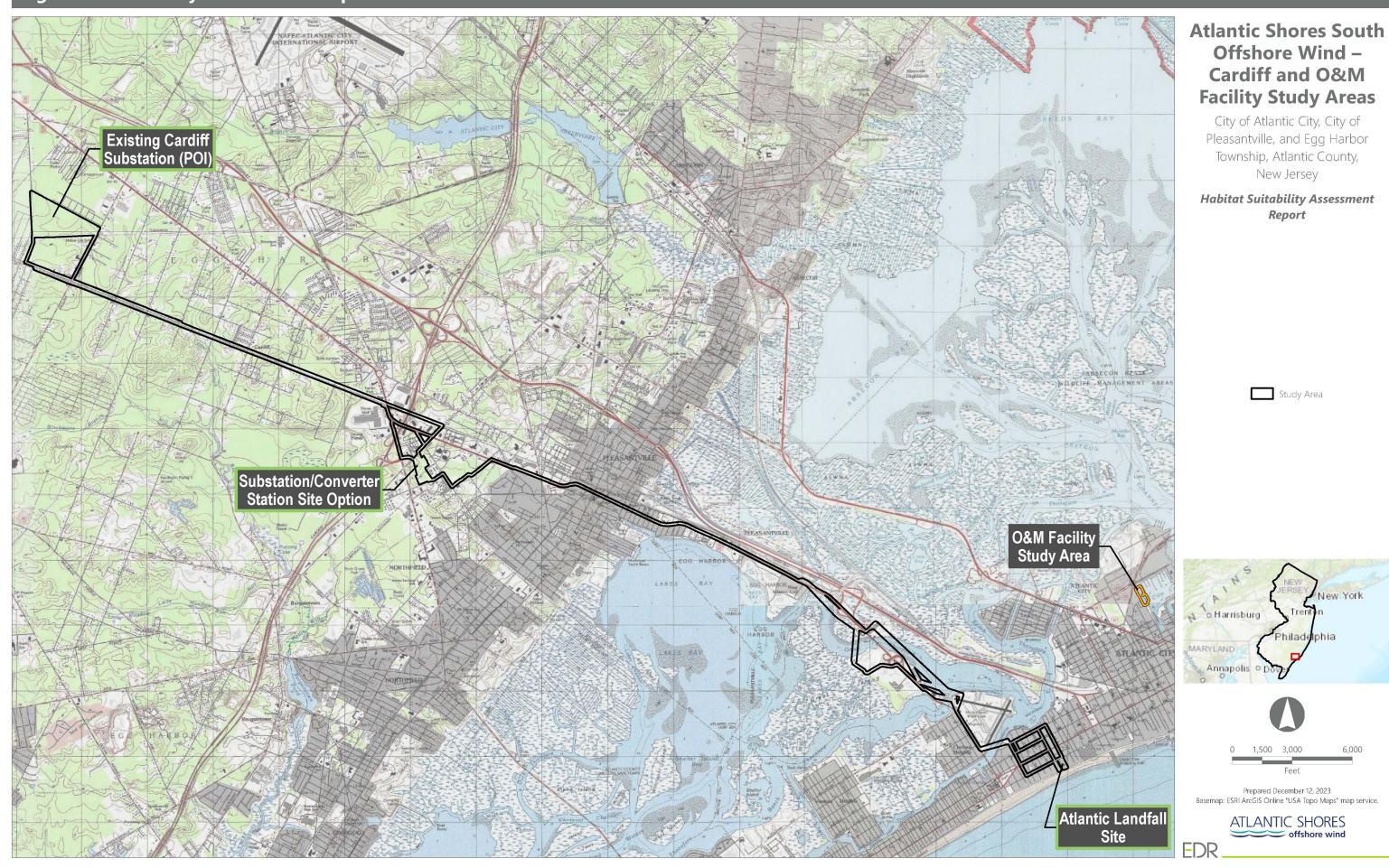
Wootton L, Miller J, Miller C, Peek M, Williams A, Rowe P. 2016. Sea Grant Consortium Dune Manual. New Jersey (US): New Jersey Sea Grant Consortium [. http://njseagrant.org/wp-content/uploads/2016/07/Dune-Manual-Pgs-compressed.pdf. (Accessed 2020 Jan 26)

Appendix A

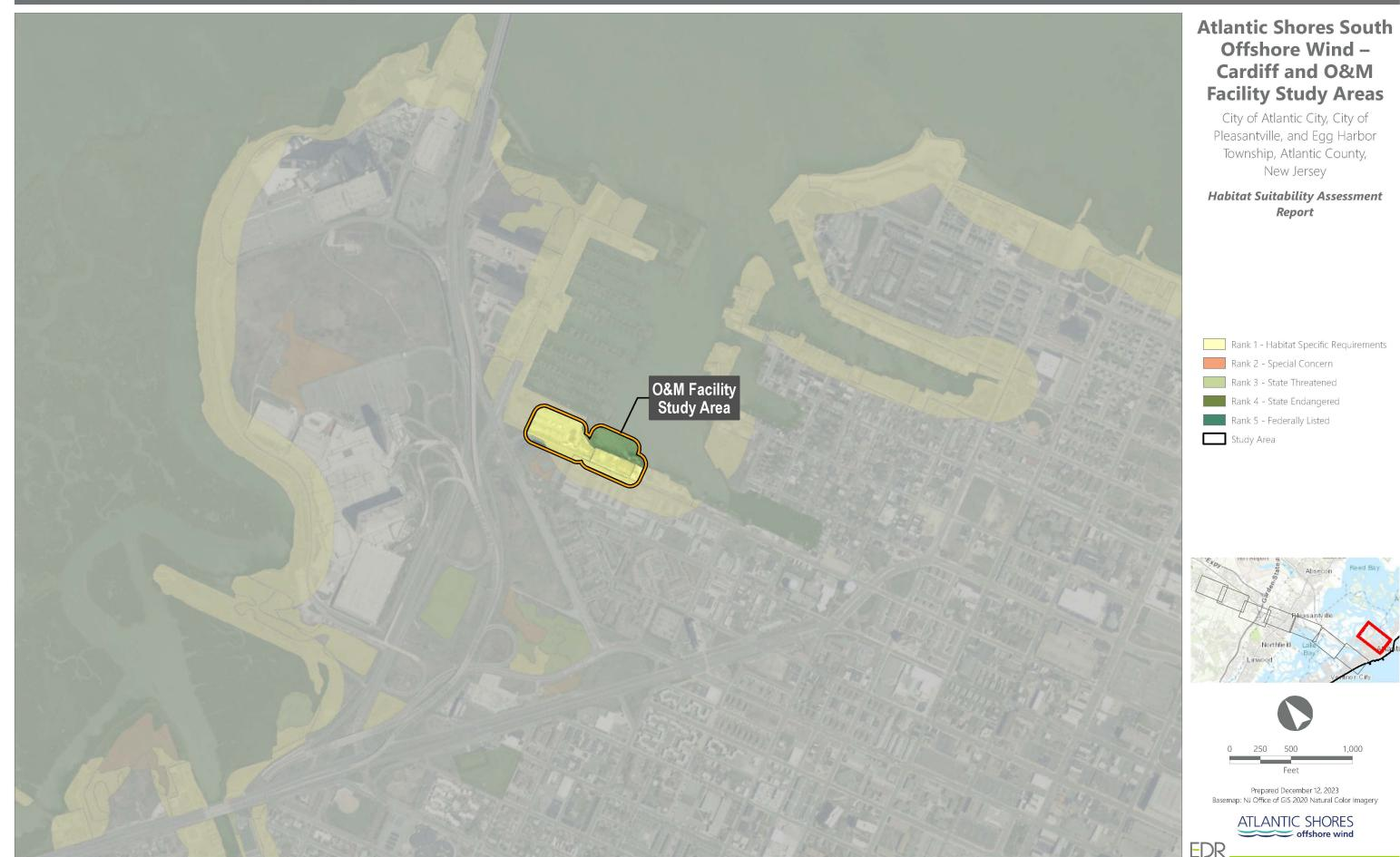
Figures



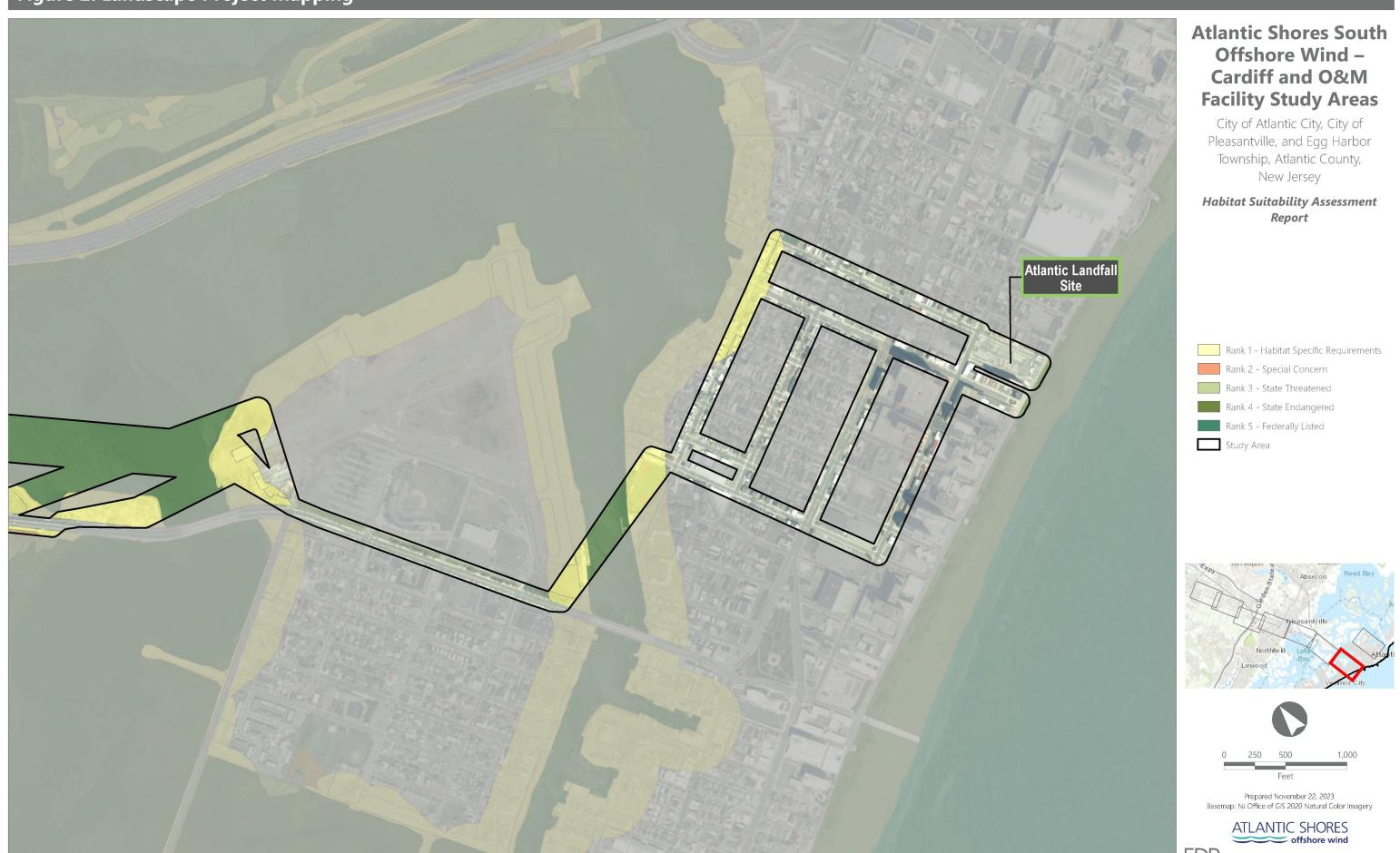
Figure 1. USGS Project Location Map





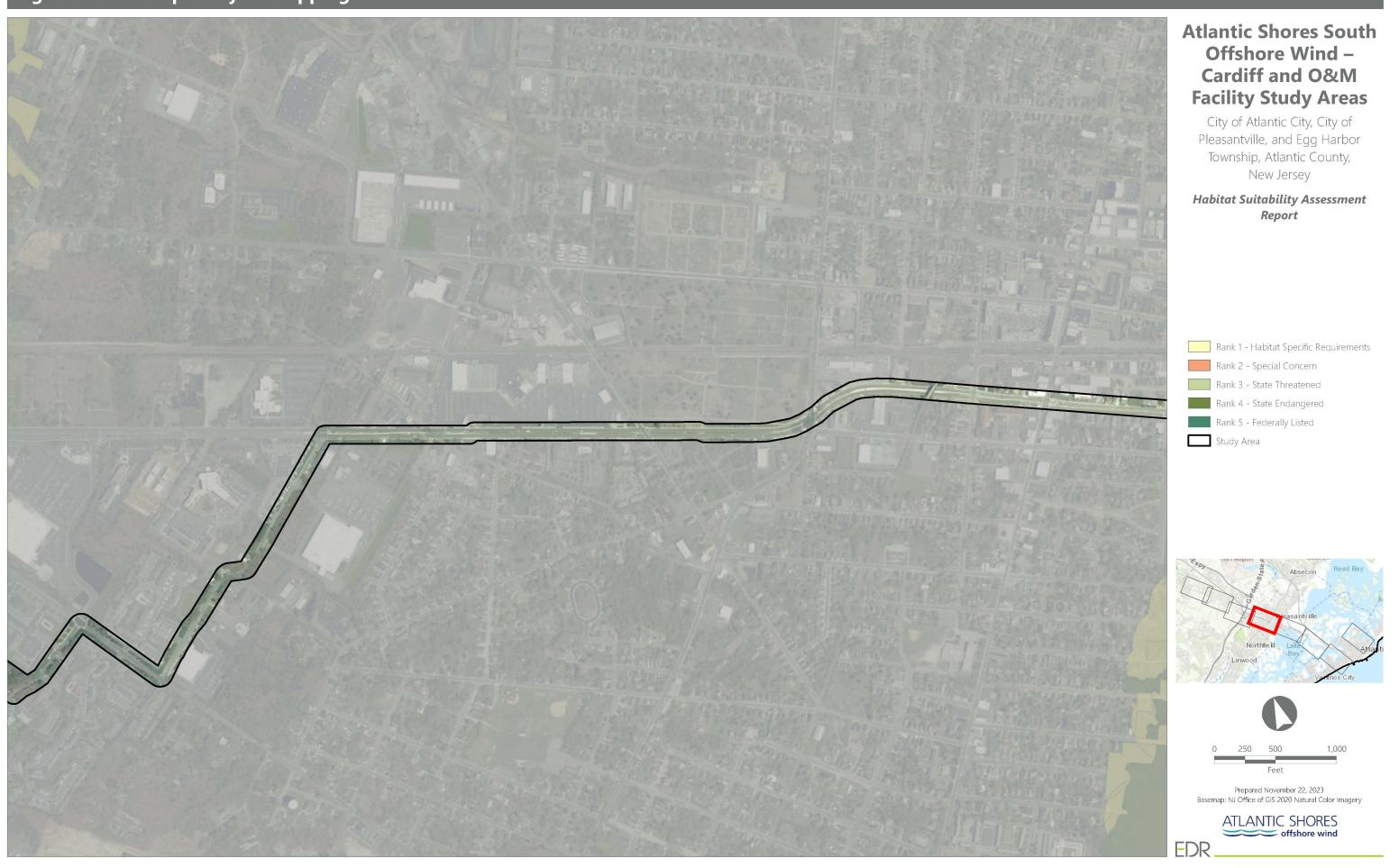




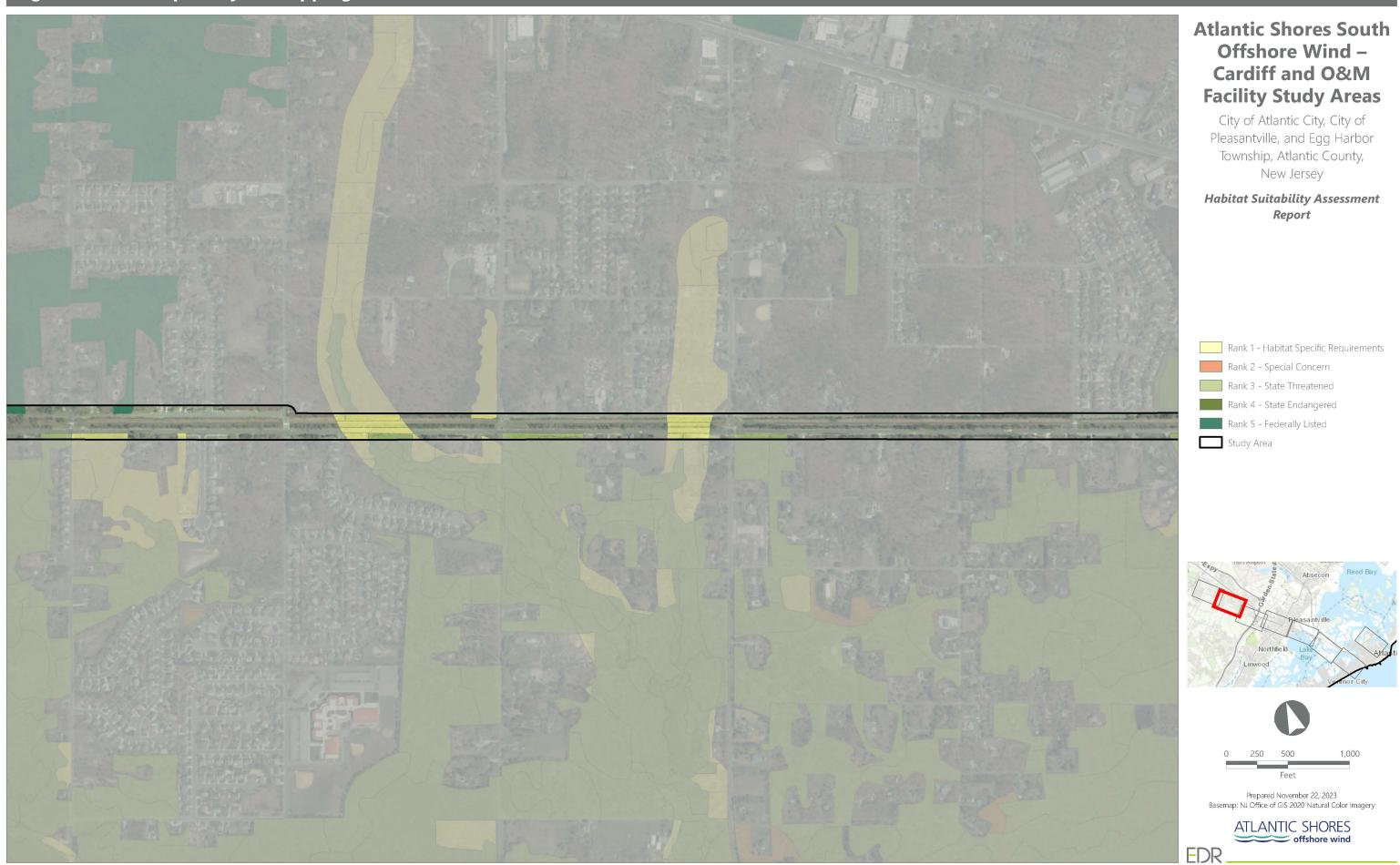


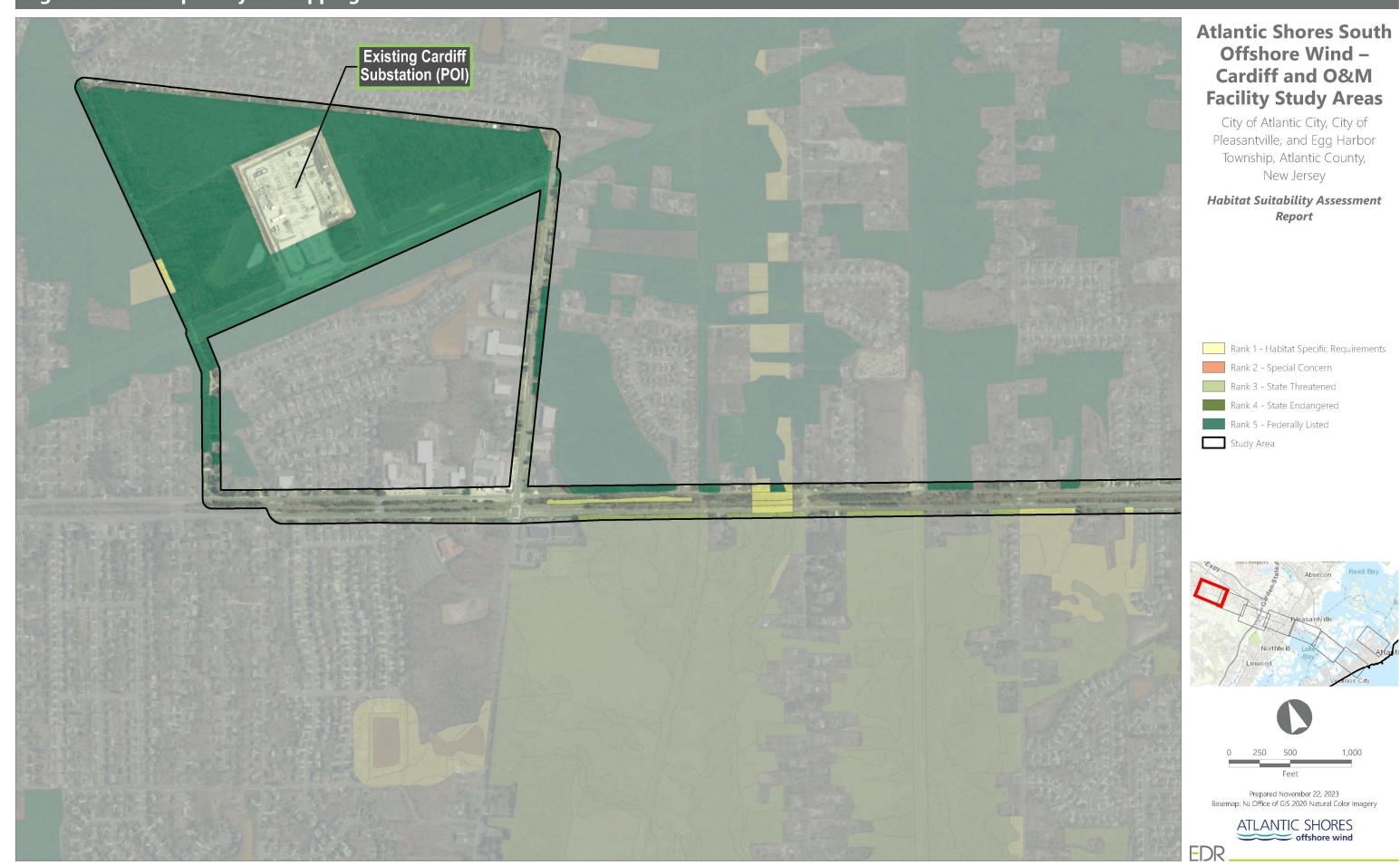












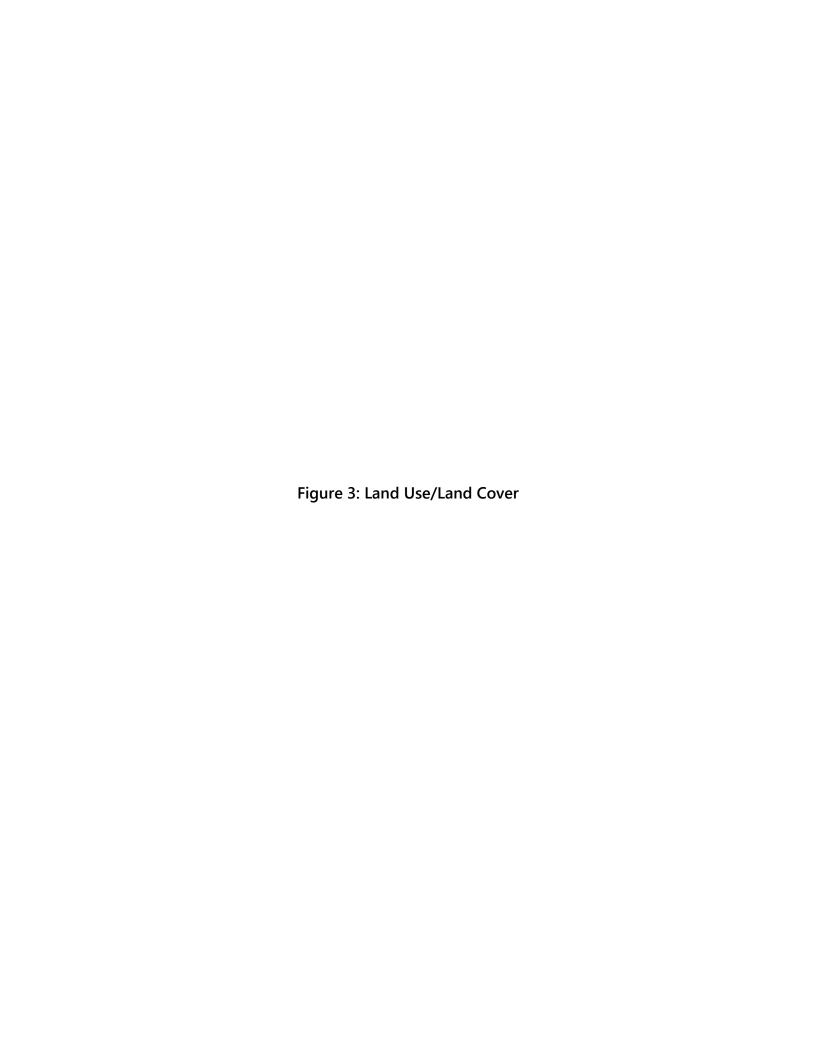




Figure 3. Land Use/Land Cover Sheet 2 of 8

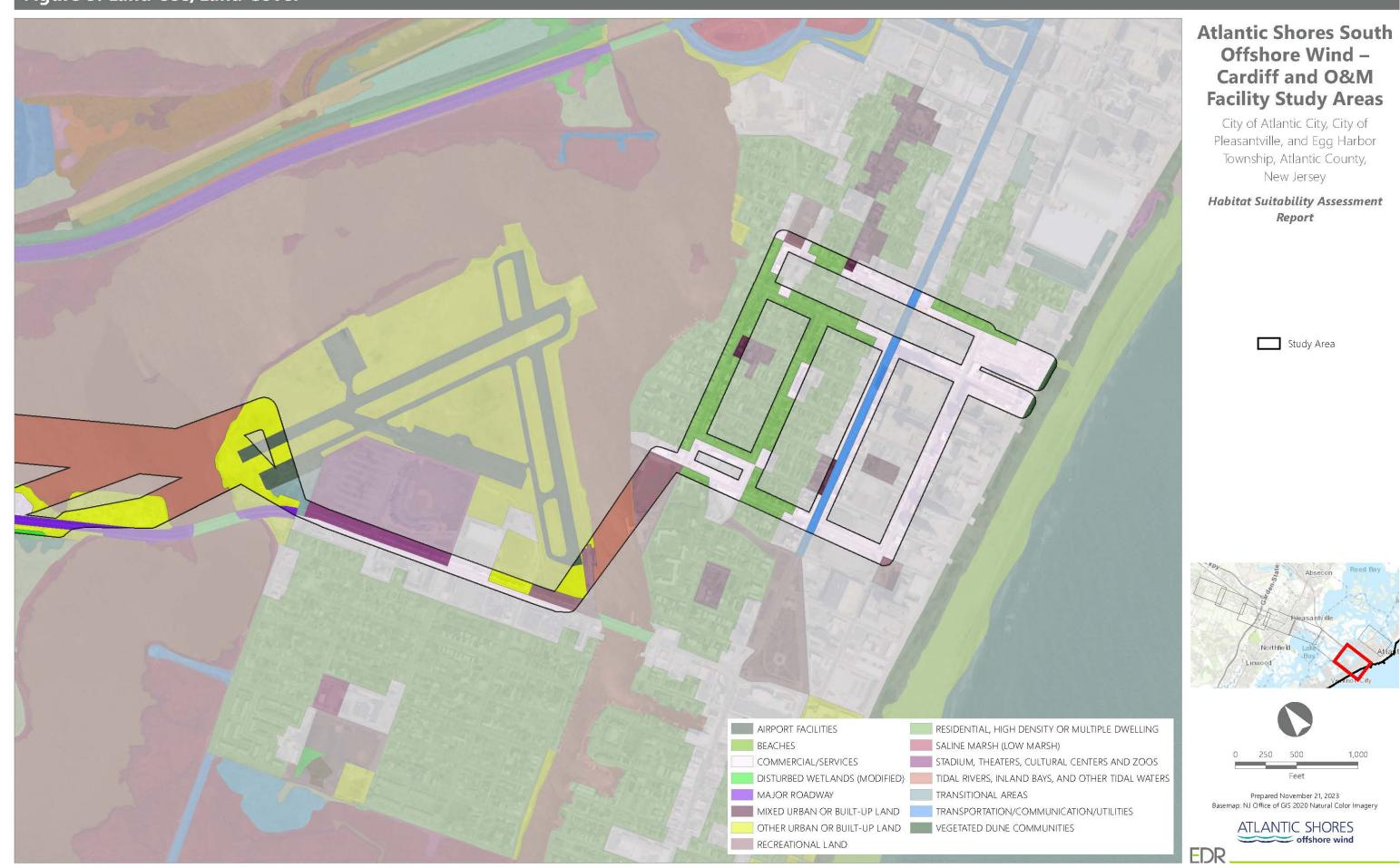
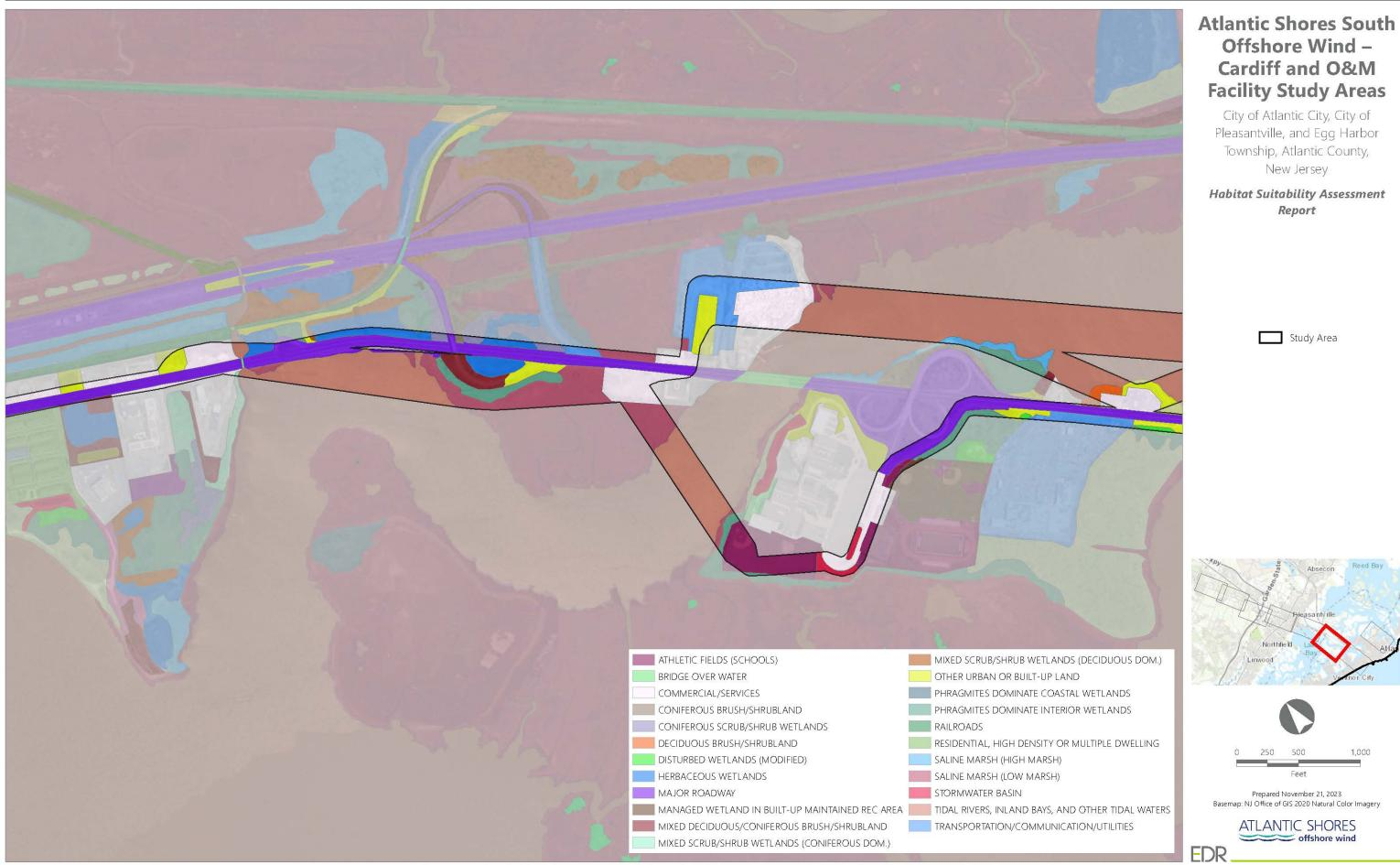
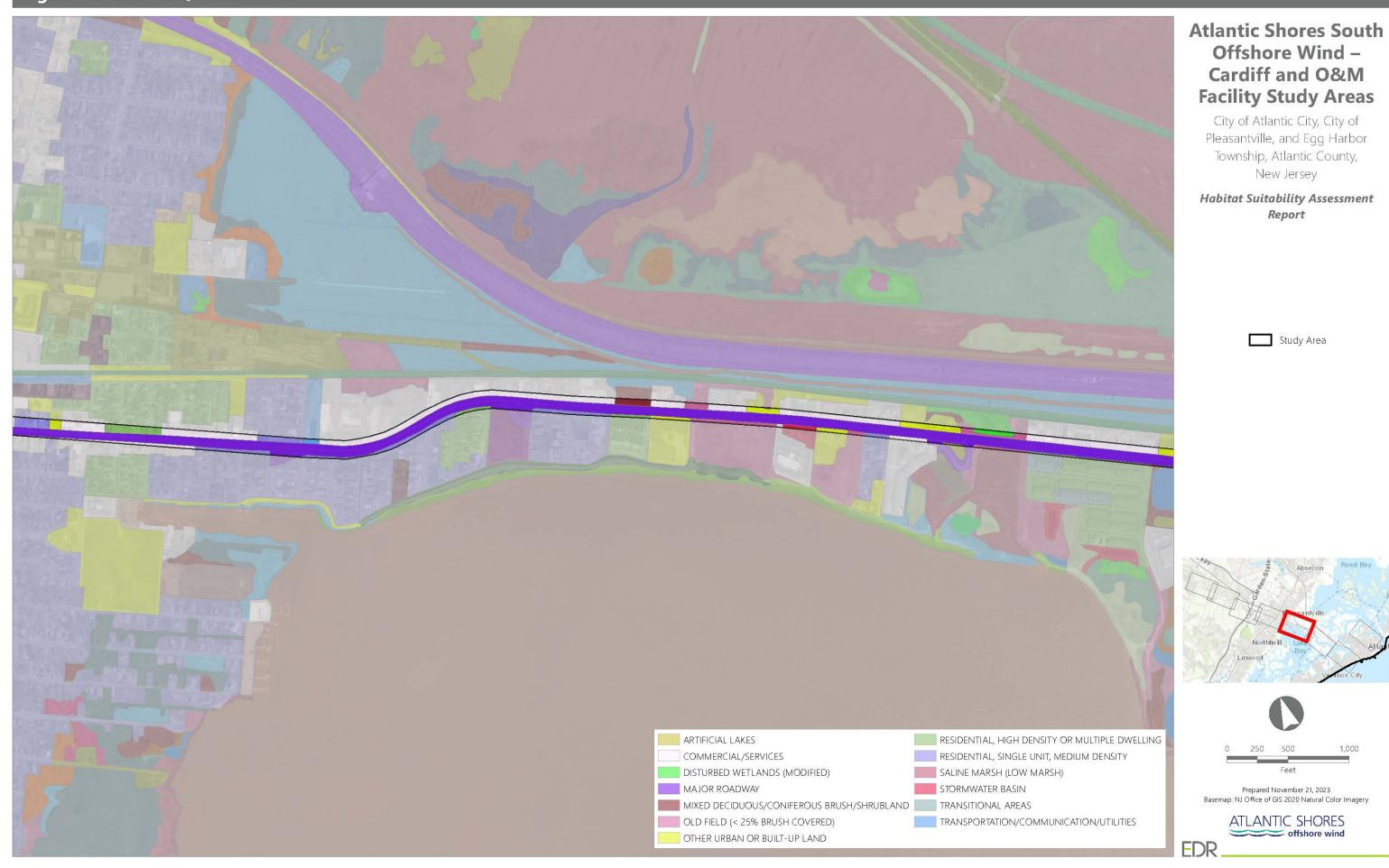


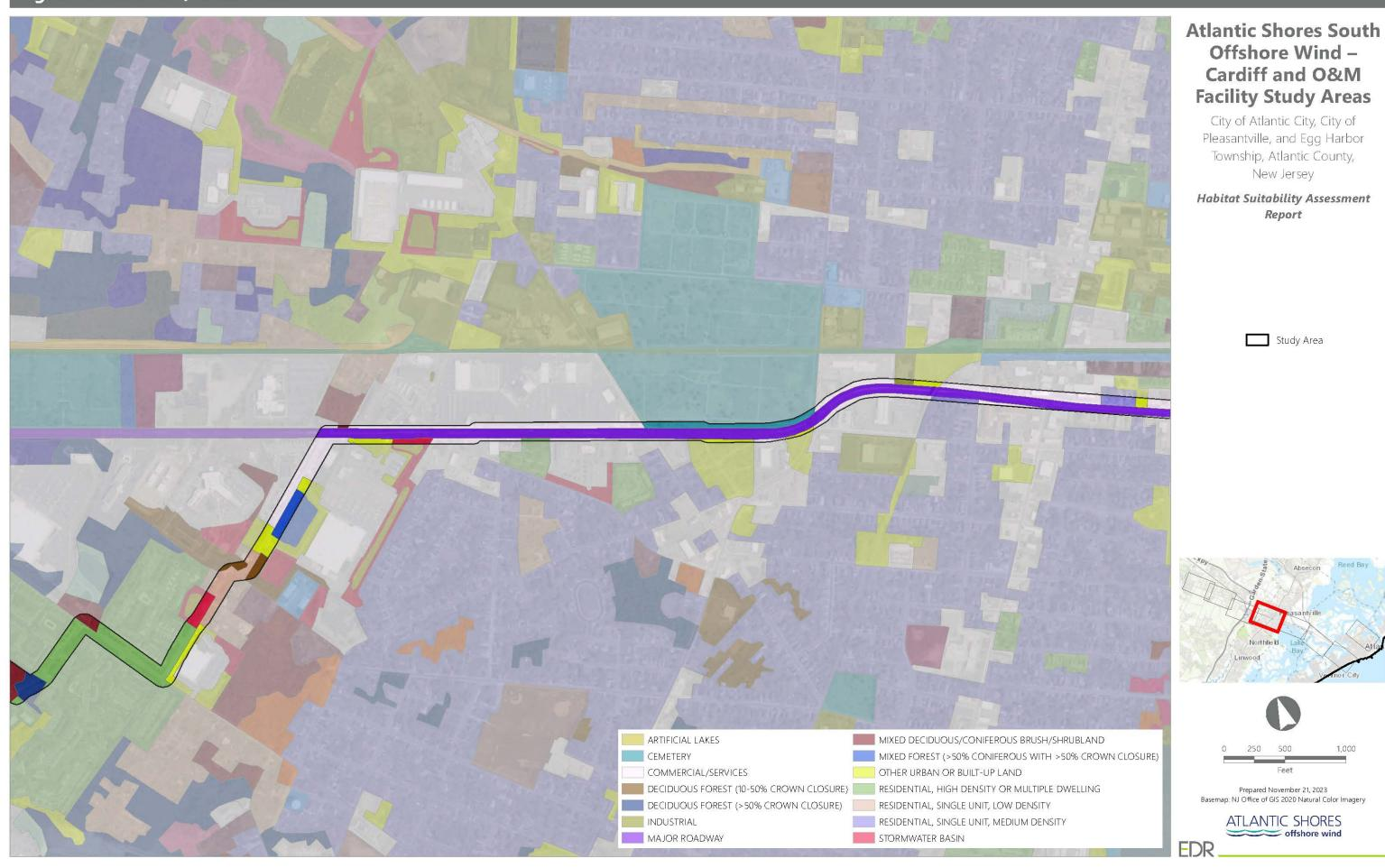


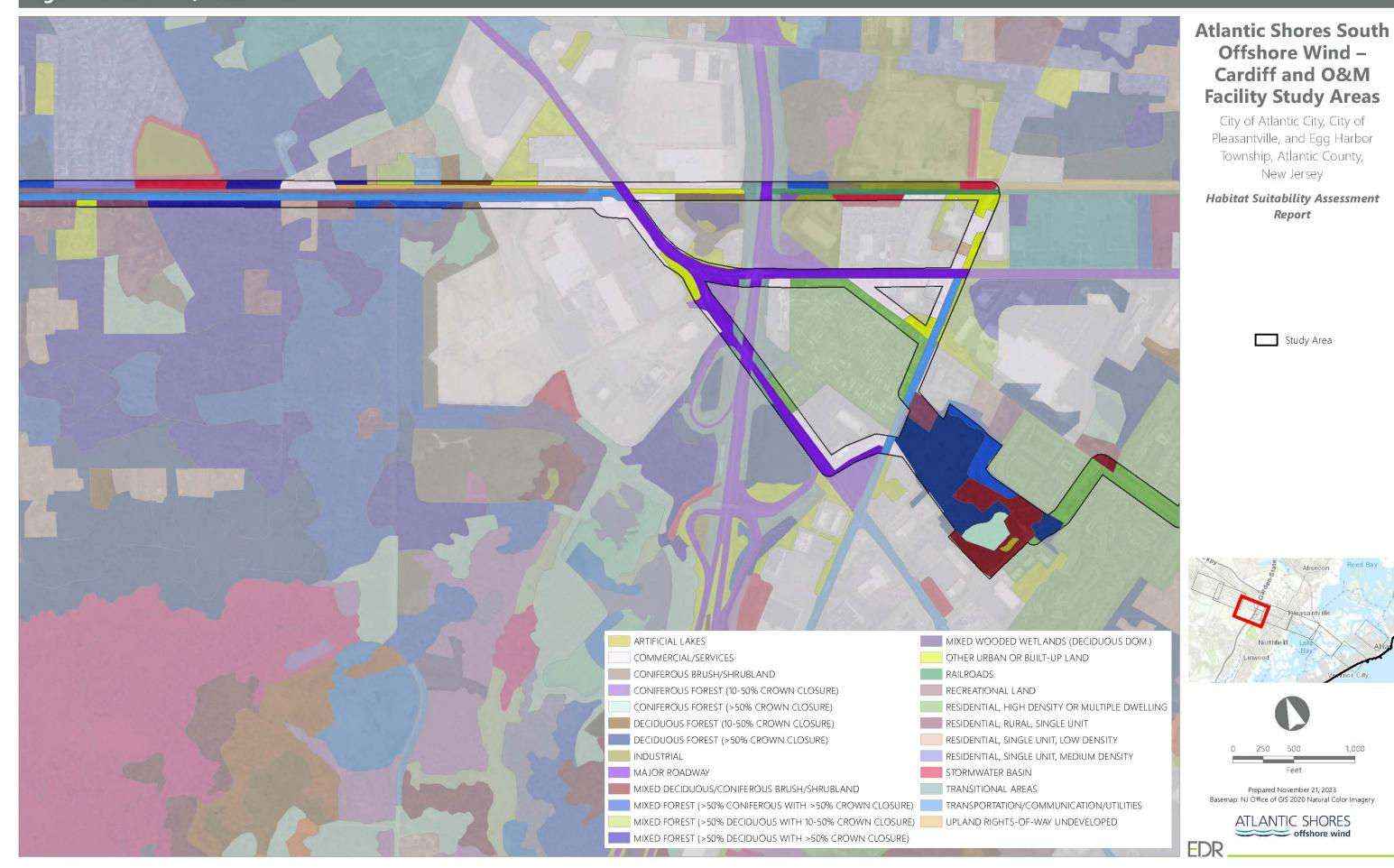
Figure 3. Land Use/Land Cover Sheet 3 of 8











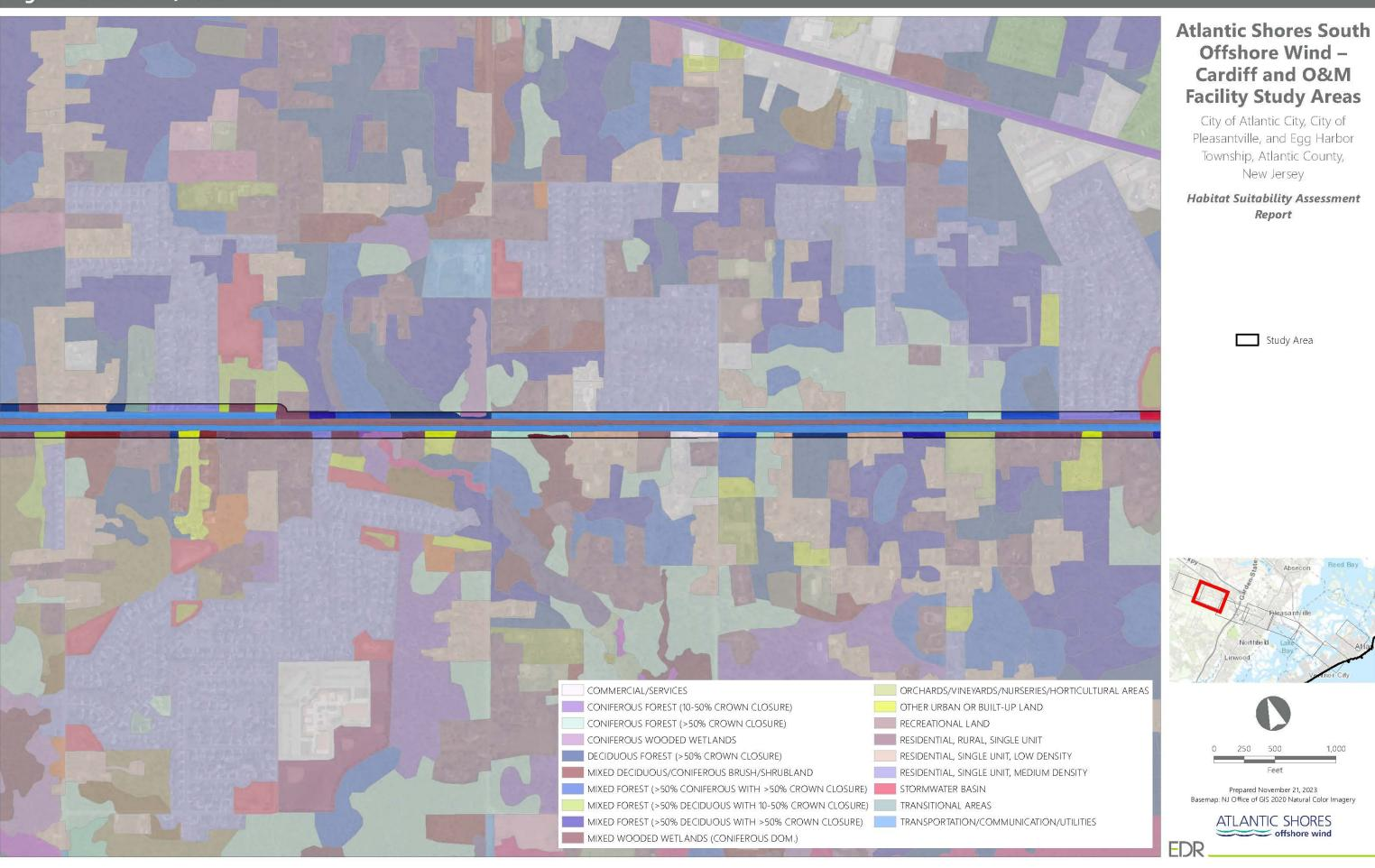
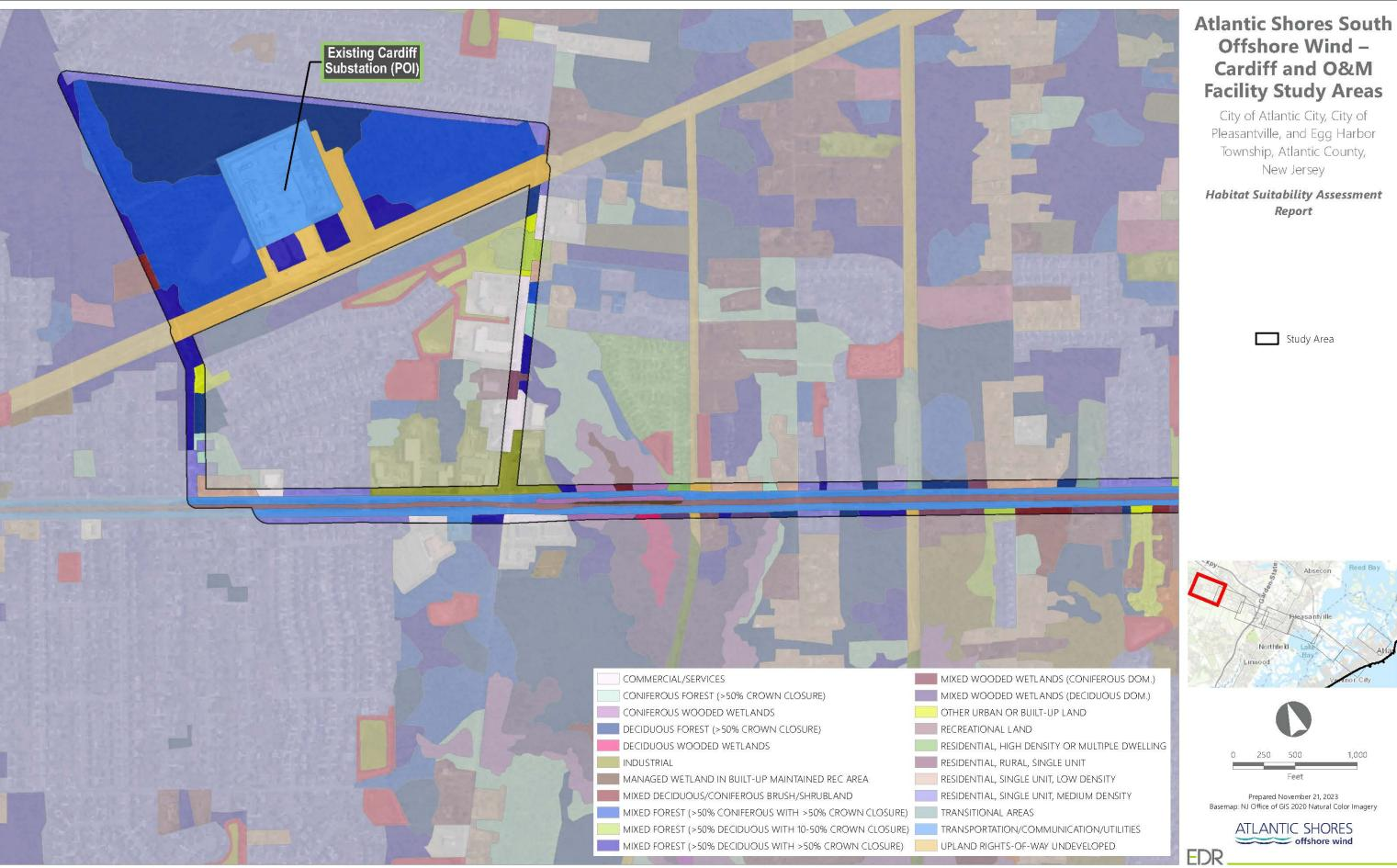


Figure 3. Land Use/Land Cover Sheet 8 of 8



Offshore Wind -**Cardiff and O&M Facility Study Areas**

Pleasantville, and Egg Harbor Township, Atlantic County,

Habitat Suitability Assessment



Appendix B USFWS IPaC, NHP Consultation Results, and NJDEP Landscape Project Records



United States Department of the Interior



FISH AND WILDLIFE SERVICE

New Jersey Ecological Services Field Office 4 E. Jimmie Leeds Road, Suite 4 Galloway, NJ 08205 Phone: (609) 646-9310

In Reply Refer To: February 23, 2023

Project Code: 2023-0048626

Project Name: COP South Cardiff Habitat Assessment Study Area

Subject: List of threatened and endangered species that may occur in your proposed project

location or may be affected by your proposed project

To Whom It May Concern:

The enclosed species list identifies threatened, endangered, proposed and candidate species, as well as proposed and final designated critical habitat, that may occur within the boundary of your proposed project and/or may be affected by your proposed project. The species list fulfills the requirements of the U.S. Fish and Wildlife Service (Service) under section 7(c) of the Endangered Species Act (Act) of 1973, as amended (16 U.S.C. 1531 *et seq.*).

If the enclosed list indicates that any listed species may be present in your action area, please visit the New Jersey Field Office consultation web page as the next step in evaluating potential project impacts: http://www.fws.gov/northeast/njfieldoffice/Endangered/consultation.html

On the New Jersey Field Office consultation web page you will find:

- habitat descriptions, survey protocols, and recommended best management practices for listed species;
- recommended procedures for submitting information to this office; and
- links to other Federal and State agencies, the Section 7 Consultation Handbook, the Service's wind energy guidelines, communication tower recommendations, the National Bald Eagle Management Guidelines, and other resources and recommendations for protecting wildlife resources.

The enclosed list may change as new information about listed species becomes available. As per Federal regulations at 50 CFR 402.12(e), the enclosed list is only valid for 90 days. Please return to the ECOS-IPaC website at regular intervals during project planning and implementation to obtain an updated species list. When using ECOS-IPaC, be careful about drawing the boundary of your Project Location. Remember that your action area under the ESA is not limited to just the footprint of the project. The action area also includes all areas that may be indirectly affected through impacts such as noise, visual disturbance, erosion, sedimentation, hydrologic

change, chemical exposure, reduced availability or access to food resources, barriers to movement, increased human intrusions or access, and all areas affected by reasonably forseeable future that would not occur without ("but for") the project that is currently being proposed.

Additionally, please note that on March 23, 2022, the Service published a proposal to reclassify the northern long-eared bat (NLEB) as endangered under the Endangered Species Act. The U.S. District Court for the District of Columbia has ordered the Service to complete a new final listing determination for the NLEB by November 2022 (Case 1:15-cv-00477, March 1, 2021). The bat, currently listed as threatened, faces extinction due to the range-wide impacts of white-nose syndrome (WNS), a deadly fungal disease affecting cave-dwelling bats across the continent. The proposed reclassification, if finalized, would remove the current 4(d) rule for the NLEB, as these rules may be applied only to threatened species. Depending on the type of effects a project has on NLEB, the change in the species' status may trigger the need to re-initiate consultation for any actions that are not completed and for which the Federal action agency retains discretion once the new listing determination becomes effective (anticipated to occur by December 30, 2022). If your project may result in incidental take of NLEB after the new listing goes into effect this will first need to addressed in an updated consultation that includes an Incidental Take Statement. If your project may require re-initiation of consultation, please contact our office for additional guidance.

We appreciate your concern for threatened and endangered species. The Service encourages Federal and non-Federal project proponents to consider listed, proposed, and candidate species early in the planning process. Feel free to contact this office if you would like more information or assistance evaluating potential project impacts to federally listed species or other wildlife resources. Please include the Consultation Tracking Number in the header of this letter with any correspondence about your project.

Attachment(s):

- Official Species List
- USFWS National Wildlife Refuges and Fish Hatcheries
- Migratory Birds
- Wetlands

OFFICIAL SPECIES LIST

This list is provided pursuant to Section 7 of the Endangered Species Act, and fulfills the requirement for Federal agencies to "request of the Secretary of the Interior information whether any species which is listed or proposed to be listed may be present in the area of a proposed action".

This species list is provided by:

New Jersey Ecological Services Field Office 4 E. Jimmie Leeds Road, Suite 4 Galloway, NJ 08205 (609) 646-9310

PROJECT SUMMARY

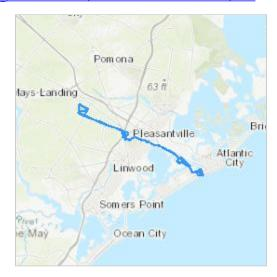
Project Code: 2023-0048626

Project Name: COP South Cardiff Habitat Assessment Study Area

Project Type: Power Gen - Wind - Offshore Project Description: 2023-02-23 Study Area update

Project Location:

The approximate location of the project can be viewed in Google Maps: https://www.google.com/maps/@39.3919371,-74.52935735552035,14z



Counties: Atlantic County, New Jersey

ENDANGERED SPECIES ACT SPECIES

There is a total of 10 threatened, endangered, or candidate species on this species list.

Species on this list should be considered in an effects analysis for your project and could include species that exist in another geographic area. For example, certain fish may appear on the species list because a project could affect downstream species. Note that 1 of these species should be considered only under certain conditions.

IPaC does not display listed species or critical habitats under the sole jurisdiction of NOAA Fisheries¹, as USFWS does not have the authority to speak on behalf of NOAA and the Department of Commerce.

See the "Critical habitats" section below for those critical habitats that lie wholly or partially within your project area under this office's jurisdiction. Please contact the designated FWS office if you have questions.

NOAA Fisheries, also known as the National Marine Fisheries Service (NMFS), is an
office of the National Oceanic and Atmospheric Administration within the Department of
Commerce.

MAMMALS

NAME	STATUS
Northern Long-eared Bat <i>Myotis septentrionalis</i> No critical habitat has been designated for this species. Species profile: https://ecos.fws.gov/ecp/species/9045	Threatened
Tricolored Bat <i>Perimyotis subflavus</i> No critical habitat has been designated for this species. Species profile: https://ecos.fws.gov/ecp/species/10515	Proposed Endangered

BIRDS

NAME	STATUS
Eastern Black Rail Laterallus jamaicensis ssp. jamaicensis	Threatened
No critical habitat has been designated for this species.	
Species profile: https://ecos.fws.gov/ecp/species/10477	
Piping Plover <i>Charadrius melodus</i>	Threatened
Population: [Atlantic Coast and Northern Great Plains populations] - Wherever found, except	
those areas where listed as endangered.	
There is final critical habitat for this species. Your location does not overlap the critical habitat.	

Red Knot Calidris canutus rufa

There is **proposed** critical habitat for this species. Species profile: https://ecos.fws.gov/ecp/species/1864

Species profile: https://ecos.fws.gov/ecp/species/6039

Threatened

INSECTS

NAME STATUS

Monarch Butterfly Danaus plexippus

Candidate

Endangered

No critical habitat has been designated for this species.

This species only needs to be considered under the following conditions:

• The monarch is a candidate species and not yet listed or proposed for listing. There are generally no section 7 requirements for candidate species (FAQ found here: https://www.fws.gov/savethemonarch/FAQ-Section7.html).

Species profile: https://ecos.fws.gov/ecp/species/9743

FLOWERING PLANTS

NAME STATUS

American Chaffseed Schwalbea americana

No critical habitat has been designated for this species. Species profile: https://ecos.fws.gov/ecp/species/1286

Knieskern's Beaked-rush Rhynchospora knieskernii Threatened

No critical habitat has been designated for this species. Species profile: https://ecos.fws.gov/ecp/species/3280

Seabeach Amaranth Amaranthus pumilus Threatened

No critical habitat has been designated for this species. Species profile: https://ecos.fws.gov/ecp/species/8549

Swamp Pink *Helonias bullata* Threatened

Population:

No critical habitat has been designated for this species. Species profile: https://ecos.fws.gov/ecp/species/4333

CRITICAL HABITATS

THERE ARE NO CRITICAL HABITATS WITHIN YOUR PROJECT AREA UNDER THIS OFFICE'S JURISDICTION.

USFWS NATIONAL WILDLIFE REFUGE LANDS AND FISH HATCHERIES

Any activity proposed on lands managed by the <u>National Wildlife Refuge</u> system must undergo a 'Compatibility Determination' conducted by the Refuge. Please contact the individual Refuges to discuss any questions or concerns.

THERE ARE NO REFUGE LANDS OR FISH HATCHERIES WITHIN YOUR PROJECT AREA.

MIGRATORY BIRDS

Certain birds are protected under the Migratory Bird Treaty Act¹ and the Bald and Golden Eagle Protection Act².

Any person or organization who plans or conducts activities that may result in impacts to migratory birds, eagles, and their habitats should follow appropriate regulations and consider implementing appropriate conservation measures, as described <u>below</u>.

- 1. The Migratory Birds Treaty Act of 1918.
- 2. The Bald and Golden Eagle Protection Act of 1940.
- 3. 50 C.F.R. Sec. 10.12 and 16 U.S.C. Sec. 668(a)

The birds listed below are birds of particular concern either because they occur on the USFWS Birds of Conservation Concern (BCC) list or warrant special attention in your project location. To learn more about the levels of concern for birds on your list and how this list is generated, see the FAQ below. This is not a list of every bird you may find in this location, nor a guarantee that every bird on this list will be found in your project area. To see exact locations of where birders and the general public have sighted birds in and around your project area, visit the E-bird data mapping tool (Tip: enter your location, desired date range and a species on your list). For projects that occur off the Atlantic Coast, additional maps and models detailing the relative occurrence and abundance of bird species on your list are available. Links to additional information about Atlantic Coast birds, and other important information about your migratory bird list, including how to properly interpret and use your migratory bird report, can be found below.

For guidance on when to schedule activities or implement avoidance and minimization measures to reduce impacts to migratory birds on your list, click on the PROBABILITY OF PRESENCE SUMMARY at the top of your list to see when these birds are most likely to be present and breeding in your project area.

NAME	BREEDING SEASON
American Oystercatcher <i>Haematopus palliatus</i> This is a Bird of Conservation Concern (BCC) throughout its range in the continental USA and Alaska. https://ecos.fws.gov/ecp/species/8935	Breeds Apr 15 to Aug 31
Bald Eagle <i>Haliaeetus leucocephalus</i> This is not a Bird of Conservation Concern (BCC) in this area, but warrants attention because of the Eagle Act or for potential susceptibilities in offshore areas from certain types of development or activities.	Breeds Oct 15 to Aug 31

NAME	BREEDING SEASON
Black Scoter <i>Melanitta nigra</i> This is not a Bird of Conservation Concern (BCC) in this area, but warrants attention because of the Eagle Act or for potential susceptibilities in offshore areas from certain types of development or activities.	Breeds elsewhere
Black Skimmer <i>Rynchops niger</i> This is a Bird of Conservation Concern (BCC) throughout its range in the continental USA and Alaska. https://ecos.fws.gov/ecp/species/5234	Breeds May 20 to Sep 15
Black-billed Cuckoo <i>Coccyzus erythropthalmus</i> This is a Bird of Conservation Concern (BCC) throughout its range in the continental USA and Alaska. https://ecos.fws.gov/ecp/species/9399	Breeds May 15 to Oct 10
Blue-winged Warbler <i>Vermivora pinus</i> This is a Bird of Conservation Concern (BCC) only in particular Bird Conservation Regions (BCRs) in the continental USA	Breeds May 1 to Jun 30
Bobolink <i>Dolichonyx oryzivorus</i> This is a Bird of Conservation Concern (BCC) throughout its range in the continental USA and Alaska.	Breeds May 20 to Jul 31
Brown Pelican <i>Pelecanus occidentalis</i> This is not a Bird of Conservation Concern (BCC) in this area, but warrants attention because of the Eagle Act or for potential susceptibilities in offshore areas from certain types of development or activities.	Breeds Jan 15 to Sep 30
Canada Warbler <i>Cardellina canadensis</i> This is a Bird of Conservation Concern (BCC) throughout its range in the continental USA and Alaska.	Breeds May 20 to Aug 10
Cerulean Warbler <i>Dendroica cerulea</i> This is a Bird of Conservation Concern (BCC) throughout its range in the continental USA and Alaska. https://ecos.fws.gov/ecp/species/2974	Breeds Apr 29 to Jul 20
Chimney Swift <i>Chaetura pelagica</i> This is a Bird of Conservation Concern (BCC) throughout its range in the continental USA and Alaska.	Breeds Mar 15 to Aug 25
Common Eider <i>Somateria mollissima</i> This is not a Bird of Conservation Concern (BCC) in this area, but warrants attention because of the Eagle Act or for potential susceptibilities in offshore areas from certain types of development or activities.	Breeds Jun 1 to Sep 30
Common Loon <i>gavia immer</i> This is not a Bird of Conservation Concern (BCC) in this area, but warrants attention because of the Eagle Act or for potential susceptibilities in offshore areas from certain types of development or activities. https://ecos.fws.gov/ecp/species/4464	Breeds Apr 15 to Oct 31

BREEDING NAME **SEASON** Double-crested Cormorant *phalacrocorax auritus* Breeds Apr 20 This is not a Bird of Conservation Concern (BCC) in this area, but warrants attention to Aug 31 because of the Eagle Act or for potential susceptibilities in offshore areas from certain types of development or activities. https://ecos.fws.gov/ecp/species/3478 Dovekie *Alle alle* Breeds This is not a Bird of Conservation Concern (BCC) in this area, but warrants attention elsewhere because of the Eagle Act or for potential susceptibilities in offshore areas from certain types of development or activities. https://ecos.fws.gov/ecp/species/6041 Eastern Whip-poor-will *Antrostomus vociferus* Breeds May 1 This is a Bird of Conservation Concern (BCC) throughout its range in the continental USA to Aug 20 and Alaska. **Breeds** Golden Eagle *Aquila chrysaetos* This is not a Bird of Conservation Concern (BCC) in this area, but warrants attention elsewhere because of the Eagle Act or for potential susceptibilities in offshore areas from certain types of development or activities. https://ecos.fws.gov/ecp/species/1680 Breeds Great Shearwater *Puffinus gravis* This is not a Bird of Conservation Concern (BCC) in this area, but warrants attention elsewhere because of the Eagle Act or for potential susceptibilities in offshore areas from certain types of development or activities. Gull-billed Tern Gelochelidon nilotica Breeds May 1 This is a Bird of Conservation Concern (BCC) throughout its range in the continental USA to Jul 31 and Alaska. https://ecos.fws.gov/ecp/species/9501 Hudsonian Godwit Limosa haemastica **Breeds** This is a Bird of Conservation Concern (BCC) throughout its range in the continental USA elsewhere and Alaska. Kentucky Warbler *Oporornis formosus* Breeds Apr 20 This is a Bird of Conservation Concern (BCC) throughout its range in the continental USA to Aug 20 and Alaska. King Rail *Rallus elegans* Breeds May 1 This is a Bird of Conservation Concern (BCC) throughout its range in the continental USA to Sep 5 and Alaska. https://ecos.fws.gov/ecp/species/8936 Lesser Yellowlegs *Tringa flavipes* **Breeds** This is a Bird of Conservation Concern (BCC) throughout its range in the continental USA elsewhere https://ecos.fws.gov/ecp/species/9679

BREEDING NAME **SEASON** Long-eared Owl asio otus Breeds Mar 1 to This is a Bird of Conservation Concern (BCC) throughout its range in the continental USA Jul 15 and Alaska. https://ecos.fws.gov/ecp/species/3631 Long-tailed Duck *Clangula hyemalis* **Breeds** This is not a Bird of Conservation Concern (BCC) in this area, but warrants attention elsewhere because of the Eagle Act or for potential susceptibilities in offshore areas from certain types of development or activities. https://ecos.fws.gov/ecp/species/7238 Prairie Warbler *Dendroica discolor* Breeds May 1 This is a Bird of Conservation Concern (BCC) throughout its range in the continental USA to Jul 31 and Alaska. Prothonotary Warbler Protonotaria citrea Breeds Apr 1 to This is a Bird of Conservation Concern (BCC) throughout its range in the continental USA Jul 31 and Alaska. Purple Sandpiper *Calidris maritima* Breeds This is a Bird of Conservation Concern (BCC) throughout its range in the continental USA elsewhere and Alaska. Razorbill Alca torda Breeds Jun 15 This is not a Bird of Conservation Concern (BCC) in this area, but warrants attention to Sep 10 because of the Eagle Act or for potential susceptibilities in offshore areas from certain types of development or activities. Red Phalarope Phalaropus fulicarius **Breeds** This is not a Bird of Conservation Concern (BCC) in this area, but warrants attention elsewhere because of the Eagle Act or for potential susceptibilities in offshore areas from certain types of development or activities. Red-breasted Merganser *Mergus serrator* **Breeds** This is not a Bird of Conservation Concern (BCC) in this area, but warrants attention elsewhere because of the Eagle Act or for potential susceptibilities in offshore areas from certain types of development or activities. Breeds May 10 Red-headed Woodpecker *Melanerpes erythrocephalus* This is a Bird of Conservation Concern (BCC) throughout its range in the continental USA to Sep 10 and Alaska. **Breeds** Red-necked Phalarope Phalaropus lobatus This is not a Bird of Conservation Concern (BCC) in this area, but warrants attention elsewhere because of the Eagle Act or for potential susceptibilities in offshore areas from certain types of development or activities. Red-throated Loon Gavia stellata **Breeds** This is not a Bird of Conservation Concern (BCC) in this area, but warrants attention elsewhere because of the Eagle Act or for potential susceptibilities in offshore areas from certain types of development or activities.

NAME	BREEDING SEASON
Ring-billed Gull <i>Larus delawarensis</i> This is not a Bird of Conservation Concern (BCC) in this area, but warrants attention because of the Eagle Act or for potential susceptibilities in offshore areas from certain types of development or activities.	Breeds elsewhere
Royal Tern <i>Thalasseus maximus</i> This is not a Bird of Conservation Concern (BCC) in this area, but warrants attention because of the Eagle Act or for potential susceptibilities in offshore areas from certain types of development or activities.	Breeds Apr 15 to Aug 31
Ruddy Turnstone <i>Arenaria interpres morinella</i> This is a Bird of Conservation Concern (BCC) only in particular Bird Conservation Regions (BCRs) in the continental USA	Breeds elsewhere
Rusty Blackbird <i>Euphagus carolinus</i> This is a Bird of Conservation Concern (BCC) only in particular Bird Conservation Regions (BCRs) in the continental USA	Breeds elsewhere
Short-billed Dowitcher <i>Limnodromus griseus</i> This is a Bird of Conservation Concern (BCC) throughout its range in the continental USA and Alaska. https://ecos.fws.gov/ecp/species/9480	Breeds elsewhere
Surf Scoter <i>Melanitta perspicillata</i> This is not a Bird of Conservation Concern (BCC) in this area, but warrants attention because of the Eagle Act or for potential susceptibilities in offshore areas from certain types of development or activities.	Breeds elsewhere
White-winged Scoter <i>Melanitta fusca</i> This is not a Bird of Conservation Concern (BCC) in this area, but warrants attention because of the Eagle Act or for potential susceptibilities in offshore areas from certain types of development or activities.	Breeds elsewhere
Willet <i>Tringa semipalmata</i> This is a Bird of Conservation Concern (BCC) throughout its range in the continental USA and Alaska.	Breeds Apr 20 to Aug 5
Wood Thrush <i>Hylocichla mustelina</i> This is a Bird of Conservation Concern (BCC) throughout its range in the continental USA and Alaska.	Breeds May 10 to Aug 31

PROBABILITY OF PRESENCE SUMMARY

The graphs below provide our best understanding of when birds of concern are most likely to be present in your project area. This information can be used to tailor and schedule your project activities to avoid or minimize impacts to birds. Please make sure you read and understand the FAQ "Proper Interpretation and Use of Your Migratory Bird Report" before using or attempting to interpret this report.

Probability of Presence (■)

Each green bar represents the bird's relative probability of presence in the 10km grid cell(s) your project overlaps during a particular week of the year. (A year is represented as 12 4-week months.) A taller bar indicates a higher probability of species presence. The survey effort (see below) can be used to establish a level of confidence in the presence score. One can have higher confidence in the presence score if the corresponding survey effort is also high.

How is the probability of presence score calculated? The calculation is done in three steps:

- 1. The probability of presence for each week is calculated as the number of survey events in the week where the species was detected divided by the total number of survey events for that week. For example, if in week 12 there were 20 survey events and the Spotted Towhee was found in 5 of them, the probability of presence of the Spotted Towhee in week 12 is 0.25.
- 2. To properly present the pattern of presence across the year, the relative probability of presence is calculated. This is the probability of presence divided by the maximum probability of presence across all weeks. For example, imagine the probability of presence in week 20 for the Spotted Towhee is 0.05, and that the probability of presence at week 12 (0.25) is the maximum of any week of the year. The relative probability of presence on week 12 is 0.25/0.25 = 1; at week 20 it is 0.05/0.25 = 0.2.
- 3. The relative probability of presence calculated in the previous step undergoes a statistical conversion so that all possible values fall between 0 and 10, inclusive. This is the probability of presence score.

Breeding Season (

Yellow bars denote a very liberal estimate of the time-frame inside which the bird breeds across its entire range. If there are no yellow bars shown for a bird, it does not breed in your project area.

Survey Effort (|)


Vertical black lines superimposed on probability of presence bars indicate the number of surveys performed for that species in the 10km grid cell(s) your project area overlaps. The number of surveys is expressed as a range, for example, 33 to 64 surveys.

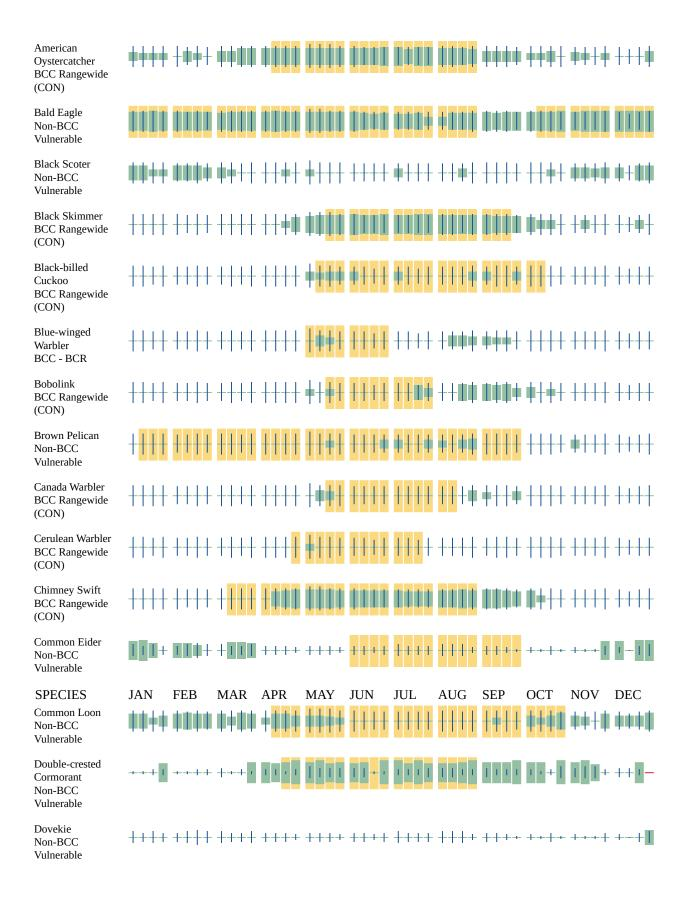
No Data (-)

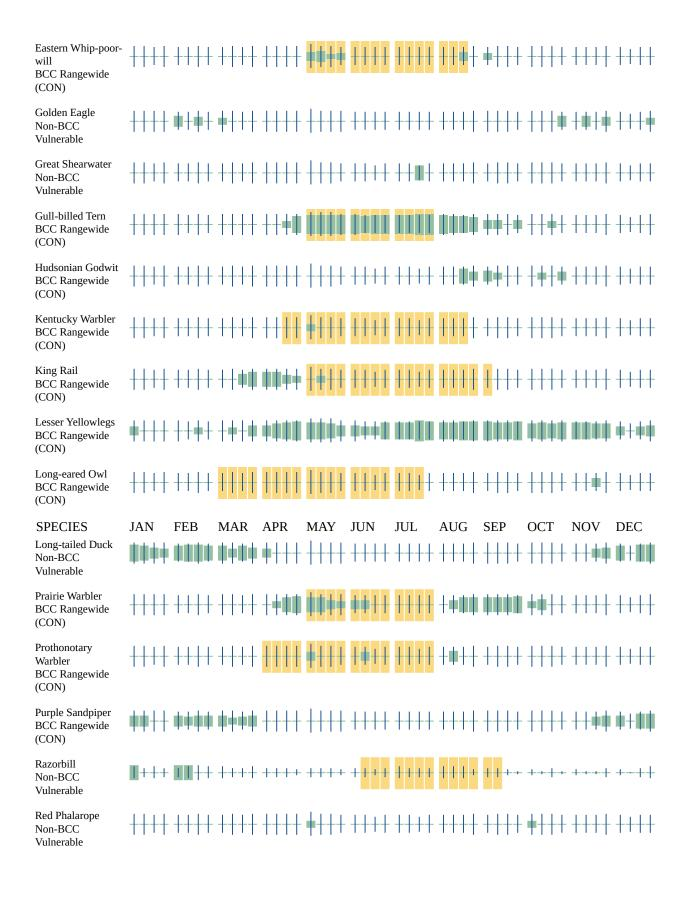
A week is marked as having no data if there were no survey events for that week.

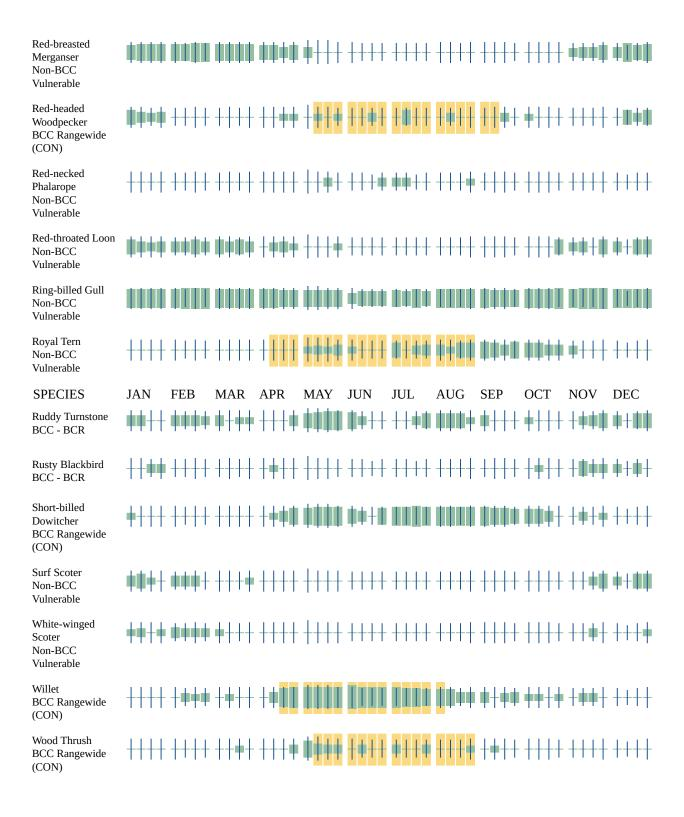
Survey Timeframe

Surveys from only the last 10 years are used in order to ensure delivery of currently relevant information. The exception to this is areas off the Atlantic coast, where bird returns are based on all years of available data, since data in these areas is currently much more sparse.









Additional information can be found using the following links:

Birds of Conservation Concern https://www.fws.gov/program/migratory-birds/species

Measures for avoiding and minimizing impacts to birds https://www.fws.gov/library/collections/avoiding-and-minimizing-incidental-take-migratory-birds

Nationwide conservation measures for birds https://www.fws.gov/sites/default/files/documents/nationwide-standard-conservation-measures.pdf

MIGRATORY BIRDS FAQ

Tell me more about conservation measures I can implement to avoid or minimize impacts to migratory birds.

Nationwide Conservation Measures describes measures that can help avoid and minimize impacts to all birds at any location year round. Implementation of these measures is particularly important when birds are most likely to occur in the project area. When birds may be breeding in the area, identifying the locations of any active nests and avoiding their destruction is a very helpful impact minimization measure. To see when birds are most likely to occur and be breeding in your project area, view the Probability of Presence Summary. Additional measures or permits may be advisable depending on the type of activity you are conducting and the type of infrastructure or bird species present on your project site.

What does IPaC use to generate the list of migratory birds that potentially occur in my specified location?

The Migratory Bird Resource List is comprised of USFWS <u>Birds of Conservation Concern</u> (<u>BCC</u>) and other species that may warrant special attention in your project location.

The migratory bird list generated for your project is derived from data provided by the <u>Avian Knowledge Network (AKN)</u>. The AKN data is based on a growing collection of <u>survey</u>, <u>banding</u>, <u>and citizen science datasets</u> and is queried and filtered to return a list of those birds reported as occurring in the 10km grid cell(s) which your project intersects, and that have been identified as warranting special attention because they are a BCC species in that area, an eagle (<u>Eagle Act</u> requirements may apply), or a species that has a particular vulnerability to offshore activities or development.

Again, the Migratory Bird Resource list includes only a subset of birds that may occur in your project area. It is not representative of all birds that may occur in your project area. To get a list of all birds potentially present in your project area, please visit the Rapid Avian Information Locator (RAIL) Tool.

What does IPaC use to generate the probability of presence graphs for the migratory birds potentially occurring in my specified location?

The probability of presence graphs associated with your migratory bird list are based on data provided by the <u>Avian Knowledge Network (AKN)</u>. This data is derived from a growing collection of <u>survey</u>, <u>banding</u>, <u>and citizen science datasets</u>.

Probability of presence data is continuously being updated as new and better information becomes available. To learn more about how the probability of presence graphs are produced and how to interpret them, go the Probability of Presence Summary and then click on the "Tell me about these graphs" link.

How do I know if a bird is breeding, wintering or migrating in my area?

02/23/2023

To see what part of a particular bird's range your project area falls within (i.e. breeding, wintering, migrating or year-round), you may query your location using the <u>RAIL Tool</u> and look at the range maps provided for birds in your area at the bottom of the profiles provided for each bird in your results. If a bird on your migratory bird species list has a breeding season associated with it, if that bird does occur in your project area, there may be nests present at some point within the timeframe specified. If "Breeds elsewhere" is indicated, then the bird likely does not breed in your project area.

What are the levels of concern for migratory birds?

Migratory birds delivered through IPaC fall into the following distinct categories of concern:

- 1. "BCC Rangewide" birds are <u>Birds of Conservation Concern</u> (BCC) that are of concern throughout their range anywhere within the USA (including Hawaii, the Pacific Islands, Puerto Rico, and the Virgin Islands);
- 2. "BCC BCR" birds are BCCs that are of concern only in particular Bird Conservation Regions (BCRs) in the continental USA; and
- 3. "Non-BCC Vulnerable" birds are not BCC species in your project area, but appear on your list either because of the Eagle Act requirements (for eagles) or (for non-eagles) potential susceptibilities in offshore areas from certain types of development or activities (e.g. offshore energy development or longline fishing).

Although it is important to try to avoid and minimize impacts to all birds, efforts should be made, in particular, to avoid and minimize impacts to the birds on this list, especially eagles and BCC species of rangewide concern. For more information on conservation measures you can implement to help avoid and minimize migratory bird impacts and requirements for eagles, please see the FAQs for these topics.

Details about birds that are potentially affected by offshore projects

For additional details about the relative occurrence and abundance of both individual bird species and groups of bird species within your project area off the Atlantic Coast, please visit the Northeast Ocean Data Portal. The Portal also offers data and information about other taxa besides birds that may be helpful to you in your project review. Alternately, you may download the bird model results files underlying the portal maps through the NOAA NCCOS Integrative Statistical Modeling and Predictive Mapping of Marine Bird Distributions and Abundance on the Atlantic Outer Continental Shelf project webpage.

Bird tracking data can also provide additional details about occurrence and habitat use throughout the year, including migration. Models relying on survey data may not include this information. For additional information on marine bird tracking data, see the <u>Diving Bird Study</u> and the <u>nanotag studies</u> or contact <u>Caleb Spiegel</u> or <u>Pam Loring</u>.

What if I have eagles on my list?

If your project has the potential to disturb or kill eagles, you may need to <u>obtain a permit</u> to avoid violating the Eagle Act should such impacts occur.

Proper Interpretation and Use of Your Migratory Bird Report

02/23/2023 12

The migratory bird list generated is not a list of all birds in your project area, only a subset of birds of priority concern. To learn more about how your list is generated, and see options for identifying what other birds may be in your project area, please see the FAQ "What does IPaC use to generate the migratory birds potentially occurring in my specified location". Please be aware this report provides the "probability of presence" of birds within the 10 km grid cell(s) that overlap your project; not your exact project footprint. On the graphs provided, please also look carefully at the survey effort (indicated by the black vertical bar) and for the existence of the "no data" indicator (a red horizontal bar). A high survey effort is the key component. If the survey effort is high, then the probability of presence score can be viewed as more dependable. In contrast, a low survey effort bar or no data bar means a lack of data and, therefore, a lack of certainty about presence of the species. This list is not perfect; it is simply a starting point for identifying what birds of concern have the potential to be in your project area, when they might be there, and if they might be breeding (which means nests might be present). The list helps you know what to look for to confirm presence, and helps guide you in knowing when to implement conservation measures to avoid or minimize potential impacts from your project activities, should presence be confirmed. To learn more about conservation measures, visit the FAQ "Tell me about conservation measures I can implement to avoid or minimize impacts to migratory birds" at the bottom of your migratory bird trust resources page.

02/23/2023

WETLANDS

Impacts to <u>NWI wetlands</u> and other aquatic habitats may be subject to regulation under Section 404 of the Clean Water Act, or other State/Federal statutes.

For more information please contact the Regulatory Program of the local <u>U.S. Army Corps of Engineers District</u>.

Please note that the NWI data being shown may be out of date. We are currently working to update our NWI data set. We recommend you verify these results with a site visit to determine the actual extent of wetlands on site.

THERE ARE NO WETLANDS WITHIN YOUR PROJECT AREA.

02/23/2023

IPAC USER CONTACT INFORMATION

Agency: Environmental Design & Research, Landscape Architecture, Engineering &

Environmental Services, D.P.C

Name: Jacqueline McMillen Address: 34 Northeast Drive

Address Line 2: Sute 1B City: Hershey State: PA Zip: 17033

Email jmcmillen@edrdpc.com

Phone: 7172981059



United States Department of the Interior



FISH AND WILDLIFE SERVICE

New Jersey Ecological Services Field Office 4 E. Jimmie Leeds Road, Suite 4 Galloway, NJ 08205

Phone: (609) 646-9310 Fax: (609) 646-0352

http://www.fws.gov/northeast/njfieldoffice/Endangered/consultation.html

In Reply Refer To: December 06, 2021

Consultation Code: 05E2NJ00-2022-SLI-0365

Event Code: 05E2NJ00-2022-E-01000 Project Name: Atlantic Shores - Cardiff

Subject: List of threatened and endangered species that may occur in your proposed project

location or may be affected by your proposed project

To Whom It May Concern:

The enclosed species list identifies threatened, endangered, proposed, and candidate species that may occur in your proposed action area and/or may be affected by your proposed project. This species list fulfills the requirements of the U.S. Fish and Wildlife Service (Service) under Section 7(c) of the Endangered Species Act (ESA) of 1973, as amended (16 U.S.C. 1531 *et seq.*)

If the enclosed list indicates that any listed species may be present in your action area, please visit the New Jersey Field Office consultation web page as the next step in evaluating potential project impacts: http://www.fws.gov/northeast/njfieldoffice/Endangered/consultation.html

On the New Jersey Field Office consultation web page you will find:

- habitat descriptions, survey protocols, and recommended best management practices for listed species;
- recommended procedures for submitting information to this office; and
- links to other Federal and State agencies, the Section 7 Consultation Handbook, the Service's wind energy guidelines, communication tower recommendations, the National Bald Eagle Management Guidelines, and other resources and recommendations for protecting wildlife resources.

The enclosed list may change as new information about listed species becomes available. As per Federal regulations at 50 CFR 402.12(e), the enclosed list is only valid for 90 days. Please return to the ECOS-IPaC website at regular intervals during project planning and implementation to obtain an updated species list. When using ECOS-IPaC, be careful about drawing the boundary of your Project Location. Remember that your action area under the ESA is not limited to just the footprint of the project. The action area also includes all areas that may be indirectly affected

through impacts such as noise, visual disturbance, erosion, sedimentation, hydrologic change, chemical exposure, reduced availability or access to food resources, barriers to movement, increased human intrusions or access, and all areas affected by reasonably forseeable future that would not occur without ("but for") the project that is currently being proposed.

We appreciate your concern for threatened and endangered species. The Service encourages Federal and non-Federal project proponents to consider listed, proposed, and candidate species early in the planning process. Feel free to contact this office if you would like more information or assistance evaluating potential project impacts to federally listed species or other wildlife resources. Please include the Consultation Tracking Number in the header of this letter with any correspondence about your project.

Attachment(s):

- Official Species List
- USFWS National Wildlife Refuges and Fish Hatcheries
- Migratory Birds
- Wetlands

Official Species List

This list is provided pursuant to Section 7 of the Endangered Species Act, and fulfills the requirement for Federal agencies to "request of the Secretary of the Interior information whether any species which is listed or proposed to be listed may be present in the area of a proposed action".

This species list is provided by:

12/06/2021

New Jersey Ecological Services Field Office 4 E. Jimmie Leeds Road, Suite 4 Galloway, NJ 08205 (609) 646-9310

Project Summary

Consultation Code: 05E2NJ00-2022-SLI-0365

Event Code: Some(05E2NJ00-2022-E-01000)

Project Name: Atlantic Shores - Cardiff

Project Type: DEVELOPMENT

Project Description: O&M Facility Location for the Atlantic Shores Project

Project Location:

Approximate location of the project can be viewed in Google Maps: https://www.google.com/maps/@39.376019400000004, 74.42896990044565, 14z



Counties: Atlantic County, New Jersey

Endangered Species Act Species

There is a total of 3 threatened, endangered, or candidate species on this species list.

Species on this list should be considered in an effects analysis for your project and could include species that exist in another geographic area. For example, certain fish may appear on the species list because a project could affect downstream species.

IPaC does not display listed species or critical habitats under the sole jurisdiction of NOAA Fisheries¹, as USFWS does not have the authority to speak on behalf of NOAA and the Department of Commerce.

See the "Critical habitats" section below for those critical habitats that lie wholly or partially within your project area under this office's jurisdiction. Please contact the designated FWS office if you have questions.

NOAA Fisheries, also known as the National Marine Fisheries Service (NMFS), is an
office of the National Oceanic and Atmospheric Administration within the Department of
Commerce.

Birds

NAME STATUS

Piping Plover Charadrius melodus

Threatened

 $Population: [At lantic \ Coast \ and \ Northern \ Great \ Plains \ populations] \ - \ Wherever \ found, \ except$

those areas where listed as endangered.

There is **final** critical habitat for this species. The location of the critical habitat is not available.

Species profile: https://ecos.fws.gov/ecp/species/6039

Red Knot Calidris canutus rufa

Threatened

There is **proposed** critical habitat for this species. The location of the critical habitat is not

available.

Species profile: https://ecos.fws.gov/ecp/species/1864

Flowering Plants

NAME STATUS

Seabeach Amaranth Amaranthus pumilus

Threatened

No critical habitat has been designated for this species. Species profile: https://ecos.fws.gov/ecp/species/8549

Critical habitats

THERE ARE NO CRITICAL HABITATS WITHIN YOUR PROJECT AREA UNDER THIS OFFICE'S JURISDICTION.

USFWS National Wildlife Refuge Lands And Fish Hatcheries

Any activity proposed on lands managed by the <u>National Wildlife Refuge</u> system must undergo a 'Compatibility Determination' conducted by the Refuge. Please contact the individual Refuges to discuss any questions or concerns.

THERE ARE NO REFUGE LANDS OR FISH HATCHERIES WITHIN YOUR PROJECT AREA.

Migratory Birds

Certain birds are protected under the Migratory Bird Treaty Act¹ and the Bald and Golden Eagle Protection Act².

Any person or organization who plans or conducts activities that may result in impacts to migratory birds, eagles, and their habitats should follow appropriate regulations and consider implementing appropriate conservation measures, as described <u>below</u>.

- 1. The Migratory Birds Treaty Act of 1918.
- 2. The Bald and Golden Eagle Protection Act of 1940.
- 3. 50 C.F.R. Sec. 10.12 and 16 U.S.C. Sec. 668(a)

The birds listed below are birds of particular concern either because they occur on the USFWS
Birds of Conservation Concern (BCC) list or warrant special attention in your project location.

To learn more about the levels of concern for birds on your list and how this list is generated, see the FAQ below. This is not a list of every bird you may find in this location, nor a guarantee that every bird on this list will be found in your project area. To see exact locations of where birders and the general public have sighted birds in and around your project area, visit the E-bird data
mapping tool (Tip: enter your location, desired date range and a species on your list). For projects that occur off the Atlantic Coast, additional maps and models detailing the relative occurrence and abundance of bird species on your list are available. Links to additional information about Atlantic Coast birds, and other important information about your migratory bird list, including how to properly interpret and use your migratory bird report, can be found below.

For guidance on when to schedule activities or implement avoidance and minimization measures to reduce impacts to migratory birds on your list, click on the PROBABILITY OF PRESENCE SUMMARY at the top of your list to see when these birds are most likely to be present and breeding in your project area.

NAME	BREEDING SEASON
Black Scoter <i>Melanitta nigra</i> This is not a Bird of Conservation Concern (BCC) in this area, but warrants attention because of the Eagle Act or for potential susceptibilities in offshore areas from certain types of development or activities.	Breeds elsewhere
Brown Pelican <i>Pelecanus occidentalis</i> This is not a Bird of Conservation Concern (BCC) in this area, but warrants attention because of the Eagle Act or for potential susceptibilities in offshore areas from certain types of development or activities.	Breeds Jan 15 to Sep 30

Event Code: 05E2NJ00-2022-E-01000

NAME	BREEDING SEASON
Common Eider <i>Somateria mollissima</i> This is not a Bird of Conservation Concern (BCC) in this area, but warrants attention because of the Eagle Act or for potential susceptibilities in offshore areas from certain types of development or activities.	Breeds Jun 1 to Sep 30
Common Loon <i>gavia immer</i> This is not a Bird of Conservation Concern (BCC) in this area, but warrants attention because of the Eagle Act or for potential susceptibilities in offshore areas from certain types of development or activities. https://ecos.fws.gov/ecp/species/4464	Breeds Apr 15 to Oct 31
Double-crested Cormorant <i>phalacrocorax auritus</i> This is not a Bird of Conservation Concern (BCC) in this area, but warrants attention because of the Eagle Act or for potential susceptibilities in offshore areas from certain types of development or activities. https://ecos.fws.gov/ecp/species/3478	Breeds Apr 20 to Aug 31
Long-tailed Duck <i>Clangula hyemalis</i> This is not a Bird of Conservation Concern (BCC) in this area, but warrants attention because of the Eagle Act or for potential susceptibilities in offshore areas from certain types of development or activities. https://ecos.fws.gov/ecp/species/7238	Breeds elsewhere
Red-breasted Merganser <i>Mergus serrator</i> This is not a Bird of Conservation Concern (BCC) in this area, but warrants attention because of the Eagle Act or for potential susceptibilities in offshore areas from certain types of development or activities.	Breeds elsewhere
Red-throated Loon <i>Gavia stellata</i> This is not a Bird of Conservation Concern (BCC) in this area, but warrants attention because of the Eagle Act or for potential susceptibilities in offshore areas from certain types of development or activities.	Breeds elsewhere
Ring-billed Gull <i>Larus delawarensis</i> This is not a Bird of Conservation Concern (BCC) in this area, but warrants attention because of the Eagle Act or for potential susceptibilities in offshore areas from certain types of development or activities.	Breeds elsewhere
Royal Tern <i>Thalasseus maximus</i> This is not a Bird of Conservation Concern (BCC) in this area, but warrants attention because of the Eagle Act or for potential susceptibilities in offshore areas from certain types of development or activities.	Breeds Apr 15 to Aug 31
Surf Scoter <i>Melanitta perspicillata</i> This is not a Bird of Conservation Concern (BCC) in this area, but warrants attention because of the Eagle Act or for potential susceptibilities in offshore areas from certain types of development or activities.	Breeds elsewhere

NAME BREEDING SEASON

White-winged Scoter *Melanitta fusca*

Breeds elsewhere

This is not a Bird of Conservation Concern (BCC) in this area, but warrants attention because of the Eagle Act or for potential susceptibilities in offshore areas from certain types of development or activities.

Probability Of Presence Summary

The graphs below provide our best understanding of when birds of concern are most likely to be present in your project area. This information can be used to tailor and schedule your project activities to avoid or minimize impacts to birds. Please make sure you read and understand the FAQ "Proper Interpretation and Use of Your Migratory Bird Report" before using or attempting to interpret this report.

Probability of Presence (■)

Each green bar represents the bird's relative probability of presence in the 10km grid cell(s) your project overlaps during a particular week of the year. (A year is represented as 12 4-week months.) A taller bar indicates a higher probability of species presence. The survey effort (see below) can be used to establish a level of confidence in the presence score. One can have higher confidence in the presence score if the corresponding survey effort is also high.

How is the probability of presence score calculated? The calculation is done in three steps:

- 1. The probability of presence for each week is calculated as the number of survey events in the week where the species was detected divided by the total number of survey events for that week. For example, if in week 12 there were 20 survey events and the Spotted Towhee was found in 5 of them, the probability of presence of the Spotted Towhee in week 12 is 0.25.
- 2. To properly present the pattern of presence across the year, the relative probability of presence is calculated. This is the probability of presence divided by the maximum probability of presence across all weeks. For example, imagine the probability of presence in week 20 for the Spotted Towhee is 0.05, and that the probability of presence at week 12 (0.25) is the maximum of any week of the year. The relative probability of presence on week 12 is 0.25/0.25 = 1; at week 20 it is 0.05/0.25 = 0.2.
- 3. The relative probability of presence calculated in the previous step undergoes a statistical conversion so that all possible values fall between 0 and 10, inclusive. This is the probability of presence score.

Breeding Season (

Yellow bars denote a very liberal estimate of the time-frame inside which the bird breeds across its entire range. If there are no yellow bars shown for a bird, it does not breed in your project area.

Survey Effort (|)

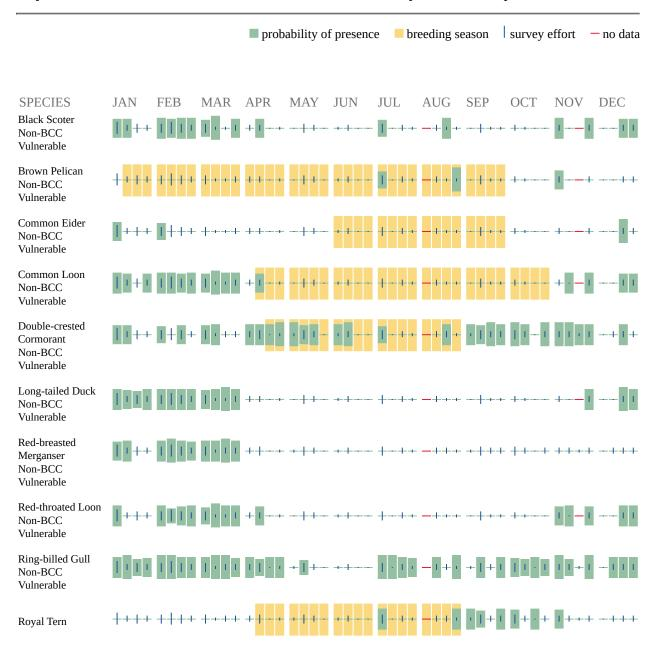
Vertical black lines superimposed on probability of presence bars indicate the number of surveys performed for that species in the 10km grid cell(s) your project area overlaps. The number of surveys is expressed as a range, for example, 33 to 64 surveys.

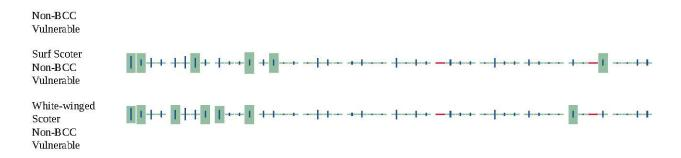
No Data (-)

A week is marked as having no data if there were no survey events for that week.

Survey Timeframe

Surveys from only the last 10 years are used in order to ensure delivery of currently relevant information. The exception to this is areas off the Atlantic coast, where bird returns are based on all years of available data, since data in these areas is currently much more sparse.





Additional information can be found using the following links:

- Birds of Conservation Concern http://www.fws.gov/birds/management/managed-species/birds-of-conservation-concern.php
- Measures for avoiding and minimizing impacts to birds http://www.fws.gov/birds/management/project-assessment-tools-and-guidance/conservation-measures.php
- Nationwide conservation measures for birds http://www.fws.gov/migratorybirds/pdf/ management/nationwidestandardconservationmeasures.pdf

Migratory Birds FAQ

Tell me more about conservation measures I can implement to avoid or minimize impacts to migratory birds.

<u>Nationwide Conservation Measures</u> describes measures that can help avoid and minimize impacts to all birds at any location year round. Implementation of these measures is particularly important when birds are most likely to occur in the project area. When birds may be breeding in the area, identifying the locations of any active nests and avoiding their destruction is a very helpful impact minimization measure. To see when birds are most likely to occur and be breeding in your project area, view the Probability of Presence Summary. <u>Additional measures</u> or <u>permits</u> may be advisable depending on the type of activity you are conducting and the type of infrastructure or bird species present on your project site.

What does IPaC use to generate the migratory birds potentially occurring in my specified location?

The Migratory Bird Resource List is comprised of USFWS <u>Birds of Conservation Concern</u> (<u>BCC</u>) and other species that may warrant special attention in your project location.

The migratory bird list generated for your project is derived from data provided by the <u>Avian Knowledge Network (AKN)</u>. The AKN data is based on a growing collection of <u>survey</u>, <u>banding</u>, <u>and citizen science datasets</u> and is queried and filtered to return a list of those birds reported as occurring in the 10km grid cell(s) which your project intersects, and that have been identified as warranting special attention because they are a BCC species in that area, an eagle (<u>Eagle Act</u> requirements may apply), or a species that has a particular vulnerability to offshore activities or development.

12/06/2021

Again, the Migratory Bird Resource list includes only a subset of birds that may occur in your project area. It is not representative of all birds that may occur in your project area. To get a list of all birds potentially present in your project area, please visit the <u>AKN Phenology Tool</u>.

What does IPaC use to generate the probability of presence graphs for the migratory birds potentially occurring in my specified location?

The probability of presence graphs associated with your migratory bird list are based on data provided by the <u>Avian Knowledge Network (AKN)</u>. This data is derived from a growing collection of <u>survey</u>, <u>banding</u>, <u>and citizen science datasets</u>.

Probability of presence data is continuously being updated as new and better information becomes available. To learn more about how the probability of presence graphs are produced and how to interpret them, go the Probability of Presence Summary and then click on the "Tell me about these graphs" link.

How do I know if a bird is breeding, wintering, migrating or present year-round in my project area?

To see what part of a particular bird's range your project area falls within (i.e. breeding, wintering, migrating or year-round), you may refer to the following resources: The Cornell Lab of Ornithology All About Birds Bird Guide, or (if you are unsuccessful in locating the bird of interest there), the Cornell Lab of Ornithology Neotropical Birds guide. If a bird on your migratory bird species list has a breeding season associated with it, if that bird does occur in your project area, there may be nests present at some point within the timeframe specified. If "Breeds elsewhere" is indicated, then the bird likely does not breed in your project area.

What are the levels of concern for migratory birds?

Migratory birds delivered through IPaC fall into the following distinct categories of concern:

- 1. "BCC Rangewide" birds are <u>Birds of Conservation Concern</u> (BCC) that are of concern throughout their range anywhere within the USA (including Hawaii, the Pacific Islands, Puerto Rico, and the Virgin Islands);
- 2. "BCC BCR" birds are BCCs that are of concern only in particular Bird Conservation Regions (BCRs) in the continental USA; and
- 3. "Non-BCC Vulnerable" birds are not BCC species in your project area, but appear on your list either because of the Eagle Act requirements (for eagles) or (for non-eagles) potential susceptibilities in offshore areas from certain types of development or activities (e.g. offshore energy development or longline fishing).

Although it is important to try to avoid and minimize impacts to all birds, efforts should be made, in particular, to avoid and minimize impacts to the birds on this list, especially eagles and BCC species of rangewide concern. For more information on conservation measures you can implement to help avoid and minimize migratory bird impacts and requirements for eagles, please see the FAQs for these topics.

Details about birds that are potentially affected by offshore projects

For additional details about the relative occurrence and abundance of both individual bird species and groups of bird species within your project area off the Atlantic Coast, please visit the Northeast Ocean Data Portal. The Portal also offers data and information about other taxa besides

birds that may be helpful to you in your project review. Alternately, you may download the bird model results files underlying the portal maps through the <u>NOAA NCCOS Integrative Statistical Modeling and Predictive Mapping of Marine Bird Distributions and Abundance on the Atlantic Outer Continental Shelf project webpage.</u>

Bird tracking data can also provide additional details about occurrence and habitat use throughout the year, including migration. Models relying on survey data may not include this information. For additional information on marine bird tracking data, see the <u>Diving Bird Study</u> and the <u>nanotag studies</u> or contact <u>Caleb Spiegel</u> or <u>Pam Loring</u>.

What if I have eagles on my list?

If your project has the potential to disturb or kill eagles, you may need to <u>obtain a permit</u> to avoid violating the Eagle Act should such impacts occur.

Proper Interpretation and Use of Your Migratory Bird Report

The migratory bird list generated is not a list of all birds in your project area, only a subset of birds of priority concern. To learn more about how your list is generated, and see options for identifying what other birds may be in your project area, please see the FAQ "What does IPaC use to generate the migratory birds potentially occurring in my specified location". Please be aware this report provides the "probability of presence" of birds within the 10 km grid cell(s) that overlap your project; not your exact project footprint. On the graphs provided, please also look carefully at the survey effort (indicated by the black vertical bar) and for the existence of the "no data" indicator (a red horizontal bar). A high survey effort is the key component. If the survey effort is high, then the probability of presence score can be viewed as more dependable. In contrast, a low survey effort bar or no data bar means a lack of data and, therefore, a lack of certainty about presence of the species. This list is not perfect; it is simply a starting point for identifying what birds of concern have the potential to be in your project area, when they might be there, and if they might be breeding (which means nests might be present). The list helps you know what to look for to confirm presence, and helps guide you in knowing when to implement conservation measures to avoid or minimize potential impacts from your project activities, should presence be confirmed. To learn more about conservation measures, visit the FAQ "Tell me about conservation measures I can implement to avoid or minimize impacts to migratory birds" at the bottom of your migratory bird trust resources page.

Wetlands

Impacts to <u>NWI wetlands</u> and other aquatic habitats may be subject to regulation under Section 404 of the Clean Water Act, or other State/Federal statutes.

For more information please contact the Regulatory Program of the local <u>U.S. Army Corps of Engineers District</u>.

Please note that the NWI data being shown may be out of date. We are currently working to update our NWI data set. We recommend you verify these results with a site visit to determine the actual extent of wetlands on site.

WETLAND INFORMATION WAS NOT AVAILABLE WHEN THIS SPECIES LIST WAS GENERATED. PLEASE VISIT <u>HTTPS://WWW.FWS.GOV/WETLANDS/DATA/MAPPER.HTML</u> OR CONTACT THE FIELD OFFICE FOR FURTHER INFORMATION.

Mail Code 501-04 Department of Environmental Protection New Jersey Forest Service Office of Natural Lands Management P.O. Box 420 Trenton, New Jersey 08625-0420 Tel. (609) 984-1339 Fax. (609) 984-1427

Invoice

ADDITION OF THE PARTY OF THE PA	en en proportioners con control contr			
		Date		Invoice #
		12/7/2020		20596
Bill to: EDR 121 Midland Roa Wrightstown, PA		Forward wi	e of Natural Land th a copy of this	statement to:
				Jersey 08625-0420
Quantity (hrs.)	Description	4	Rate (per hr.)	Amount
1	Natural Heritage Database search for information of rare species and ecolo communities. Project: 20-3907445-20596		\$ 70.00	\$ 70.00
Scott McBurney Project Name: C	ardiff Onshore Cable Route and Substa	ations	Total	\$ 70.00



State of New Jersey

MAIL CODE 501-04
DEPARTMENT OF ENVIRONMENTAL PROTECTION
DIVISION OF PARKS & FORESTRY
NEW JERSEY FOREST SERVICE
OFFICE OF NATURAL LANDS MANAGEMENT
P.O. BOX 420
TRENTON, NJ 08625-0420

Tel. (609) 984-1339 Fax (609) 984-0427

CATHERINE R. McCABE

Commissioner

SHEILA Y, OLIVER

Lt. Governor

Governor

PHILIP D. MURPHY

December 7, 2020

Scott McBurney EDR 121 Midland Road Wrightstown, PA 18940

Re: Cardiff Onshore Cable Route and Substations

Egg Harbor Township, Pleasantville and Atlantic Cities, Atlantic County

Dear Mr. McBurney.

Thank you for your data request regarding rare species information for the above referenced project site.

Searches of the Natural Heritage Database and the Landscape Project (Version 3.3) are based on a representation of the boundaries of your project site in our Geographic Information System (GIS). We make every effort to accurately transfer your project bounds from the topographic map(s) submitted with the Natural Heritage Data Request Form into our Geographic Information System. We do not typically verify that your project bounds are accurate, or check them against other sources.

We have checked the Landscape Project habitat mapping and the Biotics Database for occurrences of any rare wildlife species or wildlife habitat on the referenced site. The Natural Heritage Database was searched for occurrences of rare plant species or ecological communities that may be on the project site. Please refer to Table 1 (attached) to determine if any rare plant species, ecological communities, or rare wildlife species or wildlife habitat are documented on site. A detailed report is provided for each category coded as 'Yes' in Table 1.

We have also checked the Landscape Project habitat mapping and Biotics Database for occurrences of rare wildlife species or wildlife habitat in the immediate vicinity (within ¼ mile) of the referenced site. Additionally, the Natural Heritage Database was checked for occurrences of rare plant species or ecological communities within ¼ mile of the site. Please refer to Table 2 (attached) to determine if any rare plant species, ecological communities, or rare wildlife species or wildlife habitat are documented within the immediate vicinity of the site. Detailed reports are provided for all categories coded as 'Y es' in Table 2. These reports may include species that have also been documented on the project site.

We have also checked the Landscape Project habitat mapping and Biotics Database for all occurrences of rare wildlife species or wildlife habitat within one mile of the referenced site. Please refer to Table 3 (attached) to determine if any rare wildlife species or wildlife habitat is documented within one mile of the project site. Detailed reports are provided for each category coded as 'Yes' in Table 3. These reports may include species that have also been documented on the project site.

For requests submitted in order to make a riparian zone width determination as part of a Flood Hazard Area Control Act (FHACA) rule application, we report records for all rare plant species and ecological communities tracked by the Natural Heritage Program that may be on, or in the immediate vicinity of, your project site. A subset of these plant species are also covered by the FHACA rules when the records are located within one mile of the project site. One mile searches for FHACA plant species will only report precisely located occurrences for those wetland plant species identified under the FHACA regulations as being critically dependent on the watercourse. Please refer to Table 3 (attached) to determine if any precisely located rare wetland plant species covered by the FHACA rules have been documented. Detailed reports are

provided for each category coded as "Yes" in Table 3. These reports may include species that have also been documented on, or in the immediate vicinity of, the project site.

The Natural Heritage Program reviews its data periodically to identify priority sites for natural diversity in the State. Included as priority sites are some of the State's best habitats for rare and endangered species and ecological communities. Please refer to Tables 1, 2 and 3 (attached) to determine if any priority sites are located on, in the immediate vicinity, or within one mile of the project site.

A list of rare plant species and ecological communities that have been documented from the county (or counties), referenced above, can be downloaded from http://www.state.nj.us/dep/parksandforests/natural/heritage/countylist.html. If suitable habitat is present at the project site, the species in that list have potential to be present.

Status and rank codes used in the tables and lists are defined in EXPLANA HON OF CODES USED IN NA HURAL HERHAGE REPORTS, which can be downloaded from http://www.state.nj.us/dep/parksandforests/natural/heritage/nhpcodes 2010.pdf.

Beginning May 9, 2017, the Natural Heritage Program reports for wildlife species will utilize data from Landscape Project Version 3.3. If you have questions concerning the wildlife records or wildlife species mentioned in this response, we recommend that you visit the interactive web application at the following URL, https://njdep.maps.arcgis.com/apps/webappviewer/index.html?id=0e6a44098c524ed99bf739953cb4d4c7, or contact the Division of Fish and Wildlife, Endangered and Nongame Species Program at (609) 292-9400.

For additional information regarding any Federally listed plant or animal species, please contact the U.S. Fish & Wildlife Service, New Jersey Field Office at http://www.fws.gov/northeast/njfieldoffice/endangered/consultation.html.

PLEASE SEE 'CAUTIONS AND RESTRICTIONS ON NHP DATA', which can be downloaded from http://www.state.nj.us/dep/parksandforests/natural/heritage/newcaution2008.pdf.

Thank you for consulting the Natural Heritage Program. The attached invoice details the payment due for processing this data request. Feel free to contact us again regarding any future data requests.

Sincerely,

Robert J. Cartica Administrator

c: NHP File No. 20-3907445-20596

Table 1: On Site Data Request Search Results (6 Possible Reports)

Report Name	<u>Included</u>	Number of Pages
1. Possibly on Project Site Based on Search of Natural Heritage Database: Rare Plant Species and Ecological Communities Currently Recorded in the New Jersey Natural Heritage Database	No	0 pages included
2. Natural Heritage Priority Sites On Site	No	0 pages included
3. Rare Wildlife Species or Wildlife Habitat on the Project Site Based on Search of Landscape Project 3.3 Species Based Patches	Yes	2 page(s) included
4. Vernal Pool Habitat on the Project Site Based on Search of Landscape Project 3.3	No	0 pages included
5. Rare Wildlife Species or Wildlife Habitat on the Project Site Based on Search of Landscape Project 3.3 Stream Habitat File	No	0 pages included
6. Other Animal Species On the Project Site Based on Additional Species Tracked by Endangered and Nongame Species Program	No	0 pages included

Page 1 of 1

Monday, December 7, 2020

Rare Wildlife Species or Wildlife Habitat on the Project Site Based on Search of Landscape Project 3.3 Species Based Patches

Class	Common Name	Scientific Name	Feature Type	Rank	Federal Protection Status	State Protection Status	Grank	Srank
Amphibia								
	Pine Barrens Treefrog	Hyla andersonii	Breeding Sighting	3	NA	State Threatened	G4	S2
Aves								
	Bald Eagle	Haliaeetus leucocephalus	Foraging	4	NA	State Endangered	G5	S1B,S2N
	Barred Owl	Strix varia	Breeding Sighting	3	NA	State Threatened	G5	S2B,S2N
	Barred Owl	Strix varia	Non-breeding Sighting	3	NA	State Threatened	G5	S2B,S2N
	Black Skimmer	Rynchops niger	Foraging	4	NA	State Endangered	G5	S1B,S1N
	Black-crowned Night- heron	Nycticorax nycticorax	Foraging	3	NA	State Threatened	G5	S2B,S3N
	Caspian Tern	Hydroprogne caspia	Foraging	2	NA	Special Concern	G5	S3B,S4N
	Cattle Egret	Bubulcus ibis	Foraging	3	NA	State Threatened	G5	S2B,S3N
	Common Tern	Sterna hirundo	Foraging	2	NA	Special Concern	G5	S3B,S4N
	Common Tern	Sterna hirundo	Nesting Colony	2	NA	Special Concern	G5	S3B,S4N
	Glossy Ibis	Plegadis falcinellus	Foraging	2	NA	Special Concern	G5	S3B,S4N
	Great Blue Heron	Ardea herodias	Foraging	2	NA	Special Concern	G5	S3B,S4N
	Gull-billed Tern	Gelochelidon nilotica	Foraging	2	NA	Special Concern	G5	S3B,S3N

Rare Wildlife Species or Wildlife Habitat on the Project Site Based on Search of Landscape Project 3.3 Species Based Patches

Class	Common Name	Scientific Name	Feature Type	Rank	Federal Protection Status	State Protection Status	Grank	Srank
	Gull-billed Tern	Gelochelidon nilotica	Nesting Colony	2	NA	Special Concern	G5	S3B,S3N
	Least Tern	Sternula antillarum	Foraging	4	NA	State Endangered	G4	S1B,S1N
	Little Blue Heron	Egretta caerulea	Foraging	2	NA	Special Concern	G5	S3B,S3N
	Osprey	Pandion haliaetus	Foraging	3	NA	State Threatened	G5	S2B,S4N
	Osprey	Pandion haliaetus	Nest	3	NA	State Threatened	G5	S2B,S4N
	Peregrine Falcon	Falco peregrinus	Urban Nest	4	NA	State Endangered	G4	S1B,S3N
	Snowy Egret	Egretta thula	Foraging	2	NA	Special Concern	G5	S3B,S4N
	Tricolored Heron	Egretta tricolor	Foraging	2	NA	Special Concern	G5	S3B,S3N
	Worm-eating Warbler	Helmitheros vermivorum	Breeding Sighting	2	NA	Special Concern	G5	S3B,S4N
	Yellow-crowned Night- heron	Nyctanassa violacea	Foraging	3	NA	State Threatened	G5	S2B,S2N
Mammalia								
	Northern Myotis	Myotis septentrionalis	Active Season Sighting	5	Federally Listed Threatened	NA	G1G2	S1
Reptilia	Spotted Turtle	Clemmys guttata	Occupied Habitat	2	NA	Special Concern	G5	S3

Monday, December 7, 2020 NHP File No.:20-3907445-20596

Table 2: Vicinity Data Request Search Results (6 possible reports)

Report Name	<u>Included</u>	Number of Pages
1. Immediate Vicinity of the Project Site Based on Search of Natural Heritage Database: Rare Plant Species and Ecological Communities Currently Recorded in the New Jersey Natural Heritage Database	No	0 pages included
2. Natural Heritage Priority Sites within the Immediate Vicinity	No	0 pages included
3. Rare Wildlife Species or Wildlife Habitat Within the Immediate Vicinity of the Project Site Based on Search of Landscape Project 3.3 Species Based Patches	Yes	3 page(s) included
4. Vernal Pool Habitat In the Immediate Vicinity of Project Site Based on Search of Landscape Project 3.3	Yes	1 page(s) included
5. Rare Wildlife Species or Wildlife Habitat In the Immediate Vicinity of the Project Site Based on Search of Landscape Project 3.3 Stream Habitat File	No	0 pages included
6. Other Animal Species In the Immediate Vicinity of the Project Site Based on Additional Species Tracked by Endangered and Nongame Species Program	No	0 pages included

Page 1 of 1

Rare Wildlife Species or Wildlife Habitat Within the Immediate Vicinity of the Project Site Based on Search of Landscape Project 3.3 Species Based Patches

Class	Common Name	Scientific Name	Feature Type	Rank	Federal Protection Status	State Protection Status	Grank	Srank
Amphibia								
	Pine Barrens Treefrog	Hyla andersonii	Breeding Sighting	3	NA	State Threatened	G4	S2
	Pine Barrens Treefrog	Hyla andersonii	Occupied Habitat	3	NA	State Threatened	G4	S2
Aves								
	Bald Eagle	Haliaeetus leucocephalus	Foraging	4	NA	State Endangered	G5	S1B,S2N
	Barred Owl	Strix varia	Breeding Sighting	3	NA	State Threatened	G5	S2B,S2N
	Barred Owl	Strix varia	Non-breeding Sighting	3	NA	State Threatened	G5	S2B,S2N
	Black Skimmer	Rynchops niger	Foraging	4	NA	State Endangered	G5	S1B,S1N
	Black-crowned Night- heron	Nycticorax nycticorax	Foraging	3	NA	State Threatened	G5	S2B,S3N
	Black-crowned Night- heron	Nycticorax nycticorax	Nesting Colony	3	NA	State Threatened	G5	S2B,S3N
	Caspian Tern	Hydroprogne caspia	Foraging	2	NA	Special Concern	G5	S3B,S4N
	Cattle Egret	Bubulcus ibis	Foraging	3	NA	State Threatened	G5	S2B,S3N
	Common Tern	Sterna hirundo	Foraging	2	NA	Special Concern	G5	S3B,S4N
	Common Tern	Sterna hirundo	Nesting Colony	2	NA	Special Concern	G5	S3B,S4N
	Glossy Ibis	Plegadis falcinellus	Foraging	2	NA	Special Concern	G5	S3B,S4N
	Great Blue Heron	Ardea herodias	Foraging	2	NA	Special Concern	G5	S3B,S4N

Rare Wildlife Species or Wildlife Habitat Within the Immediate Vicinity of the Project Site Based on Search of Landscape Project 3.3 Species Based Patches

Class	Common Name	Scientific Name	Feature Type	Rank	Federal Protection Status	State Protection Status	Grank	Srank
1	Gull-billed Tern	Gelochelidon nilotica	Foraging	2	NA	Special Concern	G5	S3B,S3N
	Gull-billed Tern	Gelochelidon nilotica	Nesting Colony	2	NA	Special Concern	G5	S3B,S3N
	Least Tern	Sternula antillarum	Foraging	4	NA	State Endangered	G4	S1B,S1N
	Little Blue Heron	Egretta caerulea	Foraging	2	NA	Special Concern	G5	S3B,S3N
	Northern Harrier	Circus cyaneus	Breeding Sighting	4	NA	State Endangered	G5	S1B,S3N
	Osprey	Pandion haliaetus	Foraging	3	NA	State Threatened	G5	S2B,S4N
	Osprey	Pandion haliaetus	Nest	3	NA	State Threatened	G5	S2B,S4N
	Peregrine Falcon	Falco peregrinus	Urban Nest	4	NA	State Endangered	G4	S1B,S3N
	Snowy Egret	Egretta thula	Foraging	2	NA	Special Concern	G5	S3B,S4N
	Snowy Egret	Egretta thula	Nesting Colony	2	NA	Special Concern	G5	S3B,S4N
	Tricolored Heron	Egretta tricolor	Foraging	2	NA	Special Concern	G5	S3B,S3N
	Wood Thrush	Hylocichla mustelina	Breeding Sighting	2	NA	Special Concern	G4	S3B,S4N
	Worm-eating Warbler	Helmitheros vermivorum	Breeding Sighting	2	NA	Special Concern	G5	S3B,S4N
	Yellow-crowned Night-heron	Nyctanassa violacea	Foraging	3	NA	State Threatened	G5	S2B,S2N
	Yellow-crowned Night-heron	Nyctanassa violacea	Nesting Colony	3	NA	State Threatened	G5	S2B,S2N

Monday, December 7, 2020

NHP File No.:20-3907445-20596

Rare Wildlife Species or Wildlife Habitat Within the Immediate Vicinity of the Project Site Based on Search of Landscape Project 3.3 Species Based Patches

Class	Common Name	Scientific Name	Feature Type	Rank	Federal Protection Status	State Protection Status	Grank	Srank
Mammalia								
	Fin Whale	Balaenoptera physalus	Live Individual Sighting	5	Federally Listed Endangered	State Endangered	G3G4	S1
	Humpback Whale	Megaptera novaeangliae	Live Individual Sighting	5	Federally Listed Endangered	State Endangered	G4	S1
	North Atlantic Right Whale	Eubalaena glacialis	Live Individual Sighting	5	Federally Listed Endangered	State Endangered	G1	S1
	Northern Myotis	Myotis septentrionalis	Active Season Sighting	5	Federally Listed Threatened	NA	G1G2	S1
Reptilia								
	Atlantic Leatherback	Dermochelys coriacea	Occupied Habitat	5	Federally Listed Endangered	State Endangered	G2	S1
	Atlantic Loggerhead	Caretta caretta	Occupied Habitat	5	Federally Listed Threatened	State Endangered	G3	S1
	Spotted Turtle	Clemmys guttata	Occupied Habitat	2	NA	Special Concern	G5	S3

Page 3 of 3

Vernal Pool Habitat In the Immediate Vicinity of Project Site Based on Search of Landscape Project 3.3

Vernal Pool Habitat Type

Vernal Pool Habitat ID

Potential vernal habitat area 254

Total number of records: 1

Table 3: Within 1 Mile for Riparian Zone Width Determination (6 possible reports)

Report Name	<u>Included</u>	Number of Pages
1. Rare Plant Species Occurrences for Riparian Zone Width Determination (Flood Hazard Area Control Act Rule Appplication) - Within One Mile of the Project Site Based on Search of Natural Heritage Database	Yes	1 page(s) included
2. Natural Heritage Priority Sites for Riparian Zone Width Determination - Within One Mile of the Project Site	No	0 pages included
3. Rare Wildlife Species or Wildlife Habitat for Riparian Zone Width Determination - Within One Mile of the Project Site Based on Search of Landscape Project 3.3 Species Based Patches	Yes	4 page(s) included
4. Vernal Pool Habitat for Riparian Zone Width Determination - Within One Mile of the Project Site Based on Search of Landscape Project 3.3	Yes	1 page(s) included
5. Rare Wildlife Species or Wildlife Habitat for Riparian Zone Width Determination - Within One Mile of the Project Site Based on Search of Landscape Project 3.3 Stream Habitat File	No	0 pages included
6. Other Animal Species for Riparian Zone Width Determination - Within One Mile of the Project Site Based on Additional Species Tracked by Endangered and Nongame Species Program	Yes	1 page(s) included

Page 1 of 1

NHP File No.: 20-3907445-20596

Rare Plant Species Occurrences for Riparian Zone Width Determination (Flood Hazard Area Control Act Rule Appplication) Within One Mile of the Project Site Based on Search of Natural Heritage Database

Scientific Name	Common Name	Federal Protection Status	State Protection Status	n Regional Status	Grank	Srank	Identified	Last Observed
Vascular Plants								
Eupatorium resinosum	Pine Barren Boneset		E	LP, HL	G3	S2	Y	1999-10-01
Total number of rec	cords: 1							

Class	Common Name	Scientific Name	Feature Type	Rank	Federal Protection Status	State Protection Status	Grank	Srank
Amphibia								
	Marbled Salamander	Ambystoma opacum	Occupied Habitat	2	NA	Special Concern	G5	S3
	Marbled Salamander	Ambystoma opacum	Vernal Pool Breeding	2	NA	Special Concern	G5	S3
	Pine Barrens Treefrog	Hyla andersonii	Breeding Sighting	3	NA	State Threatened	G4	S2
	Pine Barrens Treefrog	Hyla andersonii	Occupied Habitat	3	NA	State Threatened	G4	S2
	Pine Barrens Treefrog	Hyla andersonii	Vernal Pool Breeding	3	NA	State Threatened	G4	S2
Aves								
	Bald Eagle	Haliaeetus leucocephalus	Foraging	4	NA	State Endangered	G5	S1B,S2N
	Barred Owl	Strix varia	Breeding Sighting	3	NA	State Threatened	G5	S2B,S2N
	Barred Owl	Strix varia	Non-breeding Sighting	3	NA	State Threatened	G5	S2B,S2N
	Black Skimmer	Rynchops niger	Foraging	4	NA	State Endangered	G5	S1B,S1N
	Black-crowned Night-heron	Nycticorax nycticorax	Foraging	3	NA	State Threatened	G5	S2B,S3N

Page 1 of 4

Monday, December 7, 2020

NHP File No.:20-3907445-20596

Class	Common Name	Scientific Name	Feature Type	Rank	Federal Protection Status	State Protection Status	Grank	Srank
	Black-crowned Night-heron	Nycticorax nycticorax	Nesting Colony	3	NA	State Threatened	G5	S2B,S3N
	Caspian Tern	Hydroprogne caspia	Foraging	2	NA	Special Concern	G5	S3B,S4N
	Cattle Egret	Bubulcus ibis	Foraging	3	NA	State Threatened	G5	S2B,S3N
	Common Tern	Sterna hirundo	Foraging	2	NA	Special Concern	G5	S3B,S4N
	Common Tern	Sterna hirundo	Nesting Colony	2	NA	Special Concern	G5	S3B,S4N
	Cooper's Hawk	Accipiter cooperii	Breeding Sighting	2	NA	Special Concern	G5	S3B,S4N
	Cooper's Hawk	Accipiter cooperii	Nest	2	NA	Special Concern	G5	S3B,S4N
	Glossy Ibis	Plegadis falcinellus	Foraging	2	NA	Special Concern	G5	S3B,S4N
	Glossy Ibis	Plegadis falcinellus	Nesting Colony	2	NA	Special Concern	G5	S3B,S4N
	Great Blue Heron	Ardea herodias	Foraging	2	NA	Special Concern	G5	S3B,S4N
	Great Blue Heron	Ardea herodias	Nesting Colony	2	NA	Special Concern	G5	S3B,S4N
	Gull-billed Tern	Gelochelidon nilotica	Foraging	2	NA	Special Concern	G5	S3B,S3N
	Gull-billed Tern	Gelochelidon nilotica	Nesting Colony	2	NA	Special Concern	G5	S3B,S3N
	Least Tern	Sternula antillarum	Foraging	4	NA	State Endangered	G4	S1B,S1N

Page 2 of 4

Monday, December 7, 2020

NHP File No.:20-3907445-20596

Class	Common Name	Scientific Name	Feature Type	Rank	Federal Protection Status	State Protection Status	Grank	Srank
	Least Tern	Sternula antillarum	Nesting Colony	4	NA	State Endangered	G4	S1B,S1N
	Little Blue Heron	Egretta caerulea	Foraging	2	NA	Special Concern	G5	S3B,S3N
	Northern Harrier	Circus cyaneus	Breeding Sighting	4	NA	State Endangered	G5	S1B,S3N
	Osprey	Pandion haliaetus	Foraging	3	NA	State Threatened	G5	S2B,S4N
	Osprey	Pandion haliaetus	Nest	3	NA	State Threatened	G5	S2B,S4N
	Peregrine Falcon	Falco peregrinus	Urban Nes t	4	NA	State Endangered	G4	S1B,S3N
	Snowy Egret	Egretta thula	Foraging	2	NA	Special Concern	G5	S3B,S4N
	Snowy Egret	Egretta thula	Nesting Colony	2	NA	Special Concern	G5	S3B,S4N
	Tricolored Heron	Egretta tricolor	Foraging	2	NA	Special Concern	G5	S3B,S3N
	Tricolored Heron	Egretta tricolor	Nesting Colony	2	NA	Special Concern	G5	S3B,S3N
	Wood Thrush	Hylocichla mustelina	Breeding Sighting	2	NA	Special Concern	G4	S3B,S4N
	Worm-eating Warbler	Helmitheros vermivorum	Breeding Sighting	2	NA	Special Concern	G5	S3B,S4N
	Yellow-crowned Night-heron	Nyctanassa violacea	Foraging	3	NA	State Threatened	G5	S2B,S2N

Monday, December 7, 2020

Class	Common Name	Scientific Name	Feature Type	Rank	Federal Protection Status	State Protection Status	Grank	Srank
	Yellow-crowned Night-heron	Nyctanassa violacea	Nesting Colony	3	NA	State Threatened	G5	S2B,S2N
Mammalia								
	Fin Whale	Balaenoptera physalus	Live Individual Sighting	5	Federally Listed Endangered	State Endangered	G3G4	S1
	Humpback Whale	Megaptera novaeangliae	Live Individual Sighting	5	Federally Listed Endangered	State Endangered	G4	S1
	North Atlantic Right Whale	Eubalaena glacialis	Live Individual Sighting	5	Federally Listed Endangered	State Endangered	G1	S1
	Northern Myotis	Myotis septentrionalis	Active Season Sighting	5	Federally Listed Threatened	NA	G1G2	S1
Reptilia								
	Atlantic Leatherback	Dermochelys coriacea	Occupied Habitat	5	Federally Listed Endangered	State Endangered	G2	S1
	Atlantic Loggerhead	Caretta caretta	Occupied Habitat	5	Federally Listed Threatened	State Endangered	G3	S1
	Spotted Turtle	Clemmys guttata	Occupied Habitat	2	NA	Special Concern	G5	S3

Monday, December 7, 2020

NHP File No.: 20-3907445-20596

Vernal Pool Habitat for Riparian Zone Width Determination Within One Mile of the Project Site Based on Search of Landscape Project 3.3

Vernal Pool Habitat Type	Vernal Pool Habitat ID	
Vernal habitat area	2665	
Potential vernal habitat area	254	
Potential vernal habitat area	275	
Potential vernal habitat area	298	
Total number of records: 4		

Other Animal Species for Riparian Zone Width Determination Within One Mile of the Project Site Based on Additional Species Tracked by Endangered and Nongame Species Program

Scientific Name	Common Name	Federal Protection Status	State Protection Status	Grank	Srank
Vertebrate Animals					
Heterodon platirhinos	Eastern Hognose Snake			G5	S 3
Malaclemys terrapin terrapin	Northern Diamondback Terrapin			G4T4Q	S 3
Tursiops truncatus	Bottlenose Dolphin			G5	S 3
Total number of records: 3					

NHP File No.: 20-3907445-20596

New Jersey Landscape Regions Results

(Atlantic Coastal and Pinelands)

Rank	Cover Type	Land Use	Region	Federally Listed Species Present
1	Forest	Coniferous Brush/Shrubland	Atlantic Coastal	No
1	Forest	Coniferous Forest (>50% Crown Closure)	Pinelands	No
1	Forest	Deciduous Brush/Shrubland	Atlantic Coastal	No
1	Forest	Deciduous Forest (>50% Crown Closure)	Pinelands	No
1	Forest	Deciduous Forest (10-50% Crown Closure)	Pinelands	No
1	Forest	Mixed Deciduous/Coniferous Brush/Shrubland	Atlantic Coastal	No
1	Forest	Mixed Deciduous/Coniferous Brush/Shrubland	Pinelands	No
1	Forest	Mixed Forest (>50% Coniferous With >50% Crown Closure)	Pinelands	No
1	Forest	Mixed Forest (>50% Deciduous With >50% Crown Closure)	Pinelands	No
1	Forest	Old Field (< 25% Brush Covered)	Atlantic Coastal	No
1	Urban	Airport Facilities	Atlantic Coastal	No
1	Urban	Commercial/Services	Atlantic Coastal	No
1	Urban	Commercial/Services	Pinelands	No
1	Urban	Industrial	Atlantic Coastal	No
1	Urban	Other Urban Or Built-Up Land	Atlantic Coastal	No
1	Urban	Other Urban Or Built-Up Land	Pinelands	No
1	Urban	Railroads	Atlantic Coastal	No
1	Urban	Recreational Land	Atlantic Coastal	No
1	Urban	Recreational Land	Pinelands	No
1	Urban	Residential, High Density Or Multiple Dwelling	Atlantic Coastal	No
1	Urban	Residential, Rural, Single Unit	Pinelands	No
1	Urban	Residential, Single Unit, Medium Density	Atlantic Coastal	No
1	Urban	Transportation/Communication/Utilities	Atlantic Coastal	No

Rank	Cover Type	Land Use	Region	Federally Listed Species Present
1	Urban	Transportation/Communication/Utilities	Pinelands	No
1	Urban	Upland Rights-Of-Way Undeveloped	Pinelands	No
1	Wetlands	Coniferous Wooded Wetlands	Pinelands	No
3	Forest	Coniferous Forest (>50% Crown Closure)	Pinelands	No
3	Forest	Coniferous Forest (10-50% Crown Closure)	Pinelands	No
3	Forest	Deciduous Forest (>50% Crown Closure)	Pinelands	No
3	Forest	Mixed Forest (>50% Deciduous With >50% Crown Closure)	Pinelands	No
3	Forest	Mixed Forest (>50% Deciduous With 10-50% Crown Closure)	Pinelands	No
3	Urban	Transportation/Communication/Utilities	Atlantic Coastal	No
3	Urban	Upland Rights-Of-Way Undeveloped	Pinelands	No
3	Wetlands	Coniferous Scrub/Shrub Wetlands	Atlantic Coastal	No
3	Wetlands	Coniferous Wooded Wetlands	Pinelands	No
3	Wetlands	Mixed Scrub/Shrub Wetlands (Deciduous Dom.)	Atlantic Coastal	No
3	Wetlands	Phragmites Dominate Interior Wetlands	Atlantic Coastal	No
4	Water	Bridge Over Water	Atlantic Coastal	No
4	Water	Tidal Rivers, Inland Bays, And Other Tidal Waters	Atlantic Coastal	Yes
4	Water	Tidal Rivers, Inland Bays, And Other Tidal Waters	Atlantic Coastal	No
4	Wetlands	Deciduous Scrub/Shrub Wetlands	Atlantic Coastal	No
4	Wetlands	Herbaceous Wetlands	Atlantic Coastal	No
4	Wetlands	Mixed Scrub/Shrub Wetlands (Deciduous Dom.)	Atlantic Coastal	No
4	Wetlands	Phragmites Dominate Coastal Wetlands	Atlantic Coastal	No
4	Wetlands	Phragmites Dominate Interior Wetlands	Atlantic Coastal	No
4	Wetlands	Saline Marsh (High Marsh)	Atlantic Coastal	No
4	Wetlands	Saline Marsh (Low Marsh)	Atlantic Coastal	No
5	Forest	Coniferous Forest (>50% Crown Closure)	Pinelands	Yes

Rank	Cover Type	Land Use	Region	Federally Listed Species Present
5	Forest	Deciduous Forest (>50% Crown Closure)	Pinelands	Yes
5	Forest	Mixed Forest (>50% Coniferous With >50% Crown Closure)	Pinelands	Yes
5	Forest	Mixed Forest (>50% Deciduous With >50% Crown Closure)	Pinelands	Yes
5	Urban	Upland Rights-Of-Way Undeveloped	Pinelands	Yes

Appendix C

Photo Documentation



Proposed O&M Facility Location

Coordinates: 39.375528°, -74.429027°

Habitat Type: Developed



Photograph 2

Urban Habitat in Atlantic City

Coordinates:

39.35266944°, -74.45039444°

Habitat Type: Developed

Atlantic Shores Offshore Wind – Cardiff Onshore Study Area

City of Atlantic City, City of Pleasantville, and Egg Harbor Township, Atlantic County, New Jersey





Urban Habitat in Atlantic City

Coordinates: 39.3537°, -74.45111944°

Habitat Type: Developed



Photograph 4

Narrow Shrub and Herbaceous Habitat bordering Pedestrian Bike Path

Coordinates:

39.392575°, -74.52869444°

Habitat Type: Developed

Atlantic Shores Offshore Wind – Cardiff Onshore Study Area

City of Atlantic City, City of Pleasantville, and Egg Harbor Township, Atlantic County, New Jersey





Herbaceous Meadow in Abandoned Railroad Bed

Coordinates: 39.39445556°, -74.53472222°

Habitat Type: Herbaceous Upland



Photograph 6

Mowed Meadow along Abandoned Railroad Bed

Coordinates: 39.40064722°, -74.5549°

Habitat Type: Herbaceous Upland

Atlantic Shores Offshore Wind – Cardiff Onshore Study Area

City of Atlantic City, City of Pleasantville, and Egg Harbor Township, Atlantic County, New Jersey





Upland Herbaceous Habitat in Abandoned Railroad Bed, Bordered by Trees and Shrubs.

Coordinates: 39.39100556°, -74.52333056°

Habitat Type: Herbaceous Upland



Photograph 8

Wetland Bordered by Shrub Habitat along Roadway

Coordinates: 39.377444444°, -74.48638056°

Habitat Type: Herbaceous Wetland

Atlantic Shores Offshore Wind – Cardiff Onshore Study Area

City of Atlantic City, City of Pleasantville, and Egg Harbor Township, Atlantic County, New Jersey





Freshwater Herbaceous Wetland

Coordinates: 39.40438056°, -74.56677222°

Habitat Type: Herbaceous Wetland



Photograph 10

Mixed Forest Stand along Roadway

Coordinates: 39.42588056°, -74.61401389°

Habitat Type: Mixed Forest

Atlantic Shores Offshore Wind – Cardiff Onshore Study Area

City of Atlantic City, City of Pleasantville, and Egg Harbor Township, Atlantic County, New Jersey





Mixed Forest Stand along Roadway

Coordinates: 39.41922778°, -74.61544167°

Habitat Type: Mixed Forest



Photograph 12

Deciduous Shrub and Herbaceous Habitat Adjacent to Cardiff Power Station

Coordinates: 39.404675°, -74.56800833°

U.B. Control

Habitat Type: Shrub Deciduous

Atlantic Shores Offshore Wind – Cardiff Onshore Study Area

City of Atlantic City, City of Pleasantville, and Egg Harbor Township, Atlantic County, New Jersey





Deciduous Shrub Habitat along Utility ROW

Coordinates: 39.41371944°, -74.59740556°

Habitat Type: Shrub Deciduous



Photograph 14

Deciduous Shrub Habitat along Utility ROW between Forested Area and Pedestrian Bike Path

Coordinates: 39.41000833°, -74.58545556°

Habitat Type: Shrub Deciduous

Atlantic Shores Offshore Wind – Cardiff Onshore Study Area

City of Atlantic City, City of Pleasantville, and Egg Harbor Township, Atlantic County, New Jersey





Evergreen Shrub Habitat along Abandoned Railroad Bed

Coordinates: 39.388175°, -74.51403889°

Habitat Type: Shrub Evergreen



Photograph 16

Utility ROW Bordered by Shrub Habitat

Coordinates: 39.38483889°, -74.5036°

Habitat Type: Shrub Mixed

Atlantic Shores Offshore Wind – Cardiff Onshore Study Area

City of Atlantic City, City of Pleasantville, and Egg Harbor Township, Atlantic County, New Jersey





Mixed Shrub Habitat in Utility ROW along Pedestrian Bike Path

Coordinates: 39.40705°, -74.57574444°

Habitat Type: Shrub Mixed



Photograph 18

Tidal Stream Habitat

Coordinates: 39.37793333°, -74.48718889°

Habitat Type: Tidal Watercourse

Atlantic Shores Offshore Wind – Cardiff Onshore Study Area

City of Atlantic City, City of Pleasantville, and Egg Harbor Township, Atlantic County, New Jersey





Utility ROW Bordered by Tidal Wetlands

Coordinates:

39.38241944°, -74.49768056°

Habitat Type: Tidal/Developed



Photograph 20

Utility ROW Bordered by Tidal Wetlands

Coordinates:

39.38214167°, -74.49688611°

Habitat Type: Tidal/Developed

Atlantic Shores Offshore Wind – Cardiff Onshore Study Area

City of Atlantic City, City of Pleasantville, and Egg Harbor Township, Atlantic County, New Jersey





Tidal Herbaceous Wetland Habitat between Roadway and Thorofare

Coordinates: 39.37605278°, -74.48462778°

Habitat Type: Tidal/Herbaceous



Photograph 22

Shrub Habitat Abutting Freshwater Wetland Habitat

Coordinates: 39.41371111°, -74.59740556°

Habitat Type: Tidal/Shrub

Atlantic Shores Offshore Wind – Cardiff Onshore Study Area

City of Atlantic City, City of Pleasantville, and Egg Harbor Township, Atlantic County, New Jersey





Substation/Converter Site Option

Coordinates: 40.13354°, -74.12155°

Habitat Type: Mixed Forest



Photograph 24

Substation/Converter Site Option

Coordinates: 40.13716°, -74.13154°

Habitat Type: Mixed Forest

Atlantic Shores Offshore Wind – Cardiff Onshore Study Area

City of Atlantic City, City of Pleasantville, and Egg Harbor Township, Atlantic County, New Jersey





Substation/Converter Site Option

Coordinates: 39.43018°, -74.61112°

Habitat Type: Developed/Agriculture



Photograph 26

Northern portion of Cardiff POI Parcel facing South into mixed forest

Coordinates: 39.432372°, -74.624939°

Habitat Type: Mixed Forest

Atlantic Shores Offshore Wind - Cardiff Onshore Study Area

City of Atlantic City, City of Pleasantville, and Egg Harbor Township, Atlantic County, New Jersey





Eastern portion of Cardiff POI Parcel west into mixed forest

Coordinates: 39.426406°, -74.613472°

Habitat Type: Mixed Forest



Photograph 28

Potential Man-made Vernal Pool

Coordinates: 39.39249°, -74.5566°

Habitat Type: Deciduous Forest

Atlantic Shores Offshore Wind – Cardiff Onshore Study Area

City of Atlantic City, City of Pleasantville, and Egg Harbor Township, Atlantic County, New Jersey





Unnatural Clay Soils in Manmade Vernal Pool Area

Coordinates: 39.38992°, -74.55659°

Habitat Type: Deciduous Forest



Photograph 30

Embankment along Man-made Vernal Pool

Coordinates: 39.39271°, -74.55646°

Habitat Type: Deciduous Forest

Atlantic Shores Offshore Wind – Cardiff Onshore Study Area

City of Atlantic City, City of Pleasantville, and Egg Harbor Township, Atlantic County, New Jersey



Appendix D

American Chaffseed Habitat Survey Memorandum



Memorandum

To: Atlantic Shores Offshore Wind, LLC

From: Environmental Design & Research

Date: March 8, 2023

Reference: American Chaffseed Habitat Assessment - Cardiff

EDR Project No: 20043

Environmental Design & Research conducted a targeted habitat suitability survey for American chaffseed (*Schwalbea americana L.*) within the Cardiff Onshore Interconnection Cable Route proximate to the Atlantic City Electric Cardiff Substation located in Egg Harbor Township, Atlantic County, New Jersey. This area is mapped as potential habitat for this species by the United States Fish and Wildlife Service (USFWS). The purpose of this survey was to document the existing conditions and evaluate these conditions for the potential habitat suitability for American chaffseed. This memorandum provides a description of the species, typical habitat, a summary of the conditions observed, and photograph documentation.

Species Description

American chaffseed is a federally and state endangered hemi-parasitic herb that has a hairy appearance with reddish-purple flowers and leaves that are alternate, estipulate and ascend in an overlapping spiral (USFWS, 2023). It photosynthesizes as well as acquires photosynthates via modified roots that connect to the vascular system of host plants, such as narrowleaf silkgrass (*Pityopsis graminifolia*) (USFWS, 2023).

Suitable Habitat

Preferred habitat is areas that experience frequent fires, removing the understory to allow the seeds direct access to the soil. Generally American chaffseed prefers open grass-sedge systems in moist acidic sandy loams or sandy peat loams that are maintained by mowing, fire, or fluctuating water tables (USFWS 2023).

Habitat in Project Area

Habitat observed west of the Cardiff Substation, which is located within a high-voltage transmission line right-of-way owned and operated by Atlantic City Electric, (see attached photographs and photo location map) consists of scrub-shrub oak of the Cardiff Substation and likely on a several year vegetation management cycle that can include mowing, brush hogging and herbicide treatment mowed. The area is dominated by oak saplings interspersed with pine saplings which provide dense cover in an excessively drained sandy, acidic soil. Due to the close proximity to residential neighborhoods, the transmission line corridor and Cardiff Substation, these forested areas are not part of a controlled environment subjected to periodic controlled fires nor is it likely that they experience frequent natural fires which is needed to maintain habitat suitability and promote seed germination.

To the east of the substation, the transmission line corridor consists of regularly mowed areas that are used for vehicle parking and/or equipment storage and laydown. The area is characterized by a community of sparse grasses on an excessively drained sandy soil. Similar to the areas west of the substation, these areas

also are not subject to periodic fire. While these areas could potentially be suitable for American chafseed the current and ongoing mowing would prevent American chaffseed from completing its lifecycle if it was present, and the dense cover of grasses provides little open space for seeds to germinate.



Photograph 1. Representative photo of the current habitat along access road and right-of-way consisting of oak sapling scrub-shrub habitat west of the Cardiff Substation



Photograph 2. Representative photograph of the current habitat along the transmission corridor consisting of pine and oak forest



Photograph 3. Representative photograph of the current habitat east side of the Cardiff Substation along English Creek Avenue consisting of mowed lawn to the east of the Substation




Photograph 4. Representative photograph of the current environment along the transmission corridor consisting of oak sapling scrub-shrub habitat

Resources

United States Fish and Wildlife Service (USFWS). 2023. American Chaffseed. Available at: https://www.fws.gov/species/american-chaffseed-schwalbea-americana. (Accessed February 2023).

Figure 1. American Chaffseed Photograph Location



Atlantic Shores South Offshore Wind – Cardiff and O&M Facility Study Areas

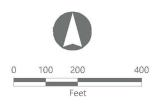
City of Atlantic City, City of Pleasantville, and Egg Harbor Township, Atlantic County, New Jersey

Species Memo

Photograph Location

Study Area





Prepared March 8, 2023 Basemap: NJ Office of GIS 2020 Natural Color Imagery



Appendix E

Swamp Pink Habitat Survey Memorandum



Memorandum

To: Atlantic Shores Offshore Wind, LLC

From: Environmental Design and Research

Date: March 8, 2023

Reference: Swamp Pink Habitat Assessment - Cardiff

EDR Project No: 20043

Environmental Design & Research conducted a targeted habitat suitability survey for swamp pink (*Helonias bullata*) within the Cardiff Onshore Interconnection Cable Route along West Jersey Avenue in Egg Harbor Township, Atlantic County, New Jersey. This area is mapped as potential habitat for this species by the United States Fish and Wildlife Service (USFWS). The purpose of this survey was to document the existing conditions and evaluate these conditions for the potential habitat suitability for swamp pink. This memorandum provides a description of the species, typical habitat, a summary of the conditions observed, and photograph documentation.

Species Description

Swamp pink has smooth, oblong, dark green leaves that form an evergreen rosette (USFWS, 2023). In spring, the rosettes grow a stalk that can reach over three feet tall and produces a 1- to 3-inch-long cluster of 30 to 50 small pink flowers that are dotted with pale blue anthers (USFWS, 2023).

Suitable Habitat

Swamp pink prefers wetland habitats that may include swampy forested wetlands that border meandering streams; headwater wetlands; sphagnous, hummocky, dense, Atlantic white cedar swamps; wet meadows; bogs; and spring seepage areas (ECOS, 2023). Specific requirements include areas in wetlands that are perennially saturated, but not inundated by floodwater with a water table that is at or near the surface with little fluctuation during spring and summer months. Swamp pink prefers shaded areas with canopy closure ranging from 20 to 100% and is often found on hummocks that are formed by trees, shrubs and sphagnum mosses (ECOS, 2023).

Habitat in Project Area

Potential habitat identified within the Project Area along West Jersey Avenue consisted of primarily upland deciduous forest with pockets of evergreen forest. Where wetlands did occur, they were dominated by phragmites (*Phragmites australis*). Hydrology is influenced by precipitation flow and subject to flooding (see photographs).

As a result, none of the areas observed provide suitable habitat for swamp pink. Wetland areas exhibited open canopies, and hydrology is heavily altered by a culvert and subject to flooding from surrounding developed areas. Areas that are forested do not contain suitable hydric soils or hydrology to support swamp pink.



Photograph 1. Wetland area dominated by phragmites



Photograph 2. Pool of water created by wetland and culvert



Photograph 3. Representative photograph of upland evergreen forested area



Photograph 4. Representative photograph of upland deciduous forested area


Resources

United States Fish and Wildlife Service (USFWS). 2023. Swamp Pink. Available at: https://www.fws.gov/species/swamp-pink-helonias-bullata. (Accessed February 2023).

United States Fish and Wildlife Service Environmental Conservation Online System (ECOS). 2023. Swamp pink (*Helonias bullata*). Available at:

https://ecos.fws.gov/ecp/species/4333#:~:text=Swamp%20pink%20occurs%20in%20a,bogs%3B%20and%20spring%20seepage%20areas. (Accessed February 2023).

Figure 1. Swamp Pink Photograph Location



Atlantic Shores South Offshore Wind -**Cardiff and O&M Facility Study Areas**

City of Atlantic City, City of Pleasantville, and Egg Harbor Township, Atlantic County, New Jersey

Species Memo

Photograph Location Study Area





Prepared March 8, 2023 Basemap: NJ Office of GIS 2020 Natural Color Imagery

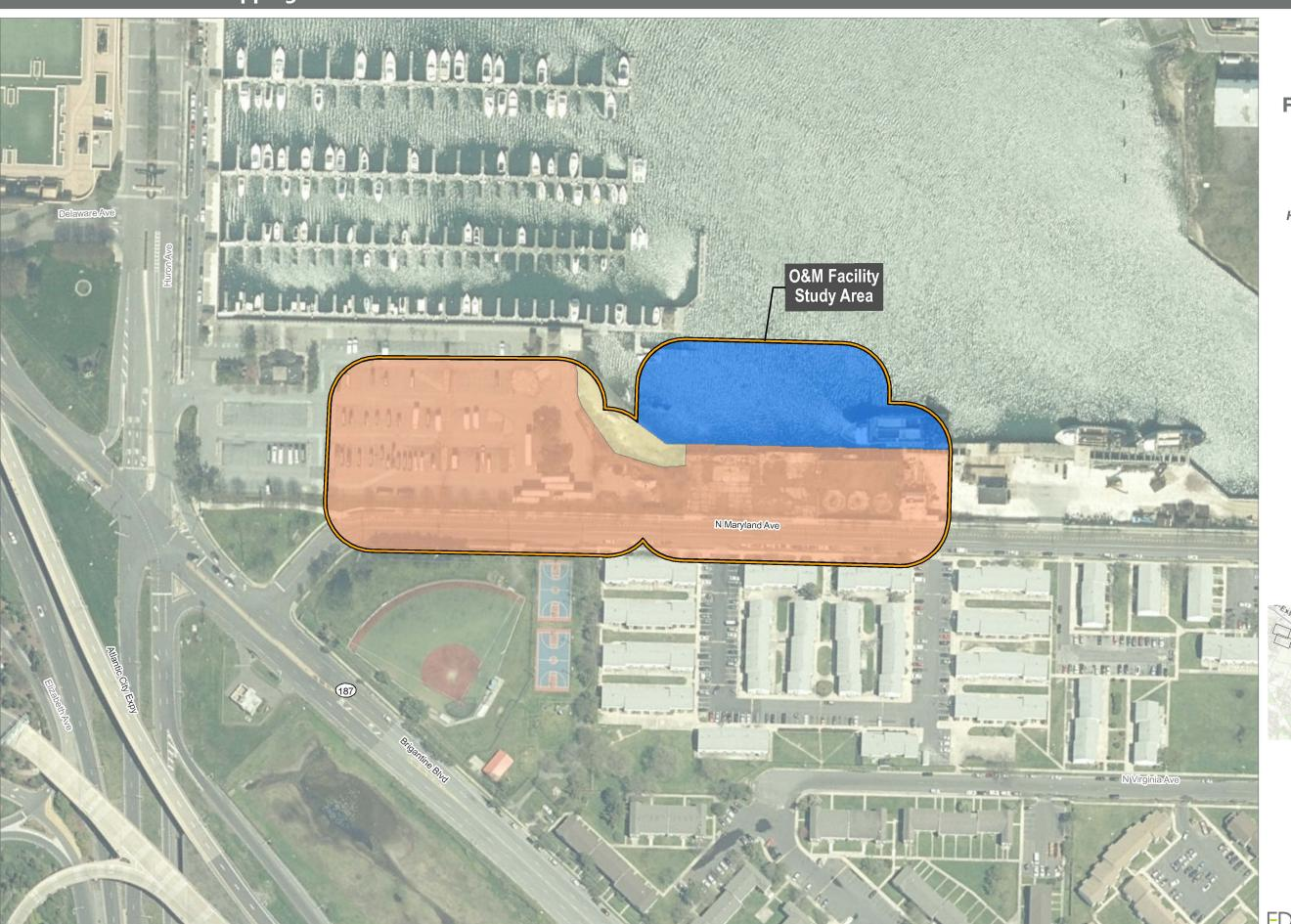


Appendix F

Habitat Assessment Mapping

Habitat Assessment Mapping

Sheet 1 of 34



Atlantic Shores Offshore Wind – Cardiff and O&M Facility Study Areas

City of Atlantic City, City of Pleasantville, and Egg Harbor Township, Atlantic County, New Jersey

Habitat Suitability Assessment Report







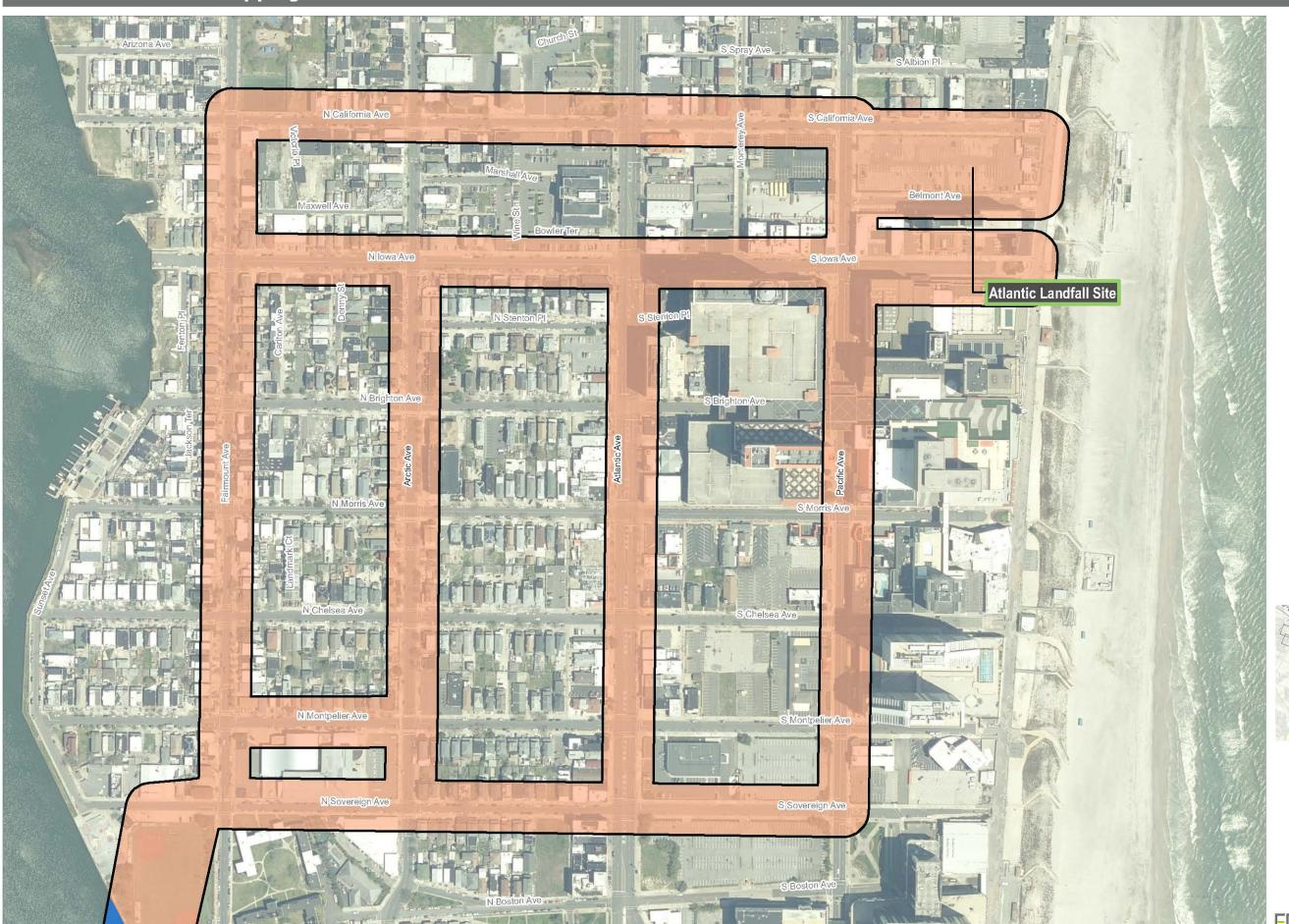
Prepared December 12, 2023 Basemap: NJ Office of GIS 2020 Natural Color Imagery



EDF

Habitat Assessment Mapping

Sheet 2 of 34




Atlantic Shores Offshore Wind – Cardiff and O&M Facility Study Areas

City of Atlantic City, City of Pleasantville, and Egg Harbor Township, Atlantic County, New Jersey

Habitat Suitability Assessment Report







Prepared November 21, 2023 Basemap: NJ Office of GIS 2020 Natural Color Imagery



EDR

Habitat Assessment Mapping

Sheet 3 of 34



Atlantic Shores Offshore Wind – Cardiff and O&M Facility Study Areas

City of Atlantic City, City of Pleasantville, and Egg Harbor Township, Atlantic County, New Jersey

Habitat Suitability Assessment Report

Habitat Assessment

Developed/Disturbed

Water

Study Area





Prepared November 21, 2023 Basemap: NJ Office of GIS 2020 Natural Color Imagery



EDR

Habitat Assessment Mapping

Sheet 4 of 34



Atlantic Shores Offshore Wind – Cardiff and O&M Facility Study Areas

City of Atlantic City, City of Pleasantville, and Egg Harbor Township, Atlantic County, New Jersey

Habitat Suitability Assessment Report



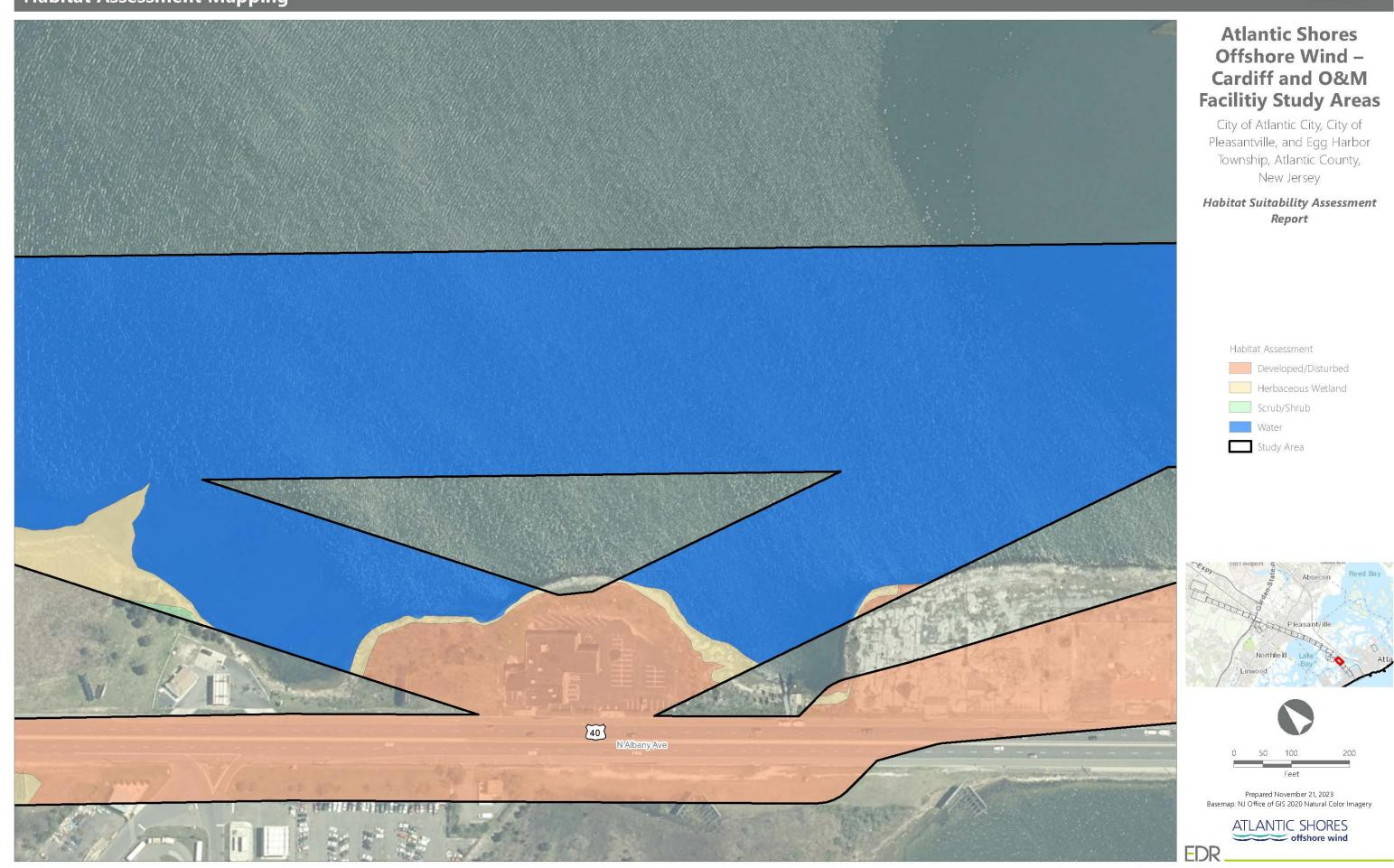






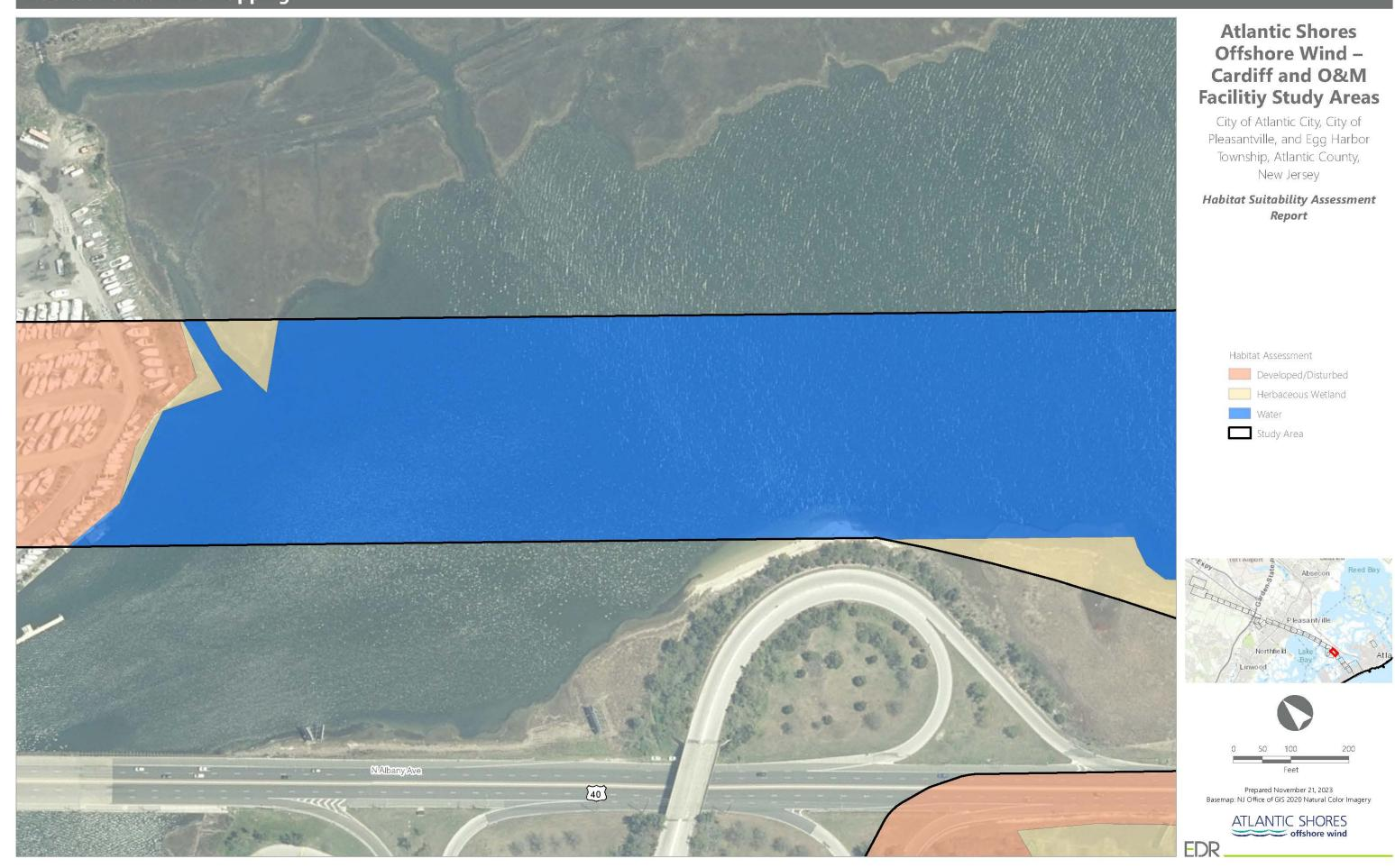
Habitat Assessment Mapping

Sheet 5 of 34



Habitat Assessment Mapping

Sheet 6 of 34



Habitat Assessment Mapping

Sheet 7 of 34



Habitat Assessment Mapping

Sheet 8 of 34



Habitat Assessment Mapping

Sheet 9 of 34



Habitat Assessment Mapping

Sheet 10 of 34



Habitat Assessment Mapping Sheet 11 of 34



Offshore Wind -**Cardiff and O&M Facilitiy Study Areas**

City of Atlantic City, City of Pleasantville, and Egg Harbor Township, Atlantic County,

Habitat Suitability Assessment










Habitat Assessment Mapping Sheet 12 of 34



Atlantic Shores Offshore Wind -**Cardiff and O&M Facilitiy Study Areas**

City of Atlantic City, City of Pleasantville, and Egg Harbor Township, Atlantic County, New Jersey

Habitat Suitability Assessment Report

Habitat Assessment

Developed/Disturbed Herbaceous Wetland

Study Area







Habitat Assessment Mapping Sheet 13 of 34



Atlantic Shores Offshore Wind -Cardiff and O&M **Facilitiy Study Areas**

City of Atlantic City, City of Pleasantville, and Egg Harbor Township, Atlantic County, New Jersey

Habitat Suitability Assessment Report

Habitat Assessment

Developed/Disturbed







Habitat Assessment Mapping Sheet 14 of 34



Atlantic Shores Offshore Wind -**Cardiff and O&M Facilitiy Study Areas**

City of Atlantic City, City of Pleasantville, and Egg Harbor Township, Atlantic County, New Jersey

Habitat Suitability Assessment Report

Habitat Assessment

Developed/Disturbed

Scrub/Shrub

Study Area







Habitat Assessment Mapping

Sheet 15 of 34



Atlantic Shores Offshore Wind – Cardiff and O&M Facility Study Areas

City of Atlantic City, City of Pleasantville, and Egg Harbor Township, Atlantic County, New Jersey

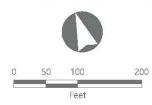
Habitat Suitability Assessment Report

Habitat Assessment

Developed/Disturbed

Study Area





Prepared November 21, 2023 Basemap: NJ Office of GIS 2020 Natural Color Imagery

ATLANTIC SHORES offshore wind

EDR

Habitat Assessment Mapping

Sheet 16 of 34



Atlantic Shores Offshore Wind – Cardiff and O&M Facility Study Areas

City of Atlantic City, City of Pleasantville, and Egg Harbor Township, Atlantic County, New Jersey

Habitat Suitability Assessment Report

Habitat Assessment

Developed/Disturbed

Study Area





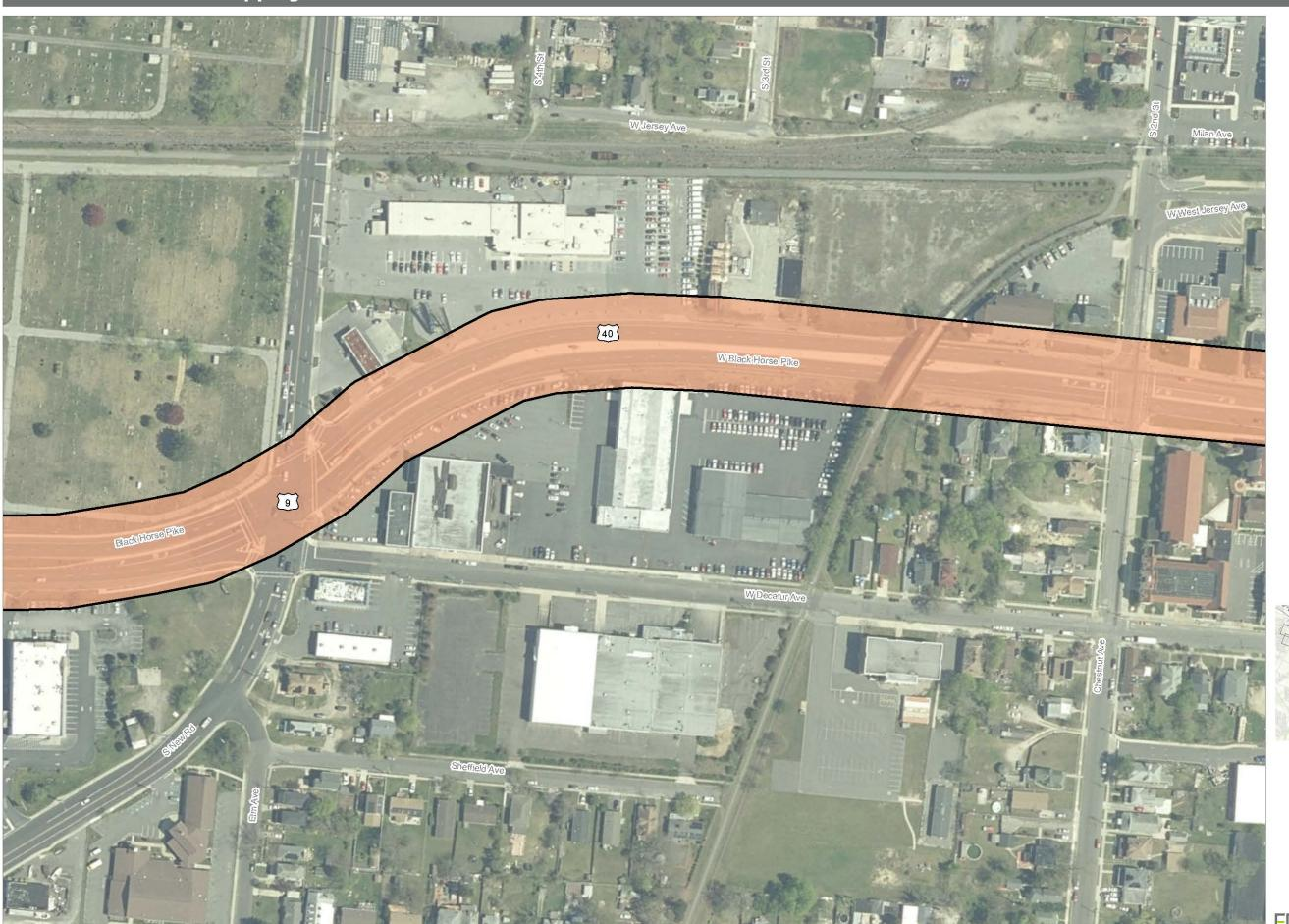
Prepared November 21, 2023 Basemap: NJ Office of GIS 2020 Natural Color Imagery

ATLANTIC SHORES offshore wind

EDF

Habitat Assessment Mapping

Sheet 17 of 34



Atlantic Shores Offshore Wind – Cardiff and O&M Facility Study Areas

City of Atlantic City, City of Pleasantville, and Egg Harbor Township, Atlantic County, New Jersey

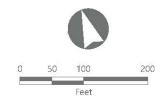
Habitat Suitability Assessment Report

Habitat Assessment

Developed/Disturbed

Study Area





Prepared November 21, 2023 Basemap: NJ Office of GIS 2020 Natural Color Imagery

ATLANTIC SHORES offshore wind

EDF

Habitat Assessment Mapping

Sheet 18 of 34



Atlantic Shores Offshore Wind – Cardiff and O&M Facility Study Areas

City of Atlantic City, City of Pleasantville, and Egg Harbor Township, Atlantic County, New Jersey

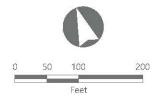
Habitat Suitability Assessment Report

Habitat Assessment

Developed/Disturbed

Study Area





Prepared November 21, 2023 Basemap: NJ Office of GIS 2020 Natural Color Imagery

ATLANTIC SHORES offshore wind

Habitat Assessment Mapping

Sheet 19 of 34



Atlantic Shores Offshore Wind – Cardiff and O&M Facility Study Areas

City of Atlantic City, City of Pleasantville, and Egg Harbor Township, Atlantic County, New Jersey

Habitat Suitability Assessment Report

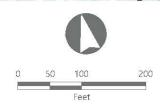
Habitat Assessment

Developed/Disturbed

Forest-Mixed

Study Area





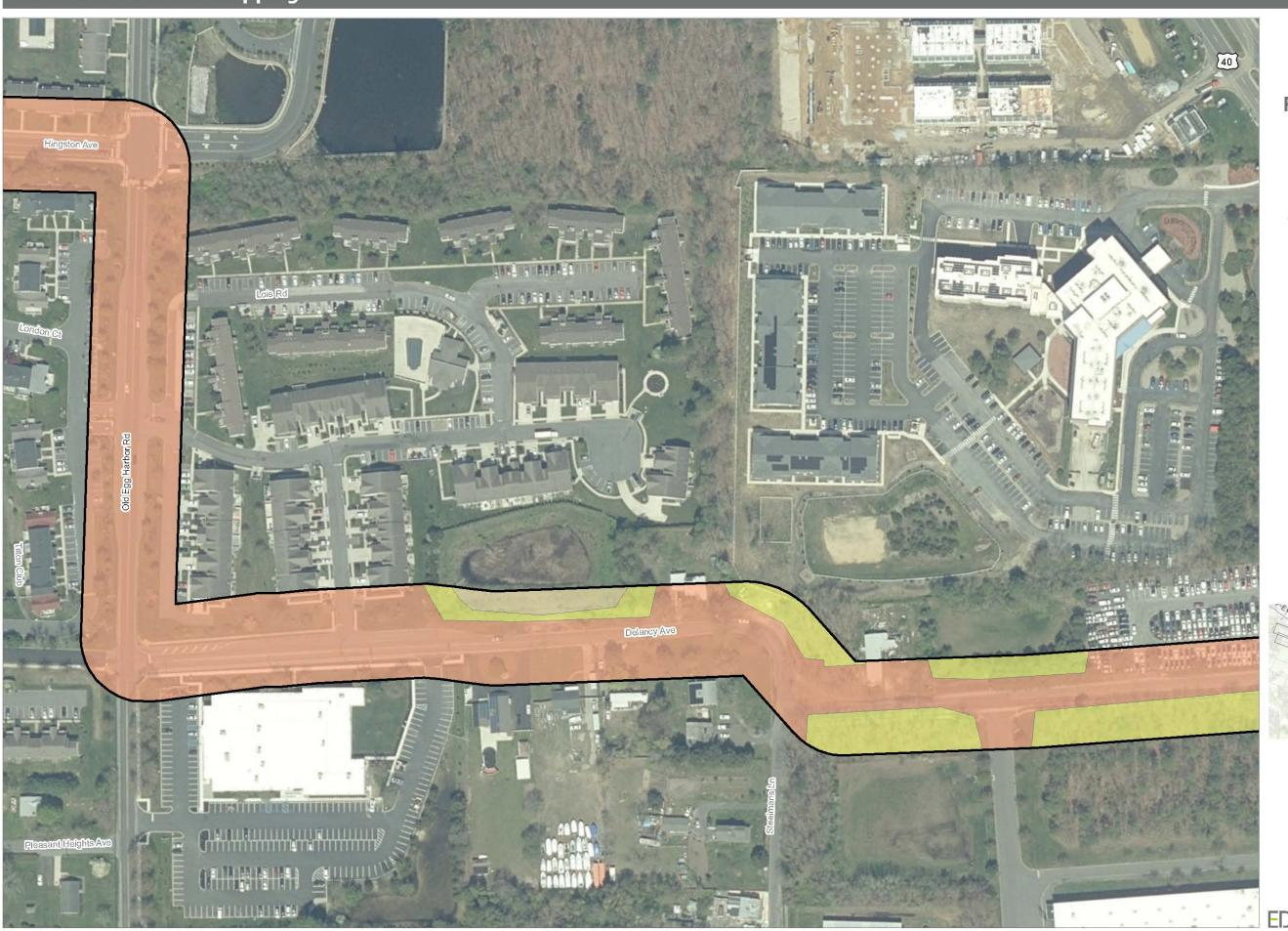
Prepared November 21, 2023 Basemap: NJ Office of GIS 2020 Natural Color Imagery

ATLANTIC SHORES offshore wind

EDR

Habitat Assessment Mapping


Sheet 20 of 34



Atlantic Shores Offshore Wind – Cardiff and O&M Facility Study Areas

City of Atlantic City, City of Pleasantville, and Egg Harbor Township, Atlantic County, New Jersey

Habitat Suitability Assessment Report









Habitat Assessment Mapping

Sheet 21 of 34



Atlantic Shores Offshore Wind – Cardiff and O&M Facility Study Areas

City of Atlantic City, City of Pleasantville, and Egg Harbor Township, Atlantic County, New Jersey

Habitat Suitability Assessment Report

Habitat Assessment

Developed/Disturbed

Forest-Mixed

Study Area

Absecon Reed Bay

Absecon Reed Bay

Pleasant/ille

Northfield Lake Atla



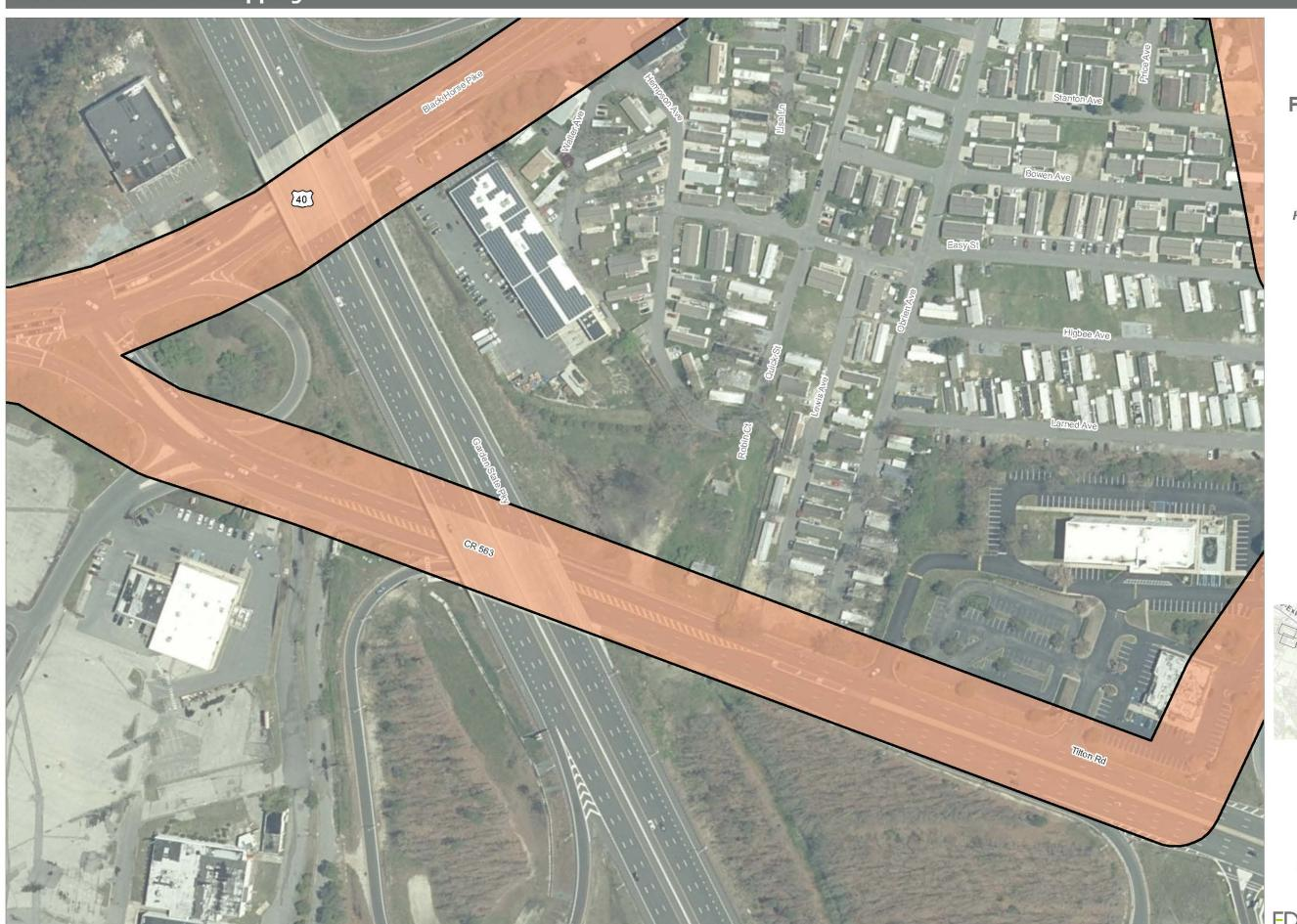
Prepared November 21, 2023 Basemap: NJ Office of GIS 2020 Natural Color Imagery



EDR

Habitat Assessment Mapping

Sheet 22 of 34



Atlantic Shores Offshore Wind – Cardiff and O&M Facility Study Areas

City of Atlantic City, City of Pleasantville, and Egg Harbor Township, Atlantic County, New Jersey

Habitat Suitability Assessment Report

Habitat Assessment

Developed/Disturbed

Study Area





Prepared November 21, 2023 Basemap: NJ Office of GIS 2020 Natural Color Imagery

ATLANTIC SHORES offshore wind

EDB

Habitat Assessment Mapping


Sheet 23 of 34



Atlantic Shores Offshore Wind – Cardiff and O&M Facility Study Areas

City of Atlantic City, City of Pleasantville, and Egg Harbor Township, Atlantic County, New Jersey

Habitat Suitability Assessment Report







Prepared November 21, 2023 Basemap: NJ Office of GIS 2020 Natural Color Imagery



EDR

Habitat Assessment Mapping


Sheet 24 of 34



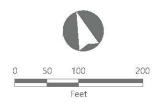
Atlantic Shores Offshore Wind – Cardiff and O&M Facility Study Areas

City of Atlantic City, City of Pleasantville, and Egg Harbor Township, Atlantic County, New Jersey

Habitat Suitability Assessment Report









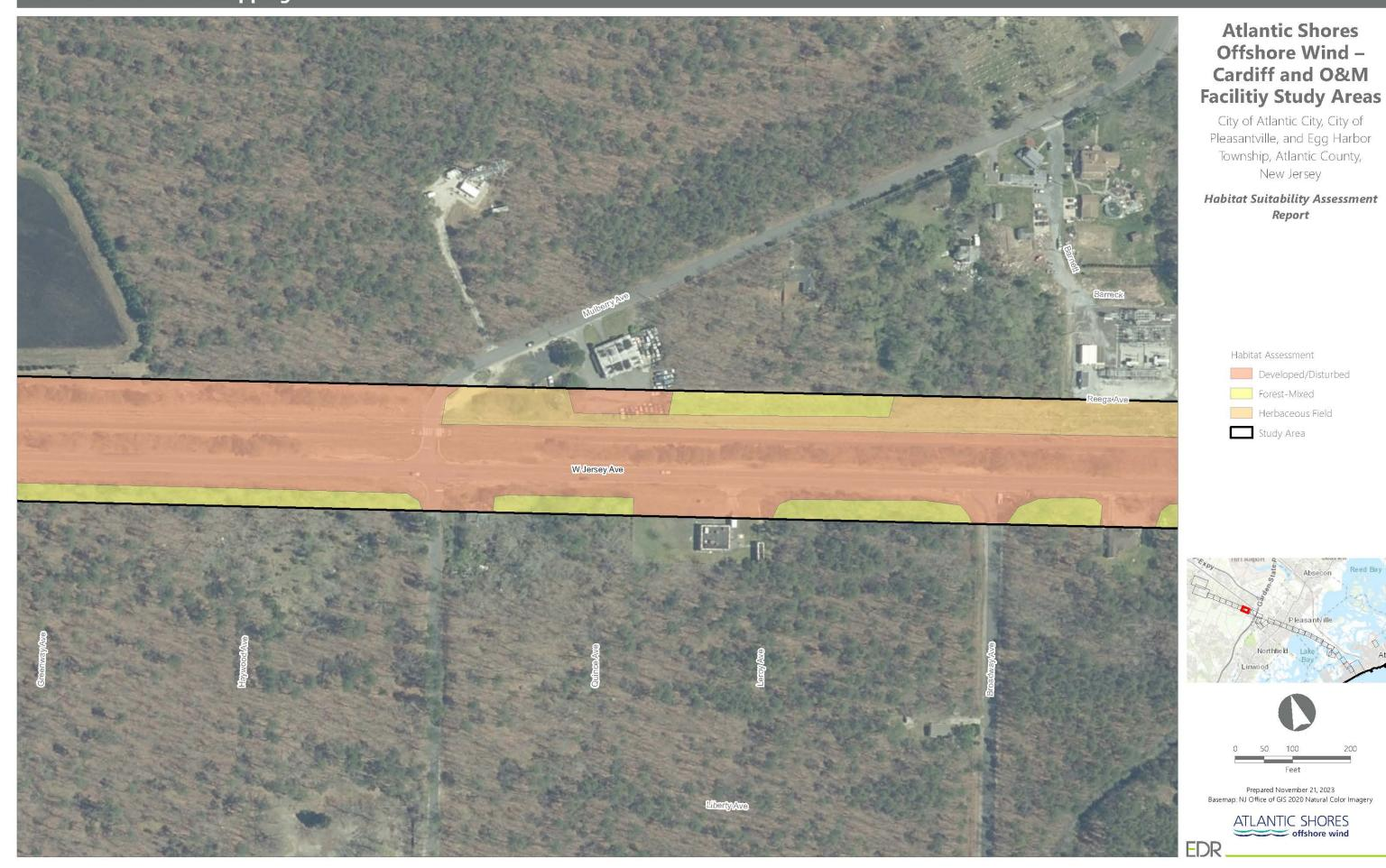
Habitat Assessment Mapping Sheet 25 of 34





Habitat Assessment Mapping

Sheet 26 of 34



Habitat Assessment Mapping Sheet 27 of 34

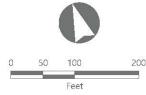


Offshore Wind -**Cardiff and O&M Facilitiy Study Areas**

City of Atlantic City, City of Pleasantville, and Egg Harbor Township, Atlantic County,

Habitat Suitability Assessment







Habitat Assessment Mapping

Sheet 28 of 34



Habitat Assessment Mapping Sheet 29 of 34



Offshore Wind -**Cardiff and O&M Facilitiy Study Areas**

Pleasantville, and Egg Harbor Township, Atlantic County,

Habitat Suitability Assessment









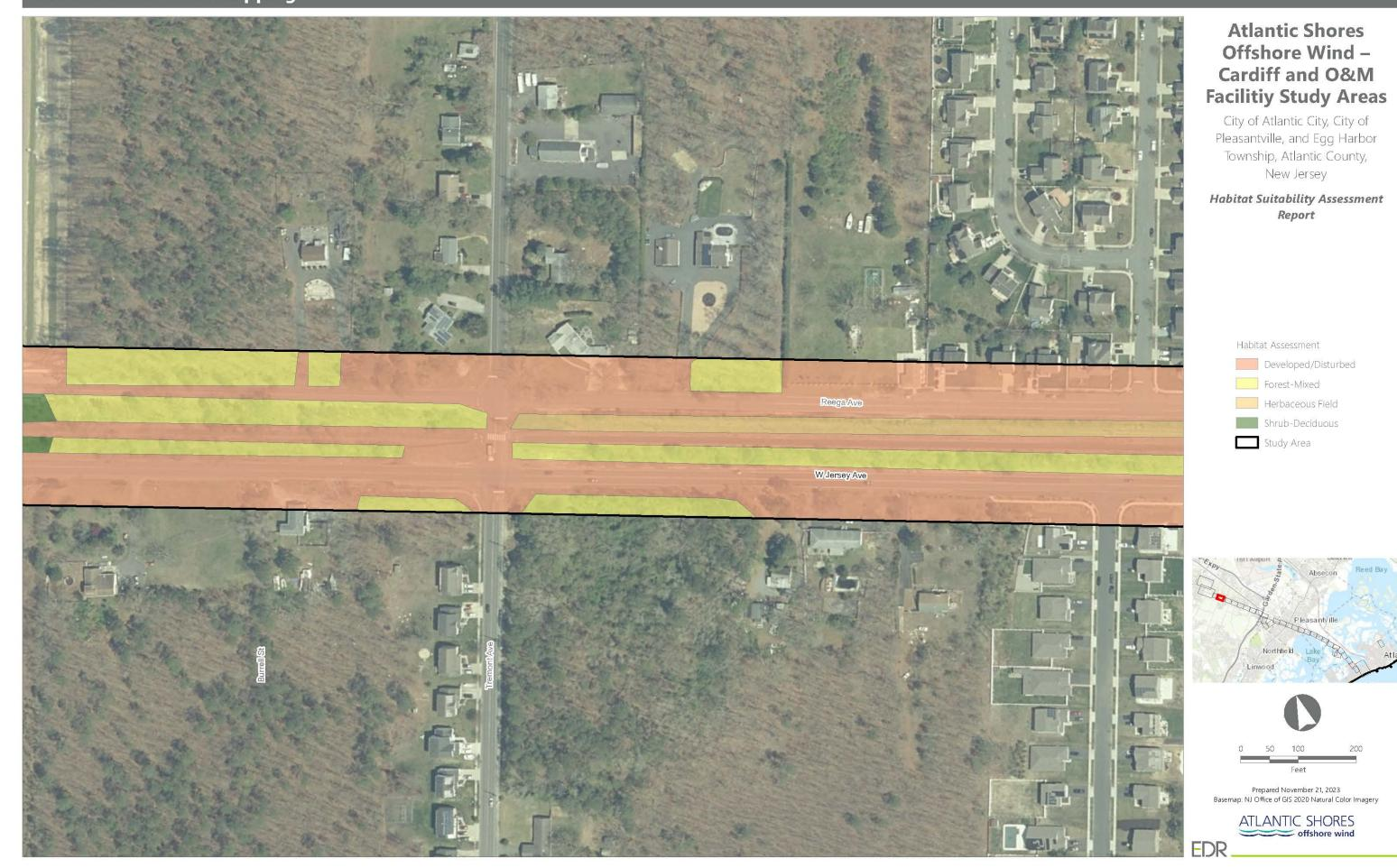
Habitat Assessment Mapping

Sheet 30 of 34



Habitat Assessment Mapping

Sheet 31 of 34



Habitat Assessment Mapping

Sheet 32 of 34



Habitat Assessment Mapping Sheet 33 of 34



Offshore Wind -**Cardiff and O&M Facilitiy Study Areas**

Pleasantville, and Egg Harbor Township, Atlantic County,

Habitat Suitability Assessment










Habitat Assessment Mapping
Sheet 34 of 34



Atlantic Shores Offshore Wind – Cardiff and O&M Facility Study Areas

City of Atlantic City, City of Pleasantville, and Egg Harbor Township, Atlantic County, New Jersey

Habitat Suitability Assessment Report







Prepared November 21, 2023 Basemap: NJ Office of GIS 2020 Natural Color Imagery



EDR