BOEM Bureau of Ocean Energy Management

### **Atlantic Shores Offshore Wind Projects**

## National Historic Preservation Act: Section 106

#### What is Section 106 of the National Historic **Preservation Act?**

It is a regulation that requires Federal agencies to consider effects of undertakings on historic properties.

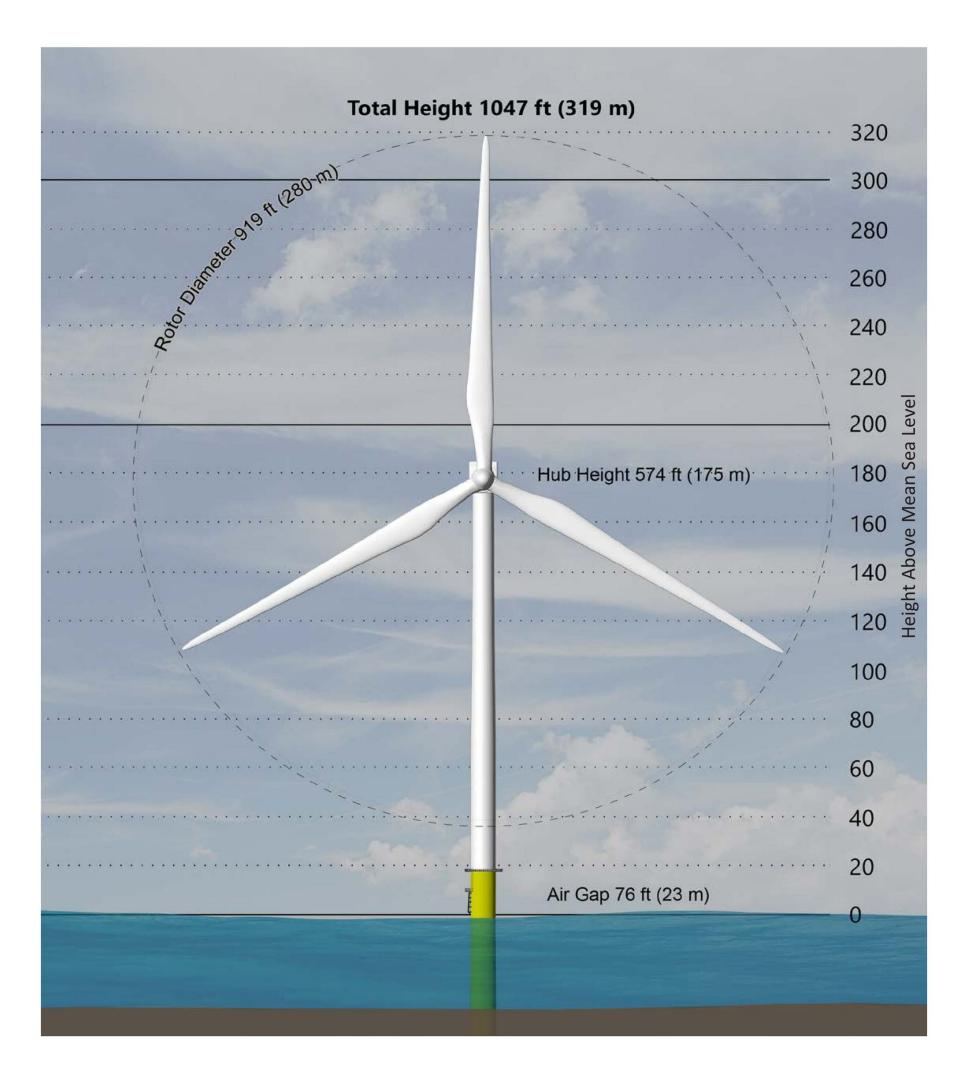
#### What will it do?

Ĩ

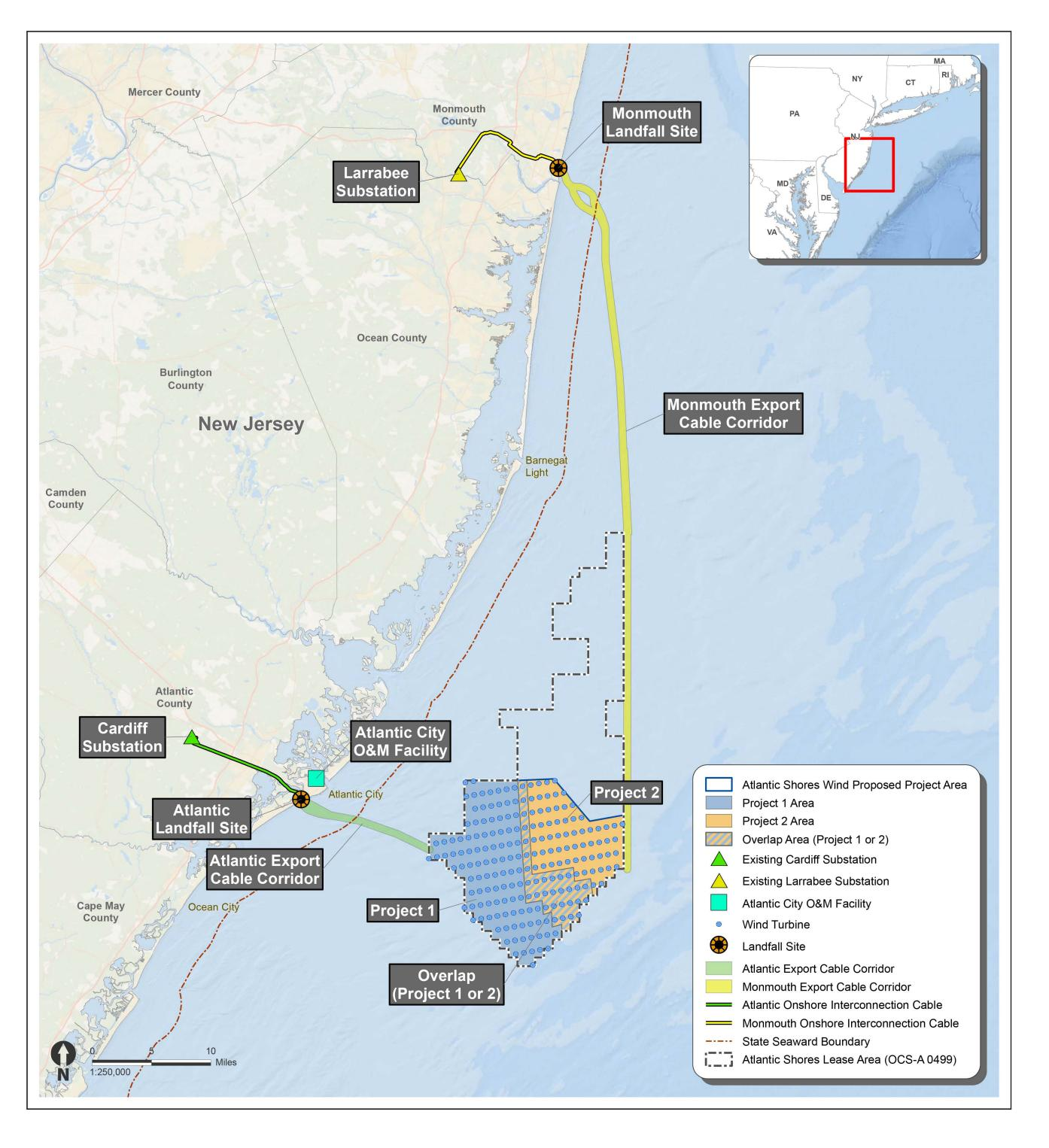
- Establish Area of Potential Effects (APE).
- Identify Historic Properties.
- Assess project effects on historic properties.
- Resolve adverse effects (avoid, minimize, or mitigate).

#### What are the National Register Criteria?

- Associated with significant historical events.
- Associated with the lives of persons significant in our past.
- Embody distinctive style, period, method of construction, or represent work of a master or possess high artistic values, or represent a district with components that may lack individual distinction.
- Properties that have yielded or may be likely to yield, information important in history or prehistory.



**Maximum Wind Turbine Generator Dimensions** 



**Project Location** 





## What is the Area of Potential Effects (APE) for the Atlantic Shores Offshore Wind Projects?

BOEM needs your input: do you know of historic properties (Buildings, Structures, Objects, Archaeological Sites, Districts, Landscapes, Traditional Cultural Properties) that may be affected by these projects?

These projects have three categories of APE:

- **2. Marine:** The depth and breadth of seabed potentially impacted by any bottom-disturbing activities

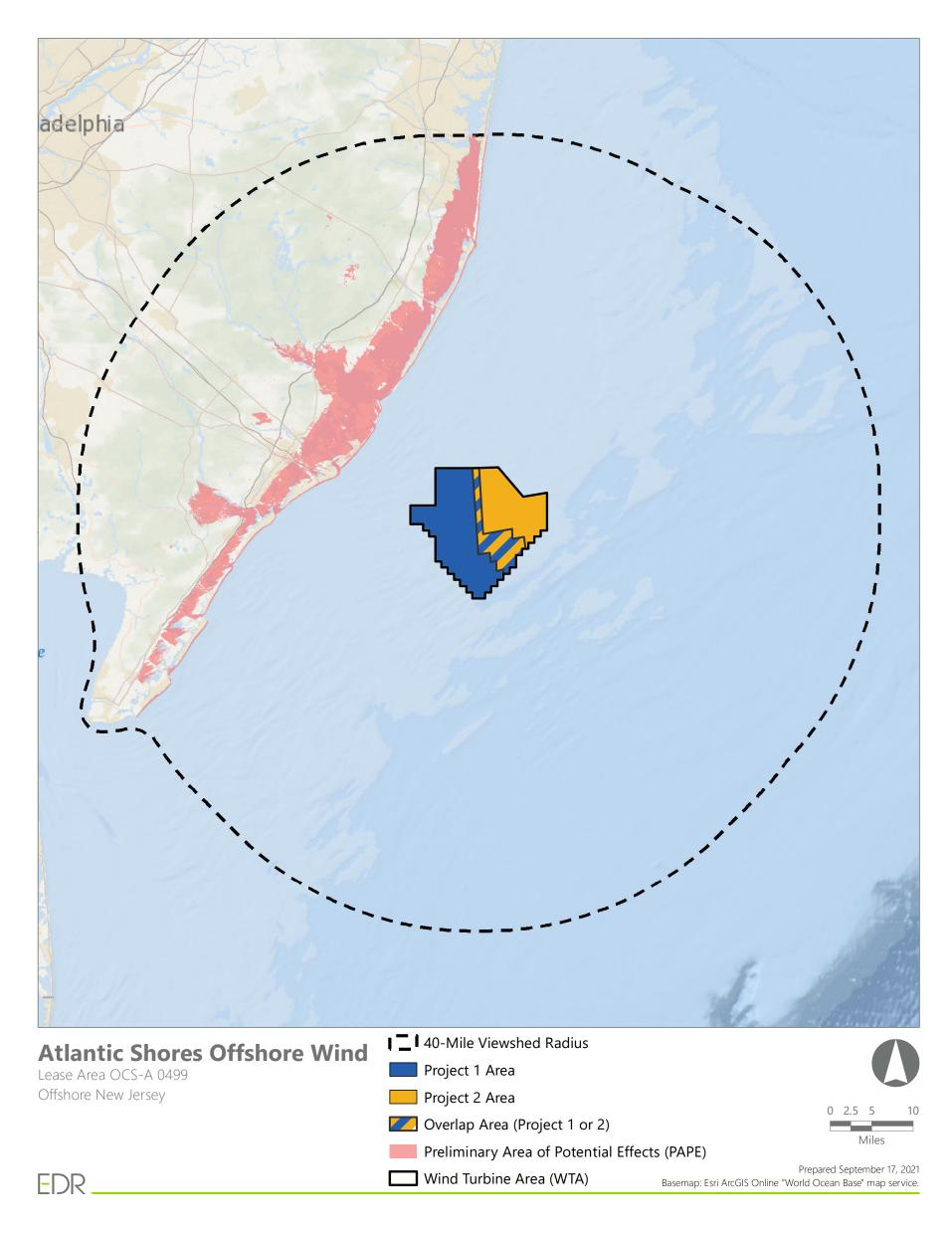


**1. Terrestrial:** The depth and breadth of terrestrial areas potentially impacted by any ground disturbing activities **3. Visual:** The viewshed from which renewable energy structures, whether located offshore or onshore, would be visible





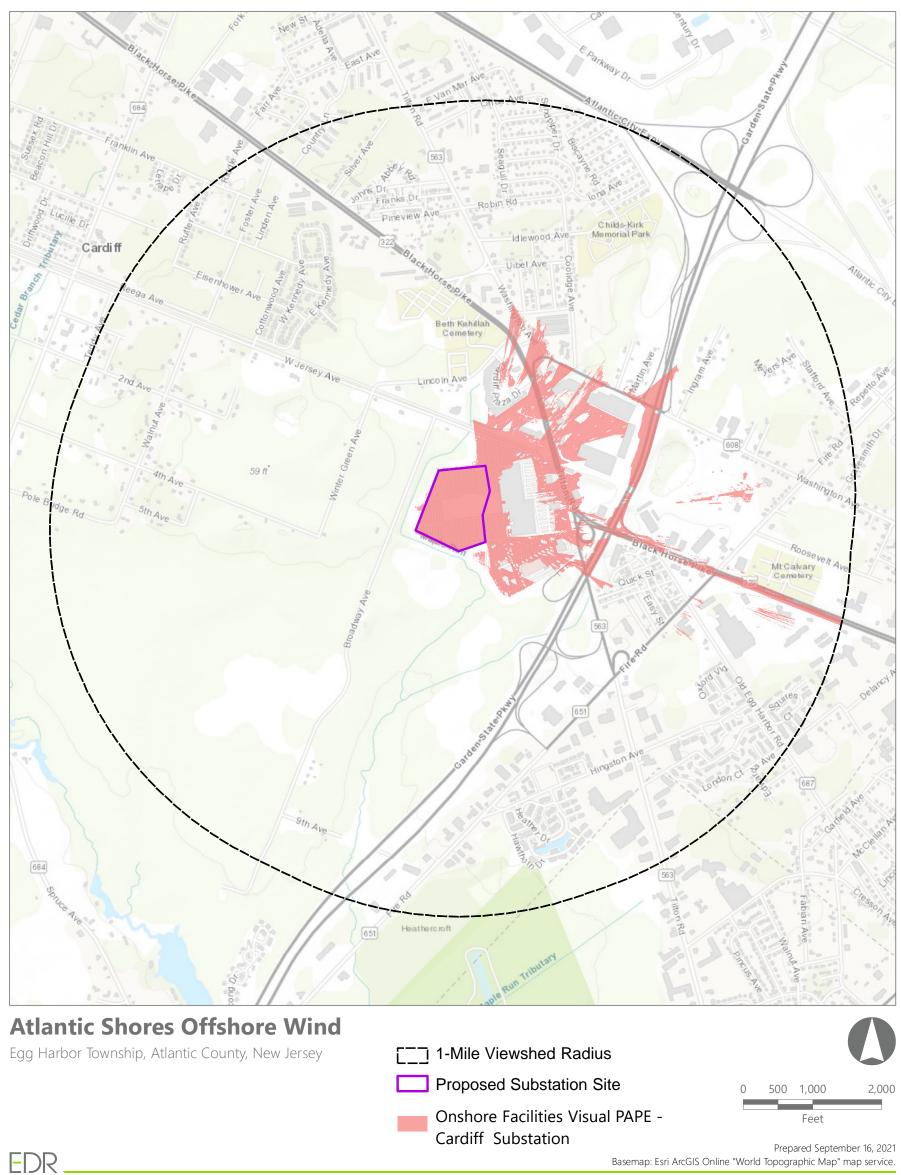
#### **Offshore Facilities Visual Preliminary APE**





For more information on BOEM's Renewable Energy Program, visit <u>www.boem.gov/Renewable-Energy</u>

## **Onshore Facilities Visual Preliminary APE - Cardiff Substation**







EDR.



Basemap: Esri ArcGIS Online "World Topographic Map" map service.

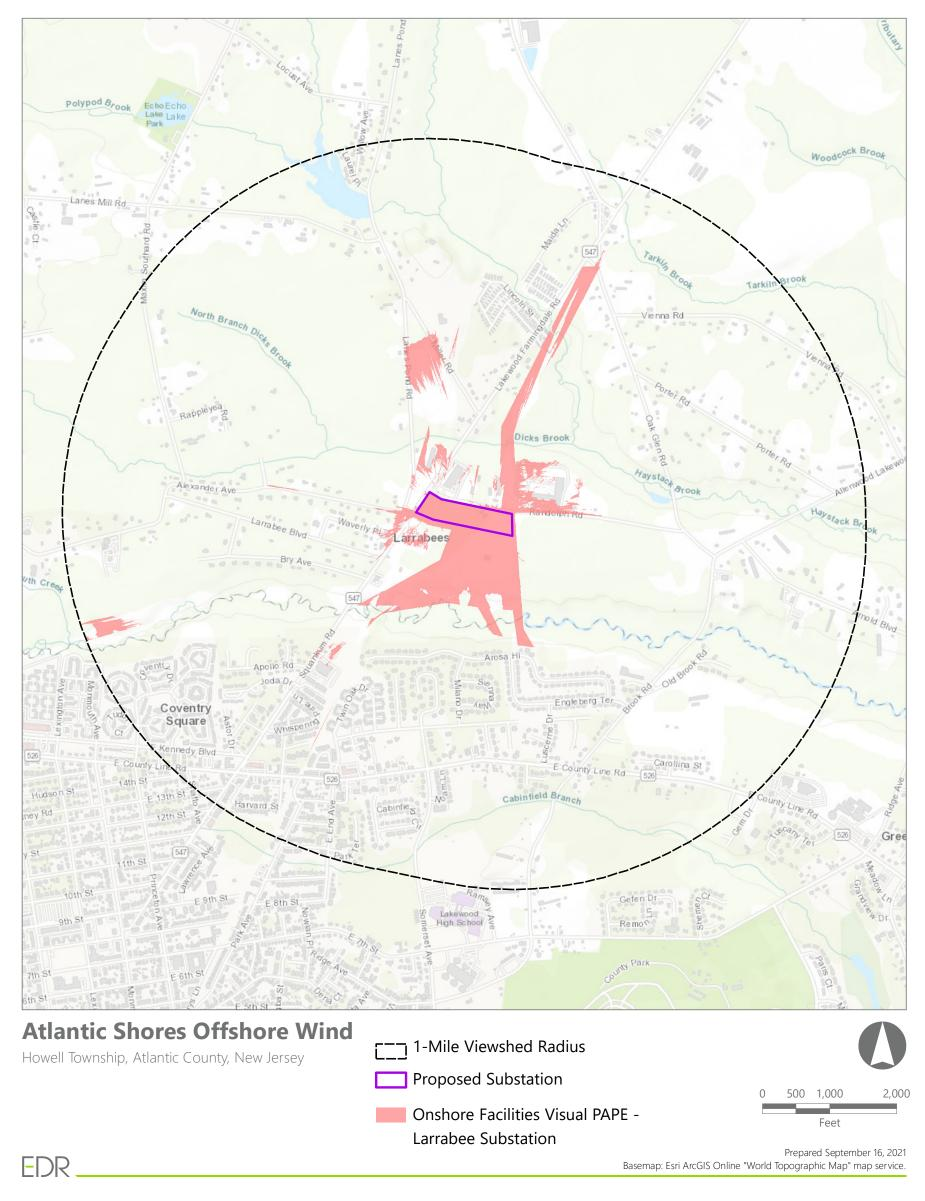


# Childs-Kirk **Atlantic Shores Offshore Wind** Egg Harbor Township, Atlantic County, New Jersey [\_\_] 1-Mile Viewshed Radius Proposed Substation Site 500 1,000 2,000 Onshore Facilities Visual PAPE -Cardiff Alternative Substation Prepared September 16, 2021

## **Onshore Facilities Visual Preliminary APE - Cardiff Alternative Substation**



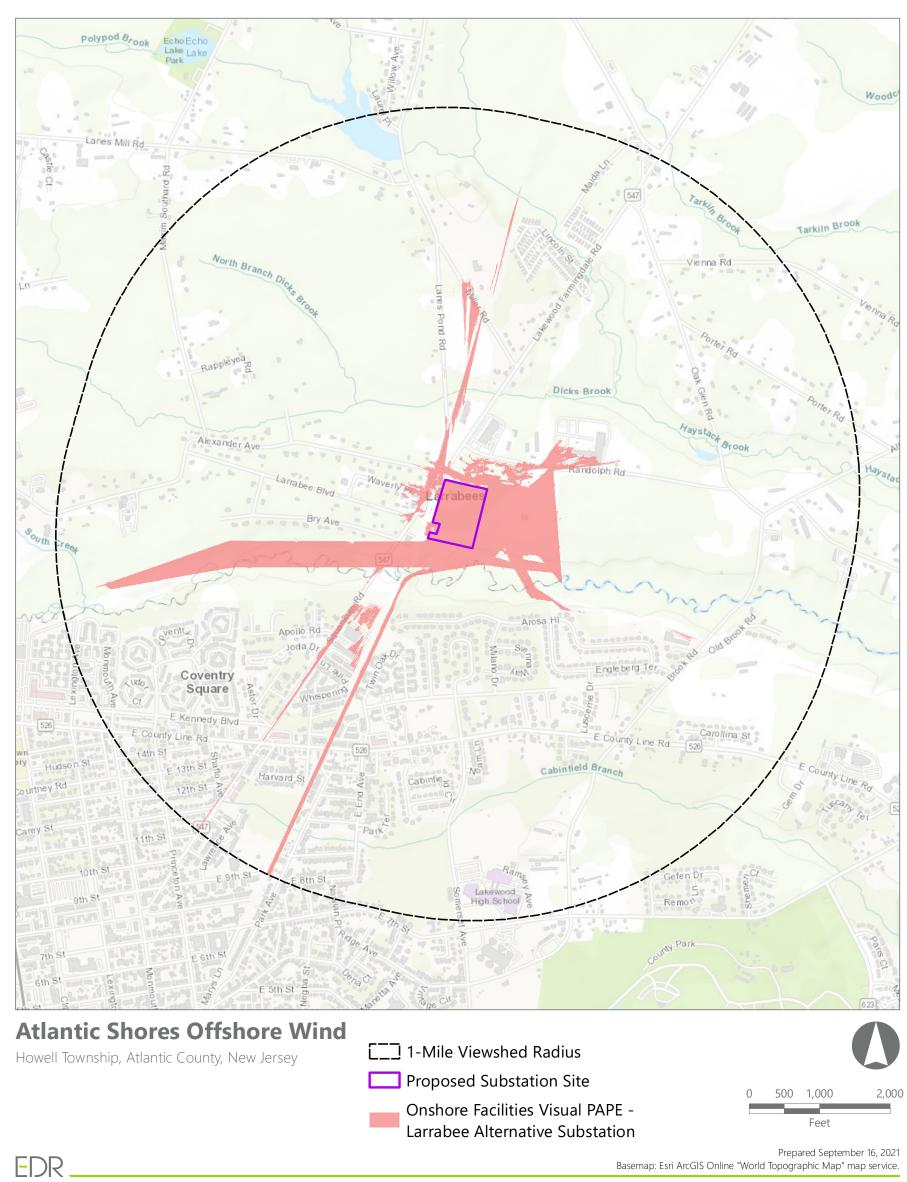
## Onshore Facilities Visual Preliminary APE - Larrabee Substation



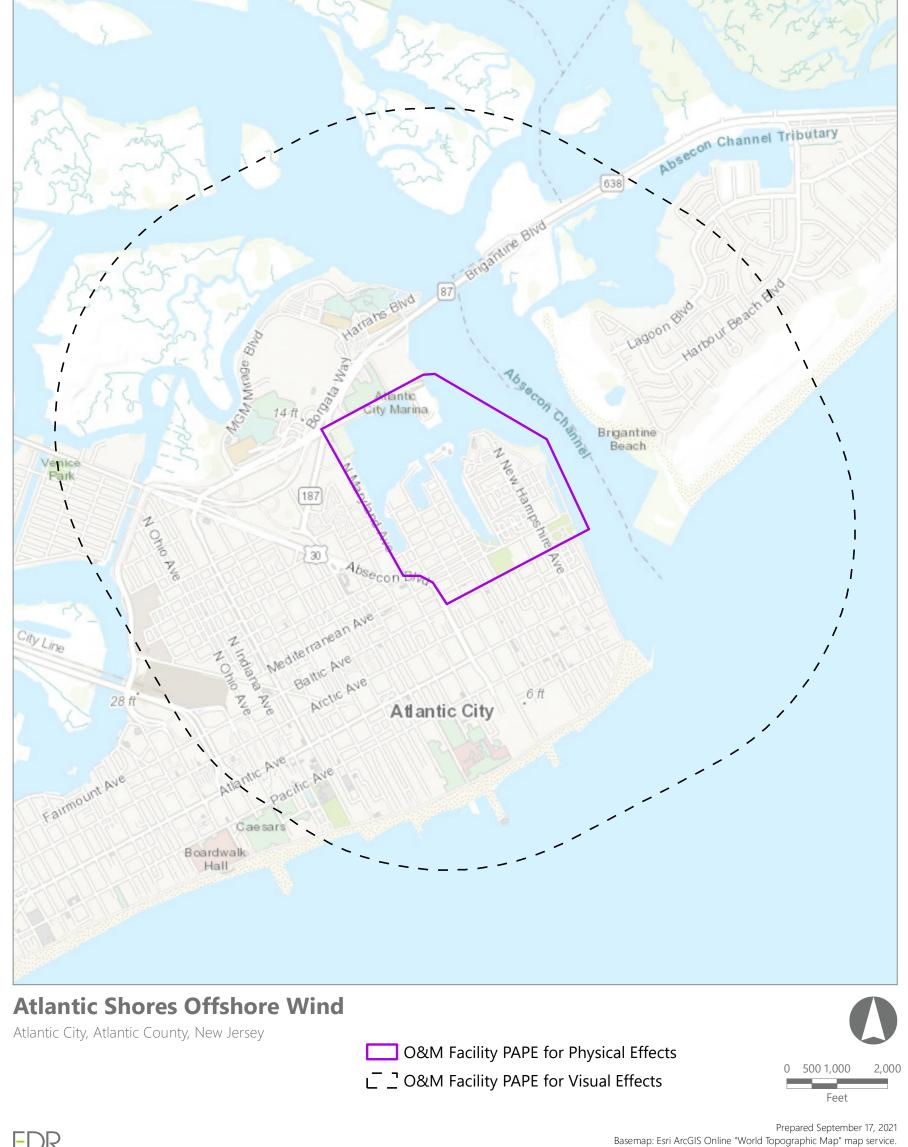


For more information on BOEM's Renewable Energy Program, visit <u>www.boem.gov/Renewable-Energy</u>

## Onshore Facilities Visual Preliminary APE -Larrabee Alternative Substation





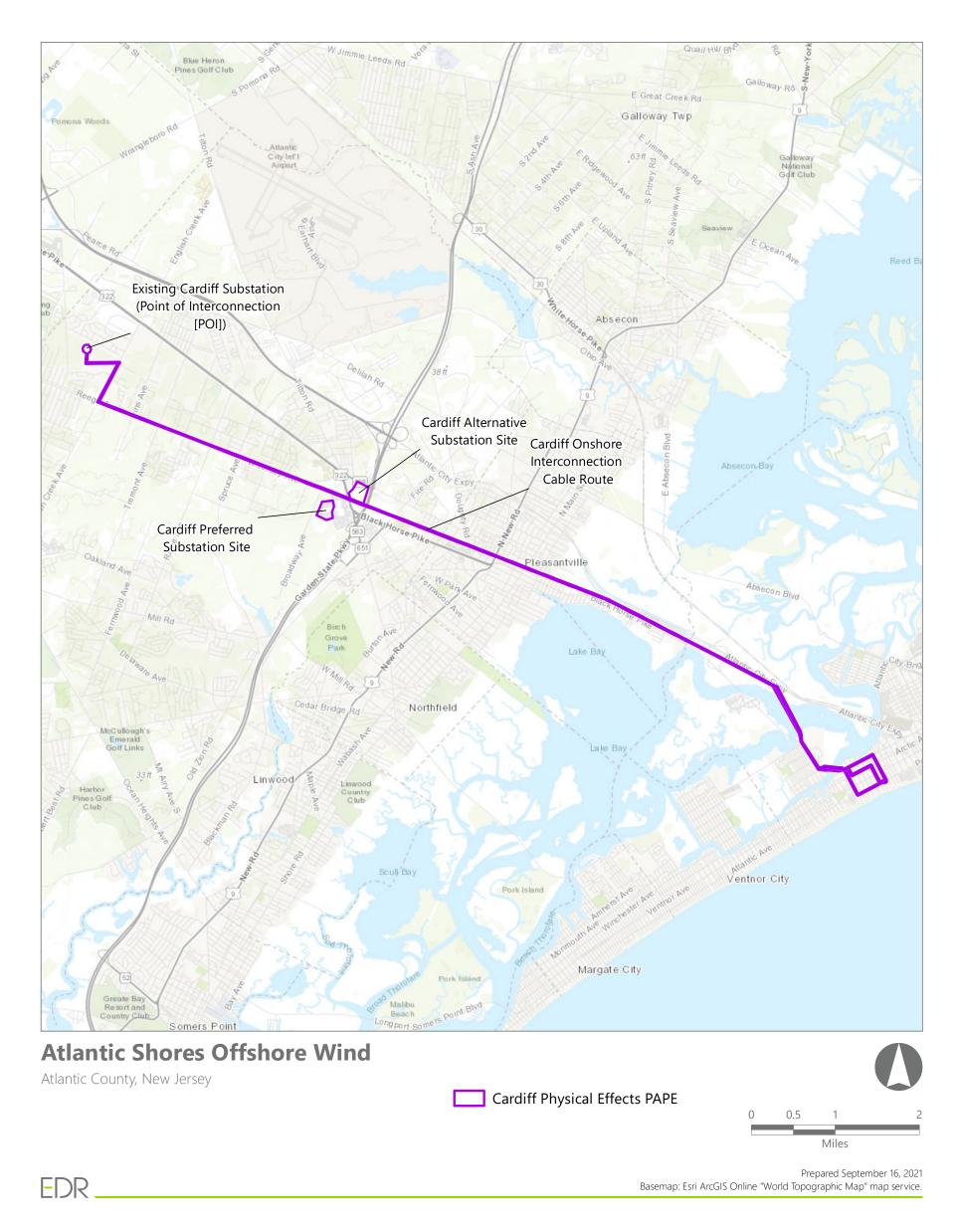


EDR.



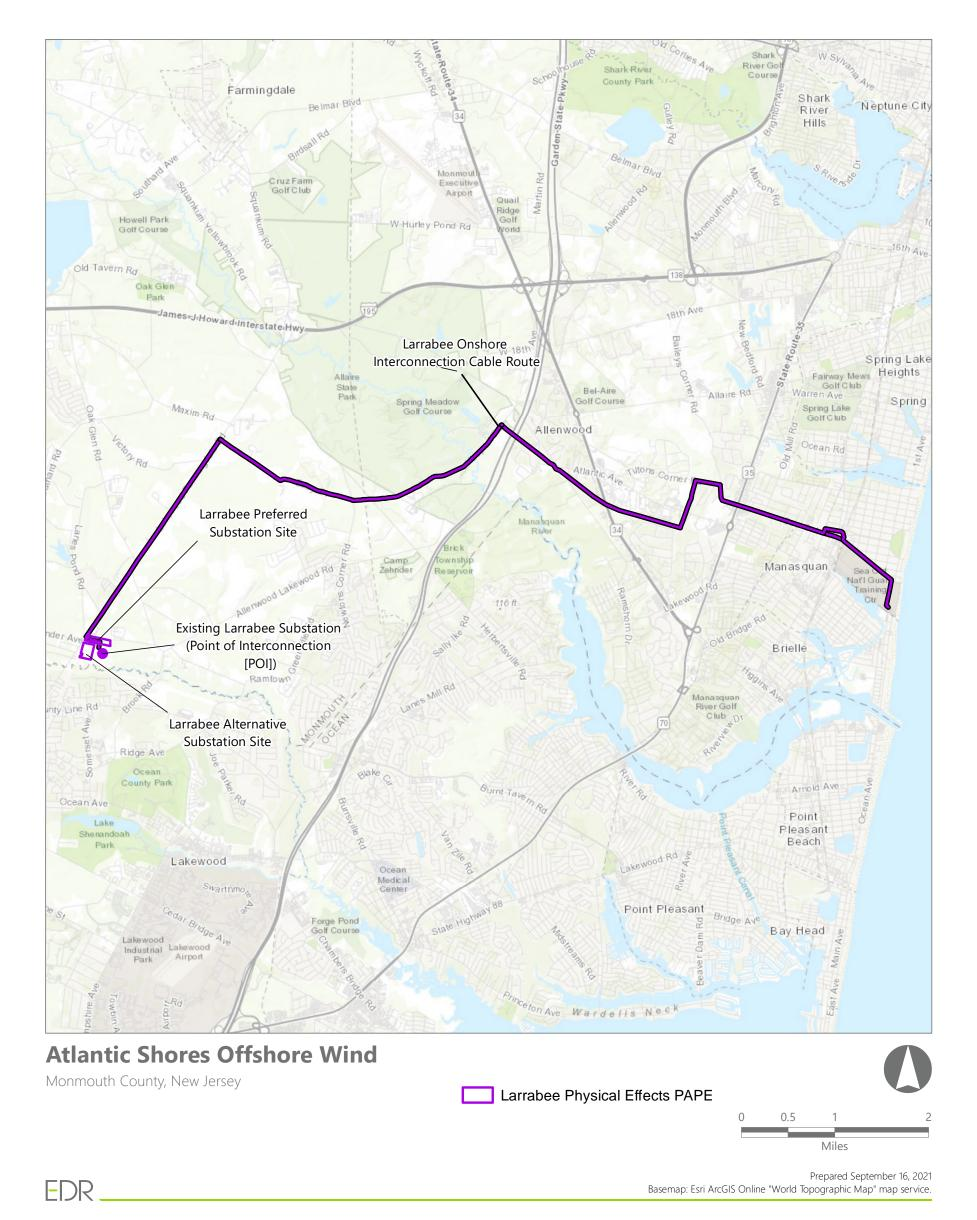
#### **Operations & Maintenance Facility Preliminary APE**





#### Cardiff Onshore Physical Effects Preliminary APE



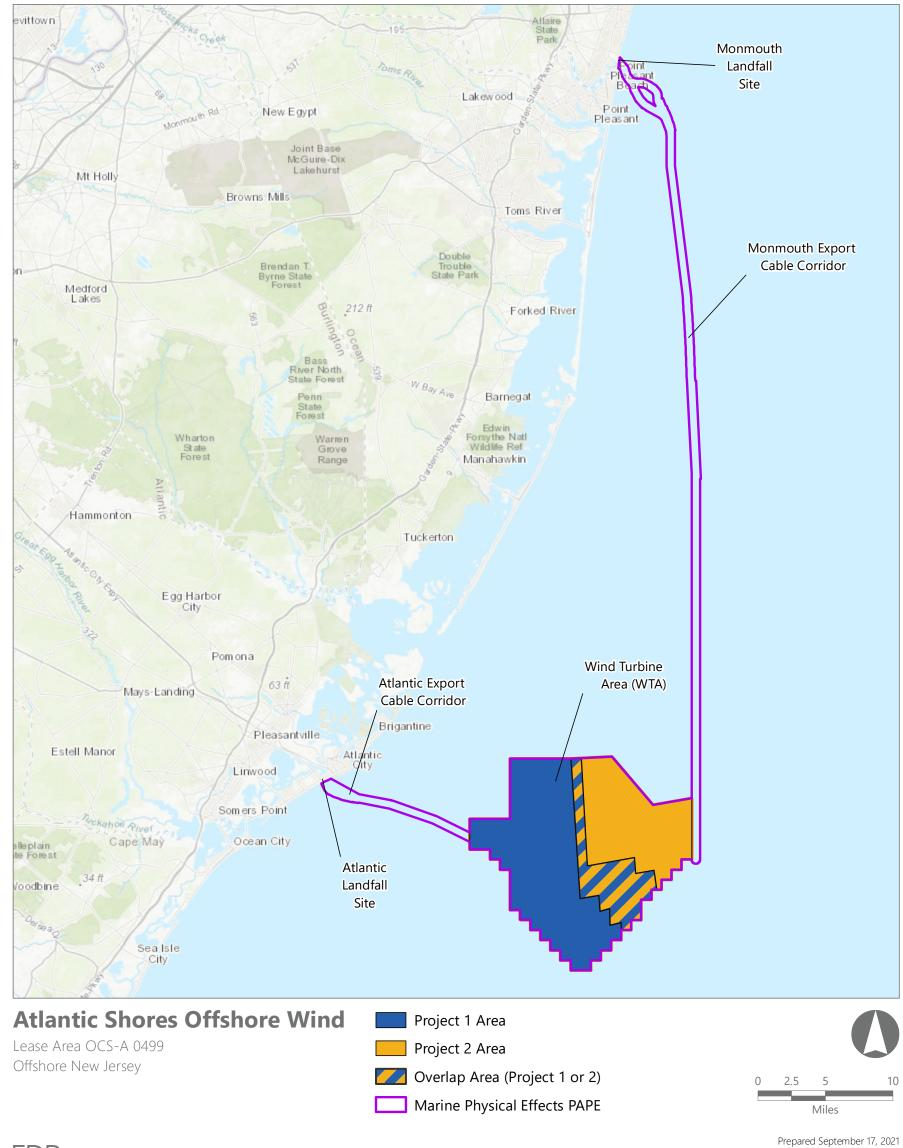


#### Larrabee Onshore Physical Effects Preliminary APE



EDR

Basemap: Esri ArcGIS Online "World Topographic Map" map service.



#### Marine Physical Effects Preliminary APE



## **Request for Public Input**

BOEM seeks comment and input regarding the identification of historic properties and/or potential effects to historic properties from activities associated with approval of the Projects, as well as reasonable alternatives (e.g., size, geographic, or other restrictions on construction and siting of facilities and activities) and potential mitigation measures to be analyzed in the EIS, as well as provide additional information. Mitigation measures may include ways to avoid, minimize, or otherwise treat and resolve adverse effects on historic properties.



