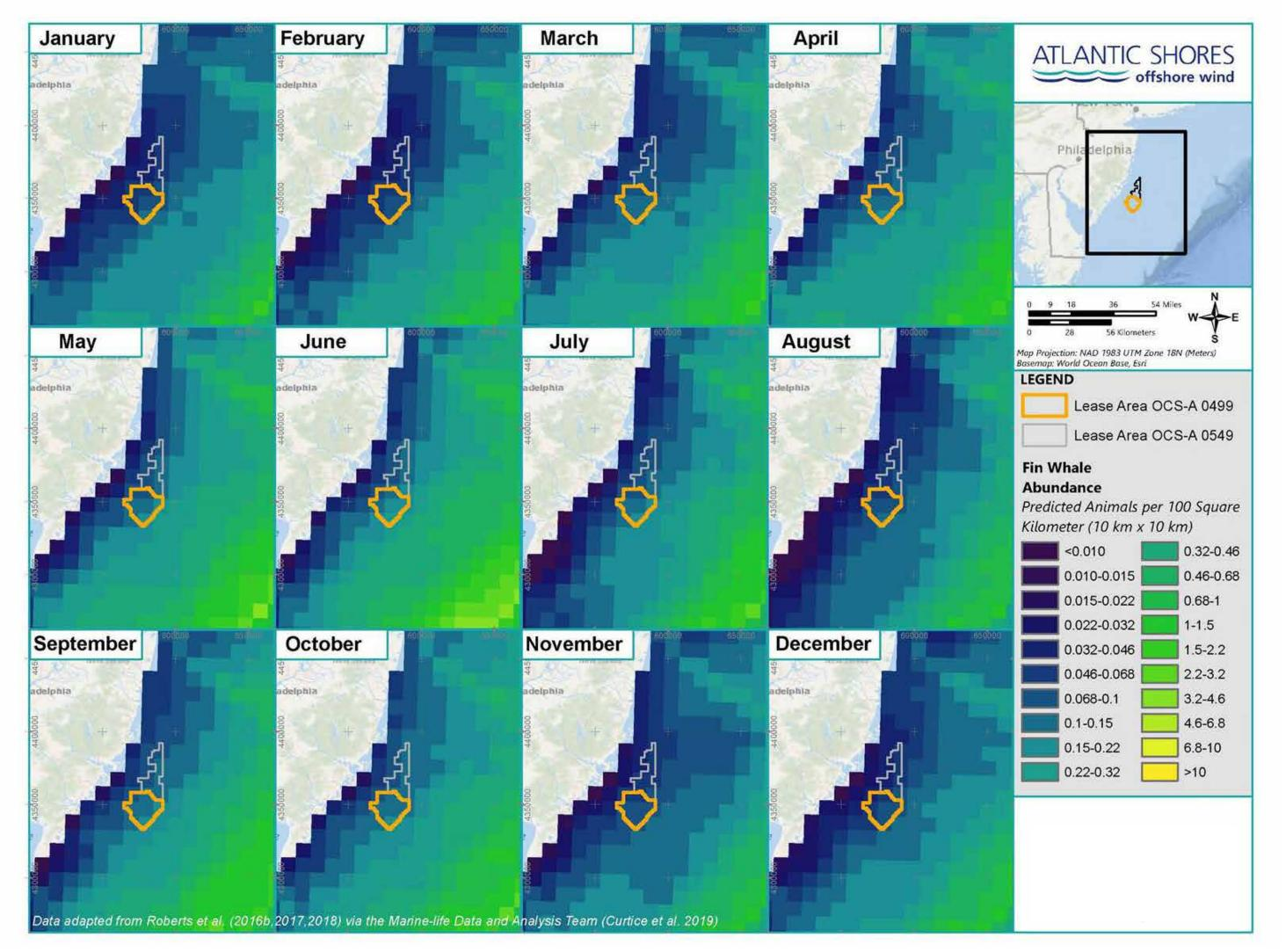




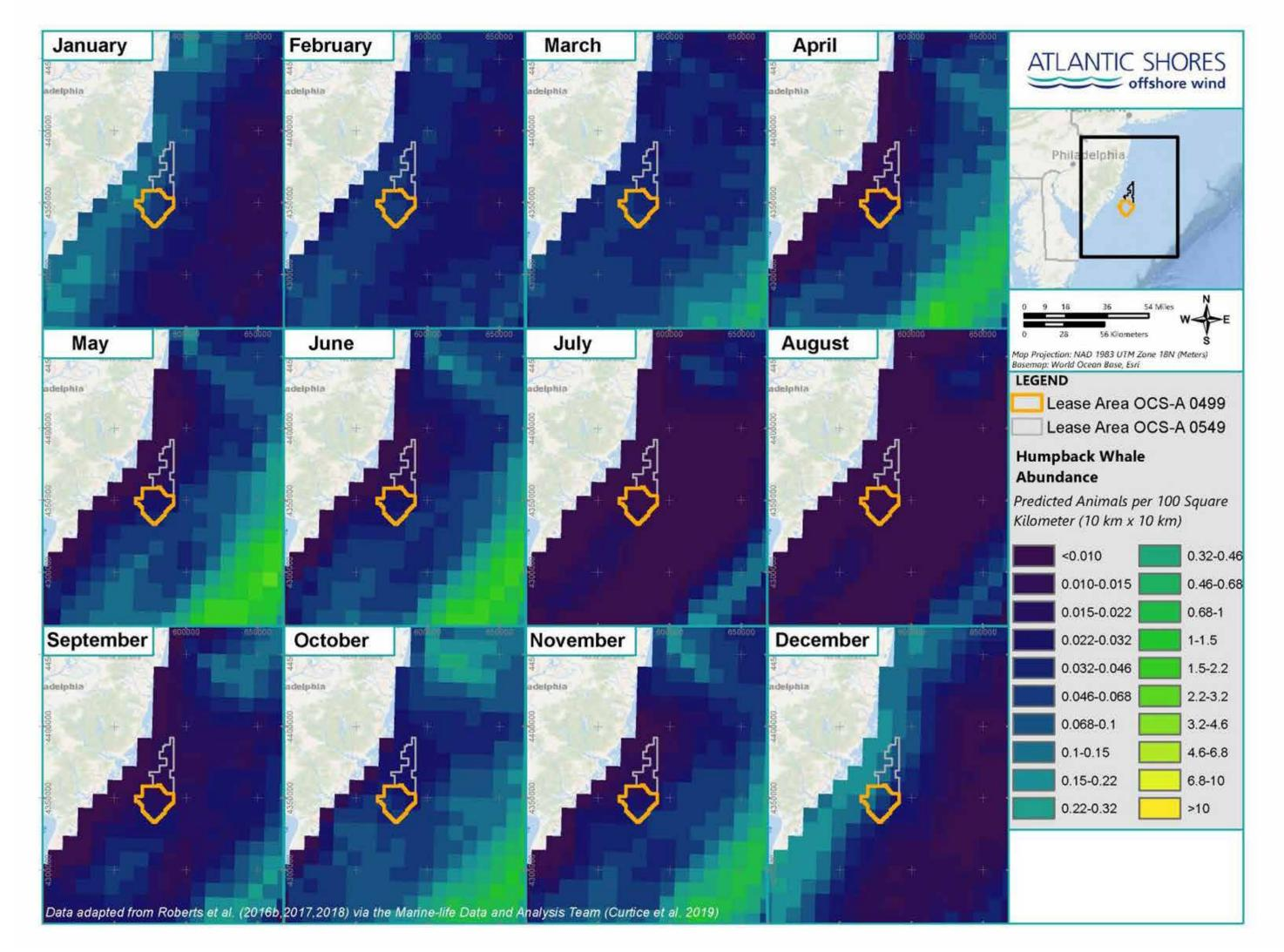
Atlantic Shores Offshore Wind South Project

# Large Whale and Sea Turtle Densities

## Large Whale Modeled Density Maps



Fin Whale: Monthly Modeled Distribution Near the Offshore Project Area



Humpback Whale: Monthly Modeled Distribution Near the Offshore Project Area



### For more information, please visit:

https://www.boem.gov/renewable-energy/state-activities/ atlantic-shores-south

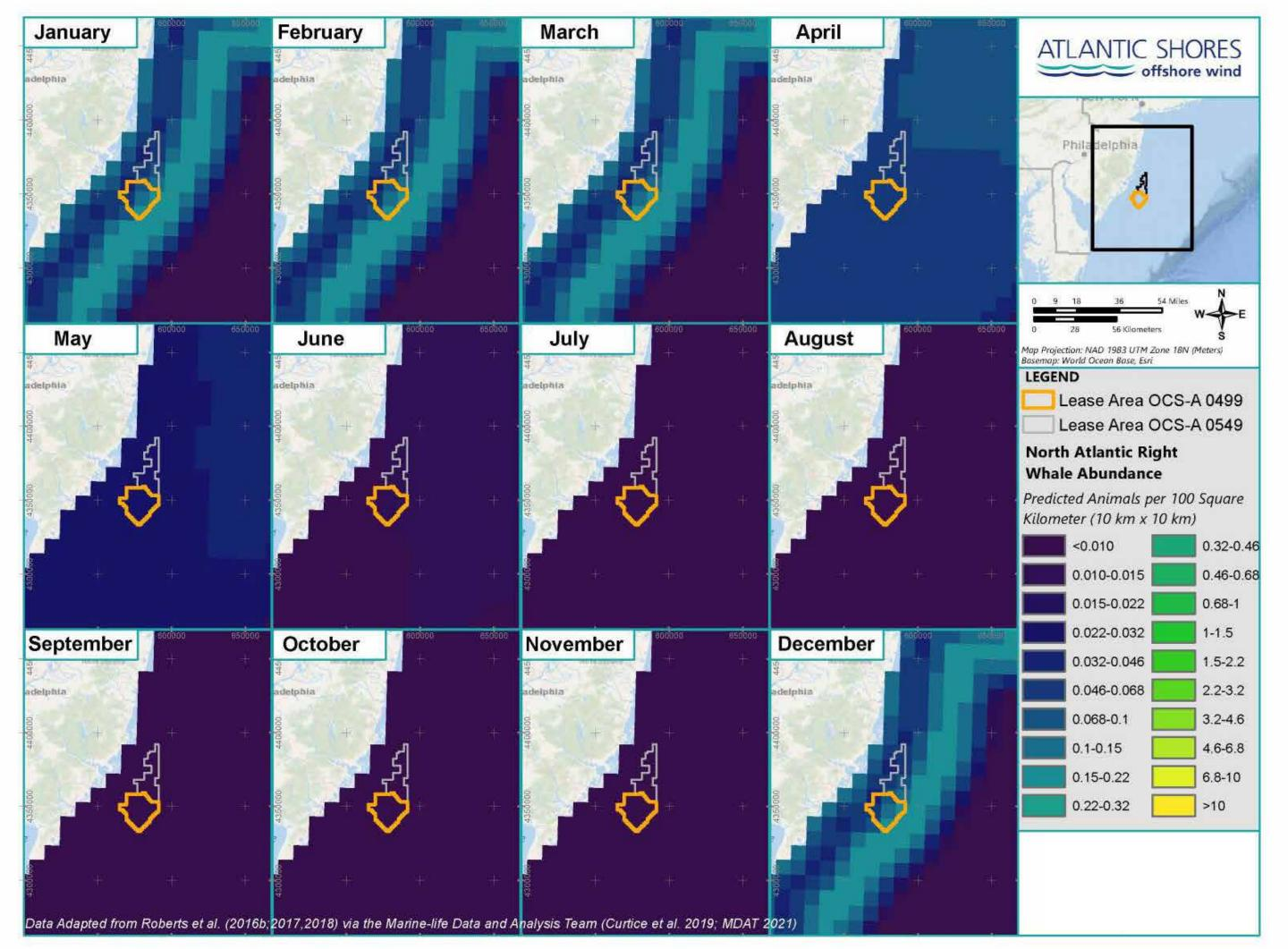




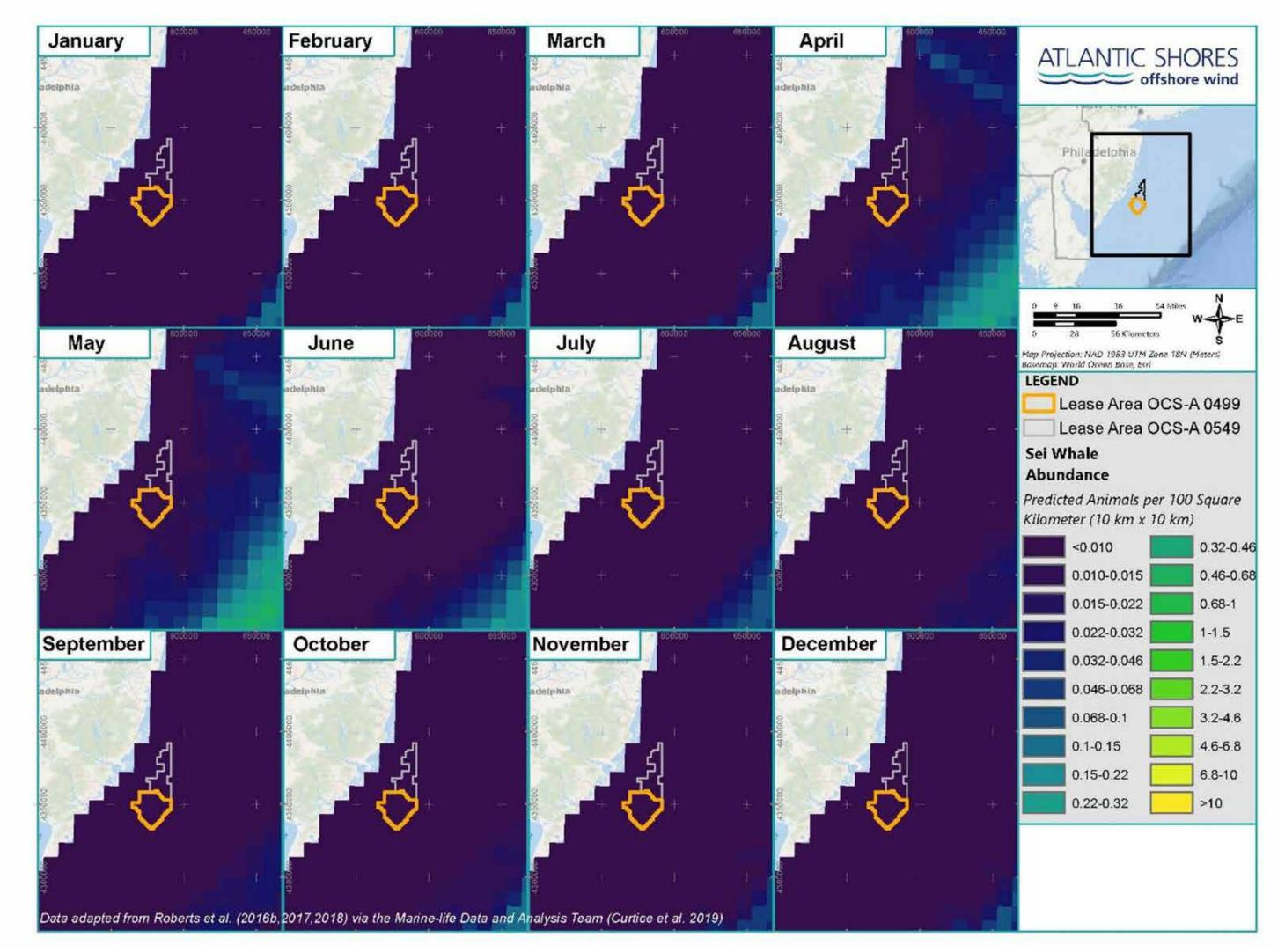
Atlantic Shores Offshore Wind South Project

# Large Whale and Sea Turtle Densities

## Large Whale Modeled Density Maps



North Atlantic Right Whale: Monthly Modeled Distribution Near the Offshore Project Area



Sei Whale: Monthly Modeled Distribution Near the Offshore Project Area

#### Sources:

Roberts, J.J., L. Mannocci, and P.N. Halpin. 2016b. Final Project Report: Marine Species Density Data Gap Assessments and Update for the AFTT Study Area, 2015-2016 (Base Year). Version 1.0. Report by the Duke University Marine Geospatial Ecology Lab for Naval Facilities Engineering Command, Atlantic Durham, NC, USA. Roberts, J.J., L. Mannocci, and P.N. Halpin. 2017. Final Project Report: Marine Species Density Data Gap Assessments and Update for the AFTT Study Area, 2016-2017 (Opt. Year 1). Version 1.4. Report by Duke University Marine Geospatial Ecology Lab for Naval Facilities Engineering Command, Atlantic, Durham, NC, USA. Roberts, J.J., L. Mannocci, R.S. Schick, and P.N. Halpin. 2018. Final Project Report: Marine Species Density Data Gap Assessments and Update for the AFTT Study Area, 2017-2018 (Opt. Year 2). Version 1.2. Report by the Duke University Marine Geospatial Ecology Lab for Naval Facilities Engineering Command, Atlantic Durham, NC, USA. Roberts, J.J., L. Mannocci, R.S. Schick, and P.N. Halpin. 2018. Final Project Report: Marine Species Density Data Gap Assessments and Update for the AFTT Study Area, 2017-2018 (Opt. Year 2). Version 1.2. Report by the Duke University Marine Geospatial Ecology Lab for Naval Facilities Engineering Command, Atlantic Durham, NC, USA. Curtice, C., J. Cleary, E. Shumchenia, and P.N. Halpin. 2019. Marine-life Data and Analysis Team (MDAT) Technical Report on the Methods and Development of Marine-life Data to Support Regional Ocean Planning and Management. Report for the Marine-life Data and Analysis Team (MDAT). <u>http://seamap.env.duke.edu/models/MDAT/MDAT-Technical-Report.pdf</u>.

MDAT. 2021. https://seamap.env.duke.edu/models/mdat/



### For more information, please visit:

https://www.boem.gov/renewable-energy/state-activities/ atlantic-shores-south

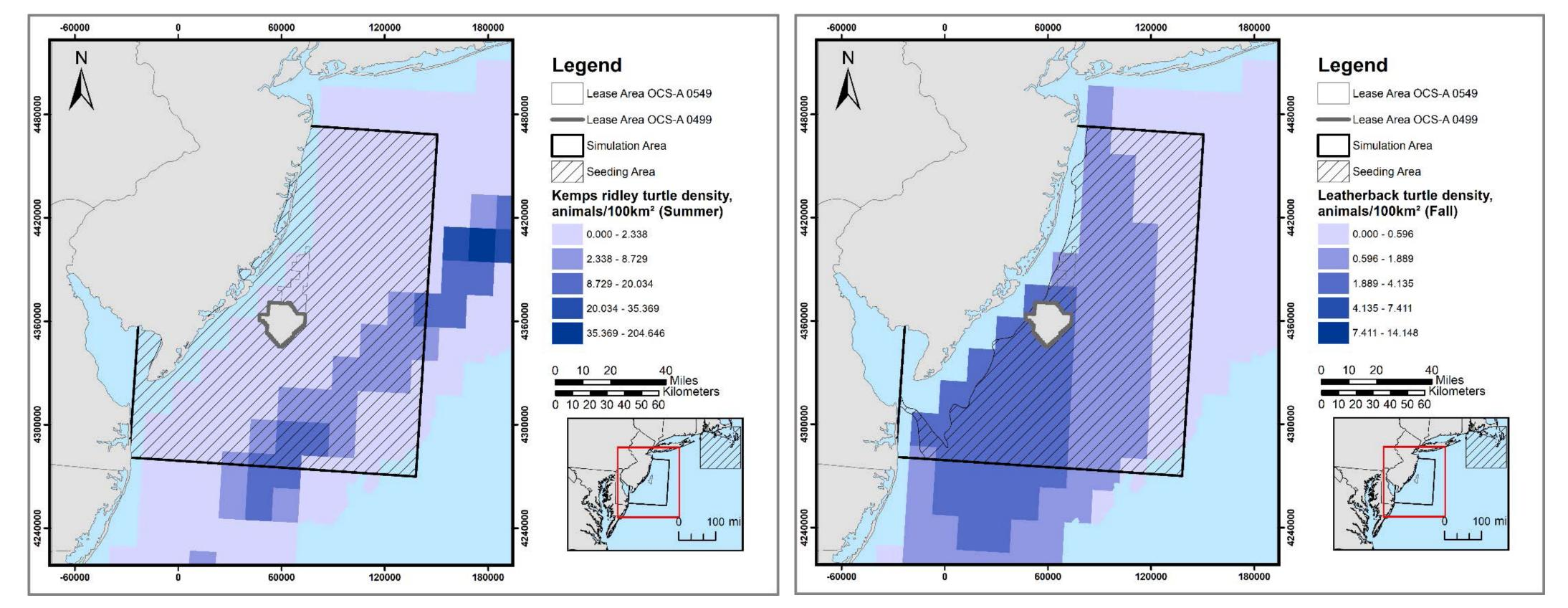




**Atlantic Shores Offshore Wind South Project** 

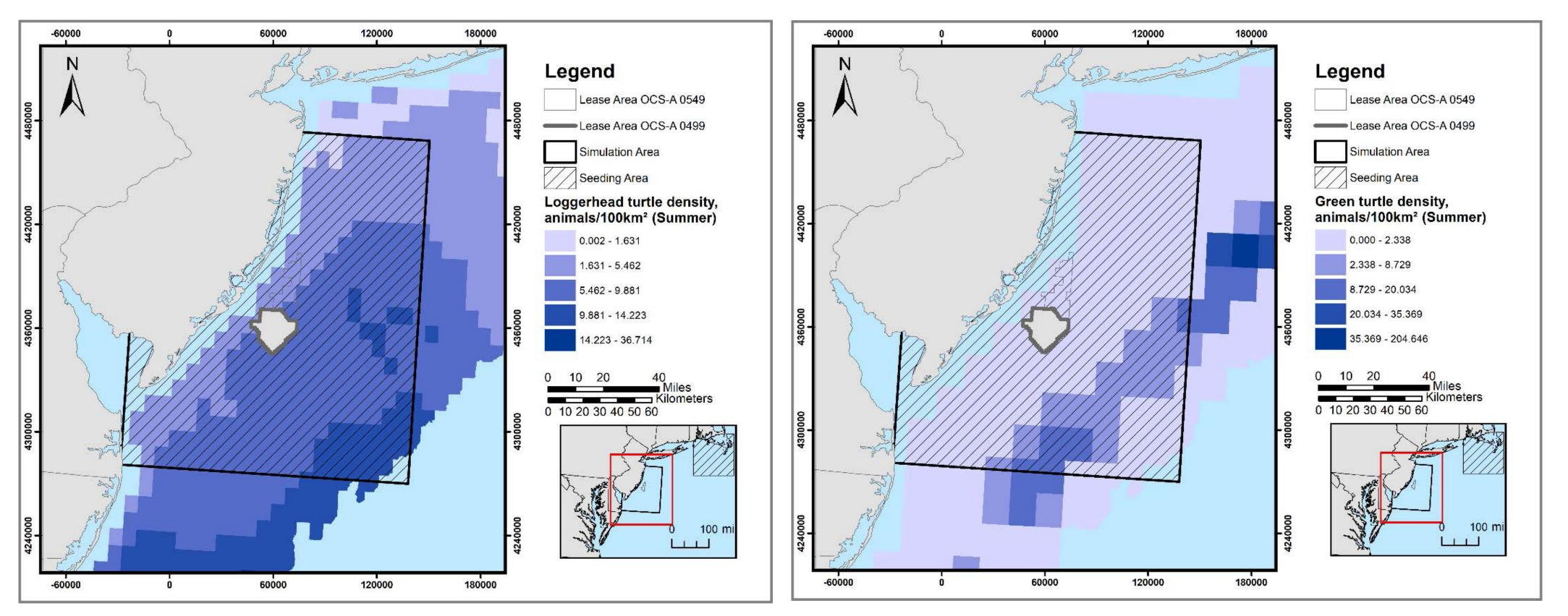
# Large Whale and Sea Turtle Densities

## **Turtle Modeled Seeding Area and Density Maps**



#### Kemps ridley turtle seeding range





#### Loggerhead turtle seeding range

### Green turtle seeding range

The seeding area accounts for a species' habitat preferences. As the leatherback sea turtle prefers deeper waters, its seeding range is restricted to the deeper portion of the simulation area. The other three sea turtle species are found in shallow waters; therefore, their seeding areas extend over the entire simulation area.

Sources:

Department of the Navy (US). 2017. U.S. Navy marine species density database phase III for the Atlantic Fleet training and testing study area. NAVFAC Atlantic Final Technical Report. Naval Facilities Engineering Command Atlantic, Norfolk, VA.

Normandeau Associates Inc. and APEM Inc. 2018. Digital Aerial Baseline Survey of Marine Wildlife in Support of Offshore Wind Energy: Summary Report. Report by Normandeau Associates Inc. and APEM Inc. for New York State Energy Research and Development Authority. <u>https://remote.normandeau.com/docs/NYSERDA\_Summer\_2018\_Taxonomic\_Analysis\_Summary\_Report.pdf</u>.

Normandeau Associates Inc. and APEM Inc. 2019a. Digital Aerial Baseline Survey of Marine Wildlife in Support of Offshore Wind Energy: Spring 2019 Taxonomic Analysis Summary Report. Report by Normandeau Associates Inc. and APEM Inc. for New York State Energy Research and Development Authority. <u>https://remote.normandeau.com/docs/NYSERDA\_Spring\_2019\_Taxonomic\_Analysis\_Summary\_Report.pdf</u>.

Normandeau Associates Inc. and APEM Inc. 2019b. Digital Aerial Baseline Survey of Marine Wildlife in Support of Offshore Wind Energy: Fall 2018 Taxonomic Analysis Summary Report. Report by Normandeau Associates Inc. and APEM Inc. for New York State Energy Research and Development Authority. https://remote.normandeau.com/docs/NYSERDA\_Fall\_2018\_Taxonomic\_Analysis\_Summary\_Report.pdf.

Normandeau Associates Inc. and APEM Ltd. 2019. Digital Aerial Baseline Survey of Marine Wildlife in Support of Offshore Wind Energy: Summer 2016–Spring 2018 Fourth Interim Report. Second annual report by Normandeau Associates Inc. and APEM Ltd. for New York State Energy Research. 149 p. https://remote.normandeau.com/docs/NYSERDA\_2016-2018\_4th\_Semi-Annual\_report.pdf.

Normandeau Associates Inc. and APEM Inc. 2020. Digital Aerial Baseline Survey of Marine Wildlife in Support of Offshore Wind Energy: Winter 2018-2019 Taxonomic Analysis Summary Report. Report by Normandeau Associates Inc. and APEM Inc. for New York State Energy Research and Development Authority. https://remote.normandeau.com/docs/NYSERDA Winter 2018 19 Taxonomic Analysis Summary Report.pdf.



### For more information, please visit:

https://www.boem.gov/renewable-energy/state-activities/ atlantic-shores-south