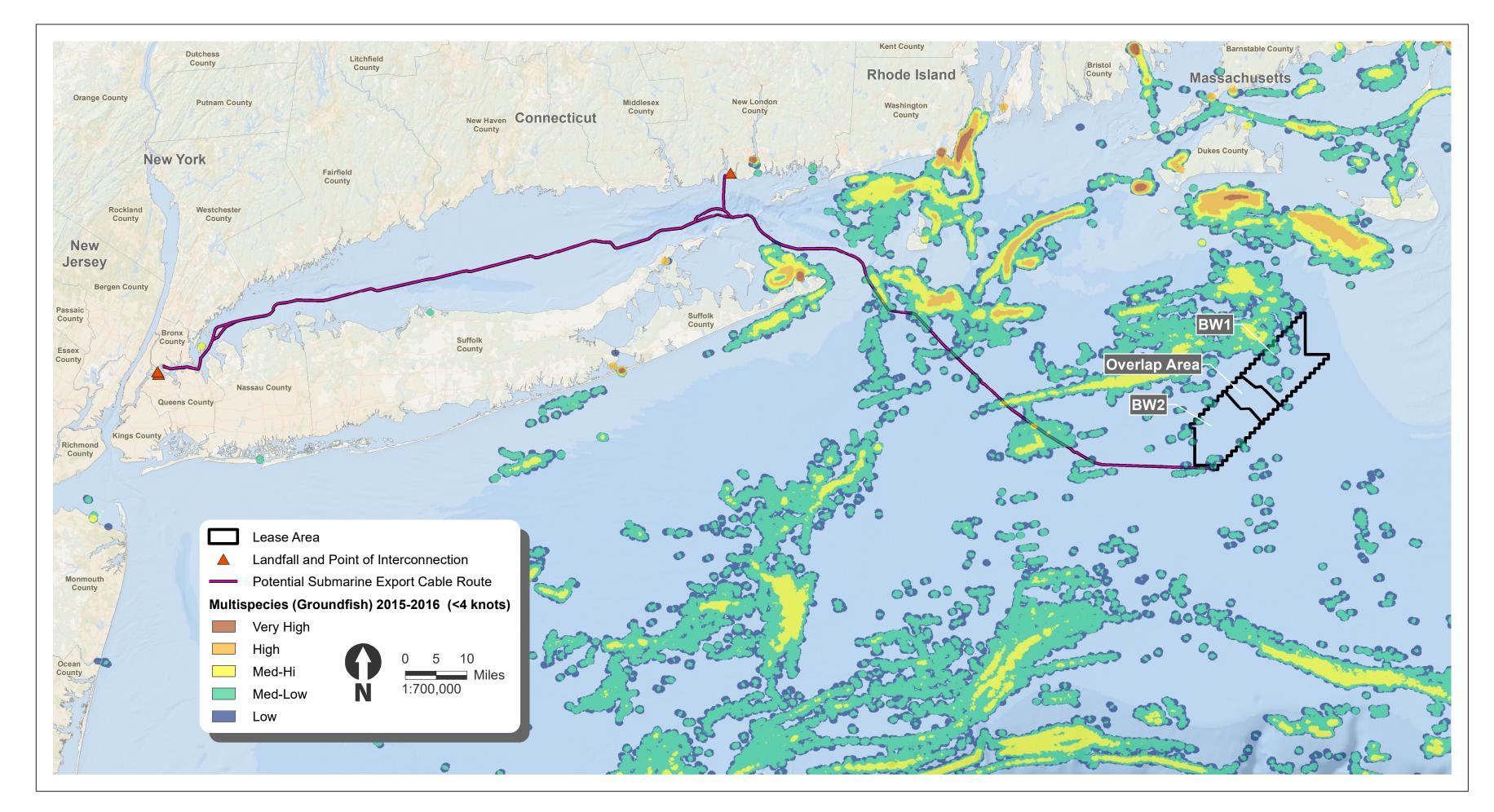


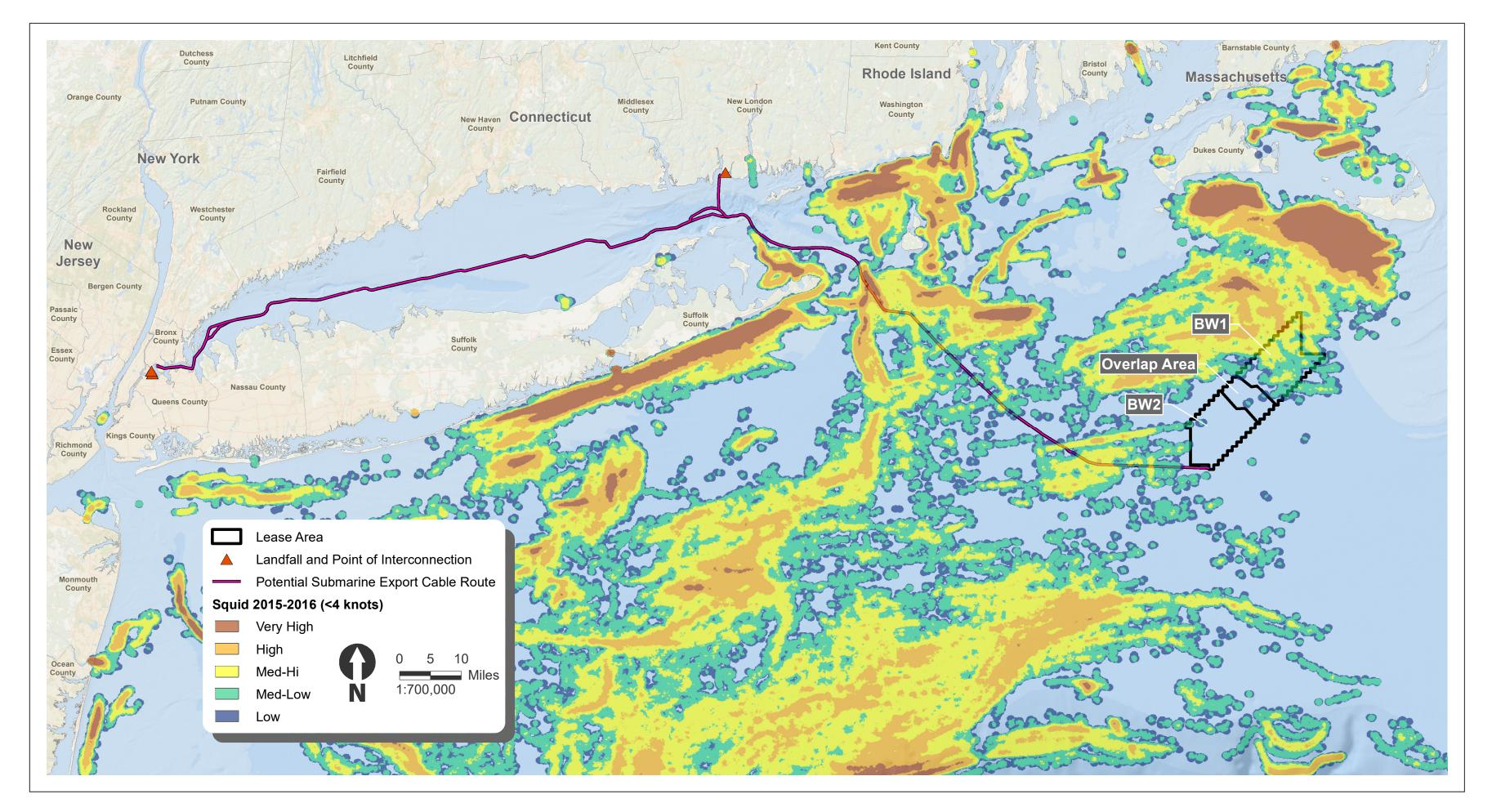


Beacon Wind Project

Commercial Fishing Density



Multi-Species Groundfish Otter Trawling at <4 Knots (7.4 Km/Hr), 2015-2016 Vessel Monitoring System (VMS) Data



Squid Trawling at <4 Knots (7.4 Km/Hr), 2015-2016 VMS Data



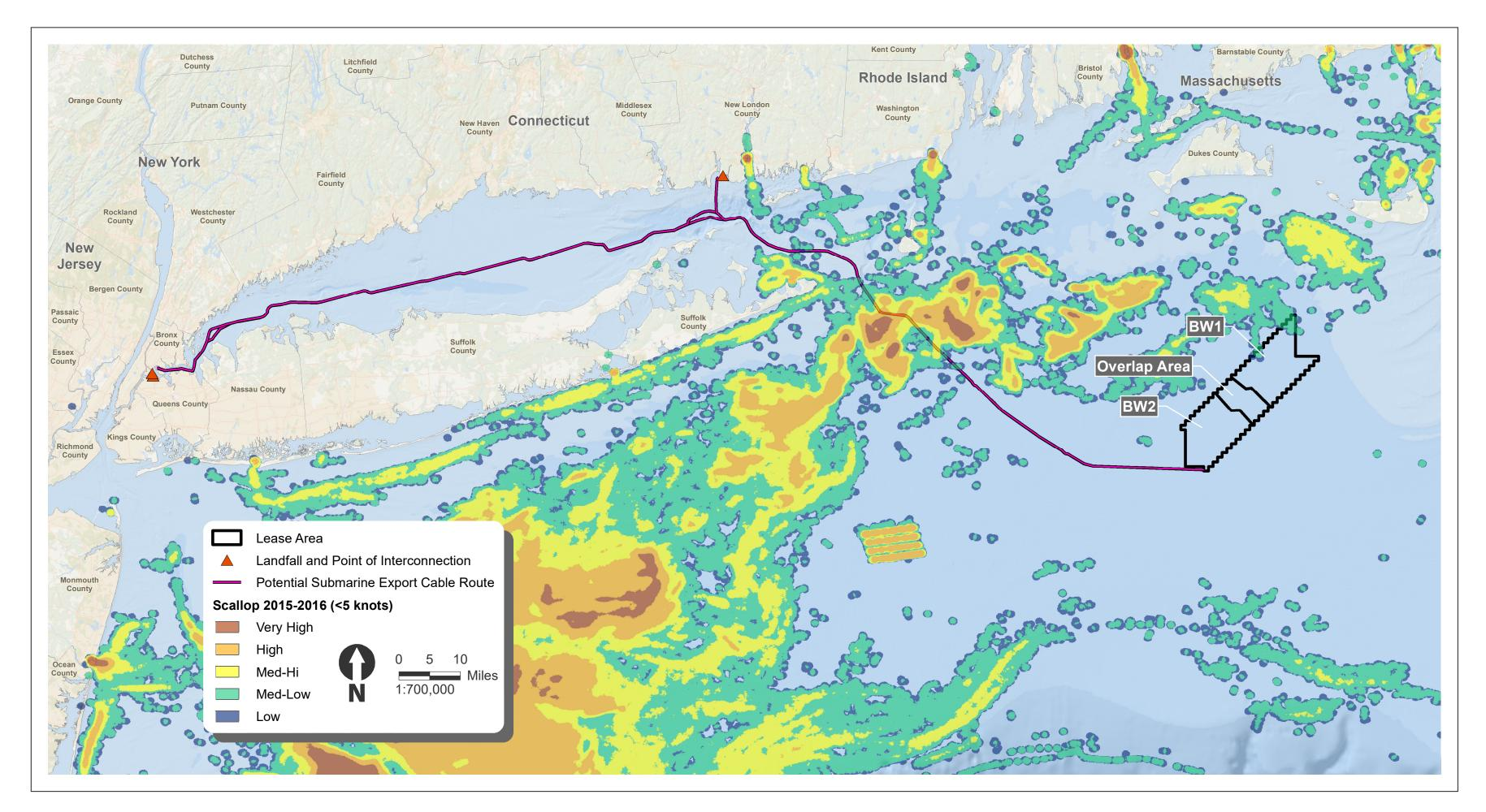
For more information, please visit:



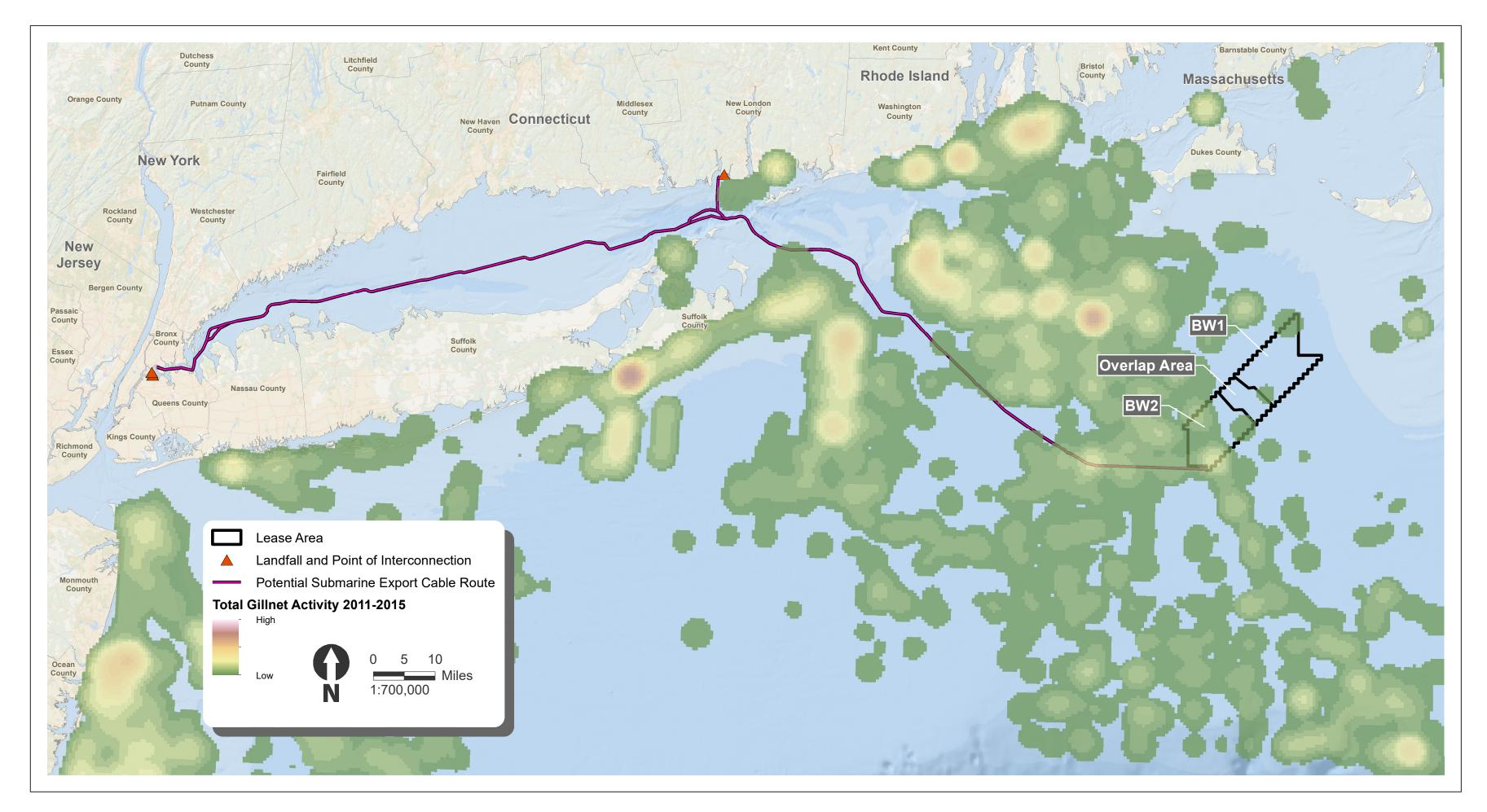


Beacon Wind Project

Commercial Fishing Density



Scallop Fishing Activity at < 5 Knots (9.3 Km/Hr), 2015-2016 VMS Data



Surfclam/Quahog Fishing Activity at < 4 Knots (7.4 Km/Hr), 2015-2016 VMS Data



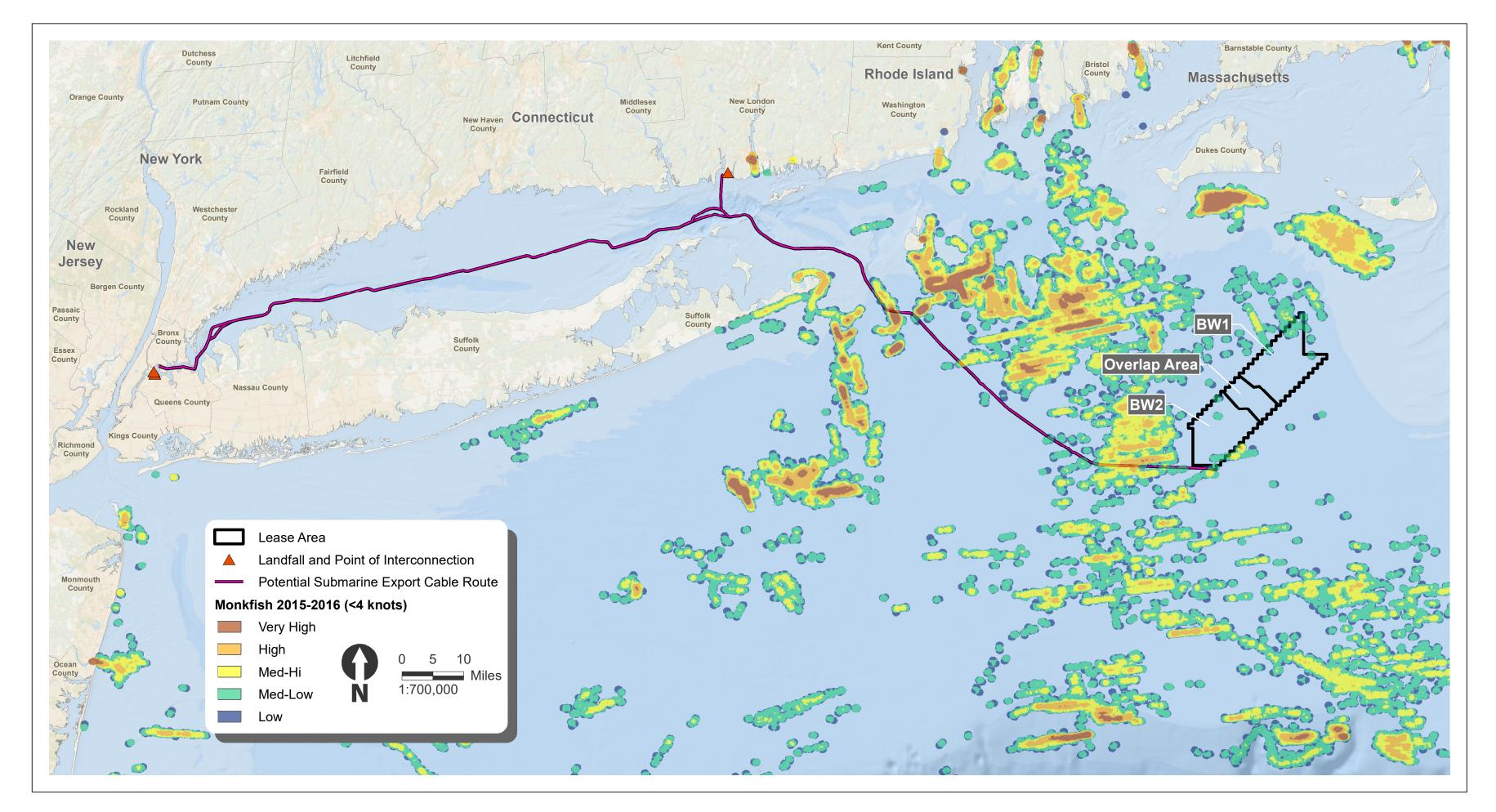
For more information, please visit:



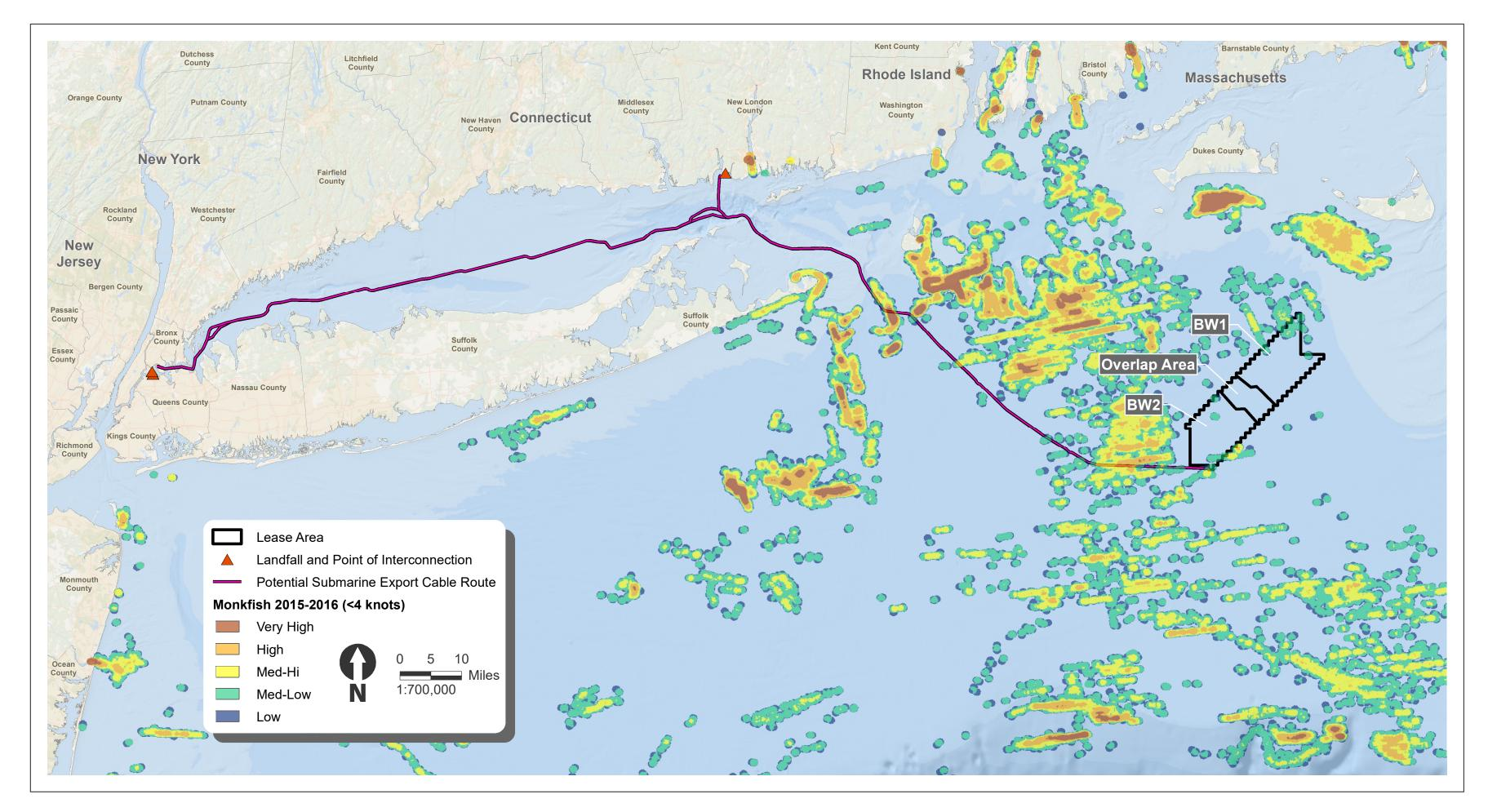
fY

Beacon Wind Project

Commercial Fishing Density



Gilnet Activity at <4 Knots (7.4 Km/Hr), 2011-2015 Vessel Trip Report (VTR) Data



Monkfish Activity at <4 Knots (7.4 Km/Hr), 2011-2015 VMS Data



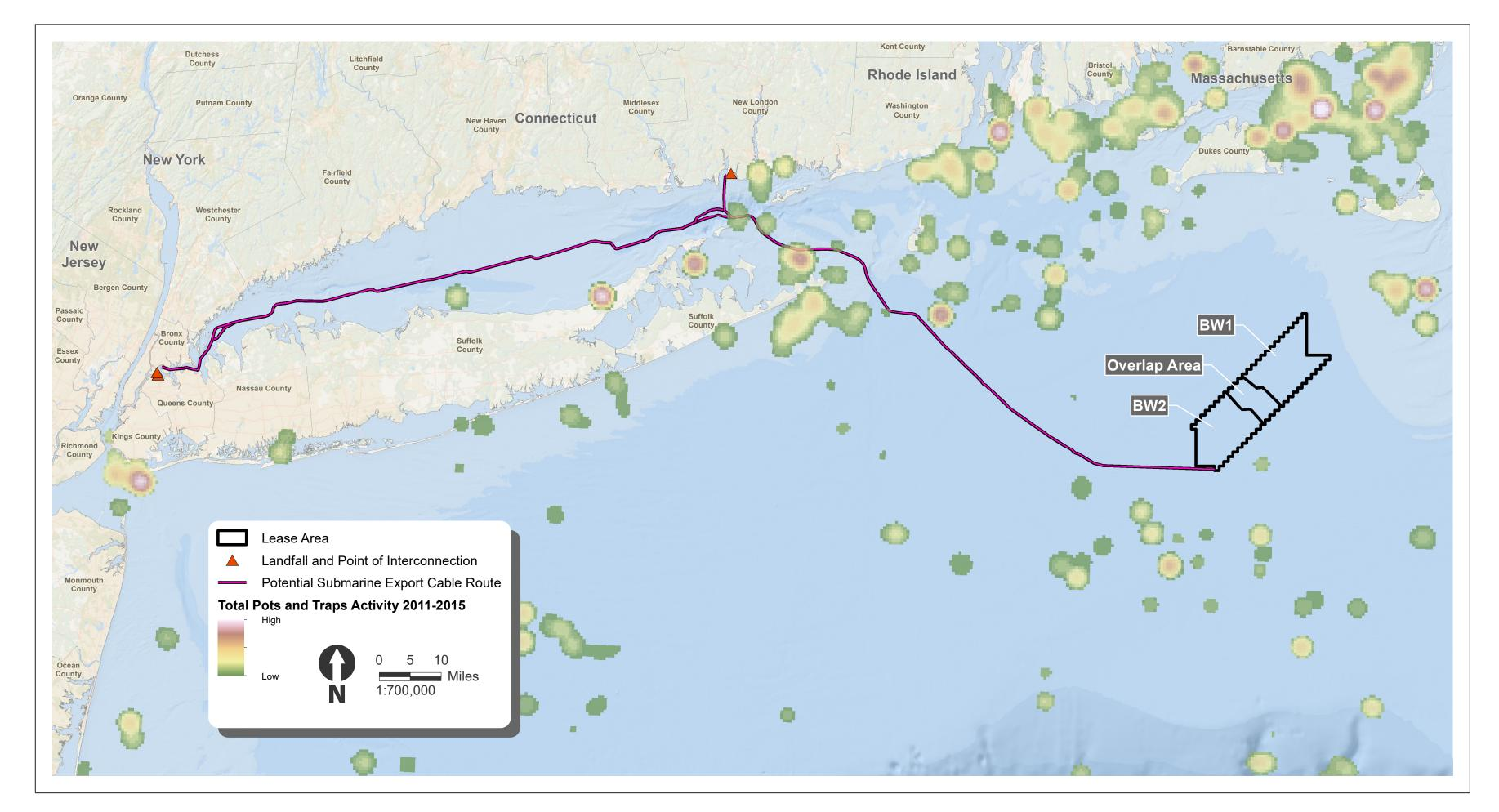
For more information, please visit:



fY

Beacon Wind Project

Commercial Fishing Density



Total Pot and Trap Activity 2011-2015

Original data provided by the National Marine Fisheries Service (NMFS) Vessel Monitoring Systems (VMS) and NMFS Northeast Fisheries Science Center and retrieved from the Northeast Ocean Data Portal at https://www.northeastoceandata.org/.



For more information, please visit: