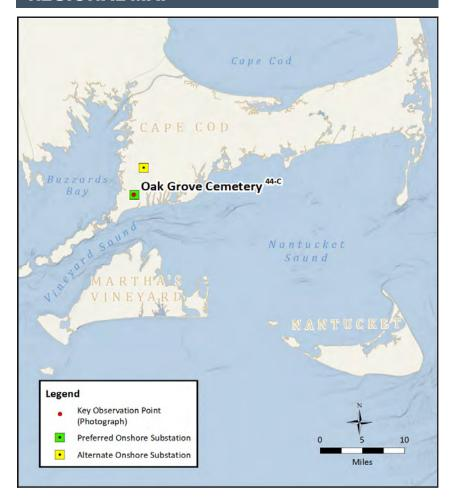
KOP 44-C - Oak Grove Cemetery Cape Cod



This image should be viewed on a 24 inch monitor scaling the yellow square to 11" x 17" and pan the surrounding panoramic image maintaining the 11" x 17" size. The yellow area depicts the area on the following page.

REGIONAL MAP



PHOTOGRAPH AND SITE

Time of photograph: 9:29 AM Viewing direction: East (105°)

Date of photograph: 11-3-20 Latitude: 41.565870°N

L/SCA: Cemeteries, Village/Town Longitude: 70.614637°W

Lighting Direction: Sidelit diffused

ENVIRONMENT

Temperature: 55° F
Humidity: 80%
Wind Dir & Speed: WNW 16 mph
Weather Condition: Partly Cloudy

CAMERA

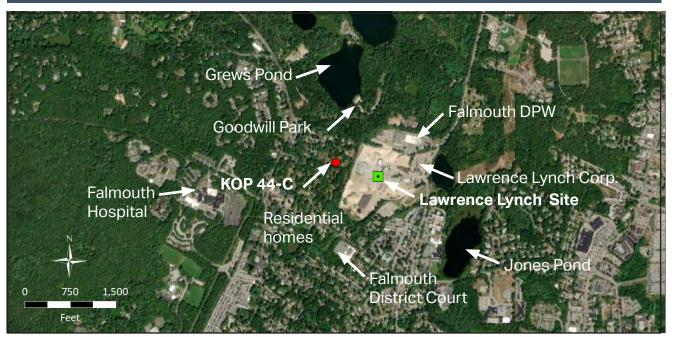
Camera Elevation: 16.5 ft / 5.0 m Fstop: f/7.1

Nikon D4 Shutter: 1/1250 sec

Nikon 50mm Aperture priority

ISO: 100 Exposure bias: -0.7 step

CONTEXT MAP



ADJACENT FEATURES

Access: Public residential road

Scenic Resources: Cemeteries, Village/Town

Adjacent Amentities: Falmouth Hospital, Falmouth Pumping

Station, Falmouth DPW, restaurants, shops


Adjacent Areas: Goodwill Park, Lawrence Lynch Corporation, residential homes, Falmouth DPW, Grews Pond, Jones Pond, Falmouth District Court, Falmouth Hospital, shopping, restaurants

Adjacent L/SCAs: Commercial, Light Industrial, Parks/Developed

Recreation, Forests/Woodlands, Village/Town

Adjacent KOPs: KOP 33-C Carlson Lane at Park near Bike Path, KOP 32-C Ter Heun Drive at Bike Path, KOP 46-C Goodwill Park, KOP 4-C Gifford Road, KOP 47-C Lawrence Lynch Site - Gifford Road Substation, KOP 48-C Gifford Road


KOP 44-C - Oak Grove Cemetery Cape Cod



The page should viewed at 11" x 17" approximately 15" from viewer's eyes .

KOP 44-C - Oak Grove Cemetery

Cape Cod



This image should be viewed on a 24 inch monitor scaling the yellow square to 11" x 17" and pan the surrounding panoramic image maintaining the 11" x 17" size. The yellow area depicts the area on the following page.

STATE MAP

MADDLEBOROUGH Cape Cod Cape Cod DENNO MADDLESTER BOURNE SANDWICH BARNSTABLE VARMOUTH BARNSTABLE VARMOUTH BUZZards Bay Cosnold AATT II A'S CHILMARK VIN E Y AEROGRITOWN Martin Ref Cape Cod MASHPE FALMOOTH BARNSTABLE VARMOUTH NAME NAME NAME NAME CAPE COS MASHPE FALMOOTH BUZZards NAME COSNOLD NAME COSNOLD

PHOTOGRAPH AND SITE

Time of photograph: 9:29 AM Viewing direction: East (105°)

Date of photograph: 11-3-20 Latitude: 41.565870°N

L/SCA: Cemeteries, Village/Town Longitude: 70.614637°W

Lighting Direction: Sidelit diffused

SITE MAP



ENVIRONMENT

Temperature: 55° F Humidity: 80%

Wind Dir & Speed: WNW 16 mph

Weather Condition: Partly Cloudy

CAMERA

Camera Elevation: 43.5 ft / 13.3 m Fstop: f/7.1


Nikon D4 Shutter: 1/1250 sec
Nikon 50mm Aperture priority

ISO: 100 Exposure bias: -0.7 step

PROJECT VIEW

Horizontal Field of View: 127° Vertical Field of View: 42° Distance to Preferred Substation: 0.14 mi / 0.22 km

KOP 44-C - Oak Grove Cemetery Cape Cod



The page should viewed at 11" x 17" approximately 15" from viewer's eyes .

KOP 46-C - Goodwill Park

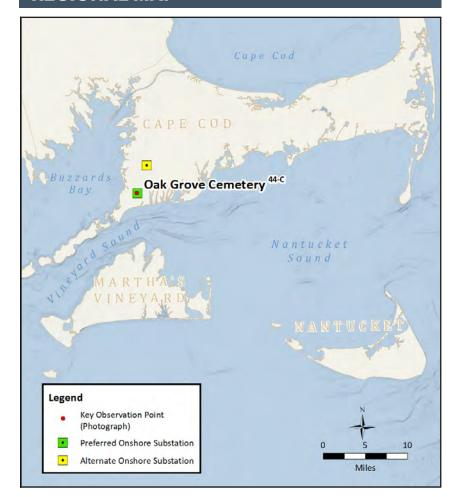
Cape Cod

PANORAMIC PHOTOGRAPH - EXISTING CONDITIONS



This image should be viewed on a 24 inch monitor scaling the yellow square to 11" x 17" and pan the surrounding panoramic image maintaining the 11" x 17" size. The yellow area depicts the area on the following page.

REGIONAL MAP



PHOTOGRAPH AND SITE

Time of photograph: 10:10 AM Viewing direction: Southeast (167°)

Date of photograph: 11-3-20 Latitude: 41.567893°N

L/SCA: Village/Town, Parks/Developed Longitude: 70.612580°W

Recreation, Forests/Woodlands Lighting Direction: Backlit diffused

ENVIRONMENT

Temperature: 43° F
Humidity: 61%
Wind Dir & Speed: WNW 16 mph
Weather Condition: Partly Cloudy

CAMERA

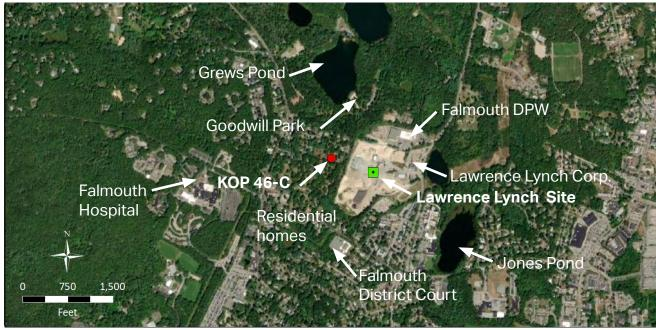
Camera Elevation: 42.5 ft / 13.0 m Fstop: f/7.1

Nikon D4 Shutter: 1/1250 sec

Nikon 50mm Aperture priority

ISO: 100 Exposure bias: -0.7 step

CONTEXT MAP



ADJACENT FEATURES

Access: Public road

 $\textbf{Scenic Resources:} \ \textit{Village/Town}, \ \textit{Parks/Developed Recreation},$

Forests/Woodlands

Adjacent Amentities: Goodwill Park, Lawrence Lynch Corporation, residential homes, Falmouth DPW, Grews Pond, Jones Pond, Falmouth District Court, Falmouth Hospital, restaurants, shops
Adjacent Areas: Lawrence Lynch Corporation, residential homes
Adjacent L/SCAs: Commercial, Light Industrial, Salt Pond/
Tidal Marsh, Village/Town, Parks/Developed Recreation, Forests/
Woodlands

Adjacent KOPs: Kop 33-C Carlson Lane at Park near Bike Path, KOP 44-C Oak Grove Cemetery, KOP 4-C Gifford Road, KOP 50-C St. Joseph Cemetery

KOP 46-C - Goodwill Park Cape Cod



The page should viewed at 11" x 17" approximately 15" from viewer's eyes .

KOP 46-C - Goodwill Park

Cape Cod

PANORAMIC PHOTOGRAPH-SIMULATED CONDITIONS



This image should be viewed on a 24 inch monitor scaling the yellow square to 11" x 17" and pan the surrounding panoramic image maintaining the 11" x 17" size. The yellow area depicts the area on the following page.

STATE MAP

CAPE COD MARION MARI

PHOTOGRAPH AND SITE

Time of photograph: 10:10 AM Viewing direction: Southeast (167°)

Date of photograph: 11-3-20 Latitude: 41.567893°N

L/SCA: Village/Town, Parks/Developed Recreation, Forests/Woodlands Lighting Direction: Backlit diffused

ENVIRONMENT

Temperature: 43° F

Humidity: 61%
Wind Dir & Speed: WNW 16 mph
Weather Condition: Partly Cloudy

CAMERA

Camera Elevation: 42.5 ft / 13.0 m Fstop: f/7.1

Nikon D4 Shutter: 1/1250 sec

Nikon 50mm Aperture priority

ISO: 100 Exposure bias: -0.7 step

SITE MAP



PROJECT VIEW

Horizontal Field of View: 127° Verticle Field of View: 42°

Distance to Preferred Substation: 0.19 mi / 0.30 km

KOP 46-C - Goodwill Park Cape Cod



The page should viewed at 11" x 17" approximately 15" from viewer's eyes .

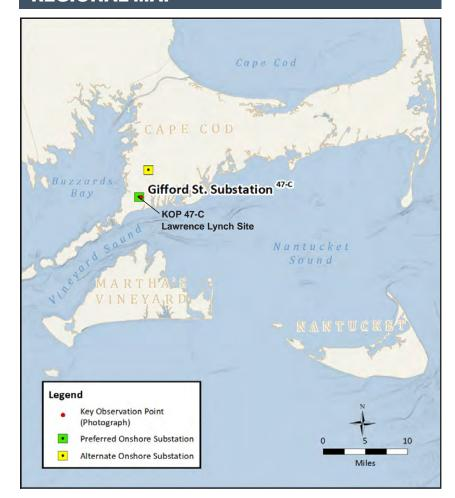
KOP 47-C - Lawrence Lynch Site – Gifford Road Substation Cape Cod

PANORAMIC PHOTOGRAPH - EXISTING CONDITIONS



This image should be viewed on a 24 inch monitor scaling the yellow square to 11" x 17" and pan the surrounding panoramic image maintaining the 11" x 17" size. The yellow area depicts the area on the following page.

REGIONAL MAP



PHOTOGRAPH AND SITE

Time of photograph: 10:33 AM Viewing direction: North (297°)

Date of photograph: 11-3-20 Latitude: 41.564221°N

L/SCA:Roadways, Village/Town, For- Longitude: 70.609044°W

ests/Woodlands, Light Industrial Lighting Direction: Sidelit

ENVIRONMENT

Temperature: 43° F Humidity: 49% Wind Dir & Speed: WNW 21 mph Weather Condition: Partly Cloudy

CAMERA

Camera Elevation: 35.5 ft / 10.2 m Fstop: f/7.1

Nikon D4 Shutter: 1/1250 sec

Nikon 50mm Aperture priority

ISO: 100 Exposure bias: -0.7 step

CONTEXT MAP



ADJACENT FEATURES

Access: Public road

 $\textbf{Scenic Resources:} \ \ Roadways, \ \ Village/Town, \ \ Forests/Woodlands,$

Light Industrial

Adjacent Amentities: Goodwill Park, Lawrence Lynch Corporation, residential homes, Falmouth DPW, Grews Pond, Jones Pond, Falmouth District Court, Falmouth Hospital, restaurants, shops

Adjacent Areas: Falmouth Center, residential homes

Adjacent L/SCAs: Commercial, Light Industrial, Coastal Scrub, Salt Pond/Tidal Marsh, Village/Town, Parks/Developed Recreation,

Forests/Woodlands

Adjacent KOPs: KOP 4-C Gifford Road, KOP 48-C Gifford Road,

KOP 49-C Two Ponds

KOP 47-C - Lawrence Lynch Site – Gifford Road Substation Cape Cod



The page should viewed at 11" x 17" approximately 15" from viewer's eyes .

KOP 47-C - Lawrence Lynch Site - Gifford Road Substation

Cape Cod

PANORAMIC PHOTOGRAPH-SIMULATED CONDITIONS



This image should be viewed on a 24 inch monitor scaling the yellow square to 11" x 17" and pan the surrounding panoramic image maintaining the 11" x 17" size. The yellow area depicts the area on the following page.

STATE MAP



PHOTOGRAPH AND SITE

Time of photograph: 10:33 AM Viewing direction: North (297°) Date of photograph: 11-3-20 Latitude: 41.564221°N L/SCA:Roadways, Village/Town, For- Longitude: 70.609044°W ests/Woodlands, Light Industrial Lighting Direction: Sidelit

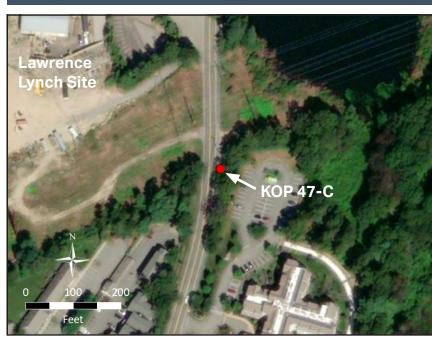
ENVIRONMENT

Temperature: 43° F Humidity: 49% Wind Dir & Speed: WNW 21 mph Weather Condition: Partly Cloudy

CAMERA

Camera Elevation: 35.5 ft / 10.2 m Fstop: f/7.1 Nikon D4 Shutter: 1/1250 sec Nikon 50mm Aperture priority ISO: 100 Exposure bias: -0.7 step

SITE MAP



PROJECT VIEW

Horizontal Field of View: 115° Verticle Field of View: 42°

Distance to Preferred Substation: 0.17 mi / 0.28 km

KOP 47-C - Lawrence Lynch Site – Gifford Road Substation Cape Cod



KOP 49-C - Two Ponds

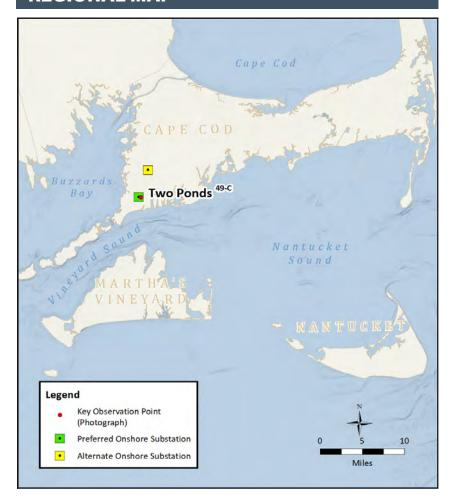
Cape Cod

PANORAMIC PHOTOGRAPH - EXISTING CONDITIONS



This image should be viewed on a 24 inch monitor scaling the yellow square to 11" x 17" and pan the surrounding panoramic image maintaining the 11" x 17" size. The yellow area depicts the area on the following page.

REGIONAL MAP



PHOTOGRAPH AND SITE

Time of photograph: 10:54 AM Viewing direction: Northwest (284°)

Date of photograph: 11-3-20 Latitude: 41.564407°N

L/SCA: Freshwater Pond, Forest/ Woodland Lighting Direction: Front lit

ENVIRONMENT

Temperature: 43° F
Humidity: 49%
Wind Dir & Speed: WNW 21 mph
Weather Condition: Partly Cloudy

CAMERA

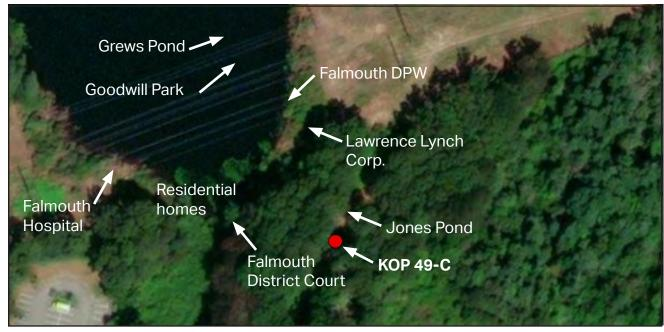
Camera Elevation: 27.5 ft / 8.4 m Fstop: f/7.1

Nikon D4 Shutter: 1/1250 sec

Nikon 50mm Aperture priority

ISO: 100 Exposure bias: -0.7 step

CONTEXT MAP



ADJACENT FEATURES

Access: Public parking lot

Scenic Resources: Freshawater Ponds, Forests/Woodlands
Adjacent Amentities: Goodwill Park, Lawrence Lynch
Corporation, residential homes, Falmouth DPW, Grews Pond,

Jones Pond, Falmouth District Court, Falmouth Hospital,

restaurants, shops

Adjacent Areas: Falmouth Center, residential homes

Adjacent L/SCAs: Commercial, Light Industrial, Coastal Scrub, Salt Pond/Tidal Marsh, Village/Town, Parks/Developed Recreation,

Forests/Woodlands

Adjacent KOPs: KOP 4-C Gifford Road, KOP 47-C Lawrence Lynch Site - Gifford Road Substation, KOP 48-C Gifford Road

KOP 49-C - Two Ponds Cape Cod



The page should viewed at 11" x 17" approximately 15" from viewer's eyes .

KOP 49-C - Two Ponds

Cape Cod

PANORAMIC PHOTOGRAPH-SIMULATED CONDITIONS



This image should be viewed on a 24 inch monitor scaling the yellow square to 11" x 17" and pan the surrounding panoramic image maintaining the 11" x 17" size. The yellow area depicts the area on the following page.

STATE MAP



PHOTOGRAPH AND SITE

Time of photograph: 10:54 AM Viewing direction: Northwest (284°) Date of photograph: 11-3-20 Latitude: 41.564407°N L/SCA: Freshwater Pond, Forest/ Longitude: 70.607283°W Woodland Lighting Direction: Frontlit

ENVIRONMENT

Temperature: 43° F

Humidity: 49% Wind Dir & Speed: WNW 21 mph Weather Condition:Partly Cloudy

CAMERA

Camera Elevation: 27.5 ft / 8.4 m Fstop: f/7.1 Nikon D4 Shutter: 1/1250 sec Nikon 50mm Aperture priority ISO: 100 Exposure bias: -0.7 step

SITE MAP



PROJECT VIEW

Horizontal Field of View: 127° Verticle Field of View: 42°

Distance to Preferred Substation: 0.26 mi / 0.41 km

KOP 49-C - Two Ponds Cape Cod



The page should viewed at 11" x 17" approximately 15" from viewer's eyes .