

# Regional ocean spatial modeling for siting of wind energy: How NOAA is providing operational Marine Spatial Planning

#### **NCCOS Spatial Planning Team**

James.Morris@noaa.gov







# **New Federal Partnerships**



Home / News & Features

# NOAA and BOEM announce interagency collaboration to advance offshore wind energy

HOME | NEWSROOM

**BOEM Enhances its Processes to Identify Future Offshore Wind Energy Areas** 

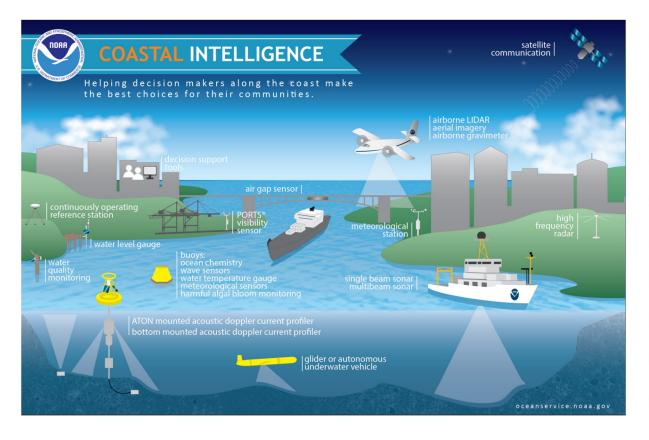
**New Changes in Response to Public Input** 

09/16/2022





# Ocean Intel and the Blue Economy



#### **Ocean industries**



Defense and Public Administration

Offshore Oil and Gas

**E** Transportation

Fisheries and other Bio-products

Shipbuilding

Power Generation

( Construction

Research and Education

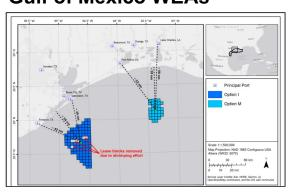
**Professional and Business Services\*** 



# **NOAA Spatial Planning**


- Completed 50+ analyses in last 5 years
- Aquaculture Opportunity Areas
- Wind Energy Areas
- State-designated aquaculture use areas
- Spatial planning for Ports/Harbors and farm specific sites
- Tool/app development
- Stakeholder engagement
- Geospatial science and services

#### **Gulf of Mexico WEAs**

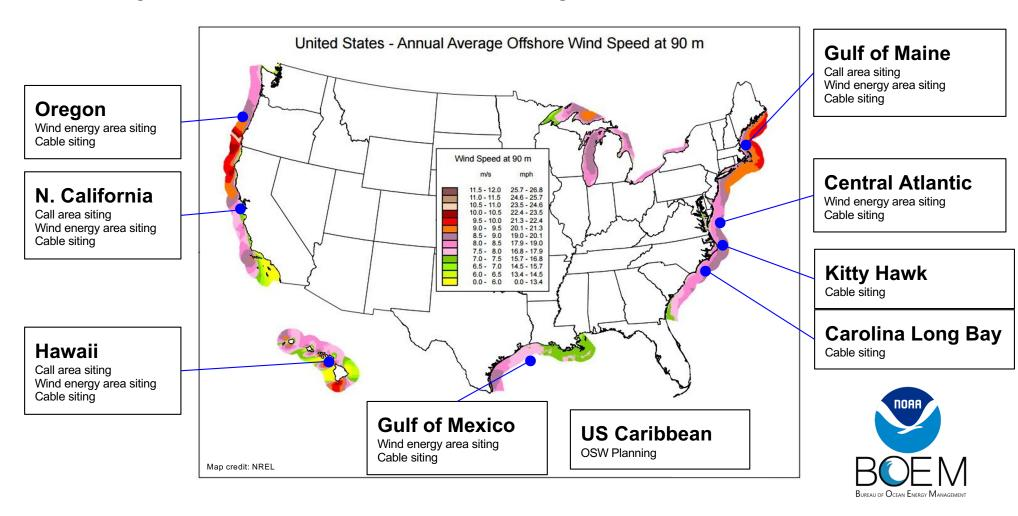


#### **Central Atlantic WEAs**





# **Wind Spatial Models Underway**



# Why Spatial Suitability Modeling?

**Constraints** 

Suitability

**Modeling** 

Where are the

best areas?

**Modeling** 

Analyzes the "whole ecosystem"
Identifies hotspots of conflict and opportunity
Requires set rules (weights) and methods
Provides defensible and transparent methods
Allows for scenario planning
Supports comprehensive environmental review

 Spatial

**Modeling** 

4

Trade-off
Analyses
Cost/benefits

Characterization

Analyses

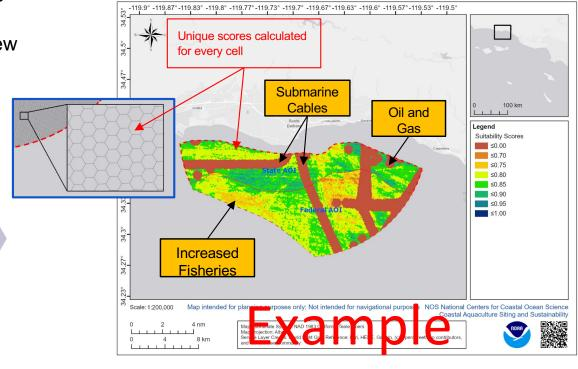
Scenario

**Modeling** 


Possible

options

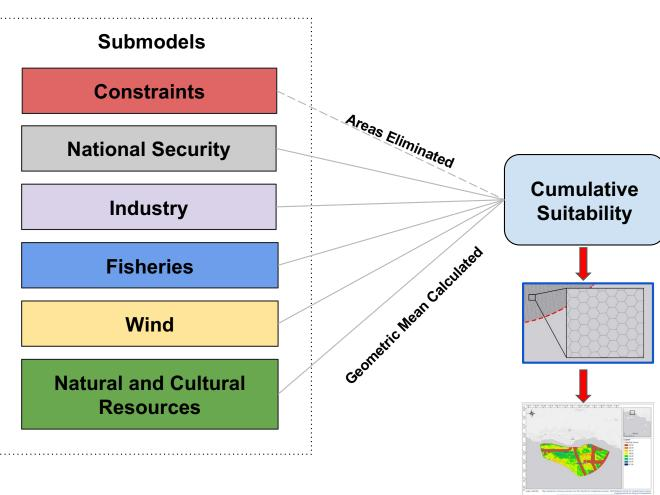
A **spatial suitability model** weights locations relative to each other based on a given criteria.



# **Spatial Suitability Model**



NCCOS















CONTACT US EMPLOYMENT

**JOIN OUR MAILING LIST** 





**▼** ABOUT BOEM **▼** REGIONS **▼** NEWSROOM ✓ OIL & GA

#### BOEM ~65 data layers

NERALS

HOME | RENEWABLE ENERGY | STATE ACTIVITIES

**Gulf of Maine** 

Overview

**Commercial Leasing** 

Research Lease App

#### Gulf of Maine Data Layers under Consideration for Draft Wind Energy Area Suitability Modeling

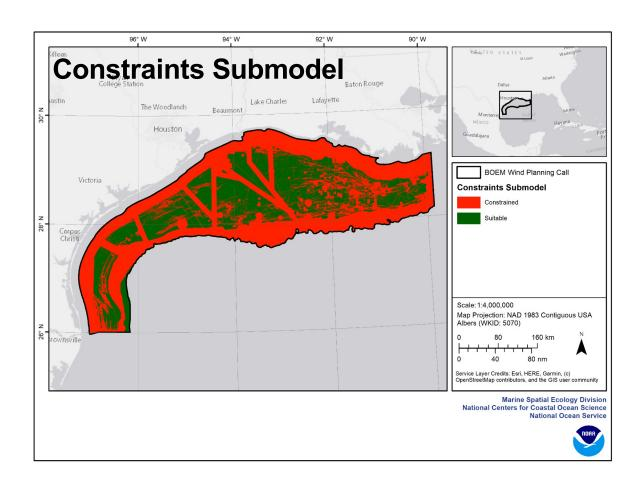
#### Contents

Background	. '
Table 1: Fisheries	. 2
Table 2: Industry, Navigation, and Transport	.3
Table 3: National Security	. 5
Table 4: Natural and Cultural Resources	.6
Table 5: Wind Industry	

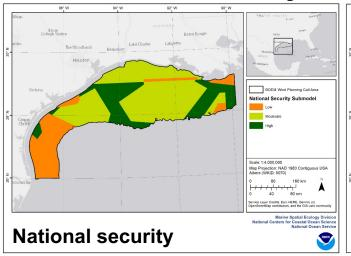
#### Background

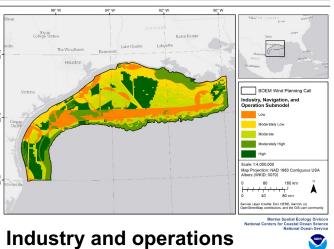
In September 2022, BOEM announced enhancements to its area identification process. Through our commitment to use the best available science and modeling approaches, BOEM has partnered with NOAA's National Centers for Coastal Ocean Science (NCCOS) to employ a spatial model that analyzes entire marine ecosystems to identify the best areas for wind energy sites. NCCOS and BOEM are leveraging a team of expert spatial planners, marine and fisheries scientists, project coordinators, environmental policy analysts, and other subject matter experts to develop the Gulf of Maine Offshore Wind Suitability Model (suitability model). An overview of this modeling approach is available here.

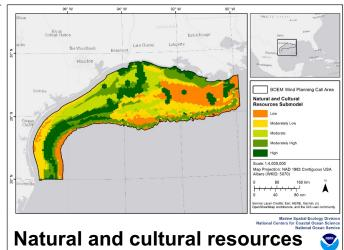
# **Gulf of Mexico WEAs Example**

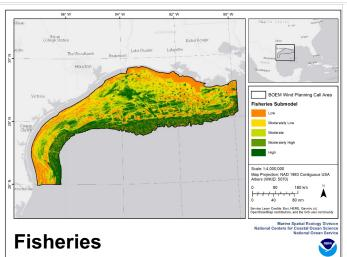


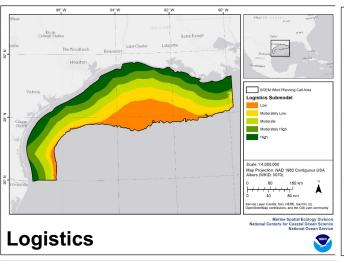
### **Submodel suitability**

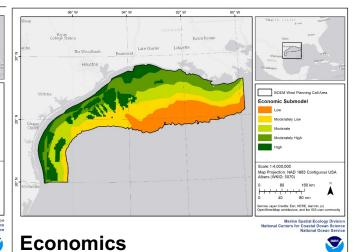




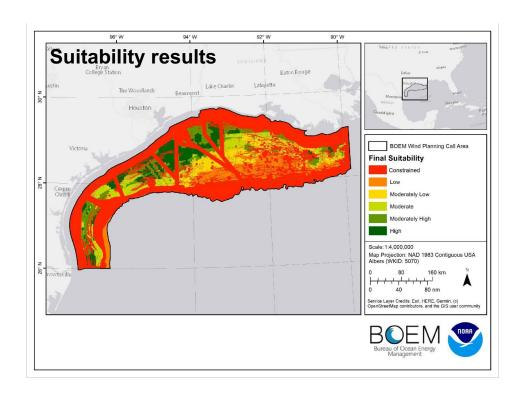


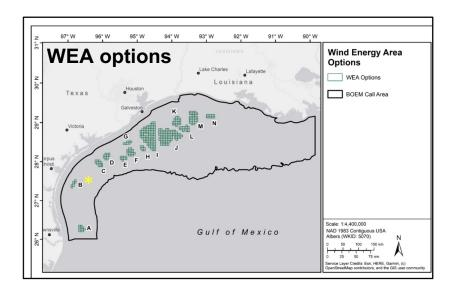


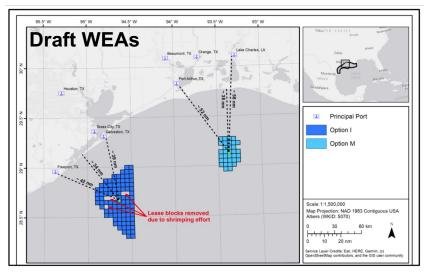




## **Gulf of Mexico WEA model**







# Model performance examples

#### **Deconflict fisheries**

#### **Shrimp Electronic** Logbook Lake Charles Lafayette (2015 - 2019)Louisiana WEA Options Texas BOEM Call Area Shrimp Trawling > 4.5 days Victoria Gulf of Mexico Scale: 1:4,400,000 NAD 1983 Contiguous USA Albers (WKID: 5070) 50 100 150 km Service Layer Credits: Esri, HERE, Garmin, (c) OpenStreetMap contributors, and the GIS user community

#### **Deconflict shipping industry**

