

Atlantic Shores Offshore Wind

Outer Continental Shelf

Attachment C: Photolog of Key Observation Points Sheet 1

Prepared January 25, 2024 Basemap: Esri "World Topographic Map" map service

- Candidate Key Observation Point (KOP)
- KOP Selected for Simulation
- Wind Turbine Generator

Wind Turbine Area (OCS-A 0549)

Geographic Analysis Area






Key Observation Point: LAV01

Location: 40.23085°N, 73.99595°W

View from Allenhurst Residential Historic District Loch Arbour Village, Monmouth County, New Jersey



Key Observation Point: APC01


Location: 40.22275°N, 73.99900°W

View from Asbury Park Convention Center Asbury Park City, Monmouth County, New Jersey

Atlantic Shores Offshore Wind

Outer Continental Shelf
Attachment C: Photographic Log of Key Observation Points
Sheet 2 of 51





Key Observation Point: APC02

Location: 40.22099°N, 73.99873°W

View from Asbury Park Convention Center (Beach) Asbury Park City, Monmouth County, New Jersey



Key Observation Point: NT01

Location: 40.21287°N, 74.00151°W

View from Ocean Grove Camp Meeting Association Historic District Neptune Township, Monmouth County, New Jersey

Atlantic Shores Offshore Wind

Outer Continental Shelf
Attachment C: Photographic Log of Key Observation Points
Sheet 3 of 51





Key Observation Point: BRB01

Location: 40.20089°N, 74.00606°W

View from Bradley Beach Gazebo Bradley Beach Borough, Monmouth County, New Jersey



Key Observation Point: BB03

Location: 40.18106°N, 74.01240°W

View from Borough of Belmar Taylor Pavilion Belmar Borough, Monmouth County, New Jersey

Atlantic Shores Offshore Wind

Outer Continental Shelf

Attachment C: Photographic Log of Key Observation Points Sheet 4 of 51






Key Observation Point: BB01

Location: 40.17677°N, 74.01306°W

View from Belmar Borough 13th Street Pavilion Belmar Borough, Monmouth County, New Jersey



Key Observation Point: BB01N

Location: 40.17672°N, 74.01304°W

View from Belmar Borough 13th Street Pavilion (Night) Belmar Borough, Monmouth County, New Jersey

Atlantic Shores Offshore Wind

Outer Continental Shelf
Attachment C: Photographic Log of Key Observation Points
Sheet 5 of 51





Key Observation Point: SLB01

Location: 40.14616°N, 74.02357°W

View from Essex and Sussex Hotel Spring Lake Borough, Monmouth County, New Jersey



Key Observation Point: BYB01B

Location: 40.07000°N, 74.04189°W

View from Bay Head Historic District Bay Head Borough, Ocean County, New Jersey

Atlantic Shores Offshore Wind

Outer Continental Shelf
Attachment C: Photographic Log of Key Observation Points
Sheet 6 of 51





Key Observation Point: BYB01

Location: 40.06996°N, 74.04189°W

View from Bay Head Borough; New Jersey Bay Head Township, Ocean County, New Jersey



Key Observation Point: BKT01

Location: 40.00835°N, 74.05665°W

View from Brick Beach Three Brick Township, Ocean County, New Jersey

Atlantic Shores Offshore Wind

Sheet 7 of 51

Outer Continental Shelf
Attachment C: Photographic Log of Key Observation Points

ATLANTIC SHORES offshore wind



Key Observation Point: TRT01

Location: 39.99382°N, 74.06042°W

View from Ocean Beach Historic District Toms River Township, Ocean County, New Jersey



Key Observation Point: SPB01

Location: 39.93533°N, 74.07164°W

View from Seaside Park Borough Beach Seaside Park Borough, Ocean County, New Jersey

Atlantic Shores Offshore Wind

Outer Continental Shelf
Attachment C: Photographic Log of Key Observation Points
Sheet 8 of 51






Key Observation Point: BT02

Location: 39.89580°N, 74.07963°W

View from U.S. Life Saving Station #14 / Island Beach State Park Berkeley Township, Ocean County, New Jersey



Key Observation Point: LAT01

Location: 39.83711°N, 74.15082°W

View from Edwin B. Forsythe National Wildlife Refuge at the Woodmansee Estate Lacey Township, Ocean County, New Jersey

Atlantic Shores Offshore Wind

Outer Continental Shelf

Attachment C: Photographic Log of Key Observation Points Sheet 9 of 51





Key Observation Point: LAT01

Location: 39.83711°N, 74.15082°W

View from Edwin B. Forsythe National Wildlife Refuge at the Woodmansee Estate Lacey Township, Ocean County, New Jersey



Key Observation Point: BT01

Location: 39.80805°N, 74.08997°W

View from Island Beach State Park Berkeley Township, Ocean County, New Jersey

Atlantic Shores Offshore Wind

Outer Continental Shelf
Attachment C: Photographic Log of Key Observation Points
Sheet 10 of 51





Key Observation Point: BT01

Location: 39.80805°N, 74.08997°W

View from Island Beach State Park Berkeley Township, Ocean County, New Jersey



Key Observation Point: BLB02

Location: 39.76441°N, 74.10624°W

View from Barnegat Lighthouse Barnegat Light Borough, Ocean County, New Jersey

Atlantic Shores Offshore Wind

Outer Continental Shelf
Attachment C: Photographic Log of Key Observation Points
Sheet 11 of 51





Key Observation Point: BLB02

Location: 39.76441°N, 74.10624°W

View from Barnegat Lighthouse Barnegat Light Borough, Ocean County, New Jersey



Key Observation Point: BLB01

Location: 39.75537°N, 74.10042°W

View from Barnegat Light Borough Beach -Proximity to Barnegat Lighthouse & Barnegat Lighthouse State Park Barnegat Light Borough, Ocean County, New Jersey

Atlantic Shores Offshore Wind

Outer Continental Shelf
Attachment C: Photographic Log of Key Observation Points
Sheet 12 of 51





Key Observation Point: LBT03

Location: 39.72895°N, 74.12058°W

View from Beach at Long Beach Island Foundation for the Arts and Sciences Long Beach Township, Ocean County, New Jersey



Key Observation Point: LBT03


Location: 39.72895°N, 74.12058°W

View from Beach at Long Beach Island Foundation for the Arts and Sciences Long Beach Township, Ocean County, New Jersey

Atlantic Shores Offshore Wind

Outer Continental Shelf
Attachment C: Photographic Log of Key Observation Points
Sheet 13 of 51





Key Observation Point: LBT03

Location:

39.72895°N, 74.12058°W

View from Beach at Long Beach Island Foundation for the Arts and Sciences Long Beach Township, Ocean County, New Jersey



Key Observation Point: ST02

Location:

39.69998°N, 74.26802°W

View from Barnegat Road Stafford Township, Ocean County, New Jersey

Atlantic Shores Offshore Wind

Outer Continental Shelf

Attachment C: Photographic Log of Key Observation Points Sheet 14 of 51





Key Observation Point: ST01

Location: 39.68394°N, 74.20768°W

View from Manahawkin Wildlife Management Area Stafford Township, Ocean County, New Jersey



Key Observation Point: ST01

Location: 39.68394°N, 74.20768°W

View from Manahawkin Wildlife Management Area Stafford Township, Ocean County, New Jersey

Atlantic Shores Offshore Wind

Outer Continental Shelf
Attachment C: Photographic Log of Key Observation Points
Sheet 15 of 51





Key Observation Point: SBB01

Location: 39.65152°N, 74.17169°W

View from Ship Bottom Borough Municipal Beach Ship Bottom Borough, Ocean County, New Jersey



Key Observation Point: SBB01

Location: 39.65152°N, 74.17169°W

View from Ship Bottom Borough Municipal Beach Ship Bottom Borough, Ocean County, New Jersey

Atlantic Shores Offshore Wind

Outer Continental Shelf
Attachment C: Photographic Log of Key Observation Points
Sheet 16 of 51





Key Observation Point: SBB01

Location: 39.65152°N, 74.17169°W

View from Ship Bottom Borough Municipal Beach Ship Bottom Borough, Ocean County, New Jersey



Key Observation Point: LBT02

Location: 39.61561°N, 74.19793°W

View from Bayview Park Beach and 68th Street Ocean Beach Long Beach Township, Ocean County, New Jersey

Atlantic Shores Offshore Wind

Outer Continental Shelf
Attachment C: Photographic Log of Key Observation Points
Sheet 17 of 51





Key Observation Point: LEHT03

Location: 39.60972°N, 74.29228°W

View from Parkertown Docks Little Egg Harbor Township, Ocean County, New Jersey



Key Observation Point: BRT01

Location: 39.57672°N, 74.40830°W

View from Bass River State Forest Bass River Township, Burlington County, New Jersey

Atlantic Shores Offshore Wind

Outer Continental Shelf
Attachment C: Photographic Log of Key Observation Points
Sheet 18 of 51





Key Observation Point: TB01

Location: 39.57664°N, 74.33028°W

View from South Green Street Park Tuckerton Borough, Ocean County, New Jersey



Key Observation Point: TB02

Location: 39.57661°N, 74.33016°W

View from South Green Street Park Tuckerton Borough, Ocean County, New Jersey

Atlantic Shores Offshore Wind

Outer Continental Shelf
Attachment C: Photographic Log of Key Observation Points
Sheet 19 of 51





Key Observation Point: TB02

Location: 39.57661°N, 74.33016°W

View from South Green Street Park Tuckerton Borough, Ocean County, New Jersey



Key Observation Point: BHB01

Location: 39.56188°N, 74.23545°W

View from Beach Haven Historic District Beach Haven Borough, Ocean County, New Jersey

Atlantic Shores Offshore Wind

Outer Continental Shelf
Attachment C: Photographic Log of Key Observation Points
Sheet 20 of 51






Key Observation Point: BHB01

Location: 39.56188°N, 74.23545°W

View from Beach Haven Historic District Beach Haven Borough, Ocean County, New Jersey



Key Observation Point: BHB01

Location: 39.56188°N, 74.23545°W

View from Beach Haven Historic District Beach Haven Borough, Ocean County, New Jersey

Atlantic Shores Offshore Wind

Outer Continental Shelf

Attachment C: Photographic Log of Key Observation Points Sheet 21 of 51





Key Observation Point: BHB02

Location: 39.56166°N, 74.23568°W

View from Centre Street Beach Haven Beach Haven Borough, Ocean County, New Jersey



Key Observation Point: BHB02

Location: 39.56166°N, 74.23568°W

View from Centre Street Beach Haven Beach Haven Borough, Ocean County, New Jersey

Atlantic Shores Offshore Wind

Outer Continental Shelf

Attachment C: Photographic Log of Key Observation Points






Key Observation Point: BHB02

Location: 39.56166°N, 74.23568°W

View from Centre Street Beach Haven Beach Haven Borough, Ocean County, New Jersey



Key Observation Point: BHB02

Location: 39.56166°N, 74.23568°W

View from Centre Street Beach Haven Beach Haven Borough, Ocean County, New Jersey

Atlantic Shores Offshore Wind

Outer Continental Shelf

Attachment C: Photographic Log of Key Observation Points Sheet 23 of 51






Key Observation Point: BRT02

Location: 39.55957°N, 74.45952°W

View from Bass River State Forest - Garden State Parkway Bass River Township, Burlington County, New Jersey



Key Observation Point: BHB03


Location: 39.55258°N, 74.24419°W

View from Holyoke Avenue Beach Haven Borough, Ocean County, New Jersey

Atlantic Shores Offshore Wind

Outer Continental Shelf
Attachment C: Photographic Log of Key Observation Points
Sheet 24 of 51






Key Observation Point: BHB03

Location: 39.55258°N, 74.24419°W

View from Holyoke Avenue Beach Haven Borough, Ocean County, New Jersey



Key Observation Point: BHB03

Location: 39.55258°N, 74.24419°W


View from Holyoke Avenue Beach Haven Borough, Ocean County, New Jersey

Atlantic Shores Offshore Wind

Outer Continental Shelf
Attachment C: Photographic Log of Key Observation Points

Sheet 25 of 51





Key Observation Point: LEHT05

Location: 39.54215°N, 74.38249°W

View from Kentucky Drive Little Egg Harbor Township, Ocean County, New Jersey



Key Observation Point: LEHT04

Location: 39.54201°N, 74.38002°W

View from Osborn Island Little Egg Harbor Township, Ocean County, New Jersey

Atlantic Shores Offshore Wind

Outer Continental Shelf
Attachment C: Photographic Log of Key Observation Points
Sheet 26 of 51





Key Observation Point: LBT01

Location: 39.53262°N, 74.26122°W

View from Edwin B. Forsythe National Wildlife Refuge Long Beach Township, Ocean County, New Jersey



Key Observation Point: LBT04

Location: 39.53091°N, 74.26447°W

View from Beach at Edwin B. Forsythe National Wildlife Refuge Long Beach Township, Ocean County, New Jersey

Atlantic Shores Offshore Wind

Outer Continental Shelf
Attachment C: Photographic Log of Key Observation Points
Sheet 27 of 51





Key Observation Point: LBT04

Location: 39.53091°N, 74.26447°W

View from Beach at Edwin B. Forsythe National Wildlife Refuge Long Beach Township, Ocean County, New Jersey



Key Observation Point: LEHT01

Location: 39.50913°N, 74.32038°W

View from Great Bay Boulevard Wildlife Management Area -Rutgers Field Station Little Egg Harbor Township, Ocean County, New Jersey

Atlantic Shores Offshore Wind

Outer Continental Shelf
Attachment C: Photographic Log of Key Observation Points
Sheet 28 of 51





Key Observation Point: LEHT02

Location: 39.50913°N, 74.32038°W

View from Great Bay Boulevard Wildlife Management Area -Rutgers Field Station Little Egg Harbor Township, Ocean County, New Jersey



Key Observation Point: LEHT02

Location: 39.50913°N, 74.32038°W

View from Great Bay Boulevard Wildlife Management Area -Rutgers Field Station Little Egg Harbor Township, Ocean County, New Jersey

Atlantic Shores Offshore Wind

Outer Continental Shelf
Attachment C: Photographic Log of Key Observation Points
Sheet 29 of 51





Key Observation Point: HT01

Location: 39.46492°N, 74.59475°W

View from Atlantic City Airport Hamilton Township, Atlantic County, New Jersey



Key Observation Point: GT01

Location: 39.45787°N, 74.43224°W

View from Edwin B. Forsythe National Wildlife Refuge - Tower Galloway Township, Atlantic County, New Jersey

Atlantic Shores Offshore Wind

Outer Continental Shelf

Attachment C: Photographic Log of Key Observation Points Sheet 30 of 51





Key Observation Point: GT01

Location: 39.45787°N, 74.43224°W

View from Edwin B. Forsythe National Wildlife Refuge - Tower Galloway Township, Atlantic County, New Jersey



Key Observation Point: GT02

Location: 39.44386°N, 74.41219°W

View from Edwin B. Forsythe National Wildlife Refuge Galloway Township, Atlantic County, New Jersey

Atlantic Shores Offshore Wind

Outer Continental Shelf
Attachment C: Photographic Log of Key Observation Points
Sheet 31 of 51





Key Observation Point: BC02

Location: 39.42954°N, 74.33968°W

View from North Brigantine Natural Area Brigantine City, Atlantic County, New Jersey



Key Observation Point: BC02


Location: 39.42954°N, 74.33968°W

View from North Brigantine Natural Area Brigantine City, Atlantic County, New Jersey

Atlantic Shores Offshore Wind

Outer Continental Shelf
Attachment C: Photographic Log of Key Observation Points
Sheet 32 of 51






Key Observation Point: BC01

Location: 39.41544°N, 74.35335°W

View from North Brigantine Natural Area -Buggy Entrance Brigantine City, Atlantic County, New Jersey



Key Observation Point: AC05

Location: 39.36640°N, 74.41412°W


View from Absecon Lighthouse Atlantic City, Atlantic County, New Jersey

Atlantic Shores Offshore Wind

Outer Continental Shelf

Attachment C: Photographic Log of Key Observation Points Sheet 33 of 51






Key Observation Point: AC01N

Location: 39.36614°N, 74.40991°W

View from Atlantic City Boardwalk (Night) Atlantic City, Atlantic County, New Jersey



Key Observation Point: AC01

Location: 39.36611°N, 74.40990°W


View from Atlantic City Boardwalk Atlantic City, Atlantic County, New Jersey

Atlantic Shores Offshore Wind

Outer Continental Shelf

Attachment C: Photographic Log of Key Observation Points Sheet 34 of 51






Key Observation Point: AC04S

Location: 39.36226°N, 74.41353°W

View from Ocean Casino
- Sky Garden Deck
(Sunset)
Atlantic City, Atlantic
County, New Jersey



Key Observation Point: AC04


Location: 39.36225°N, 74.41353°W

View from Ocean Casino Resort – Sky Garden Atlantic City, Atlantic County, New Jersey

Atlantic Shores Offshore Wind

Outer Continental Shelf
Attachment C: Photographic Log of Key Observation Points
Sheet 35 of 51






Key Observation Point: AC04

Location: 39.36225°N, 74.41353°W

View from Ocean Casino Resort – Sky Garden Atlantic City, Atlantic County, New Jersey



Key Observation Point: AC04N

Location: 39.36219°N, 74.41361°W

View from Ocean Casino
- Sky Garden Deck
(Night)
Atlantic City, Atlantic
County, New Jersey

Atlantic Shores Offshore Wind

Outer Continental Shelf
Attachment C: Photographic Log of Key Observation Points
Sheet 36 of 51





Location: 39.35564°N, 74.42856°W

View from Madison Hotel
- Beach
Atlantic City, Atlantic
County, New Jersey



Key Observation Point: AC06

Location: 39.35480°N, 74.43032°W


View from Chicken Bone Beach Atlantic City, Atlantic County, New Jersey

Atlantic Shores Offshore Wind

Outer Continental Shelf

Attachment C: Photographic Log of Key Observation Points Sheet 37 of 51





Location: 39.35245°N, 74.43817°W

View from Jim Whelan Boardwalk Hall NHL Atlantic City, Atlantic County, New Jersey



Key Observation Point: VC02

Location: 39.34214°N, 74.46580°W


View from John Stafford Historic District Ventnor City, Atlantic County, New Jersey

Atlantic Shores Offshore Wind

Outer Continental Shelf

Attachment C: Photographic Log of Key Observation Points Sheet 38 of 51





Location: 39.33575°N, 74.47718°W

View from Ventnor City Pier Ventnor City, Atlantic County, New Jersey



Key Observation Point: MC03

Location: 39.32668°N, 74.49875°W

View from Huntington Park Margate City, Atlantic County, New Jersey

Atlantic Shores Offshore Wind

Outer Continental Shelf

Attachment C: Photographic Log of Key Obso


Attachment C: Photographic Log of Key Observation Points Sheet 39 of 51





Location: 39.32615°N, 74.72375°W

View from Tuckahoe Wildlife Management Area Estell Manor City, Atlantic County, New Jersey



Key Observation Point: MC02

Location: 39.32094°N, 74.51163°W

View from Lucy the Margate Elephant NHL Margate City, Atlantic County, New Jersey

Atlantic Shores Offshore Wind

Outer Continental Shelf

Attachment C: Photographic Log of Key Observation Points Sheet 40 of 51





Location: 39.32094°N, 74.51163°W

View from Lucy the Margate Elephant NHL Margate City, Atlantic County, New Jersey



Key Observation Point: MC01

Location: 39.31996°N, 74.51055°W

View from Margate City Beach Margate City, Atlantic County, New Jersey

Atlantic Shores Offshore Wind

Outer Continental Shelf

Attachment C: Photographic Log of Key Observation Points Sheet 41 of 51





Location: 39.31163°N, 74.64065°W

View from Tuckahoe Wildlife Management Area Egg Harbor Township, Atlantic County, New Jersey



Key Observation Point: EHT02

Location: 39.30784°N, 74.55694°W

View from Malibu Beach Wildlife Management Area/Ocean City-Longport Bridge NRE Egg Harbor Township, Atlantic County, New Jersey

Atlantic Shores Offshore Wind

Outer Continental Shelf
Attachment C: Photographic Log of Key Observation Points
Sheet 42 of 51





Location: 39.30192°N, 74.55697°W

View from Ocean City-Longport Bridge Egg Harbor Township, Atlantic County, New Jersey



Key Observation Point: OC03

Location: 39.29992°N, 74.59159°W

View from Ocean City Bike Path Ocean City, Cape May County, New Jersey

Atlantic Shores Offshore Wind

Outer Continental Shelf

Attachment C: Photographic Log of Key Observation Points Sheet 43 of 51





Location: 39.28924°N, 74.55285°W

View from East Surf Road Beach Access Ocean City, Cape May County, New Jersey



Key Observation Point: OC04

Location: 39.27510°N, 74.56878°W

View from Gillian's Wonderland Amusement Ocean City, Cape May County, New Jersey

Atlantic Shores Offshore Wind

Outer Continental Shelf

Attachment C: Photographic Log of Key Observation Points Sheet 44 of 51





Location: 39.25036°N, 74.60785°W

View from 34th Street Beach Access Ocean City, Cape May County, New Jersey



Key Observation Point: OC01

Location: 39.21132°N, 74.64435°W

View from Corson's Inlet State Park Ocean City, Cape May County, New Jersey

Atlantic Shores Offshore Wind

Outer Continental Shelf
Attachment C: Photographic Log of Key Observation Points
Sheet 45 of 51





Location: 39.20268°N, 74.65219°W

View from Strathmore Natural Area Upper Township, Cape May County, New Jersey



Key Observation Point: SIC03

Location: 39.15452°N, 74.68971°W

View from Sea Isle City Promenade Sea Isle City, Cape May County, New Jersey

Atlantic Shores Offshore Wind


Outer Continental Shelf
Attachment C: Photographic Log of Key Observation Points
Sheet 46 of 51





Location: 39.12094°N, 74.71214°W

View from Townsends Inlet Beach Sea Isle City, Cape May County, New Jersey



Key Observation Point: SIC01

Location: 39.11940°N, 74.71425°W


View from Townsend Inlet Bridge NRE - Beach Sea Isle City, Cape May County, New Jersey

Atlantic Shores Offshore Wind

Outer Continental Shelf

Attachment C: Photographic Log of Key Observation Points Sheet 47 of 51





Location: 39.11918°N, 74.71577°W

View from Townsend Inlet Bridge Sea Isle City, Cape May County, New Jersey



Key Observation Point: AB01

Location: 39.08441°N, 74.72643°W

View from Avalon Borough Dune and Beach Trail Avalon Borough, Cape May County, New Jersey

Atlantic Shores Offshore Wind

Outer Continental Shelf
Attachment C: Photographic Log of Key Observation Points
Sheet 48 of 51





Location: 39.05242°N, 74.75490°W

View from Stone Harbor Point Stone Harbor Borough, Cape May County, New Jersey



Key Observation Point: SHB01

Location:

39.03181°N, 74.77200°W

View from Stone Harbor Point Stone Harbor Borough, Cape May County, New Jersey

Atlantic Shores Offshore Wind

Outer Continental Shelf

Attachment C: Photographic Log of Key Observation Points Sheet 49 of 51





Location: 39.00731°N, 74.79059°W

View from Proximity to Hereford Lighthouse North Wildwood City, Cape May County, New Jersey



Key Observation Point: WC01

Location: 38.98194°N, 74.80986°W

View from Wildwood Adventure Pier Wildwood City, Cape May County, New Jersey

Atlantic Shores Offshore Wind

Outer Continental Shelf
Attachment C: Photographic Log of Key Observation Points
Sheet 50 of 51





Location: 38.95487°N, 74.84840°W

View from Cape May National Wildlife Refuge Lower Township, Cape May County, New Jersey



Key Observation Point: LT02

Location: 38.93300°N, 74.96038°W

View from Cape May Point State Park Lower Township, Cape May County, New Jersey

Atlantic Shores Offshore Wind

Outer Continental Shelf
Attachment C: Photographic Log of Key Observation Points
Sheet 51 of 51



ATTACHMENT C

Onshore Key Observation Points



Location: 40.66614° N, 74.01098° W

View from Columbia St Brooklyn, Kings County, New York



Key Observation Point: 2


Location: 40.65847° N, 73.98873° W

View from Greenwood Cemetery Brooklyn, Kings County, New York

Atlantic Shores Offshore Wind

Sunset Industrial Park Substation and/or Converter Station Attachment C: Photographic Log of Key Observation Points Sheet 1 of 8





Location: 40.65795° N, 73.98918° W

View from Greenwood Cemetery Brooklyn, Kings County, New York



Key Observation Point: 4


Location: 40.65809° N, 73.98947° W

View from 7th Avenue;22nd St Brooklyn, Kings County, New York

Atlantic Shores Offshore Wind

Sunset Industrial Park Substation and/or Converter Station Attachment C: Photographic Log of Key Observation Points Sheet 2 of 8





Location: 40.65740° N, 73.99076° W

View from Greenwood Cemetery Brooklyn, Kings County, New York



Key Observation Point: 6

Location: 40.65724° N, 73.99274° W

View from Greenwood Cemetery Brooklyn, Kings County, New York

Atlantic Shores Offshore Wind

Sunset Industrial Park Substation and/or Converter Station Attachment C: Photographic Log of Key Observation Points Sheet 3 of 8





Location: 40.65743° N, 73.99376° W

View from Greenwood Cemetery Brooklyn, Kings County, New York



Key Observation Point: 8

Location: 40.65830° N, 73.99570° W

View from Greenwood Cemetery Brooklyn, Kings County, New York

Atlantic Shores Offshore Wind

Sunset Industrial Park Substation and/or Converter Station Attachment C: Photographic Log of Key Observation Points Sheet 4 of 8





Location: 40.66069° N, 73.99236° W

View from 21st St;7th Avenue Brooklyn, Kings County, New York



Key Observation Point: 10

Location: 40.66089° N, 73.99268° W

View from 21st St;7th Avenue Brooklyn, Kings County, New York

Atlantic Shores Offshore Wind

Sunset Industrial Park Substation and/or Converter Station Attachment C: Photographic Log of Key Observation Points Sheet 5 of 8





Location: 40.65895° N, 73.98954° W

View from 21st St;7th Avenue Brooklyn, Kings County, New York



Key Observation Point: 12

Location: 40.65980° N, 73.98944° W

View from 20th St Brooklyn, Kings County, New York

Atlantic Shores Offshore Wind


Sunset Industrial Park Substation and/or Converter Station Attachment C: Photographic Log of Key Observation Points Sheet 6 of 8





Location: 40.65557° N, 74.01388° W

View from 1st Avenue Brooklyn, Kings County, New York



Key Observation Point: 14


Location: 40.65723° N, 74.00836° W

View from 2nd Avenue Brooklyn, Kings County, New York

Atlantic Shores Offshore Wind

Sunset Industrial Park Substation and/or Converter Station Attachment C: Photographic Log of Key Observation Points Sheet 7 of 8





Location: 40.65848° N, 74.00702° W

View from 2nd Avenue Brooklyn, Kings County, New York

Atlantic Shores Offshore Wind





Location: 40.61830° N, 74.18482° W

View from 5th Street Staten Island, Richmond County, New York



Key Observation Point: 15

Location: 40.61677° N, 74.19423° W

View from River Road Staten Island, Richmond County, New York

Atlantic Shores Offshore Wind

River Road Substation and/or Converter Station

Attachment C: Photographic Log of Key Observation Points

Sheet 1 of 2





Location: 40.61644° N, 74.19321° W

View from River Road Staten Island, Richmond County, New York



Key Observation Point: 17

Location: 40.60774° N, 74.18856° W

View from Chelsea Road Staten Island, Richmond County, New York

Atlantic Shores Offshore Wind

River Road Substation and/or Converter Station

Attachment C: Photographic Log of Key Observation Points

Sheet 2 of 2





Location: 40.54553° N, 74.25375° W

View from Captain Carlsen Pa Woodbridge, Middlesex County, New Jersey



Key Observation Point: 19

Location: 40.54548° N, 74.25474° W

View from Ferry Street Woodbridge, Middlesex County, New Jersey

Atlantic Shores Offshore Wind

Arthur Kill Road Substation and/or Converter Station Site
Attachment C: Photographic Log of Key Observation Points
Sheet 1 of 3





Location: 40.54228° N, 74.23642° W

View from Claypit Road Staten Island, Richmond County, New York



Key Observation Point: 21

Location: 40.54228° N, 74.23653° W

View from Claypit Road Staten Island, Richmond County, New York

Atlantic Shores Offshore Wind

Arthur Kill Road Substation and/or Converter Station Site
Attachment C: Photographic Log of Key Observation Points
Sheet 2 of 3





Location: 40.54144° N, 74.22992° W

View from Claypit Road Staten Island, Richmond County, New York



Key Observation Point: 23

Location: 40.53730° N, 74.23086° W

View from Sharrotts Road Staten Island, Richmond County, New York

Atlantic Shores Offshore Wind

Arthur Kill Road Substation and/or Converter Station Site
Attachment C: Photographic Log of Key Observation Points
Sheet 3 of 3





Location: 40.23756° N, 74.08313° W

View from Asbury Avenue Tinton Falls, Monmouth County, New Jersey



Key Observation Point: 25

Location: 40.23748° N, 74.08301° W

View from Asbury Avenue Tinton Falls, Monmouth County, New Jersey

Atlantic Shores Offshore Wind

Asbury Avenue Substation and/or Converter Station Attachment C: Photographic Log of Key Observation Points Sheet 1 of 3





Location: 40.23677° N, 74.08168° W

View from Asbury Avenue Tinton Falls, Monmouth County, New Jersey



Key Observation Point: 27

Location: 40.23665° N, 74.08152° W

View from Asbury Avenue Tinton Falls, Monmouth County, New Jersey

Atlantic Shores Offshore Wind

Asbury Avenue Substation and/or Converter Station Attachment C: Photographic Log of Key Observation Points Sheet 2 of 3





Location: 40.23636° N, 74.08087° W

View from Asbury Avenue Tinton Falls, Monmouth County, New Jersey





Location: 40.22976° N, 74.07569° W

View from Green Grove Road Neptune, Monmouth County, New Jersey



Key Observation Point: 30


Location: 40.22929° N, 74.07531° W

View from Green Grove Road Neptune, Monmouth County, New Jersey

Atlantic Shores Offshore Wind

Route 66 Substation and/or Converter Station
Attachment C: Photographic Log of Key Observation Points
Sheet 1 of 8





Location: 40.22915° N, 74.07520° W

View from Green Grove Road Neptune, Monmouth County, New Jersey



Key Observation Point: 32

Location: 40.22912° N, 74.07519° W

View from Green Grove Road Neptune, Monmouth County, New Jersey

Atlantic Shores Offshore Wind

Route 66 Substation and/or Converter Station
Attachment C: Photographic Log of Key Observation Points
Sheet 2 of 8





Location: 40.22878° N, 74.07490° W

View from Green Grove Road Neptune, Monmouth County, New Jersey



Key Observation Point: 34

Location: 40.22868° N, 74.07484° W

View from Green Grove Road Neptune, Monmouth County, New Jersey

Atlantic Shores Offshore Wind

Route 66 Substation and/or Converter Station

Attachment C: Photographic Log of Key Observation Points

Sheet 3 of 8





Location: 40.22858° N, 74.07475° W

View from Green Grove Road Neptune, Monmouth County, New Jersey



Key Observation Point: 36

Location: 40.22805° N, 74.07431° W

View from Green Grove Road Neptune, Monmouth County, New Jersey

Atlantic Shores Offshore Wind

Route 66 Substation and/or Converter Station
Attachment C: Photographic Log of Key Observation Points
Sheet 4 of 8





Location: 40.22796° N, 74.07419° W

View from Green Grove Road Neptune, Monmouth County, New Jersey



Key Observation Point: 38


Location: 40.22791° N, 74.07453° W

View from Green Grove Road Neptune, Monmouth County, New Jersey

Atlantic Shores Offshore Wind

Route 66 Substation and/or Converter Station
Attachment C: Photographic Log of Key Observation Points
Sheet 5 of 8





Location: 40.22754° N, 74.07385° W

View from Green Grove Road Neptune, Monmouth County, New Jersey



Key Observation Point: 40

Location: 40.22729° N, 74.07370° W

View from Green Grove Road Neptune, Monmouth County, New Jersey

Atlantic Shores Offshore Wind

Route 66 Substation and/or Converter Station
Attachment C: Photographic Log of Key Observation Points
Sheet 6 of 8





Location: 40.22679° N, 74.07337° W

View from Green Grove Road Neptune, Monmouth County, New Jersey



Key Observation Point: 42


Location: 40.22667° N, 74.07370° W

View from State Highway 66 Neptune, Monmouth County, New Jersey

Atlantic Shores Offshore Wind

Route 66 Substation and/or Converter Station
Attachment C: Photographic Log of Key Observation Points
Sheet 7 of 8





Location: 40.22603° N, 74.07482° W

View from State Highway 66 Neptune, Monmouth County, New Jersey





Location: 40.12309° N, 74.19460° W

View from Miller Road Howell, Monmouth County, New Jersey



Key Observation Point: 45

Location: 40.12253° N, 74.19588° W

View from Lanes Pond Road Howell, Monmouth County, New Jersey

Atlantic Shores Offshore Wind

Larrabee Substation and/or Converter Station Sites

Attachment C: Photographic Log of Key Observation Points


Sheet 1 of 4





Location: 40.12177° N, 74.19359° W

View from Miller Road Howell, Monmouth County, New Jersey



Key Observation Point: 47

Location: 40.12174° N, 74.19352° W

View from Miller Road Howell, Monmouth County, New Jersey


Atlantic Shores Offshore Wind

Larrabee Substation and/or Converter Station Sites

Attachment C: Photographic Log of Key Observation Points

Sheet 2 of 4





Location: 40.11598° N, 74.19162° W

View from Randolph Road Howell, Monmouth County, New Jersey



Key Observation Point: 48A

Location: 40.11597° N, 74.19157° W

View from Randolph Road Howell, Monmouth County, New Jersey

Atlantic Shores Offshore Wind

Larrabee Substation and/or Converter Station Sites

Attachment C: Photographic Log of Key Observation Points

Sheet 3 of 4





Location: 40.11410° N, 74.18011° W

View from Oak Glen Road Howell, Monmouth County, New Jersey

