

Wilmington East Wind Energy Area (WEA) History and Process Overview

Office of Renewable Energy Programs



December 14 and 15, 2021





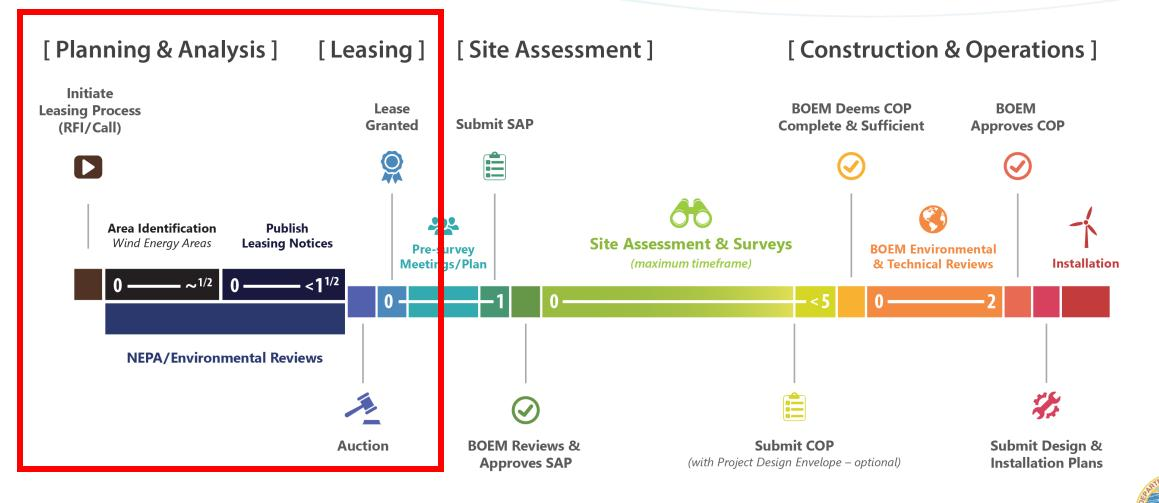
- Background on Leasing Process
- Wind Energy Area (WEA)
- Proposed Lease Area
- Draft Supplemental Environmental Assessment (SEA)







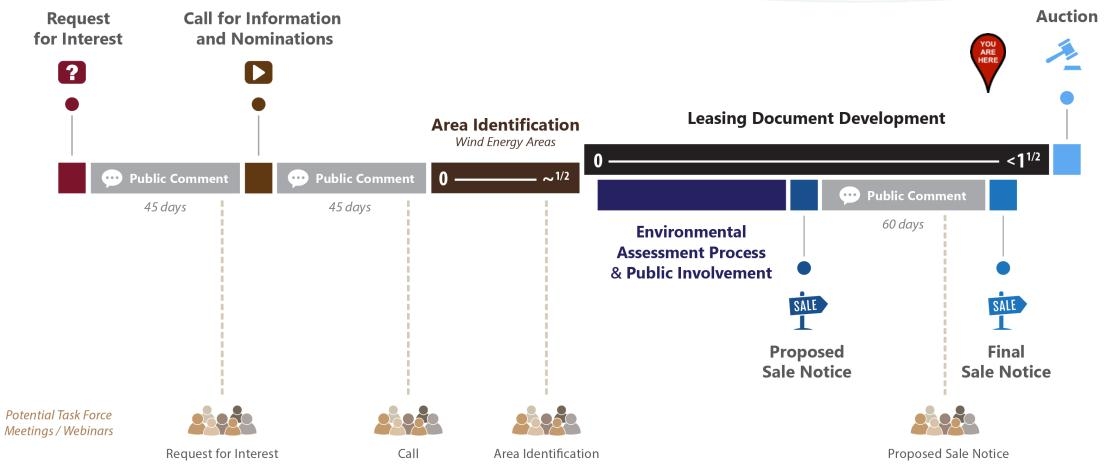
Renewable Energy Process: From RFI/Call to Operation





3

Request for Interest to Lease Sale





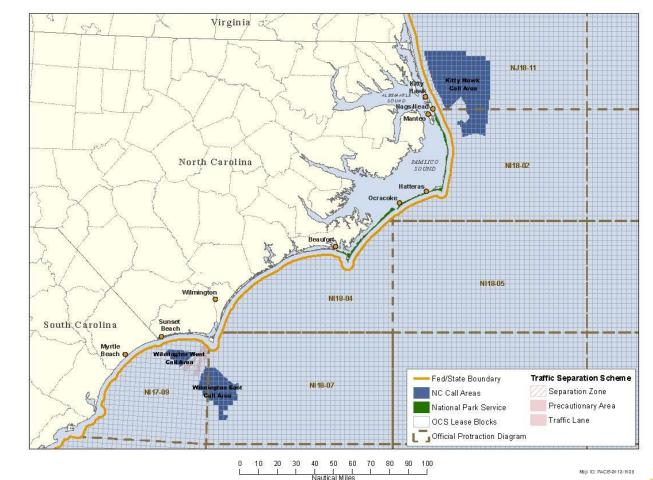


Call for Information and Nominations

- Published Dec. 13, 2012
- Areas for special consideration and analysis
- Requesting activities and conditions in the Call Area
- Requesting areas to be considered for leasing (nominations from wind industry)

Bureau of Ocean Energy Management

BOE



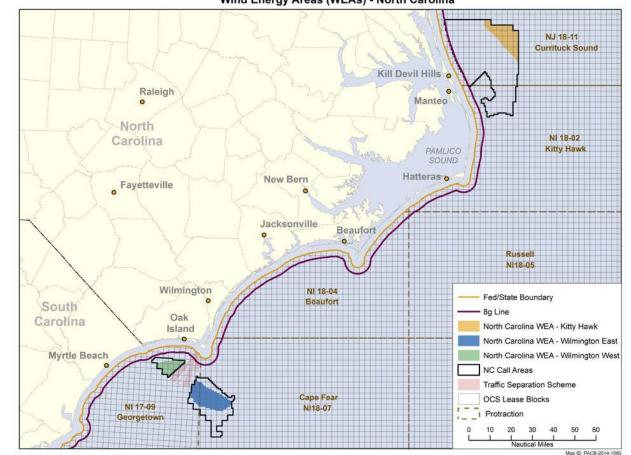


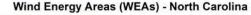
Wind Energy Areas

- Three WEAs identified Aug. 11, 2014
- Portion of the Outer Continental Shelf (OCS) identified by BOEM for NEPA analysis (Environmental Assessment)
- The basis for a Lease Area •

BOEM Bureau of Ocean Energy Management

 May be further deconflicted and divided into lease areas









Kitty Hawk leased 2017

- Wilmington East proposed for leasing Nov. 1, 2021
- Wilmington West remains a WEA

SLA Boundary Lease Number OCS-A 0508 OCS Blocks Nautical Miles 0 2 4 6 8 10			6510	6511	6512	6513	6514	6515	6516	6517	6518	6519	6520	652	
			6560	6561	6562	6563	6564	6565	6566	6567	6568	6569	6570	657	
6606		6608	6609	6610	6611	6612	6613	6614 L	6615	6616	6617	6618	6619	6620	662
	6657	6658	6659	6660	6661	6662	6663	6664	A B C D E F G H J K L 6665 0 P	6666	6667	6668	6669	6670	667
	6707	6708	6709	6710	6711	6712	6713	6714	D 6715	A B C D E F G H J K L 6716 O P	6717	6718	6719	6720	672
	6757	6758	6759	6760	6761	6762	6763	6764	6765	D 6766	A B C D E F G H J K L 6767 0 P	6768	6769	6770	67
2	6807	6808	6809	6810	6811	6812	6813	6814	6815	6816	6817 ^D	A B C D E F G H I J K L 18 N O P	6819	6820	68:
ALC AL		6858	6859	6860	6861	6862	6863	6864	6865	6866	6867	6868 H	A B C D E F G H I J K L 69 N O P	6870	68
	/	6908	6909	6910	6911	6912	6913	6914	6915	6916	6917	6918	с р 6919	A B C D E F G H I J K L 20 N O P	693
North		6958	6959	6960	6961	6962	6963	6964	6965	6966	6967	6968	6969	С D G H 6970 L	691
Caroli	13 1		7009	7010	7011	7012	7013	7014	7015	7016	7017	7018	7019	7020	702
~2			7059	7060	7061	7062	7063	7064	7065	7066	7067	7068	7069	7070	70

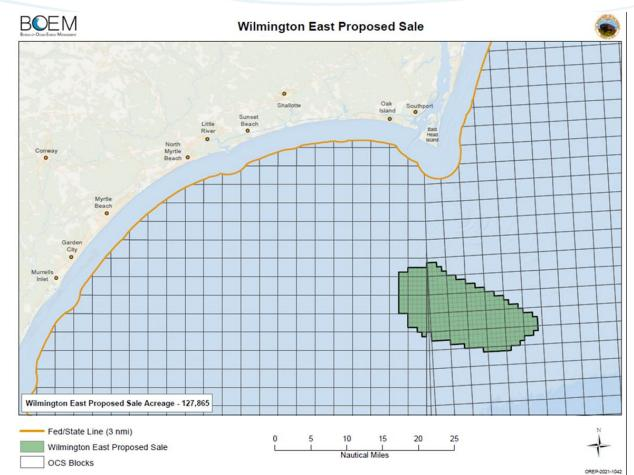
Lease Number OCS-A 0508







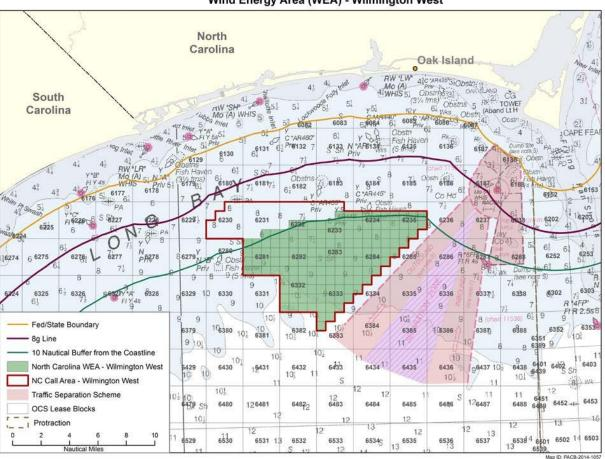
- Kitty Hawk leased 2017
- Wilmington East proposed for leasing Nov. 1, 2021
 - Comment period closes Jan. 3, 2022
 - <u>www.regulations.gov</u> docket ID BOEM-2021-0078
- Wilmington West remains a WEA







- Kitty Hawk leased 2017
- Wilmington East proposed for leasing Nov. 1, 2021
- Wilmington West remains a WEA



Wind Energy Area (WEA) - Wilmington West



Stakeholder Outreach in the Carolina Long Bay

- **Task Force Meetings**
 - 6 North Carolina 0
 - 5 South Carolina 0
 - First meeting July 2012
 - Joint meetings began in April 2016
- **Public Meetings**
 - Dec 14-15, 2021 0









BOEM.gov f 😒

casey.reeves@boem.gov | (703) 787-1671



The National Environmental Policy Act (NEPA) and Draft Supplemental Environmental Assessment (SEA)

Office of Renewable Energy Programs



Draft Supplemental Environmental Assessment Public Meetings

December 14 and 15, 2021

National Environmental Policy Act (NEPA) and Offshore Wind



Supplemental Environmental Assessment — Site Characterization and Assessment Activities

Environmental Impact Statement — Construction and Operation Plan





13



BOEM Bureau of Ocean Energy Management



Bureau of Ocean Energy Management

- BOEM published the Commercial Wind Lease Issuance and Site Assessment Activities on the Atlantic Outer Continental Shelf Offshore North Carolina - Revised Environmental Assessment (EA) in 2015
 - 2015 EA: <u>https://www.boem.gov/sites/default/files/renewable-energy-program/State-Activities/NC/NC-EA-Camera-FONSI.pdf</u>
 - Considered the environmental impacts of lease issuance, associated site characterization surveys and approving site assessment plans (e.g., construction and operation of meteorological towers and/or buoys) within the Kitty Hawk, Wilmington East and West WEAs
 - BOEM's preferred alternative included the leasing of all three WEAs, but BOEM only moved forward with the Kitty Hawk WEA





Announcement of the Draft Supplemental Environmental Assessment

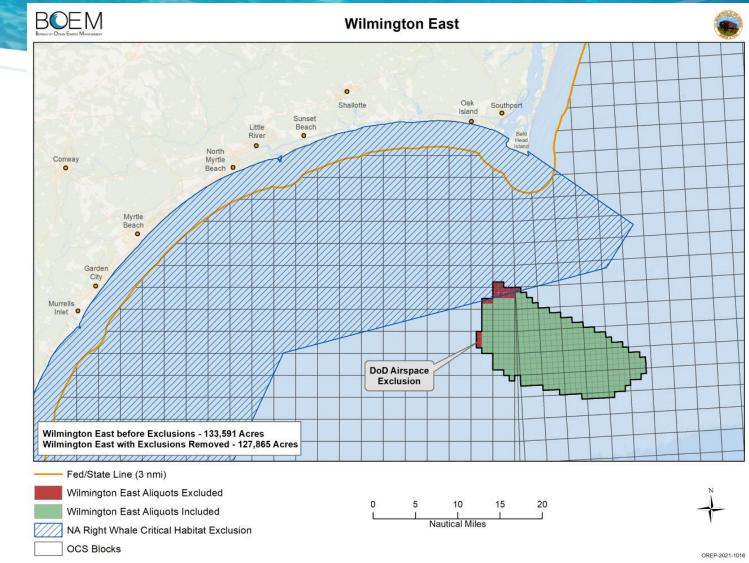
- On August 13, 2021, BOEM issued a Note to Stakeholders on the Draft Supplemental Environmental Assessment (SEA) for Carolina Long Bay
 - <u>https://www.boem.gov/newsroom/press-releases/boem-supplement-environmental-review-wind-leasing-options-offshore</u>
 - The announcement initiated a 30-day public comment period that ended on September 12, 2021 (Docket Number BOEM-2021-0055)
 - BOEM published the draft SEA on December 8, 2021
 - The draft SEA considers new information relevant to environmental considerations that were not available when BOEM originally published the 2015 EA





Wilmington East WEA (focus of this SEA)

- Area for leasing totals approximately 127,865 acres and includes the majority of the Wilmington East WEA
- Lease blocks overlapping the North Atlantic right whale critical habitat and areas used for training identified by the Department of Defense were removed from leasing consideration
- About 15 nm from Bald Head Island and extends approximately 18 nm in the southeast direction





Overview of the Draft Supplemental Environmental Assessment

- Background
- Purpose and Need for Action
- Proposed Action and Alternatives
- Evaluation of New Information and Changed Circumstances
- Consultation and Coordination









Revised Scenarios

- 2015 EA considered the issuance of one lease per WEA
- The SEA considers the issuance of up to three leases, all within the Wilmington East WEA
- This does not substantially change the associated site assessment and characterization scenarios

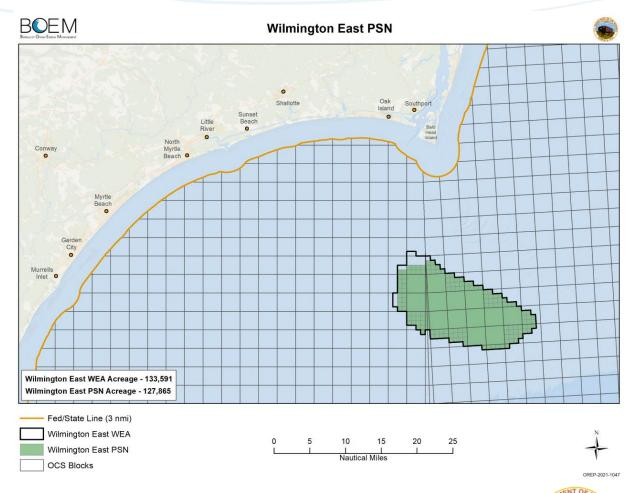




Proposed Action

• Proposed Action:

- The issuance of up to three commercial wind energy leases within the Wilmington East WEA offshore North Carolina
- Approval of site assessment activities on those leaseholds (through the submission of a site assessment plan (SAP)





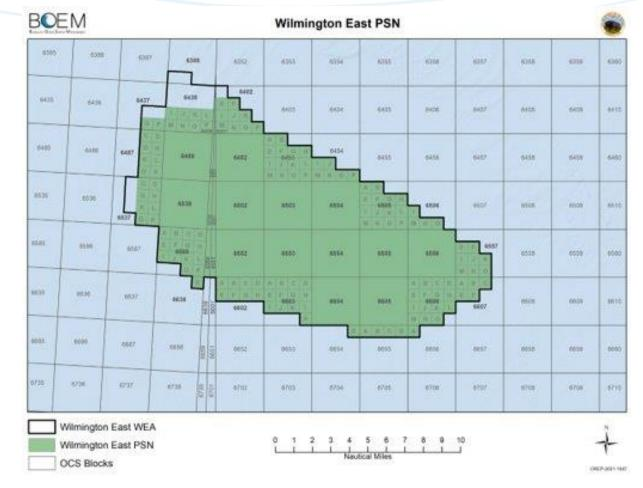
Purpose and Need for Action

Purpose:

To issue up to three leases and approve up to three SAPs

Need:

To adequately assess wind and environmental resources in some or all of the Wilmington East WEA








Activities Analyzed in the Draft SEA

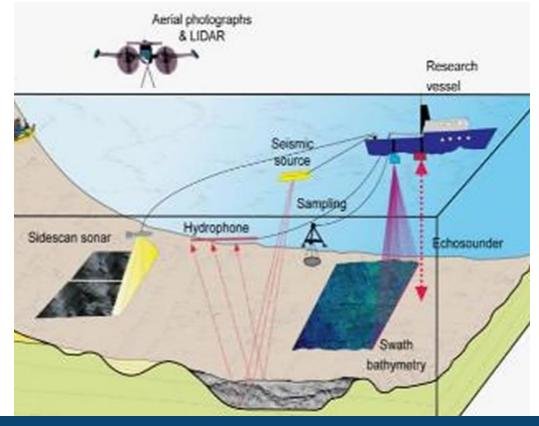
Site Assessment

Temporary placement of meteorological buoys and oceanographic devices



Site Characterization

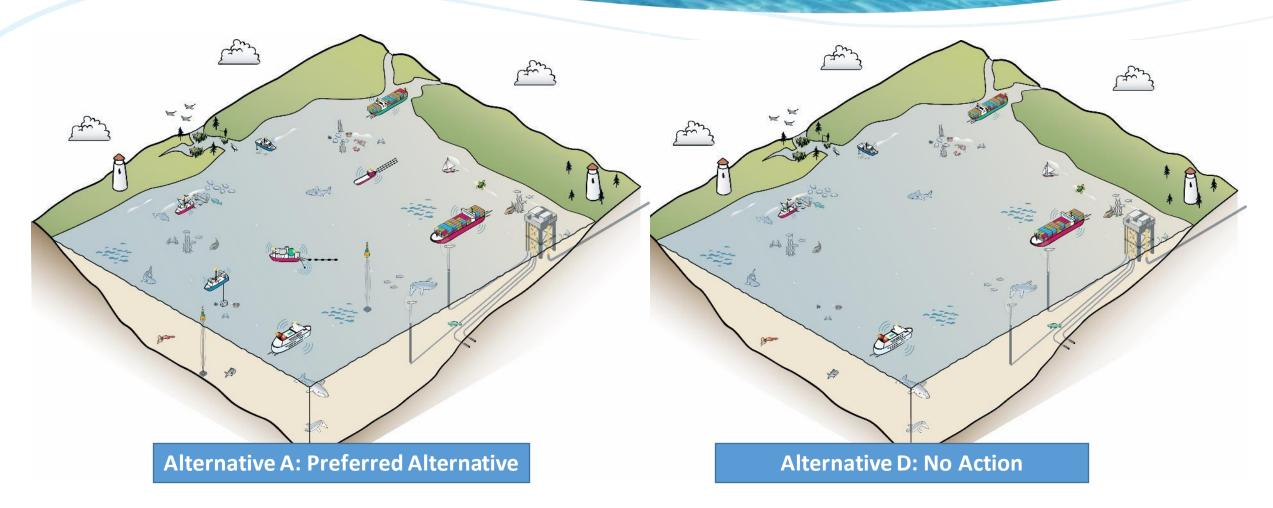
Geophysical surveys, geotechnical surveys, biological surveys, and archeological surveys





Alternatives A and D

BOEM Bureau of Ocean Energy Management





Alternative B – Not Carried Forward

- Under the 2015 EA's Alternative B, the Wilmington West WEA would be excluded from leasing
- Leasing in the Kitty Hawk and Wilmington East WEAs would move forward
- The Proposed Action analyzed in this SEA only considers leasing in the Wilmington East WEA, so Alternative B is not being further analyzed in this SEA

Alternative C

Seasonal Restrictions

- Prohibiting site characterization activities (surveys) during the winter months when NARWs migrate offshore North Carolina
- Specifically, this alternative would limit vessel activity by excluding high-resolution geological and geophysical (G&G) surveys from November 1 through April 30 during the NARW migratory period



Environmental Resources

These resources are analyzed in the SEA:

- Benthic Resources
- Finfish and Essential Fish Habitat
- Commercial and Recreational Fisheries
- Birds and Bats
- Air Quality
- Water Quality
- Land Use and Coastal Infrastructure

- Demographics and Employment
 & Environmental Justice
- Tourism and Recreation
- Navigation and Vessel Traffic
- Cultural, Historical, and
 Archaeological Resources
- Visual Resources
- Threatened and Endangered
 Species, Marine Mammals, and
 Sea Turtles









Standard Operating Conditions (SOCs)

- Reduce or eliminate potential risks to, or conflicts with, some resources
 - Lessees required to comply through lease stipulations and/or as conditions of site assessment plan
 - Ensures the site characterization and assessment activities are conducted in a safe and environmentally responsible manner





2021 Consultation with the National Marine Fisheries Service

- During the 2015 EA, consultation under Section 7 of the Endangered Species Act was covered by a biological opinion (BO) issued in 2013 and valid until 2020
- Before the BO expired in 2020, BOEM requested a new consultation in 2018, with publication in June 2021
- The new BO includes project design criteria (PDCs) and best management practices (BMPs) that reduce the potential for adverse effects to discountable levels. These PDCs can be found in Appendix A of the SEA







• Endangered Species Act

- U.S. Fish & Wildlife Service
- Magnuson-Stevens Fishery Conservation and Management Act
 - National Marine Fisheries Service
- National Historic Preservation Act (Section 106)
- Coastal Zone Management Act
 - BOEM needs to send a Federal consistency determination (CD) to the states of North Carolina and South Carolina





Next Steps

Action	Timing				
Published Draft SEA	December 8, 2021				
30-Day Comment Period	Ends January 7, 2022				
Publish Final SEA and Finding of No	Spring 2022				
Significant Impact, if applicable					
Publish Final Sale Notice					
Minimum 30-Day Waiting Period					
Sale Date	Mid-2022				





Providing Public Comments

Public comment period ends January 7, 2022

Helpful Types of Comments:

- Accuracy of information
- Adequacy of, methodology for, or assumptions used in the environmental analysis
- New information relevant to the analysis or that would change the conclusions
- Where clarification is needed

How to Submit Comments:

- Via <u>www.regulations.gov</u> under docket ID BOEM-2021-0090
- Through oral testimony at virtual public meetings
- In writing to:

"Comments on the NC SEA" and addressed to Program Manager, Office of Renewable Energy, Bureau of Ocean Energy Management, 45600 Woodland Road, Sterling, Virginia 20166

https://www.boem.gov/renewable-energy/state-activities/carolina-long-bay







BOEM.gov f 😒

genevieve.brune@boem.gov | (703) 787-1553