

Ocean Wind Offshore Wind Farm COP, June 14, 2022 Errata Sheet Issued July 26, 2022

The following figures have been revised to show the updated inshore export cable route depictions for the Oyster Creek study area.

Volume I

• Figure 5.1-2. Project location - Barnegat Bay/Oyster Creek. page 75

Volume II

- Figure 2.1.2-26. NJ SWQS for the Oyster Creek study area. page 78
- Figure 2.2.1-2. NJDEP Landscape Project data for the Oyster Creek study area. page 78
- Figure 2.2.1-5. Oyster Creek study area NWI and NJDEP wetland data. page 113
- Figure 2.2.1-7. Streams in the Oyster Creek study area. page 161
- Figure 2.2.5-2. Mapping of hardclams by NJDEP in central Barnegat Bay around Oyster Creek. page 161
- Figure 2.2.5-4. Aerial SAV mapping by Rutgers (Lathrop and Haag 2011), NJDEP (1979 and 1985), and Ocean Wind (2019) in Barnegat Bay around Oyster Creek. *page 166*
- Figure 2.2.5-6. Phase 1 and 2 SAV surveyed areas in Barnegat Bay and pre-construction survey areas. page 168
- Figure 2.3.2-2. Oyster Creek Block groups with higher minority rate than County. page 273
- Figure 2.3.2-3. Oyster Creek Block groups with higher poverty rate. page 274
- Figure 2.3.3-1. Recreation areas within the Oyster Creek study area in Ocean County. page 284
- Figure 2.3.4-8. Aquaculture lease sited near Oyster Creek (Source: NJDFW 2018c). page 307
- Figure 2.3.5-2. Oyster Creek NJDEP land use (NJDEP 2015). page 334

Appendix P

• Figure 3 – Results of the 2019 Aerial Survey of Barnegat Bay. page 18

Revision to depiction of onshore route near northern-most landfall.

Volume II

Figure 2.2.1-3. Surveyed wetland areas in the Oyster Creek study area. page 110

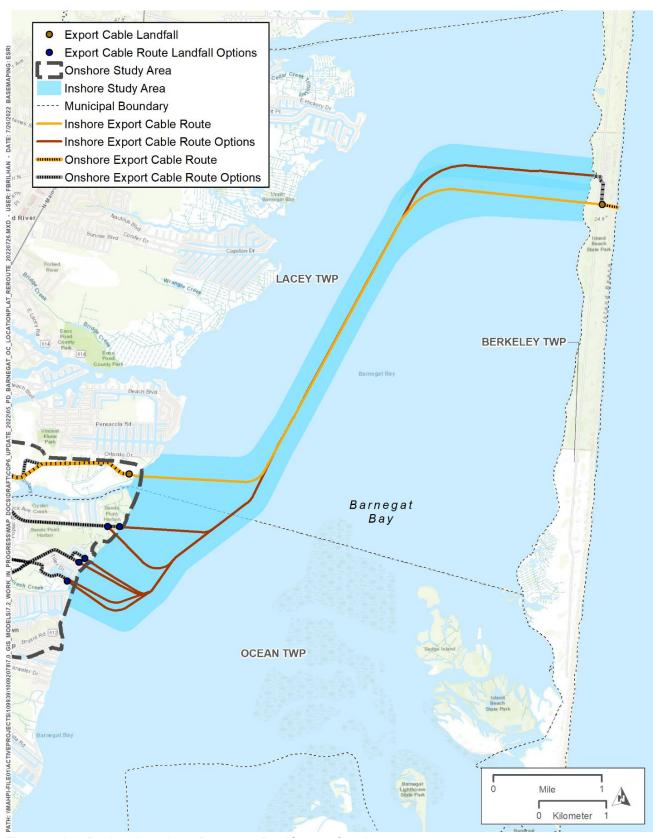


Figure 5.1-2. Project location - Barnegat Bay/Oyster Creek.

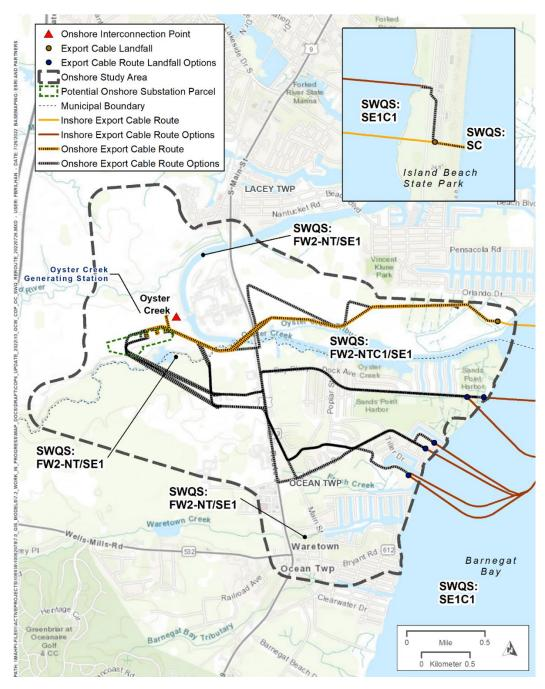


Figure 2.1.2-26. NJ SWQS for the Oyster Creek study area.

Classifications for NJ SWQS Found at N.J.A.C. 7:9B:

- FW1 Freshwaters that are Outstanding National Resource Waters of the State
- FW2 General classification that applies to fresh waters that are not designated as FW1 or Pinelands Waters
- NT Nontrout waters
- SE1 General surface water classification for saline waters of estuaries
- C1 Category One Waters
- PL Pineland Waters

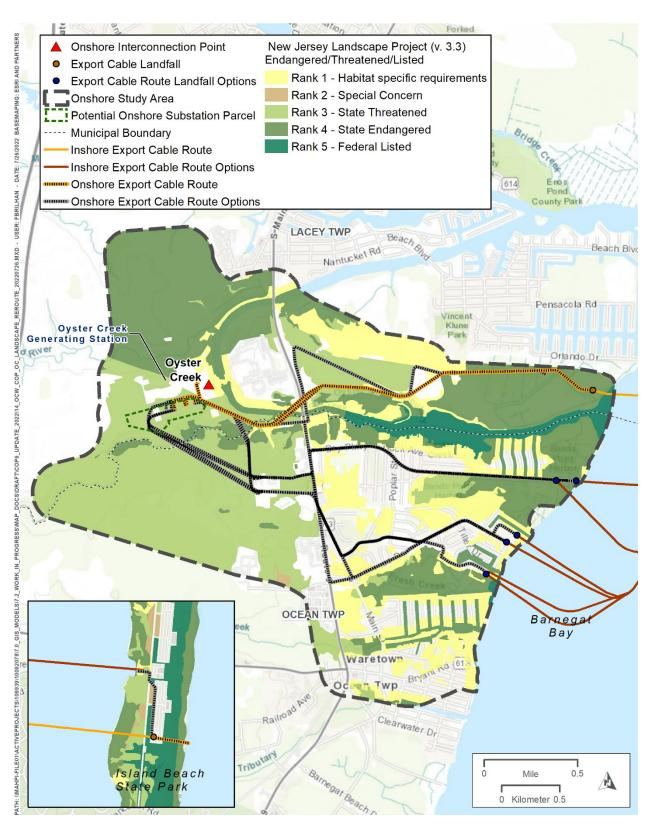


Figure 2.2.1-2. NJDEP Landscape Project data for the Oyster Creek study area.

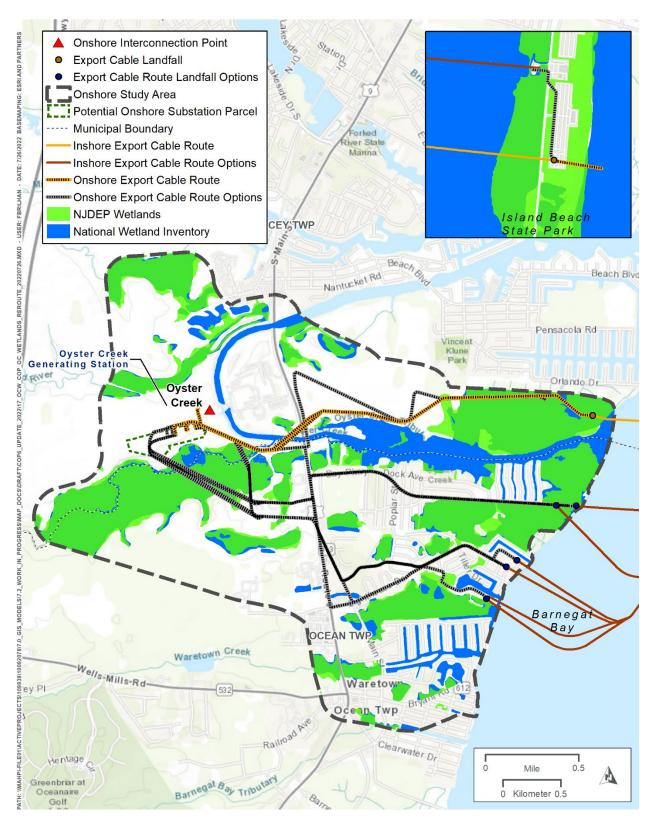


Figure 2.2.1-5. Oyster Creek study area NWI and NJDEP wetland data.

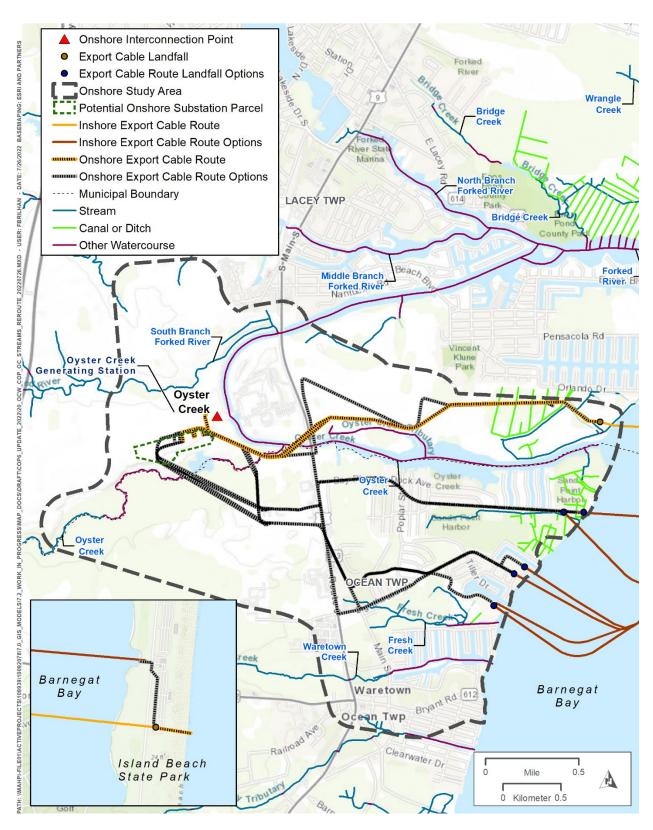


Figure 2.2.1-7. Streams in the Oyster Creek study area.

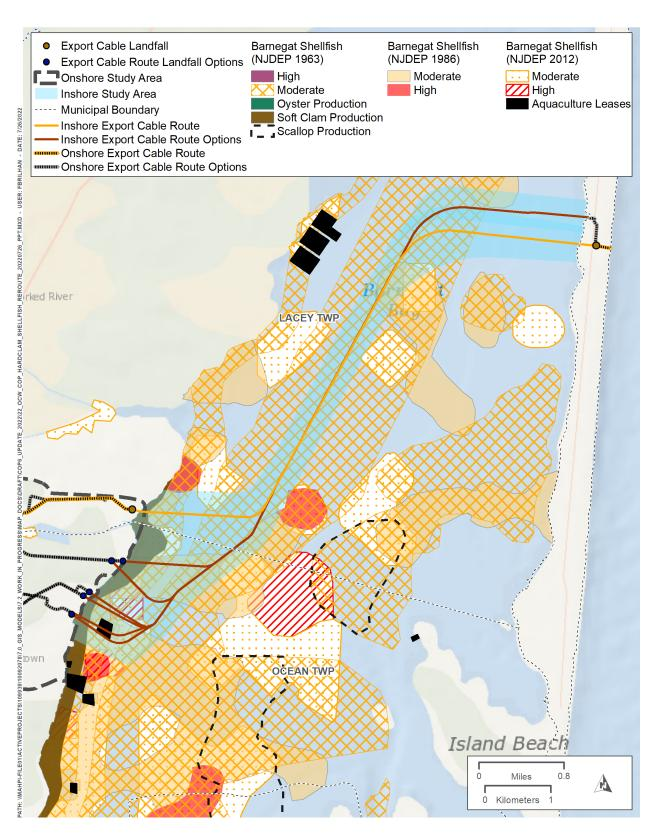


Figure 2.2.5-2. Mapping of hardclams by NJDEP in central Barnegat Bay around Oyster Creek.

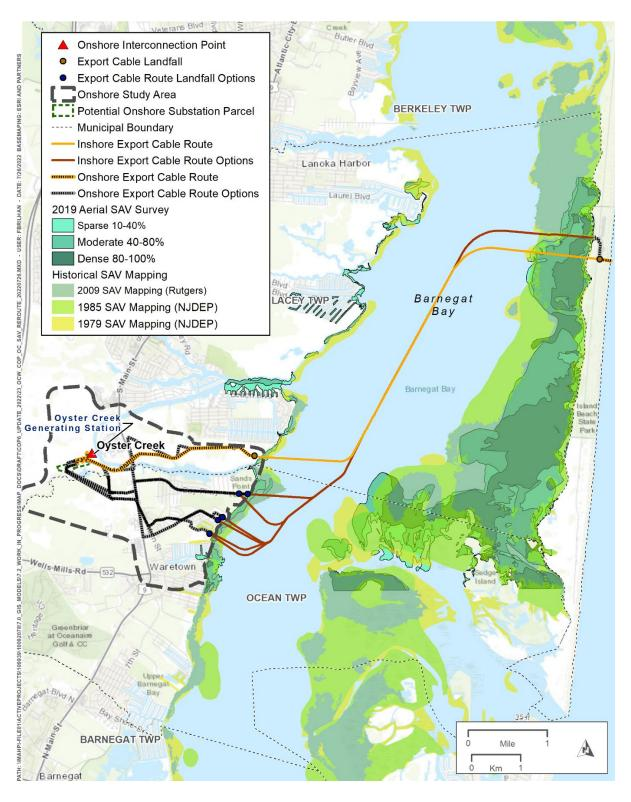


Figure 2.2.5-4. Aerial SAV mapping by Rutgers (Lathrop and Haag 2011), NJDEP (1979 and 1985), and Ocean Wind (2019) in Barnegat Bay around Oyster Creek.

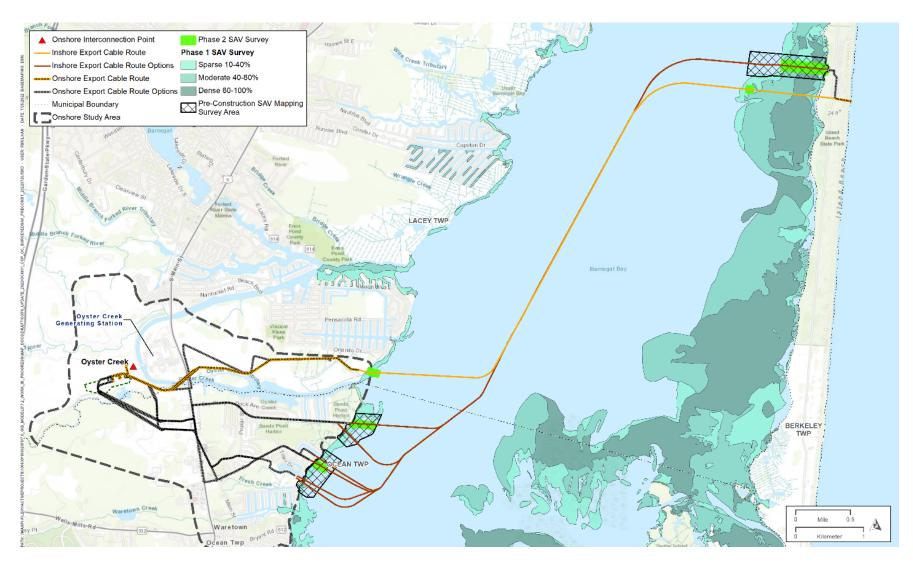


Figure 2.2.5-6. Phase 1 and 2 SAV surveyed areas in Barnegat Bay and pre-construction survey areas.

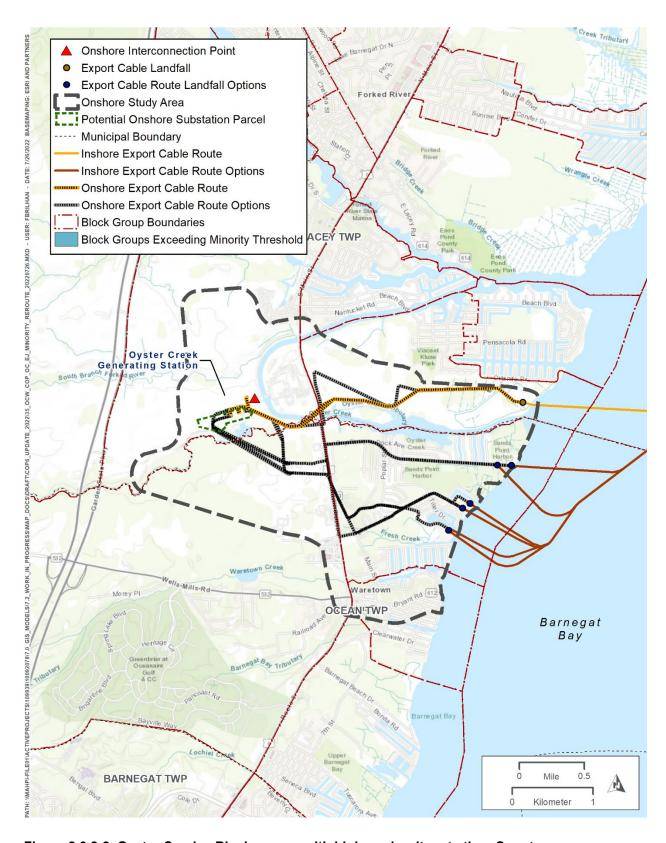
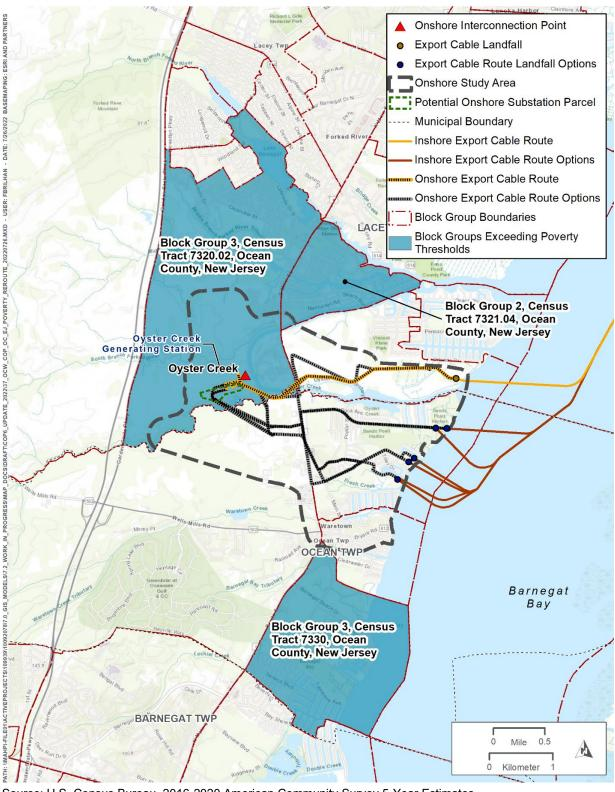


Figure 2.3.2-2. Oyster Creek – Block groups with higher minority rate than County.



Source: U.S. Census Bureau, 2016-2020 American Community Survey 5-Year Estimates.

Figure 2.3.2-3. Oyster Creek - Block groups with higher poverty rate.

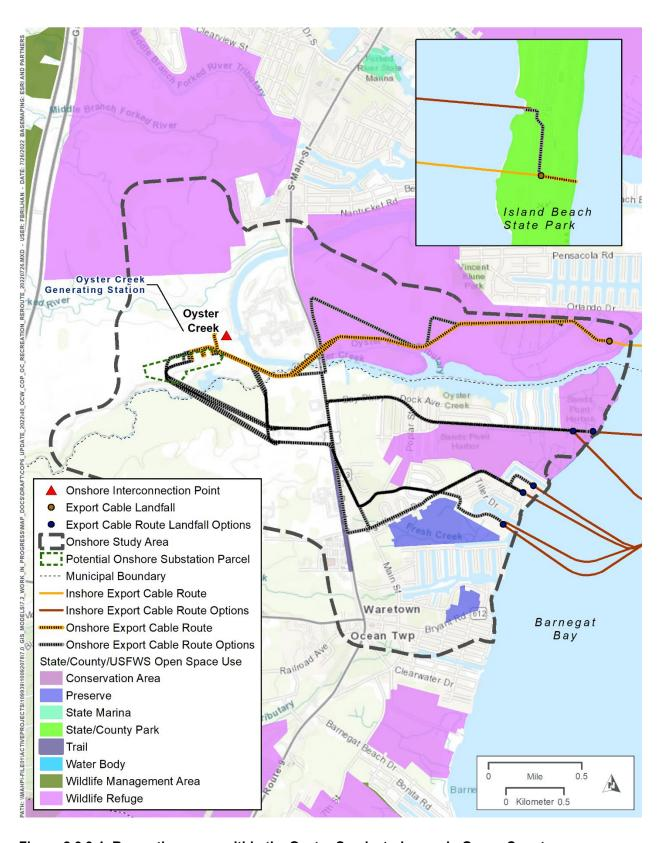


Figure 2.3.3-1. Recreation areas within the Oyster Creek study area in Ocean County.

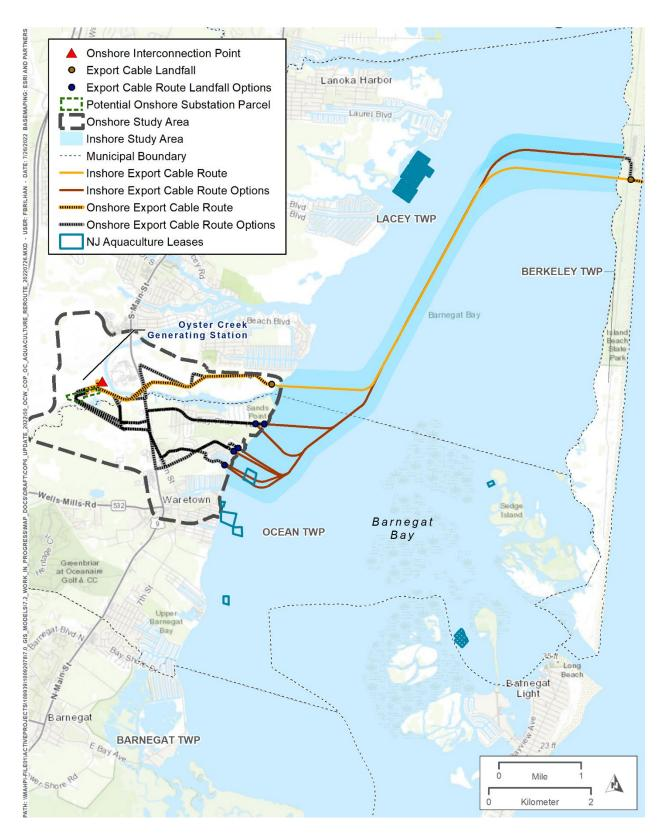


Figure 2.3.4-8. Aquaculture lease sited near Oyster Creek (Source: NJDFW 2018c).

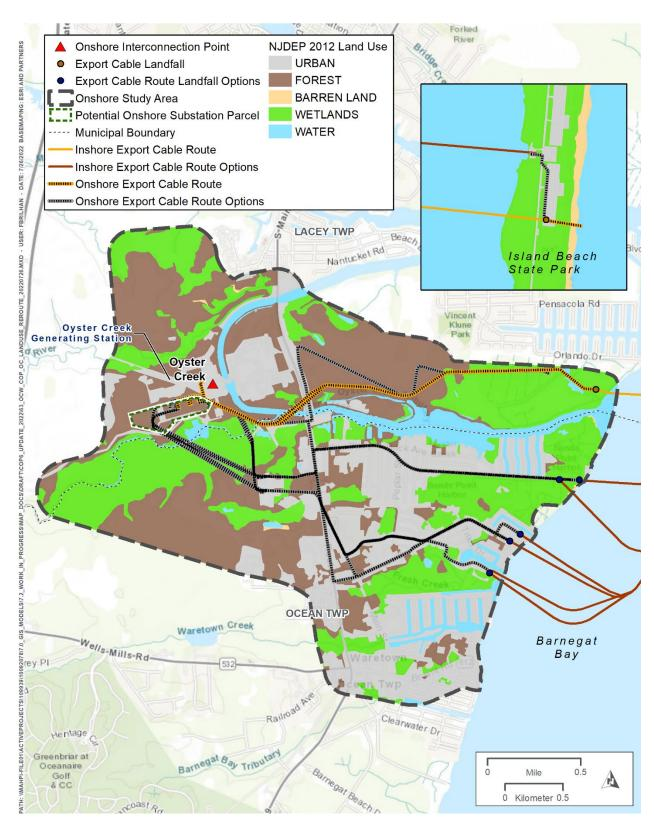


Figure 2.3.5-2. Oyster Creek - NJDEP land use (NJDEP 2015).

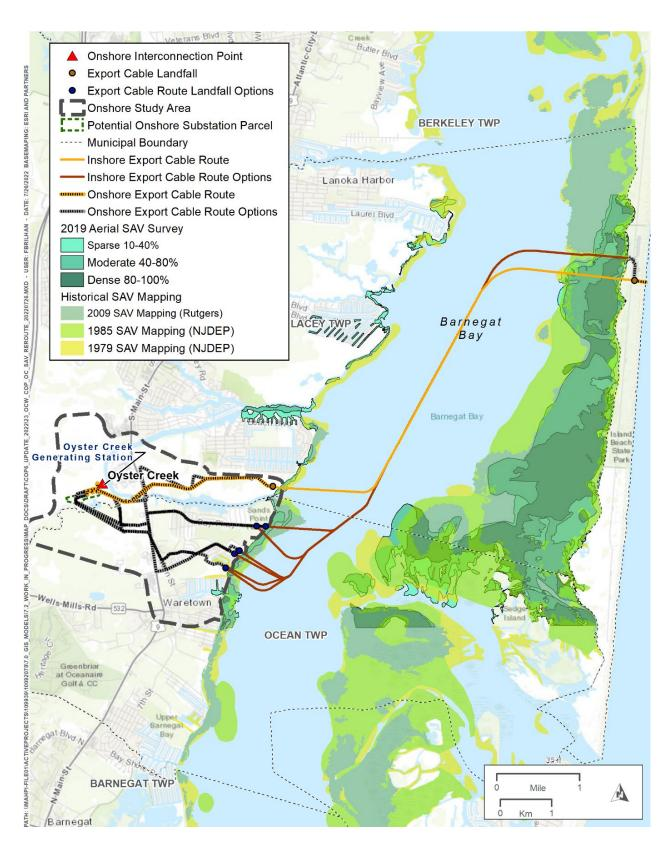


Figure 3 - Results of the 2019 Aerial Survey of Barnegat Bay.

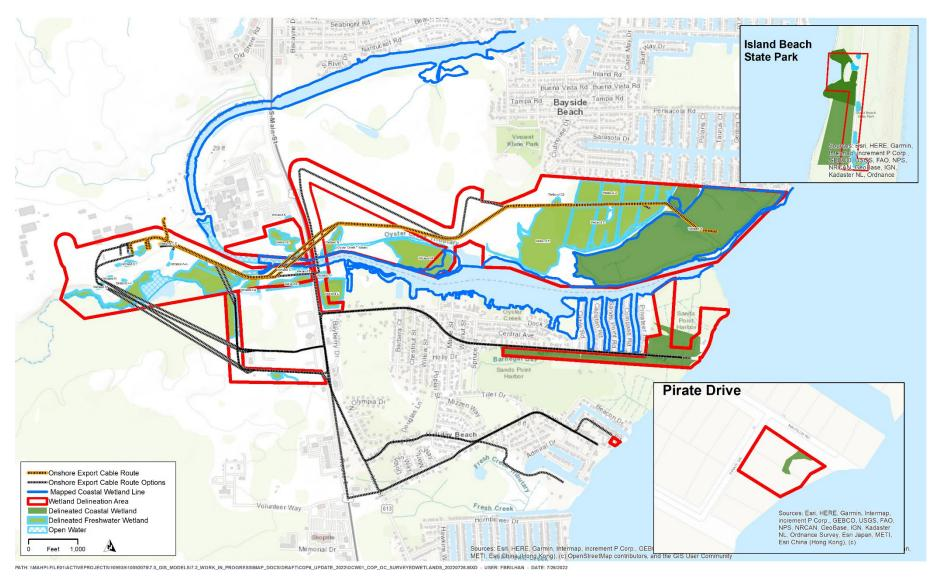


Figure 2.2.1-3. Surveyed wetland areas in the Oyster Creek study area.