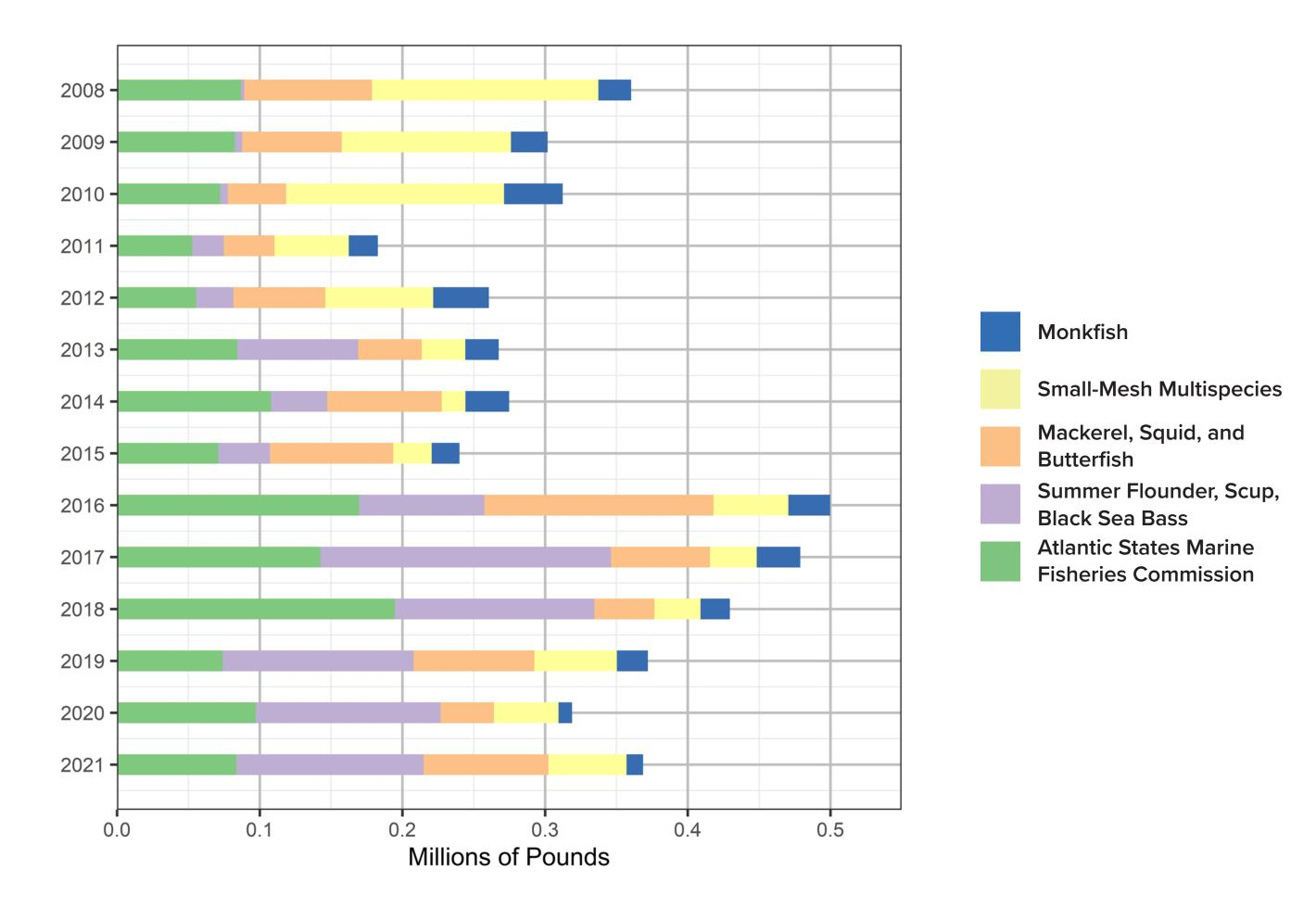


SouthCoast Wind Project (formerly Mayflower Wind Project)

Fishery Landings, Gear Type, and VMS Activity

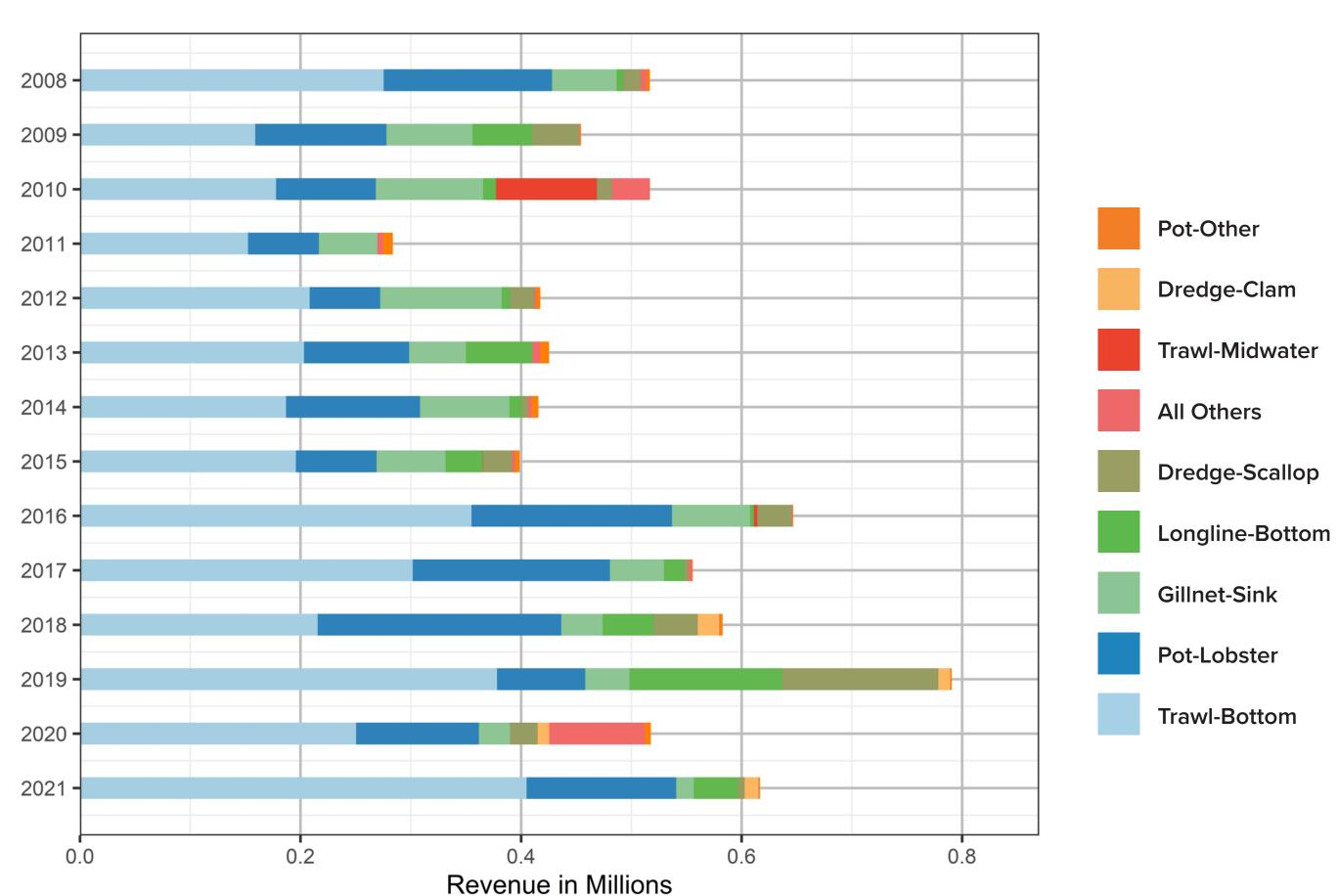
Landings from Most Impacted Fishery **Management Plans**

Landings from most impacted Fishery Management Plans for the SouthCoast Wind Lease Area.



Revenue from Select **Gear Types**

Revenue from select commercial fishery gear types for the SouthCoast Wind Lease Area.



Revenue by Port

The ten most impacted ports (by revenue) are listed in the table. These ports are estimated to receive the most revenue from fishing done within the SouthCoast Wind Lease Area. The table displays each port's revenue from 2008 to 2021.

Source: National Marine Fisheries Service (NMFS) Greater Atlantic Regional Fisheries Office. Descriptions of Selected Fishery Landings and Estimates of Vessel Revenue from Areas: A Planning-level Assessment. Mayflower Wind, OCS-A 0521. Retrieved from: https://www.greateratlantic.fisheries.noaa.gov/ro/fso/reports/WIND/WIND_AREA_ REPORTS/com/OCS_A_0521_Mayflower_Wind_com.html.

NMFS NOAA Fisheries Landing Queries, Retrieved from: https://foss.nmfs.noaa.gov/ apexfoss/f?p=215:200

Guida, V.A, Drohan, H., Welch, J., McHenry. D., Johnson, V., Kentner, J., Brink, D., Timmons, J., Pessutti, S., Fromm, E., & Estela-Gomez. (2017). Habitat Mapping and Assessment of Northeast Wind Energy Areas. https://espis.boem.gov/fnal%20 reports/5647.pdf;

City	State	Fourteen Year Revenue
Point Judith	RI	\$2,004,000
New Bedford	MA	\$1,693,000
Montauk	NY	\$925,000
Newport	RI	\$473,000
Chatham	MA	\$351,000
Fairhaven	MA	\$291,000
Beaufort	NC	\$187,000
Little Compton	RI	\$109,000
Westport	MA	\$104,000
Newport News	VA	\$99,000

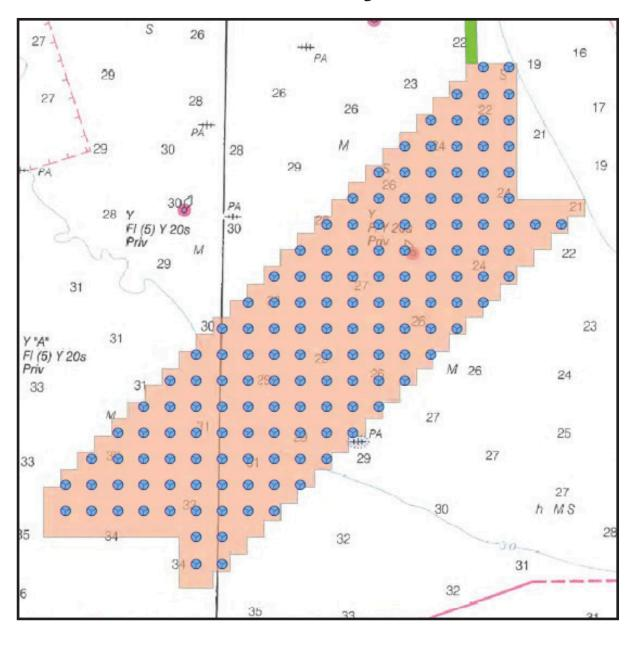


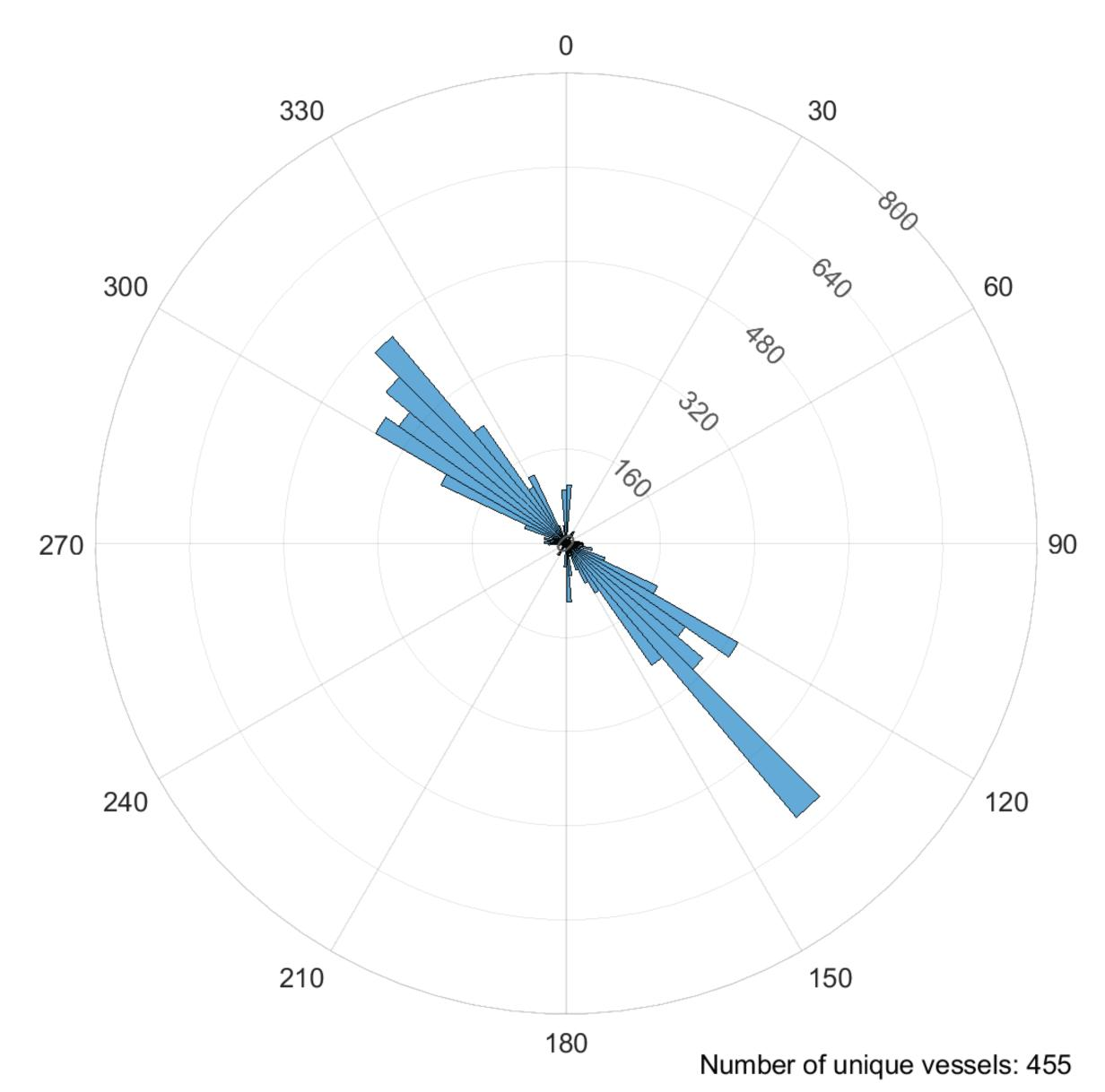
SouthCoast Wind Project (formerly Mayflower Wind Project)

VMS Activity by Course - Actively Transiting OCS-A-0521 SouthCoast Jan 2014 - Aug 2019 All VMS Fisheries

Vessel Monitoring System activity in the SouthCoast project area for actively transiting vessels for all VMS fisheries.

Indicative Turbine Layout





VMS Activity by Course - Actively Fishing OCS-A-0521 SouthCoast Jan 2014 - Aug 2019 All VMS Fisheries

Vessel Monitoring System activity in the SouthCoast project area for vessels actively fishing for all VMS fisheries.

Indicative Turbine Layout

