

BOE M Bureau of Ocean Energy Management

Gulf of Maine – Information Exchange


January 17-19, 2023

Zach Jylkka, Project Coordinator

Presentation Topics

- ➤ BOEM Planning & Leasing Process
- ➤ RFI Comment Period Key themes
- ➤ Draft Call for Information & Nominations

 Area "Draft Call Area"
- Gulf of Maine Leasing Timeline –Next Steps for Engagement



Why are we here?

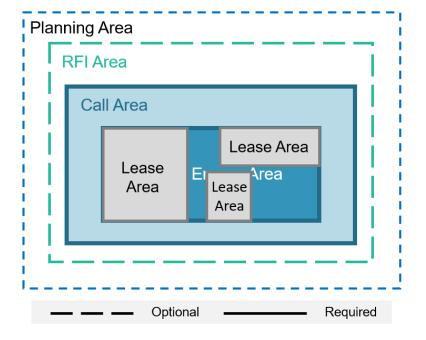
- Gulf of Maine Intergovernmental Renewable Energy Task Force
 - Requested by Governor Sununu in 2019
 - Two meetings to date: Dec. 2019 & May 2022
- State Renewable Energy Goals
- BOEM is working through renewable energy planning process



Illustration by Josh Bauer/NREL - Department of Energy

Gulf of Maine Planning Process

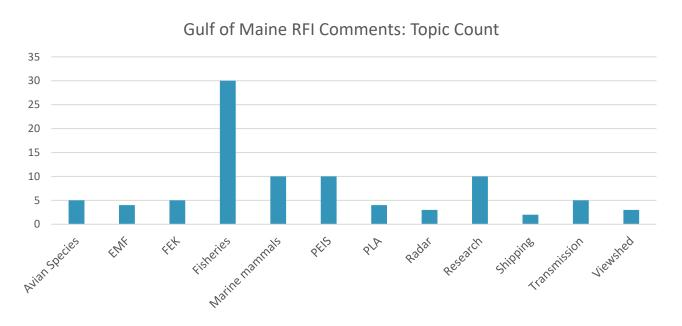


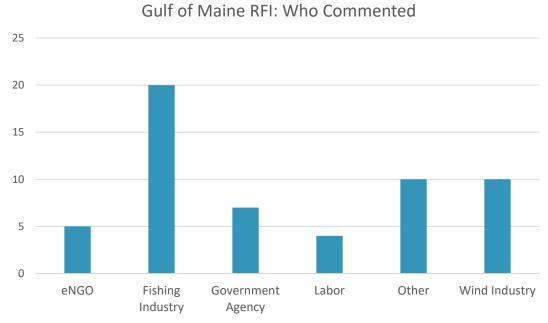




Request for Interest (RFI): What did we hear?

45-day comment period (August 19 –
 October 3, 2022): 53 unique comments*





^{*} Note: several RFI comments included multiple attachments, including letters from several individuals. Two duplicate entries were submitted.



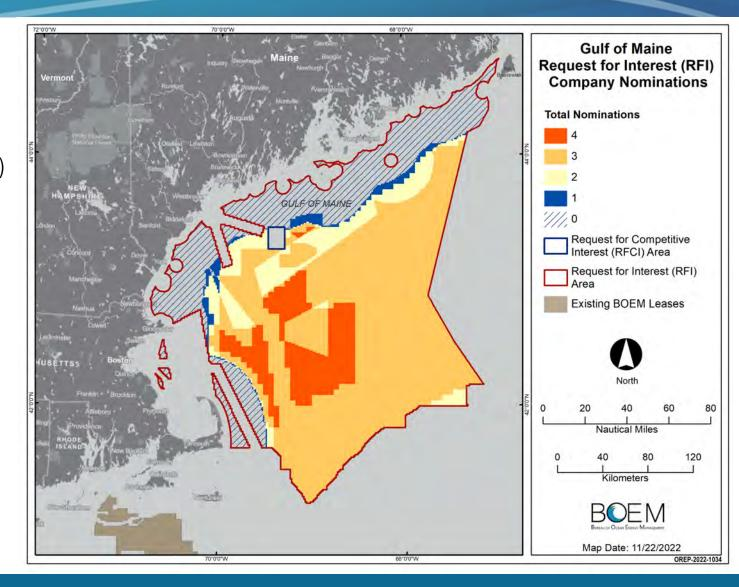
RFI Comments: Wind Industry

Received 5 indications of interest

- Avangrid Renewables, LLC
- Hexicon USA, LLC
- Pine Tree Offshore Wind, LLC (RWE, Diamond)
- TotalEnergies SBE US, LLC (TotalEnergies, Simply Blue)
- US Mainstream Renewable Power

Comment Themes

- 20+ mi from shore (visual, fisheries)
- 1-1.5 GW lease areas
- Geographic variation of WEAs (proximity to different states/interconnection points)
- General support for backbone transmission



RFI Comments: Jobs & Labor

Comment Themes

- Support for:
 - o Requirements to develop domestic supply chain
 - Union Jobs & Project Labor Agreements (PLA)
 - Investments in, and job opportunities for underserved communities
 - Job Training



RFI Comments: Fisheries

Comments included emphasis on fisheries

Lobster, groundfish, tuna, scallop, recreational fishing

o Comment Themes:

- Request for a PEIS to select WEAs
- Request to let Maine Research Array advance first and inform future leasing
- Advance more studies to understand baseline fisheries data
- Incorporate Fishermen's Ecological Knowledge (FEK)
- Emphasis on avoiding, minimizing, and mitigating any effects from potential leasing from the beginning
- Concerns about electromagnetic fields (EMF)
- Avoid leasing in groundfish and habitat closures



RFI Comments: Protected Species and Habitat

Comment Themes

- Avoid leasing in:
 - Habitat Management Areas (HMAs), Coral Protection Areas (CPAs), year-long groundfish closures; foraging and nesting areas of nesting/roosting seabirds; Atlantic Large Whale Take Reduction Plan (ALWTRP) Restricted Areas; dedicated research areas.



Photo Credit: NMFS (North Atlantic Right Whale)

- Consider in analysis:
 - High biodiversity areas of marine mammals/birds
 - Highly persistent areas of fish and invertebrate diversity and productivity
 - Areas of seafloor/habitat complexity
 - Upwelling areas
 - Spawning areas for cod
- Recommendations for avoiding/minimizing entanglement risk in floating wind farms



Photo Credit: USFWS (Common, Arctic, and Roseate Terns)

RFI Comments: Shipping/Navigation

Comment Themes

- USCG outlined recommended exclusion areas to ensure safety of navigation (outside of Boston Harbor).
- USCG gave timeline of the draft MNMPARS report (now available).
- World Shipping Council Request to provide 4
 nautical mile wide buffer zone on either side of the
 centerline of a shipping route





BOEM Bureau of Ocean Energy Management

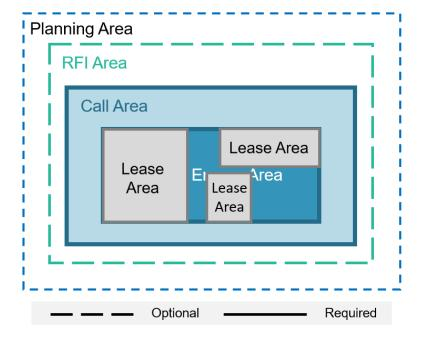
Gulf of Maine – Draft Call Area

January 17-19, 2023

Zach Jylkka, Project Coordinator Zachary. Jylkka @ BOEM.gov

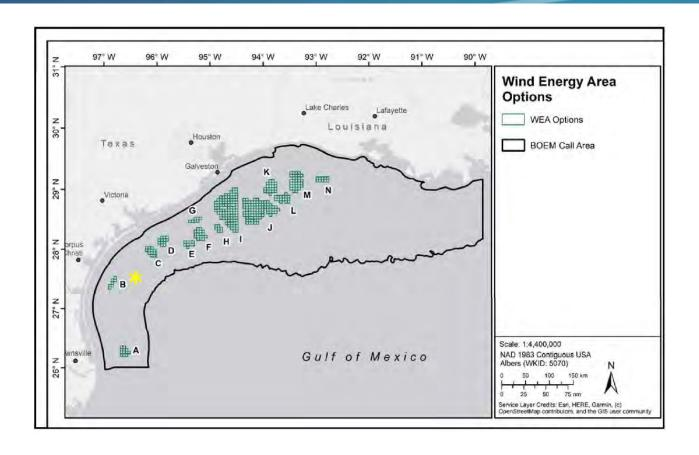
Gulf of Maine Planning Process

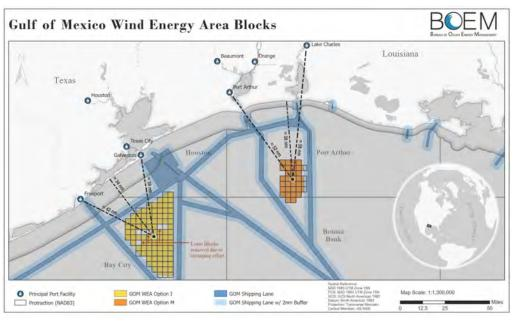






Gulf of Mexico Example





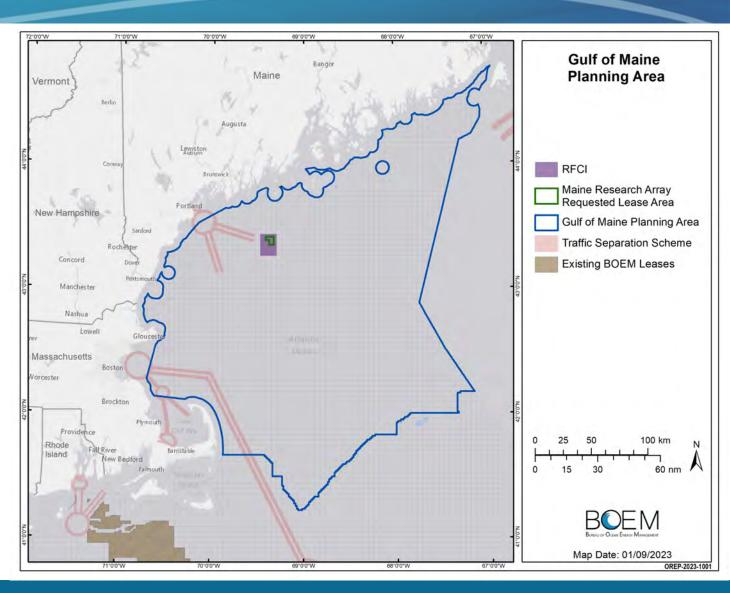




Planning Area



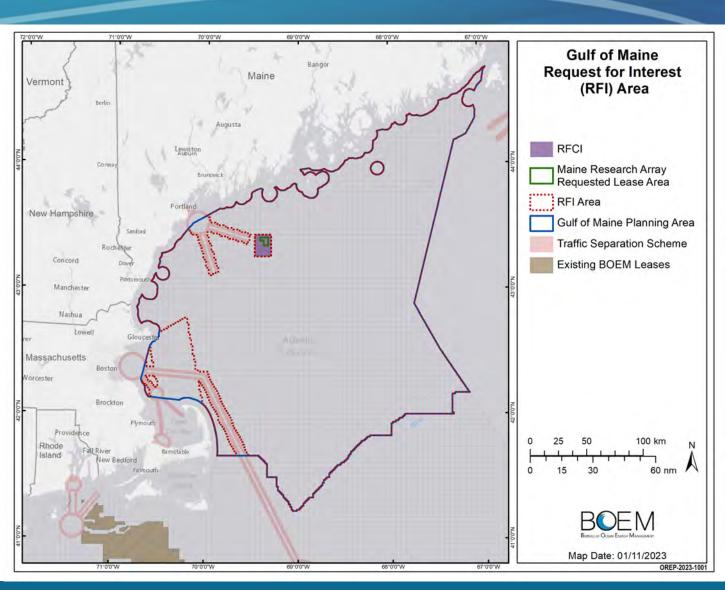
 Preliminary and optional step in the BOEM Planning Process



RFI Area



- Shared Draft RFI Area at May 2022 Task Force Meeting
- Published RFI on August 19, 2022
 - 45-day comment period closed October 3, 2022
- RFI Area removed "incompatible areas"
 - National Park System, National Wildlife Refuge System, National Marine Sanctuary System, or any National Monument (§585.204)
 - Existing Traffic Separation Schemes (TSS), fairways, or other internationally recognized navigation measures
 - Unsolicited lease request areas that are the subject of a separate request for competitive interest





Draft Call Area

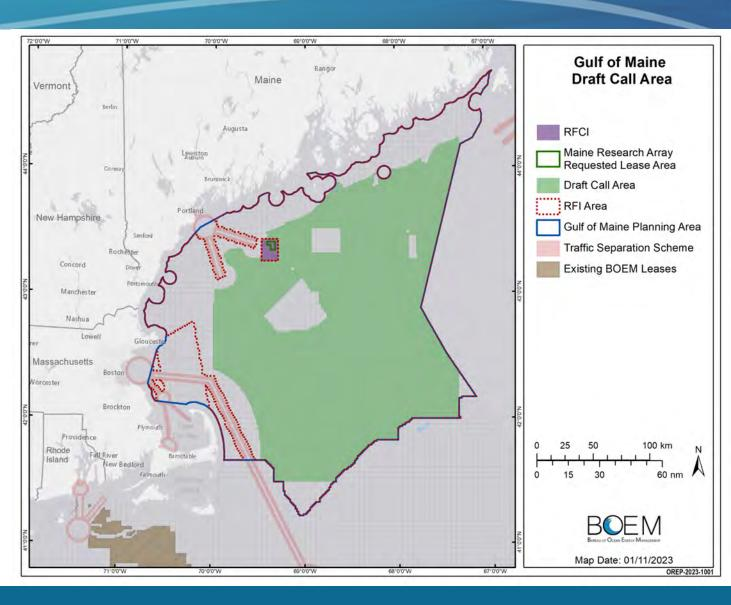
Planning Area

Planning Area

Proposed Lease Areas

Proposed Lease Areas

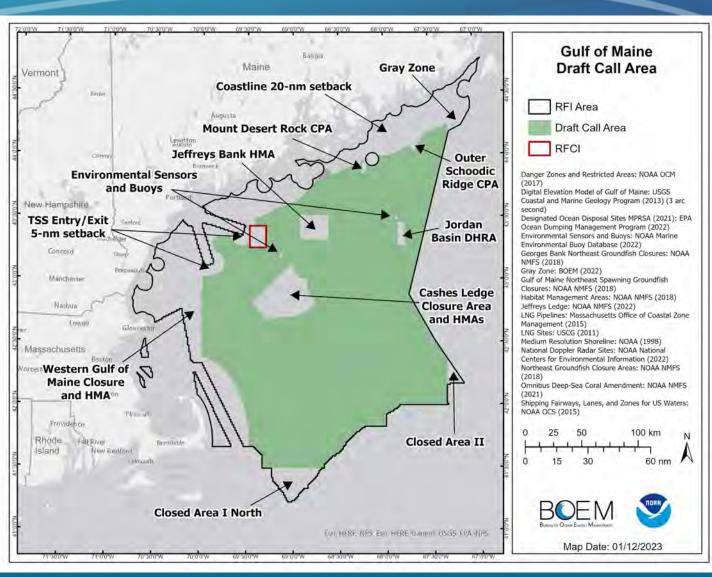
- BOEM reviewed responses to RFI and worked with NOAA NCCOS to conduct spatial analysis to inform Draft Call Area
 - 27% reduction from RFI Area



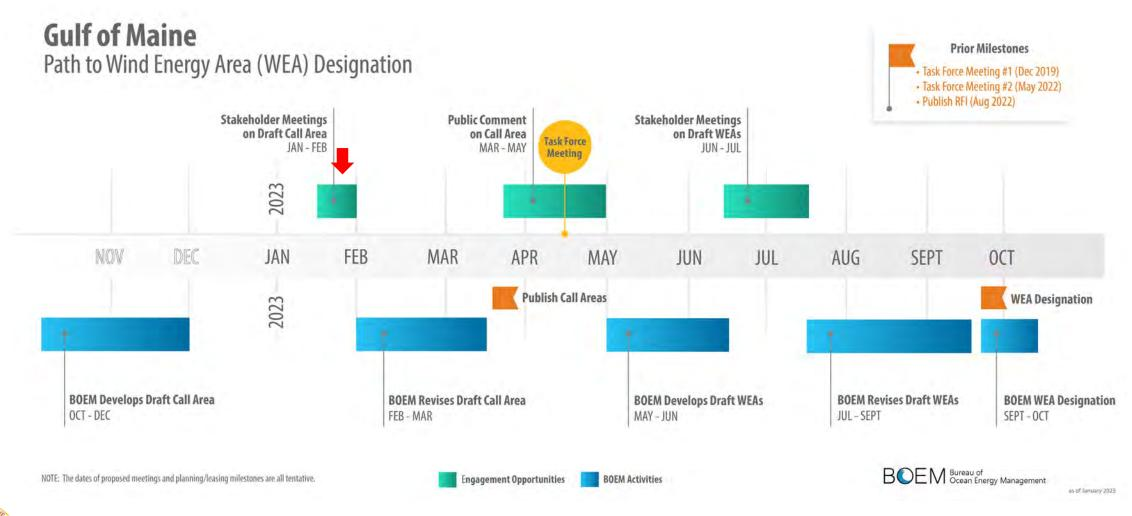
Draft Call Area: Explained



Data Layer	Acres Constrained
Coastline (20nm setback)	2,470,690
Groundfish Closure Areas (Cashes Ledge Closure Area, Western Gulf of Maine Closure Area, and Closed Area II)	804,780
Habitat Management Areas (HMAs) and Coral Protection Areas (CPAs)	792,070
TSSs (2nm recommended buffer/setback from sides)	266,870
Closed Area I North	197,070
TSSs (5nm recommended buffer/setback from entry) Gray Zone	182,230 155,190
Jeffreys Ledge (depths shallower than 120 m)	154,810
Jordan Basin Dedicated Habitat Research Area	26,960
Gulf of Maine Cod Spawning Protection Area	23,780
Radar Sites/Zones	20,950
EPA Ocean Disposal Sites	5,740
Danger and Restricted Zones	4,710
Environmental Sensors and Buoys	1,840
LNG Sites and Pipelines	1,150
All Constraints Combined*	3,684,090
JENT OF	



Next Steps and Engagement Opportunities





BOEM/NOAA NCCOS Partnership

- On September 16, 2022, BOEM announced that it was enhancing its process to identify future Wind Energy Areas (WEAs).
 - Incorporation of the best available science and modeling, including application of NOAA NCCOS spatial modeling. To achieve this, leveraging much of the data in the NE Ocean Data Portal.
 - Commitment to providing draft WEAs for public comment prior to completion of Area ID.





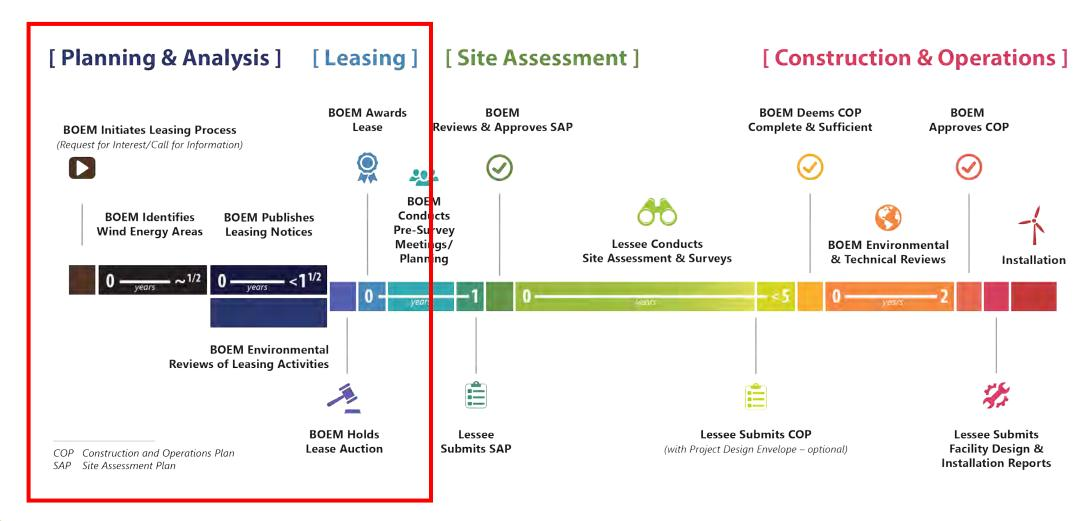
Gulf of Maine: Commercial Leasing Milestones

Milestone*	Action	Target Date**
Publish Request for Interest	Publish RFI 45-Day Comment Period	Q3 2022
Publish Call for Information & Nominations	Publish Call 45-Day Comment Period	Q1 2023
Area Identification	Designate Wind Energy Areas (WEAs)	Q3 2023
Lease Sale	Proposed Sale Notice (PSN)	Q4 2023
	Final Sale Notice (FSN)	Q2 2024
	Hold auction	Q3 2024

^{*} Task Forces are incredibly valuable tools in the leasing process and **additional meetings** can be expected, likely to be scheduled around significant process milestones.

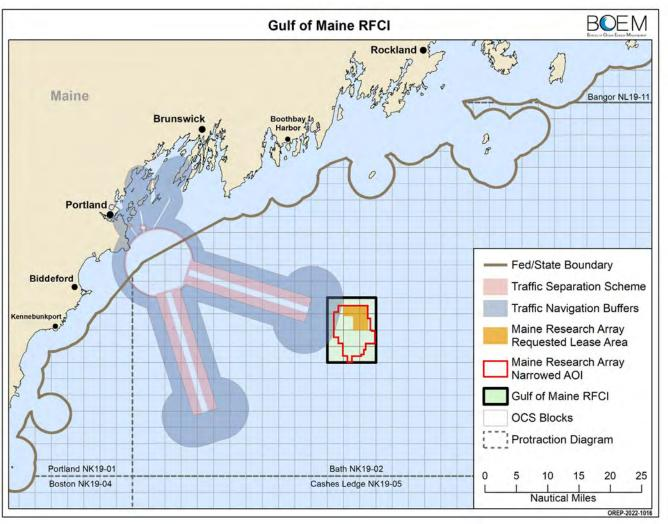
^{**} Dates of planning/leasing milestones are all tentative.

Renewable Energy Authorization Process





Maine Research Lease Application





Maine Research Lease Application

Commercial Track Request For Interest (RFI) Non-Competitive Leasing Process: Commercial Lease **Determination of Environmental Assessment** Comment Period **Non-Competitive Lease Issuance** Competitive Interest Call for Information Area Identification (Wind Energy Areas) **Proposed Lease Areas Competitive Commercial Leasing Process** SALE Final Lease Areas **Determination of** Comment Period **Non-Competitive Research Lease Issuance Environmental Assessment Competitive Interest** Non-Competitive Leasing Process: Research Lease Request For Competitive Interest (RFCI) Research Track

Starting the Planning Process in the Gulf of Maine: First Steps



August 2022



BOEM.gov f



Zach Jylkka | Zachary.Jylkka@boem.gov | (978) 491-7732



Gulf of Maine – Plenary Discussion

January 17-19, 2023

Zach Jylkka, Project Coordinator



BOE Management

Gulf of Maine - Next Steps

January 17-19, 2023

Zach Jylkka, Project Coordinator

Gulf of Maine – Draft Call Area Information Exchanges

In-Person Information Exchanges:

- January 17: Salem, MA; 4-7 pm (Salem State University)
- January 18: Portsmouth, NH; 5-8 pm (NH DES)
- January 19: Portland, ME; 5-8 pm (Holiday Inn, Portland-by the Bay)

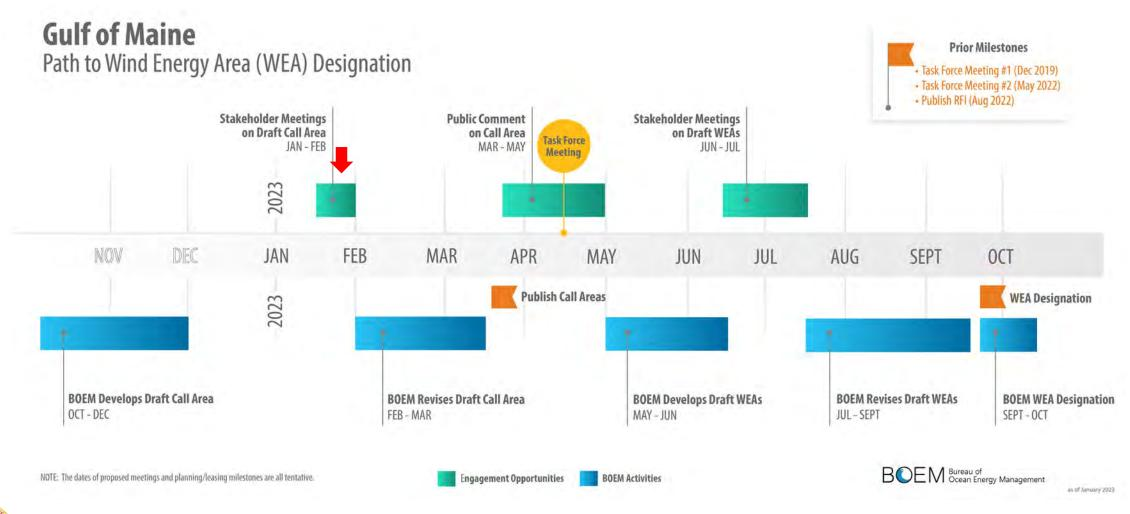
Virtual Information Exchanges:

- Shipping & Commercial Maritime: January 25; 2-4pm
- Fisheries Meetings
 - Maine Fisheries (Fixed Gear Focus): January 27; 10am-12pm
 - Mobile Gear: January 30; 10am-12pm
 - Recreational and HMS: January 30; 2-4pm
 - Fixed Gear (MA/NH Focus): January 31: 5-7pm
- Environmental NGOs: January 31; 10am-12pm



https://www.boem.gov/renewable-energy/state-activities/gulf-maine-draft-call-area-engagement-meetings

Next Steps and Engagement Opportunities







OPERATING STATUS

CONTACT US EMPLOYMENT

CORONAVIRUS UPDATES



▼ ABOUT BOEM

▼ REGIONS

▼ NEWSROOM

♥ OIL & GAS ENERGY

▼ RENEWABLE ENERGY

▼ ENVIRONMENT

▼ MARINE MINERALS

Renewable Energy

BOEM facilitates the responsible development of renewable energy resources on the Outer Continental Shelf.

Read More

Contact Us




BOEM.gov f







THANK YOU





BOEM.gov f



Zach Jylkka | Zachary.Jylkka@boem.gov | (978) 491-7732