

Ocean Wind Visual Impact Assessment Report 1 March 2021

































S



Ocean Township - Proposed Underground Cable Route to Oyster Creek,





Page 4/128 Appendix C. Study Area Photo Collection

Bryant Road



































030 Long Beach Township (Loveladies) - Laguna Lane NW

Long Beach Township (Loveladies) - Long Beach Boulevard at Duck Blind Alley

Ε



Long Beach Township (Loveladies) - Long Beach Boulevard Tennis Courts & Beach Access

Page 8/128 Appendix C. Study Area Photo Collection



















































Terrapin Lane











































Long Beach Township (Spray Beach) - Public Beach Access, East Delaware Avenue

NW



068 Long Beach Township (Spray Beach) - Public Beach, East Delaware Avenue

Page 18/128 Appendix C. Study Area Photo Collection























Page 20/128 Appendix C. Study Area Photo Collection





























































Conservation





















*Galloway Township - Edwin B. Forsythe National Wildlife Refuge, 106 Entrance

*Galloway Township - Edwin B. Forsythe National Wildlife Refuge, Wildlife Drive 107 S




SE

*Galloway Township - Edwin B. Forsythe National Wildlife Refuge, from tower

Page 29/128 Appendix C. Study Area Photo Collection
































































Absecon - North Shore Road Eligible Historic District



Е 133 Absecon - Pitney House, Historic Resource

Page 36/128 Appendix C. Study Area Photo Collection


























































































































































































































































































242 Longport - 11th Avenue E
























































































































































































































Dennis Township - Johnson Pond, Dennisville Historic District





Appendix C. Study Area Photo Collection

Ν





Ocean









333 Sea Isle City - Public Beach Access, 61st Street

SE































































































































































395 Middle Township - Boat Launch west of Grassy Sound Bridge

NE













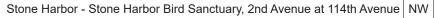


















































418 Wildwood Crest - Beach Access, Newark Avenue, Beachfront Resorts



































Appendix C. Study Area Photo Collection

Page 114/128



