

## BOEM Bureau of Ocean Energy Management

## **Scoping for Oregon Environmental Assessment**

Commercial Wind Lease Issuance and Site Assessment Activities on the Pacific Outer Continental Shelf Offshore Oregon

COMMENTS DUE

March 15, 2024

Comment Period: February 14 - March 15, 2024

## Outline

#### BOEM Offshore Wind Energy Authorization Process

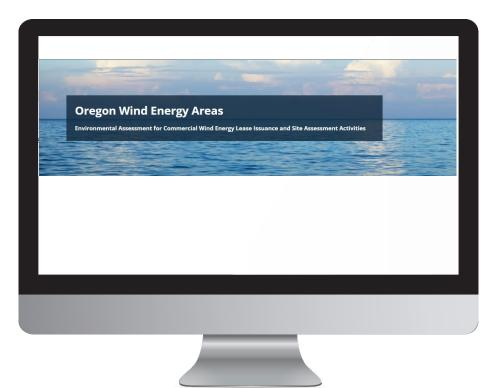
#### Offshore Wind Energy Planning in Oregon

## What is an Environmental Assessment?

What is Scoping?

How to provide Scoping Comments

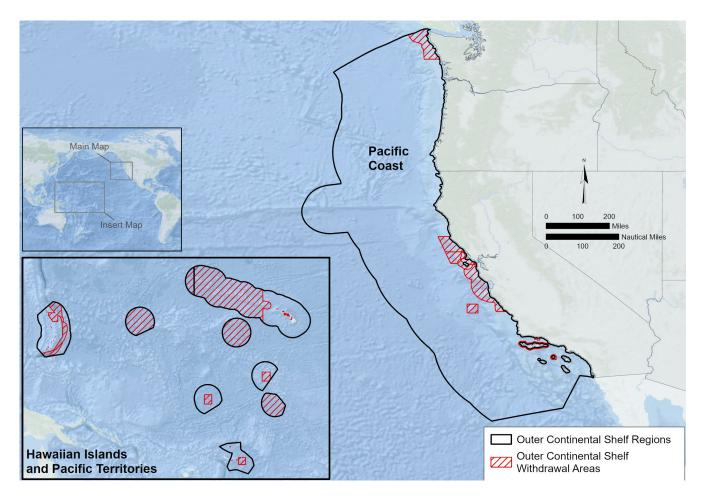
#### www.boem.gov/oregonea





## **BOEM Offshore Wind Energy Authorization Process**

## **Bureau of Ocean Energy Management (BOEM)**



Mission: Manage the development of U.S. Outer Continental Shelf (OCS) energy and mineral resources in an environmentally and economically responsible way

#### Jurisdiction on the U.S. West Coast

- OCS generally extends from 3 to 200 nautical miles off the coast of California, Oregon, Washington, Hawaii, and Pacific Territories
- Excludes National Marine Sanctuaries



## **BOEM's Staged Offshore Wind Energy Authorization Process**



- Area Identification
- Environmental Reviews

 Environmental and Technical Reviews

#### BOEM coordinates and consults with affected Tribal, State, and local governments and other Federal agencies Multiple opportunities for public input



# Renewable Energy Process: Call, Wind Energy Areas, and Lease Areas

#### Call for Information and Nominations (Call)


- Calls for formal public comment about the area, uses, and concerns
- Requests nominations of interest for development

#### Wind Energy Area (WEA)

- An area within a Call Area identified by BOEM for environmental review
- Basis for a lease area(s)

#### Lease Area

 Areas BOEM would offer for lease during a Lease Sale



BOEM Bureau of Ocean Energy Management

## **Offshore Wind Energy Planning in Oregon**



## **Offshore Wind Energy Planning in Oregon**

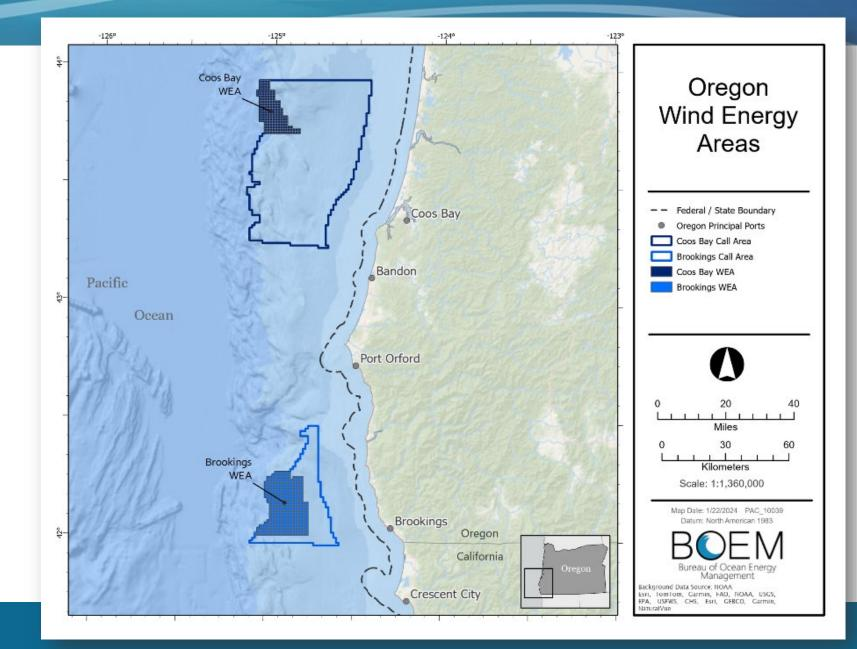
- BOEM Oregon Intergovernmental Renewable Energy Task Force established in 2011 to coordinate federal, state, local and tribal governments and provide input to BOEM renewable energy leasing decisions
  - o 2011-2014: 6 meetings, 2019-2022: 4 meetings
- Oregon Department of Land Conservation and Development (DLCD) and BOEM developed OroWindMap planning tool to provide a transparent publicly accessible data platform
- <u>Call for Information and Nominations</u> (Call) published in April 2022 identified two call areas offshore southern Oregon (1,159,298 acres) for public comment
- Based on comments received during the Call, BOEM partnered with NOAA's National Centers for Coastal and Ocean Science (NCCOS) to use suitability modeling to identify the least conflicted areas within the Call Areas
- <u>Coos Bay and Brookings Draft Wind Energy Areas (WEA)</u> and <u>draft NCCOS report</u> published August 2023 (219,568 acres)
- Final WEAs (195,012 acres), Final NCCOS report and Notice of Intent (NOI) to prepare an Environmental Assessment announced February 2024
- <u>Stakeholder Outreach</u> ongoing to Tribes, fishing community, and other affected communities throughout planning process



## **Oregon Wind Energy Areas**

Coos Bay WEA
61,204 acres
32 miles from shore

Brookings WEA133,808 acres19 miles from shore





## What is an Environmental Assessment?


## National Environmental Policy Act (NEPA) Background

- NEPA is a procedural law intended to ensure that Federal agencies consider the environmental impacts of their actions in the decision-making process.
- Environmental assessment is the process in which BOEM evaluates the potential impacts of proposed actions on the environment and suggests alternatives or mitigations that may reduce or eliminate these impacts.
- This Environmental Assessment (EA) is a comprehensive review of potential impacts associated with lease issuance, including site assessment and site characterization activities.
- Construction and Operation potential impacts of a project are <u>not</u> being considered in the EA. These impacts are evaluated once a project plan is submitted.



## **Proposed Action in the EA**

- Issuance of commercial wind energy lease(s), which includes areas within federal waters that might be used for energy production, collection, and transmission
- Site Characterization Activities biological, geotechnical, geophysical, and archaeological surveys
- Site Assessment Activities deployment of one or more buoys to gather oceanographic and meteorological data



## **Topics to be Covered in the Environmental Assessment**

#### **Biological**

- Marine Mammals
- Sea Turtles
- $_{\odot}\,$  Benthic (seafloor) Resources
- Coastal Habitats
- $_{\circ}\,$  Birds and Bats
- $\circ$  Fish



Physical

- Air Quality
- Water Quality

#### Socioeconomic

- Commercial and Recreational Fishing
- Cultural Resources
- Navigation and Vessel Traffic
- Airport, Military, and Scientific Uses
- Environmental Justice
- Land Use and Coastal Infrastructure
- Recreation and Tourism
- Demographics and Employment
- Visual Resources
- $_{\circ}$  Tribal Values



## **BOEM Consultation with Agencies**

#### • National Historic Preservation Act (NHPA, Section 106)

- Requires that BOEM consider the effects of undertakings on historic properties
- Draft Programmatic Agreement is in final review with the State Preservation Officer.
   We invite those interested to be consulting parties on Section 106.

#### Coastal Zone Management Act (CZMA)

 Oregon Department of Land Conservation and Development Consistency Determination

#### Endangered Species Act (ESA Section 7)

- National Oceanic and Atmospheric Administration, National Marine Fisheries Service (NOAA NMFS) and U.S. Fish and Wildlife Service
- Magnuson-Stevens Fishery Conservation and Management Act (Essential Fish Habitat)
   NOAA NMFS



## What is Scoping?

## **Scoping Comments**

#### Key element of NEPA

## Environmental analysis guided by local expertise and perspectives = more informed decisions



Types of information BOEM is looking for:

- Substantive **issues** to be analyzed in the EA
- **Sources** of information to include in the EA
- Data **gaps** and information needs
- Input into the **alternatives**



#### **Environmental Assessment Schedule**





## How to Provide Scoping Comments

#### Public Scoping Comment Period Open Until March 15, 2024 8:59 PM Pacific / 11:59 PM Eastern

For more information visit <u>www.boem.gov/oregonea</u>



OREGON EA, Chief, Environmental Analysis Section, Office of Environment, Bureau of Ocean Energy Management, 760 Paseo Camarillo, Suite 102, Camarillo, California 93010



**Online at <u>www.regulations.gov</u>**: Search for Docket No. BOEM-2023-0065 Click on the "Comment" button. Enter your information and comment, then click "Submit Comment."



Comments submitted through traditional mail will be entered into the official docket on Regulations.gov







Linette Makua | NEPA Coordinator | linette.makua@boem.gov