


Figure 105: Aerial photograph depicting land use and photo view for 131-0044.



Attachment 6: Photosimulations



Viewpoint Location UTM Zone 18N: 401735E 4064096N
View Direction: 336 degrees
Viewpoint Elevation: 10 feet
Distance to Route: 2915 feet
Horizontal Field of View: 90 degrees

Date of Photography: 6th April 2021 13:42
Camera: Nikon D800
Lens: Nikkor 50mm 1.4
Camera Height: 5 feet

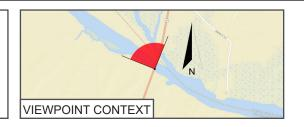



Figure 106:
Viewpoint SP19 - HF Route 4
On Mt. Pleasant Road/North Landing Road bridge- 131-0044 and 131-5333



Attachment 6: Photosimulations



Viewpoint Location UTM Zone 18N: 401735E 4064096N
View Direction: 336 degrees
Viewpoint Elevation: 10 feet
Distance to Route: 2915 feet
Horizontal Field of View: 90 degrees

Date of Photography: 6th April 2021 13:42
Camera: Nikon D800
Lens: Nikkor 50mm 1.4
Camera Height: 5 feet

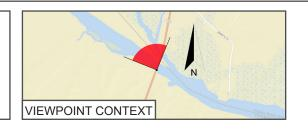


Figure 107:
Viewpoint SP19 - HF Route 4
On Mt. Pleasant Road/North Landing Road
bridge- 131-0044 and 131-5333



Attachment 6: Photosimulations



Viewpoint Location UTM Zone 48N/7.32E 4064084N
View Direction: 92 degrees
Viewpoint Elevation: 10 feet
Distance to Route: 580 feet
Horizontal Field of View: 90 degrees

Date of Photography: 5th April 2021 14:10
Camera: Nikon D800
Lens: Nikkor 50mm 1.4
Camera Height: 5 feet

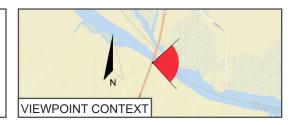


Figure 108: Viewpoint SP31 - HF Route 4 On south side of canal by bridge 131-0044 and 131-5333



Photomontage showing proposed Route

Attachment 6: Photosimulations



Viewpoint Location UTM Zone 48N/232E 4064084N
View Direction: 92 degrees
Viewpoint Elevation: 10 feet
Distance to Route: 580 feet
Horizontal Field of View: 90 degrees

Date of Photography: 5th April 2021 14:10
Camera: Nikon D800
Lens: Nikkor 50mm 1.4
Camera Height: 5 feet

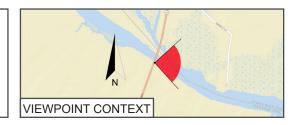


Figure 109: Viewpoint SP31 - HF Route 4 On south side of canal by bridge 131-0044 and 131-5333

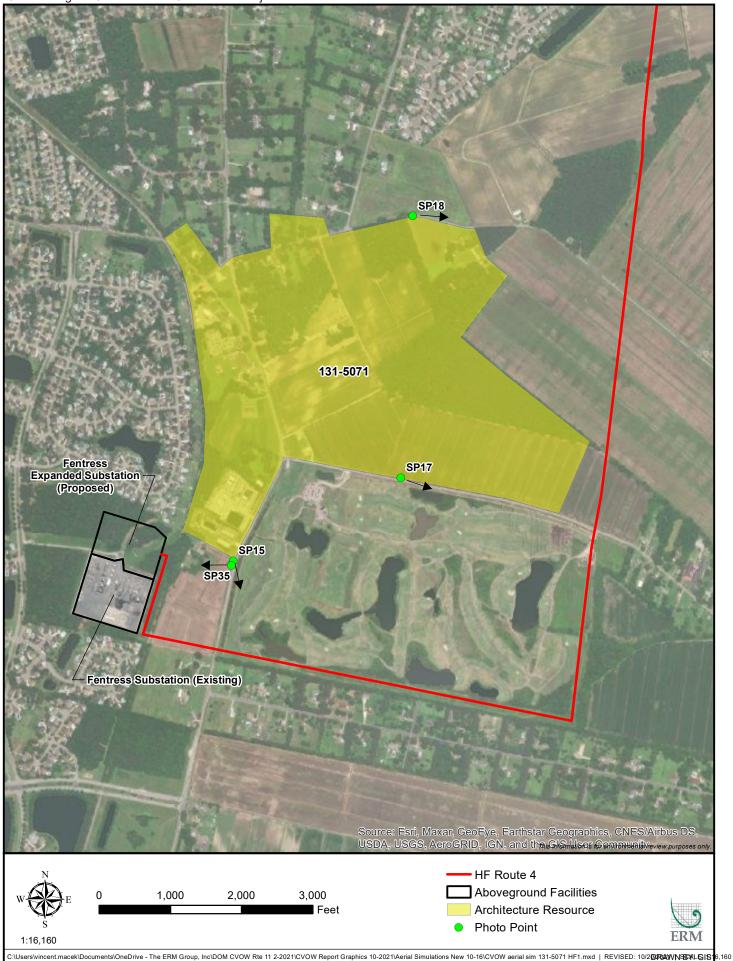



Figure 110: Aerial photograph depicting land use and photo view for 131-5071.



Attachment 6: Photosimulations



Viewpoint Location UTM Zone 18N: 394102E 4061222N
View Direction: 90 degrees
Viewpoint Elevation: 20 feet
Distance to Route: 3962 feet
Horizontal Field of View: 90 degrees

Date of Photography: 6th April 2021 10:53
Camera: Nikon D800
Lens: Nikkor 50mm 1.4
Camera Height: 5 feet

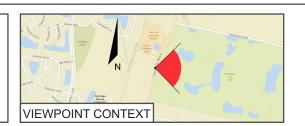



Figure 111: Viewpoint SP15a - HF Route 44

On Centerville Turnpike east of 131-5071



Attachment 6: Photosimulations



Viewpoint Location UTM Zone 18N: 394102E 4061222N
View Direction: 90 degrees
Viewpoint Elevation: 20 feet
Distance to Route 3962 feet
Horizontal Field of View: 90 degrees

Date of Photography: 6th April 2021 10:53
Camera: Nikon D800
Lens: Nikkor 50mm 1.4
Camera Height: 5 feet

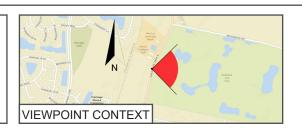



Figure 112: Viewpoint SP15a - HF Route4 4

On Centerville Turnpike east of 131-5071



Attachment 6: Photosimulations



Viewpoint Location UTM Zone 18N: 394102E 4061222N View Direction: 195 degrees Viewpoint Elevation: 20 feet 856 feet 90 degrees Distance to Route:

Horizontal Field of View:

Date of Photography: Camera: Lens: Camera Height:

6th April 2021 10:53 Nikon D800 Nikkor 50mm 1.4 5 feet

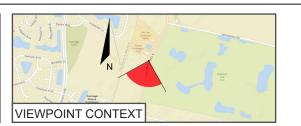



Figure 113: Viewpoint SP15b - HF Route 4

On Centerville Turnpike south of 131-5071



Attachment 6: Photosimulations



Viewpoint Location UTM Zone 18N: 394102E 4061222N View Direction: 195 degrees 195 degrees 20 feet Viewpoint Elevation: 856 feet 90 degrees Distance to Route:

Horizontal Field of View:

6th April 2021 10:53 Nikon D800 Date of Photography: Camera: Lens: Nikkor 50mm 1.4 Camera Height: 5 feet

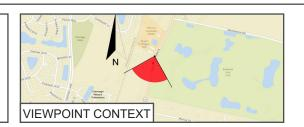



Figure 114: Viewpoint SP15b - HF Route 4 4

On Centerville Turnpike south of 131-5071



Attachment 6: Photosimulations

Existing View



Viewpoint Location UTM Zone 18N: 394378E 4061514N
View Direction: 140 degrees
Viewpoint Elevation: 13 feet

Viewpoint Elevation:13 feetDistance to Route:2255 feetHorizontal Field of View:90 degrees

Date of Photography: 6th April 2021 11:44
Camera: Nikon D800
Lens: Nikkor 50mm 1.4
Camera Height: 5 feet

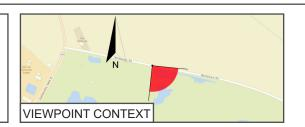



Figure 115: Viewpoint SP17 - HF Route 4 4

On Whittamore Road south of 131-5071



Attachment 6: Photosimulations



Viewpoint Location UTM Zone 18N: 394378E 4061514N View Direction: 140 degrees 140 degrees 13 feet 2255 feet 90 degrees

Viewpoint Elevation:
Distance to route: Horizontal Field of View:

6th April 2021 11:44 Nikon D800 Date of Photography: Camera: Lens: Nikkor 50mm 1.4 5 feet Camera Height:

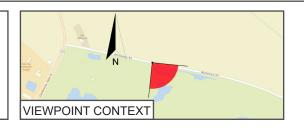


Figure 116: Viewpoint SP17 - HF Route 44

On Whittamore Road south of 131-5071



Attachment 6: Photosimulations



Viewpoint Location UTM Zone 18N: 394749E 4062435N View Direction: 66 degrees Viewpoint Elevation: 23 feet 2409 feet 90 degrees Distance to Route: Horizontal Field of View:

6th April 2021 14:08 Nikon D800 Date of Photography: Camera: Lens: Nikkor 50mm 1.4 Camera Height: 5 feet

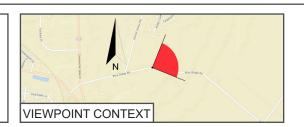


Figure 117: Viewpoint SP18 - HF Route 4 4

On Blue Ridge Road east of 131-5071



Attachment 6: Photosimulations



Viewpoint Location UTM Zone 18N: 394749E 4062435N View Direction: 66 degrees Viewpoint Elevation: 23 feet 2409 feet 90 degrees Distance to route:

Horizontal Field of View:

6th April 2021 14:08 Nikon D800 Date of Photography: Camera: Lens: Nikkor 50mm 1.4 5 feet Camera Height:

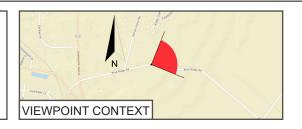


Figure 118: Viewpoint SP18 - HF Route 44

On Blue Ridge Road east of 131-5071



Attachment 6: Photosimulations



Viewpoint Location UTM Zone 18N: 394107E 4061242N
View Direction: 266 degrees
Viewpoint Elevation: 19 feet
Distance to Route: 685 feet
Horizontal Field of View: 90 degrees

Date of Photography: Camera: Lens: Camera Height: 27th August 2021 2:30pm Nikon D800 Nikkor 50mm 1.4 5 feet

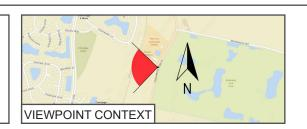


Figure 119: Viewpoint SP35 - HF Route 44

On Centerville Turnpike south of 131-5071



Attachment 6: Photosimulations



Viewpoint Location UTM Zone 18N: 394107E 4061242N
View Direction: 266 degrees
Viewpoint Elevation: 19 feet
Distance to Route: 685 feet
Horizontal Field of View: 90 degrees

Date of Photography: 27th August 2021 2:30pm
Camera: Nikon D800
Lens: Nikkor 50mm 1.4
Camera Height: 5 feet

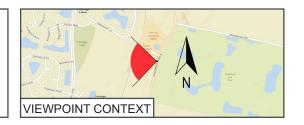



Figure 120: Viewpoint SP35 - HF Route 4

On Centerville Turnpike south of 131-5071



Figure 121: Aerial photograph depicting land use and photo view for 131-5333.



Attachment 6: Photosimulations



Viewpoint Location UTM Zone 18N: 401735E 4064096N
View Direction: 336 degrees
Viewpoint Elevation: 10 feet
Distance to Route: 2915 feet
Horizontal Field of View: 90 degrees

Date of Photography: 6th April 2021 13:42
Camera: Nikon D800
Lens: Nikkor 50mm 1.4
Camera Height: 5 feet

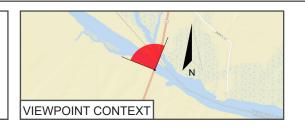



Figure 122: Viewpoint SP19 - HF Route 4 On Mt. Pleasant Road/North Landing Road bridge- 131-0044 and 131-5333

Pre-Application Analysis Coastal Virginia Offshore Wind Coastal Virginia Offshore Wind



Attachment 6: Photosimulations



Viewpoint Location UTM Zone 18N: 401735E 4064096N
View Direction: 336 degrees
Viewpoint Elevation: 10 feet
Distance to Route: 2915 feet
Horizontal Field of View: 90 degrees

Date of Photography: 6th April 2021 13:42
Camera: Nikon D800
Lens: Nikkor 50mm 1.4
Camera Height: 5 feet

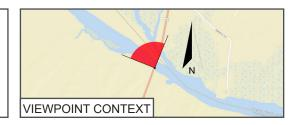


Figure 123:
Viewpoint SP19 - HF Route 4
On Mt. Pleasant Road/North Landing
Road bridge- 131-0044 and 131-5333



Attachment 6: Photosimulations



Viewpoint Location UTM Zone 48N/7.32E 4064084N
View Direction: 92 degrees
Viewpoint Elevation: 10 feet
Distance to Route: 580 feet
Horizontal Field of View: 90 degrees

Date of Photography: 5th April 2021 14:10
Camera: Nikon D800
Lens: Nikkor 50mm 1.4
Camera Height: 5 feet

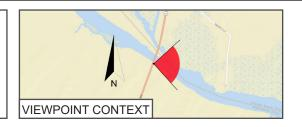


Figure 124:
Viewpoint SP31 - HF Route 4
On south side of canal by bridge
131-0044 and 131-5333



Photomontage showing proposed route

Attachment 6: Photosimulations



Viewpoint Location UTM Zone 48N/32E 4064084N
View Direction: 92 degrees
Viewpoint Elevation: 10 feet
Distance to Route: 580 feet
Horizontal Field of View: 90 degrees

Date of Photography: 5th April 2021 14:10
Camera: Nikon D800
Lens: Nikkor 50mm 1.4
Camera Height: 5 feet

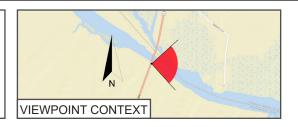


Figure 125:
Viewpoint SP31 - HF Route 4
On south side of canal by bridge
131-0044 and 131-5333

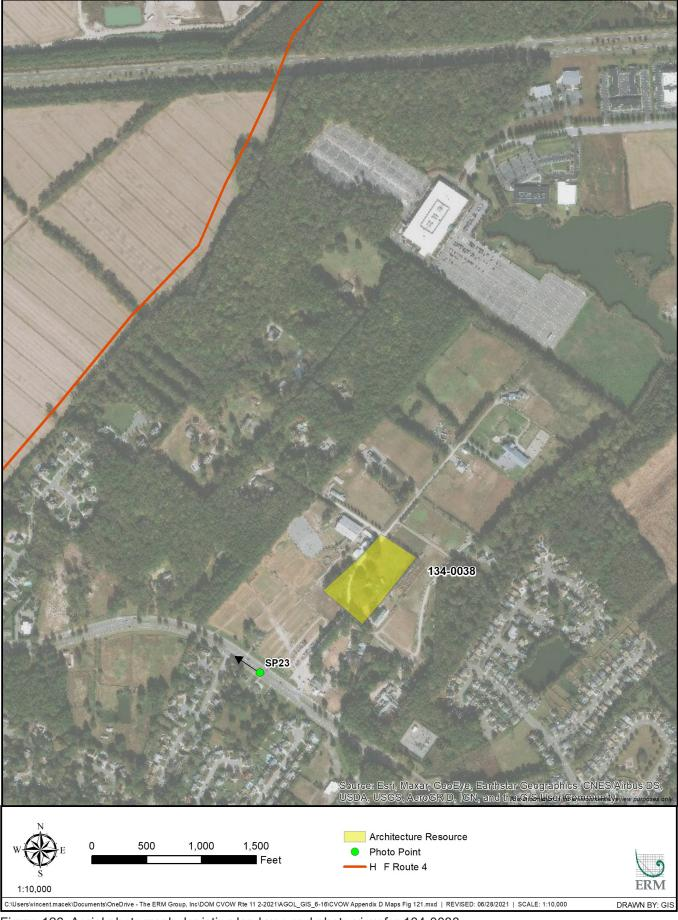



Figure 126: Aerial photograph depicting land use and photo view for 134-0038.



Attachment 6: Photosimulations



Viewpoint Location UTM Zone 18N: 408678E 4070209N View Direction: 242 degrees Viewpoint Elevation: 16 feet 3490 feet 90 degrees Distance to Route:

Horizontal Field of View:

2nd April 2021 10:03 Nikon D800 Date of Photography: Camera: Nikkor 50mm 1.4 Lens: Camera Height: 5 feet

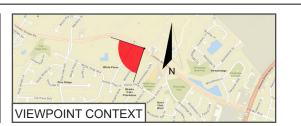



Figure 127: Viewpoint SP23a - HF Route 44

On London Bridge Road southwest of 134-0038



Attachment 6: Photosimulations

Transmission Line-over-Photo Image - No elements of the proposed route will be visible from this location due to foreground screening




Viewpoint Location UTM Zone 18N: 408678E 4070209N View Direction: 242 degrees
Viewpoint Elevation: 16 feet
Distance to Route: 3490 feet
Horizontal Field of View: 90 degrees

Date of Photography: 2nd April 2021 10:03
Camera: Nikon D800
Lens: Nikkor 50mm 1.4
Camera Height: 5 feet



Figure 128: Viewpoint SP23a - HF Route 4 4

On London Bridge Road southwest of 134-0038



Attachment 6: Photosimulations



Viewpoint Location UTM Zone 18N: 408678E 4070209N View Direction: 317 degrees Viewpoint Elevation: 16 feet

Viewpoint Elevation:16 feetDistance to Route:3490 feetHorizontal Field of View:90 degrees

Date of Photography: 2nd April 2021 10:03
Camera: Nikon D800
Lens: Nikkor 50mm 1.4
Camera Height: 5 feet

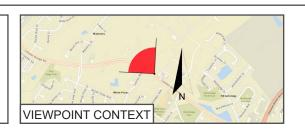



Figure 129: Viewpoint SP23b - HF Route 44

On London Bridge Road southwest of 134-0038



Attachment 6: Photosimulations

Transmission Line-over-Photo Image - No elements of the proposed route will be visible from this location due to foreground screening

Horizontal Field of View:



Viewpoint Location UTM Zone 18N: 408678E 4070209N 317 degrees 16 feet View Direction: Viewpoint Elevation: 3490 feet 90 degrees Distance to Route:

Date of Photography: 2nd April 2021 10:03 Nikon D800 Camera: Lens: Nikkor 50mm 1.4 5 feet Camera Height:

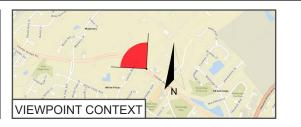


Figure 130: Viewpoint SP23b - HF Route 44

On London Bridge Road southwest of 134-0038



Figure 131: Aerial photograph depicting land use and photo view for 134-0072.



Attachment 6: Photosimulations



Viewpoint Location UTM Zone 18N: 405960E 4069349N View Direction: 5 degrees

View Direction:5 degreesViewpoint Elevation:16 feetDistance to Route:1587 feetHorizontal Field of View:90 degrees

Date of Photography: 2nd April 2021 11:17am
Camera: Nikon D800
Lens: Nikkor 50mm 1.4
Camera Height: 5 feet

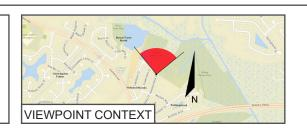


Figure 132: Viewpoint SP24 - HF Route 4

On Hammer Stone Court north of 134-0072



Attachment 6: Photosimulations

Transmission Line-over-Photo Image - No elements of the proposed route will be visible from this location due to foreground screening



Viewpoint Location UTM Zone 18N: 405960E 4069349N View Direction:

5 degrees 16 feet 1587 feet 90 degrees Viewpoint Elevation: Distance to Route: Horizontal Field of View:

Date of Photography: Camera: Lens: Camera Height:

2nd April 2021 11:17am Nikon D800 Nikkor 50mm 1.4 5 feet

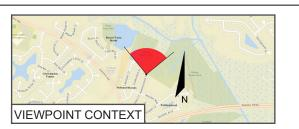


Figure 133: Viewpoint SP24 - HF Route 4 4

On Hammer Stone Court north of 134-0072

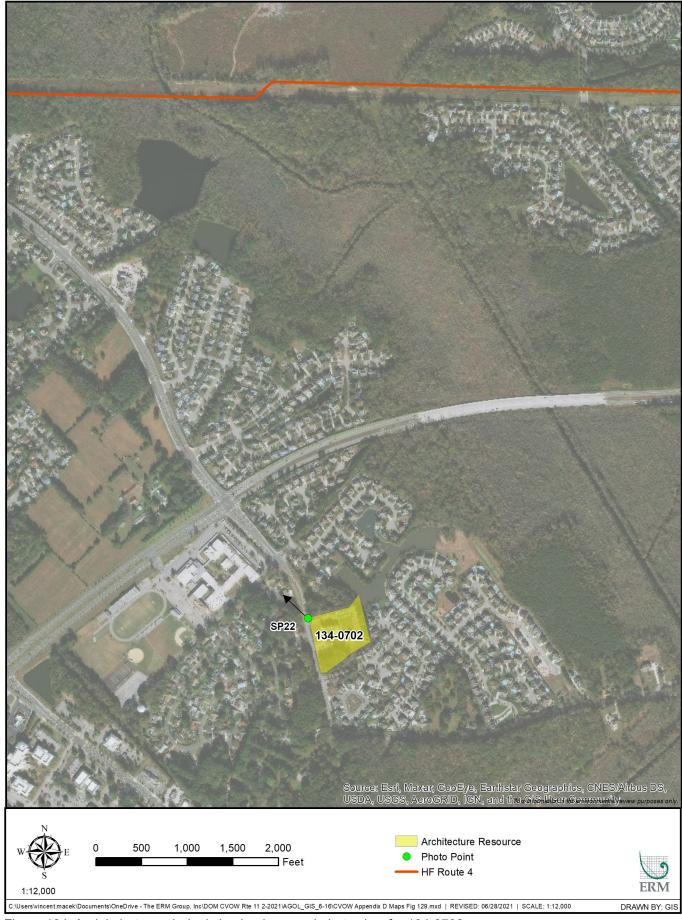



Figure 134: Aerial photograph depicting land use and photo view for 134-0702.



Attachment 6: Photosimulations



Viewpoint Location UTM Zone 18N: 406130E 4068784N View Direction: 317 degrees Viewpoint Elevation: 13 feet 4690 feet 90 degrees Distance to Route:

Horizontal Field of View:


Date of Photography: Camera: Lens: Camera Height:

2nd April 2021 2:16pm Nikon D800 Nikkor 50mm 1.4 5 feet



Figure 135: Viewpoint SP22 - HF Route 4

On Holland Road west of 134-0702



Attachment 6: Photosimulations

Transmission Line-over-Photo Image - No elements of the proposed Route will be visible from this location due to foreground screening



Viewpoint Location UTM Zone 18N: 406130E 4068784N View Direction: 317 degrees
Viewpoint Elevation: 13 feet
Distance to Route: Horizontal Field of View: 90 degrees

Date of Photography: 2nd April 2021 2:16pm
Camera: Nikon D800
Lens: Nikkor 50mm 1.4
Camera Height: 5 feet

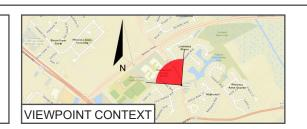


Figure 136: Viewpoint SP22 - HF Route 4

On Holland Road west of 134-0702





Figure 137: Aerial photograph depicting land use and photo view for 131-0044.



Attachment 6: Photosimulations



Viewpoint Location UTM Zone **48N**/32E 4064084N View Direction: 92°

View Direction:92°Viewpoint Elevation:10 feetDistance to Route:580 feetHorizontal Field of View:90 degrees

Date of Photography: 5th April 2021 14:10
Camera: Nikon D800
Lens: Nikkor 50mm 1.4
Camera Height: 5 feet





Figure 138:
Viewpoint SP31 - HF Route 5
On south side of canal by bridge
131-0044 and 131-5333



Photomontage showing proposed route - HF Route 5

Attachment 6: Photosimulations



Viewpoint Location UTM Zone **46N**732E 4064084N View Direction: 92°

View Direction:92°Viewpoint Elevation:10 feetDistance to Route:580 feetHorizontal Field of View:90 degrees

Date of Photography: 5th April 2021 14:10
Camera: Nikon D800
Lens: Nikkor 50mm 1.4
Camera Height: 5 feet

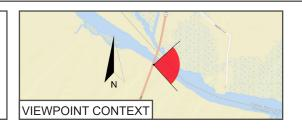



Figure 139: Viewpoint SP31 - HF Route 5 On south side of canal by bridge 131-0044 and 131-5333



Attachment 6: Photosimulations

Existing View



Viewpoint Location UTM Zone 18N: 401780E 4064213N View Direction: 120° Viewpoint Elevation: 7 feet 915 feet 90 degrees Distance to Route: Horizontal Field of View:

5th April 2021 14:10 Nikon D800 Date of Photography: Camera: Lens: Nikkor 50mm 1.4 5 feet Camera Height:

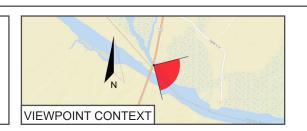



Figure 140: Viewpoint SP32 - HF Route 5

On canal 131-0044 and 131-5333



Attachment 6: Photosimulations

Photomontage showing proposed route - HF Route 5



Viewpoint Location UTM Zone 18N: 401780E 4064213N

View Direction:120°Viewpoint Elevation:7 feetDistance to Route:915 feetHorizontal Field of View:90 degrees

Date of Photography: 5th April 2021 14:10
Camera: Nikon D800
Lens: Nikkor 50mm 1.4
Camera Height: 5 feet

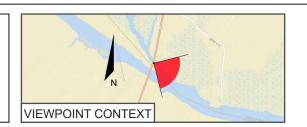



Figure 141: Viewpoint SP32 - HF Route 5

On canal 131-0044 and 131-5333



Figure 142: Aerial photograph depicting land use and photo view for 131-5071.



Attachment 6: Photosimulations



Viewpoint Location UTM Zone 18N: 394102E 4061222N View Direction: 195°

View Direction:195°Viewpoint Elevation:20 feetDistance to Route:856 feetHorizontal Field of View:90 degrees

Date of Photography: 6th April 2021 10:53
Camera: Nikon D800
Lens: Nikkor 50mm 1.4
Camera Height: 5 feet

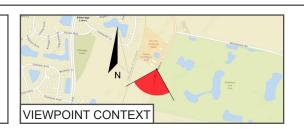



Figure 143: Viewpoint SP15 - HF Route 5

On Centerville Turnpike south of 131-5071



Attachment 6: Photosimulations

Photomontage showing proposed route - HF Route 5



Viewpoint Location UTM Zone 18N: 394102E 4061222N View Direction: 195°

View Direction:195°Viewpoint Elevation:20 feetDistance to Route:856 feetHorizontal Field of View:90 degrees

Date of Photography: Camera: Lens: Camera Height:

: 6th April 2021 10:53 Nikon D800 Nikkor 50mm 1.4 5 feet

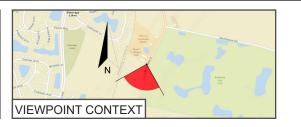



Figure 144: Viewpoint SP15 - HF Route 5

On Centerville Turnpike south of 131-5071



Attachment 6: Photosimulations



Viewpoint Location UTM Zone 18N: 394378E 4061514N View Direction: 140° Viewpoint Elevation: 13 feet 2255 feet 90 degrees Distance to Route: Horizontal Field of View:

6th April 2021 11:44 Nikon D800 Date of Photography: Camera: Lens: Nikkor 50mm 1.4 Camera Height: 5 feet

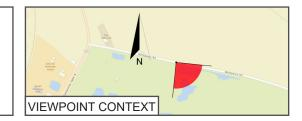



Figure 145: Viewpoint SP17 - HF Route 5

On Whittamore Road south of 131-5071



Photomontage showing proposed route - HF Route 5



Viewpoint Location UTM Zone 18N: 394378E 4061514N View Direction: 140°

View Direction:140°Viewpoint Elevation:13 feetDistance to Route:2255 feetHorizontal Field of View:90 degrees

Date of Photography: 6th April 2021 11:44
Camera: Nikon D800
Lens: Nikkor 50mm 1.4
Camera Height: 5 feet

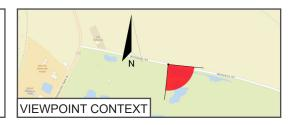


Figure 146: Viewpoint SP17 - HF Route 5

On Whittamore Road south of 131-5071



Attachment 6: Photosimulations



Viewpoint Location UTM Zone 18N: 394107E 4061242N
View Direction: 266 degrees
Viewpoint Elevation: 19 feet
Distance to Route: 685 feet
Horizontal Field of View: 90 degrees

Date of Photography: Camera: Lens: Camera Height: 27th August 2021 2:30pm Nikon D800 Nikkor 50mm 1.4 5 feet

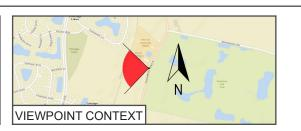


Figure 147: Viewpoint SP35 - HF Route 5

On Centerville Turnpike south of 131-5071



Attachment 6: Photosimulations

Photomontage showing proposed route - HF Route 5



Viewpoint Location UTM Zone 18N: 394107E 4061242N
View Direction: 266 degrees
Viewpoint Elevation: 19 feet
Distance to Route: 685 feet
Horizontal Field of View: 90 degrees

Date of Photography: Camera: Lens: Camera Height: 27th August 2021 2:30pm Nikon D800 Nikkor 50mm 1.4 5 feet

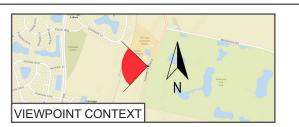


Figure 148: Viewpoint SP35 - HF Route 5

On Centerville Turnpike south of 131-5071

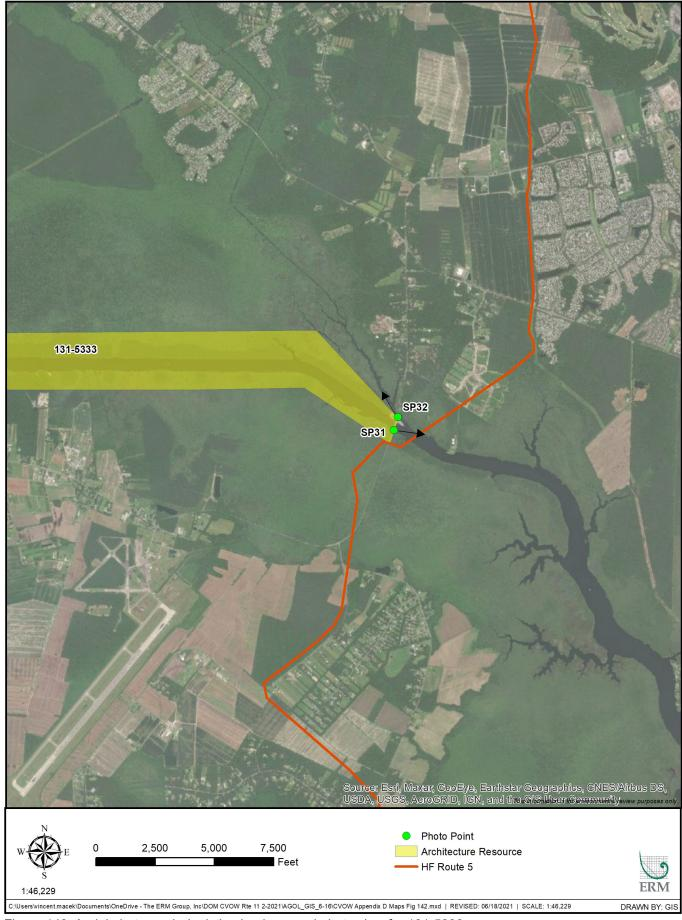


Figure 149: Aerial photograph depicting land use and photo view for 131-5333.



Attachment 6: Photosimulations



Viewpoint Location UTM Zone **46**N/732E 4064084N View Direction: 92° Viewpoint Elevation: 10 feet 580 feet 90 degrees Distance to Route: Horizontal Field of View:

5th April 2021 14:10 Nikon D800 Date of Photography: Camera: Lens: Nikkor 50mm 1.4 5 feet Camera Height:





Figure 150: Viewpoint SP31 - HF Route 5 On south side of canal by bridge 131-0044 and 131-5333



Photomontage showing proposed route - HF Route 5

Attachment 6: Photosimulations



Viewpoint Location UTM Zone 48N/732E 4064084N

View Direction: 92°
Viewpoint Elevation: 10 feet
Distance to Route: 580 feet
Horizontal Field of View: 90 degrees

Date of Photography: 5th April 2021 14:10
Camera: Nikon D800
Lens: Nikkor 50mm 1.4
Camera Height: 5 feet





Figure 151:
Viewpoint SP31 - HF Route 5
On south side of canal by bridge
131-0044 and 131-5333



Attachment 6: Photosimulations

Existing View



Viewpoint Location UTM Zone 18N: 401780E 4064213N View Direction: 120° Viewpoint Elevation: 7 feet 915 feet 90 degrees Distance to Route: Horizontal Field of View:

5th April 2021 14:10 Nikon D800 Date of Photography: Camera: Lens: Nikkor 50mm 1.4 5 feet Camera Height:

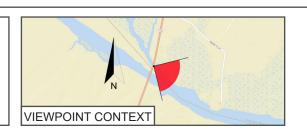



Figure 152: Viewpoint SP32 - HF Route 5

On canal 131-0044 and 131-5333



Attachment 6: Photosimulations

Photomontage showing proposed route - HF Route 5



Viewpoint Location UTM Zone 18N: 401780E 4064213N

View Direction:120°Viewpoint Elevation:7 feetDistance to Route:915 feetHorizontal Field of View:90 degrees

Date of Photography: 5th April 2021 14:10
Camera: Nikon D800
Lens: Nikkor 50mm 1.4
Camera Height: 5 feet

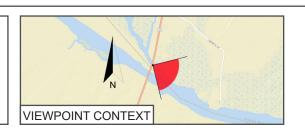


Figure 153: Viewpoint SP32 - HF Route 5

On canal 131-0044 and 131-5333

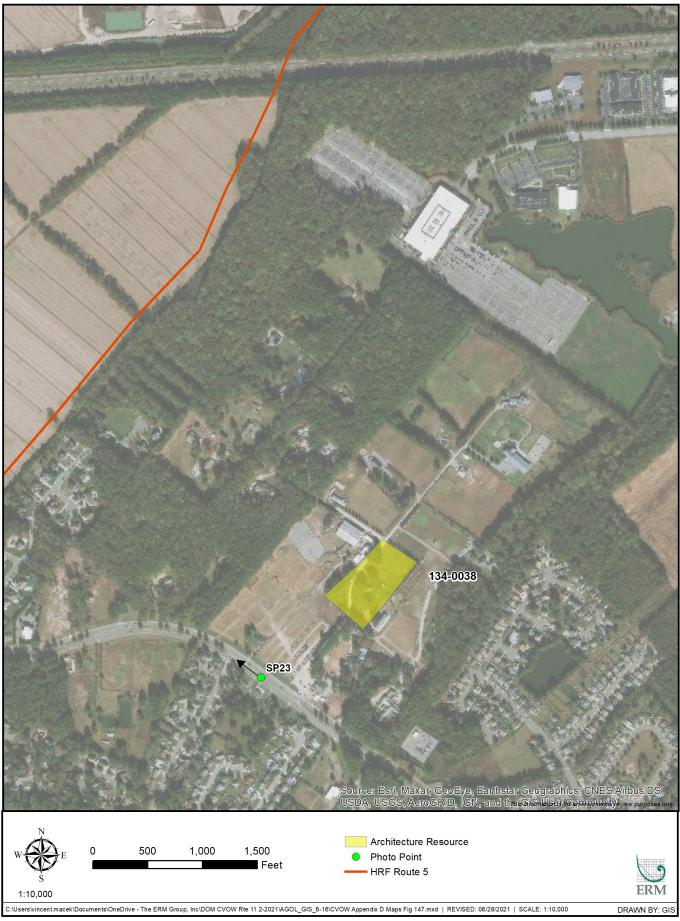



Figure 154: Aerial photograph depicting land use and photo view for 134-0038.



Attachment 6: Photosimulations



Viewpoint Location UTM Zone 18N: 408678E 4070209N View Direction: 242° Viewpoint Elevation: 16 feet 3490 feet 90 degrees Distance to Route: Horizontal Field of View:

2nd April 2021 10:03 Nikon D800 Date of Photography: Camera: Nikkor 50mm 1.4 Lens: Camera Height: 5 feet

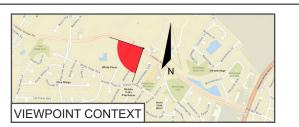


Figure 155: Viewpoint SP23a - HF Route 5

On London Bridge Road southwest of 134-0038



Attachment 6: Photosimulations

Transmission Line over Photo Image - No elements of the proposed route will be visible from this location due to foreground screening



Viewpoint Location UTM Zone 18N: 408678E 4070209N

View Direction: 242° Viewpoint Elevation: 16 feet 3490 feet 90 degrees Distance to Route: Horizontal Field of View:

Date of Photography: 2nd April 2021 10:03 Nikon D800 Camera: Lens: Nikkor 50mm 1.4 5 feet Camera Height:

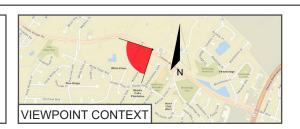



Figure 156: Viewpoint SP23a - HF Route 5

On London Bridge Road southwest of 134-0038



Attachment 6: Photosimulations



Viewpoint Location UTM Zone 18N: 408678E 4070209N View Direction: 317°

View Direction:317°Viewpoint Elevation:16 feetDistance to Route:3490 feetHorizontal Field of View:90 degrees

Date of Photography: 2r Camera: Ni Lens: Ni Camera Height: 5 f

hy: 2nd April 2021 10:03 Nikon D800 Nikkor 50mm 1.4 5 feet

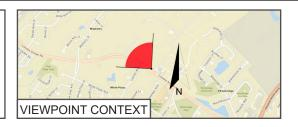



Figure 157: Viewpoint SP23b - HF Route 5

On London Bridge Road southwest of 134-0038



Attachment 6: Photosimulations

Transmission Line over Photo Image - No elements of the proposed route will be visible from this location due to foreground screening



Viewpoint Location UTM Zone 18N: 408678E 4070209N

View Direction:317°Viewpoint Elevation:16 feetDistance to Route:3490 feetHorizontal Field of View:90 degrees

Date of Photography: 2nd April 2021 10:03
Camera: Nikon D800
Lens: Nikkor 50mm 1.4
Camera Height: 5 feet

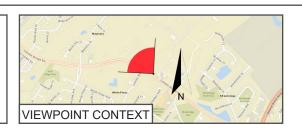


Figure 158: Viewpoint SP23b - HF Route 5

On London Bridge Road southwest of 134-0038



Figure 159: Aerial photograph depicting land use and photo view for 134-0072.



Attachment 6: Photosimulations



Viewpoint Location UTM Zone 18N: 405960E 4069349N View Direction: 317° Viewpoint Elevation: 16 feet 2530 feet 90 degrees Distance to Route: Horizontal Field of View:

2nd April 2021 11:17 Nikon D800 Nikkor 50mm 1.4 Date of Photography: Camera: Lens: Camera Height: 5 feet



Figure 160: Viewpoint SP24 - HF Route 5

On Hammer Stone Court north of 134-0072



Attachment 6: Photosimulations

Transmission Line over Photo Image - No elements of the proposed route will be visible from this location due to foreground screening



Viewpoint Location UTM Zone 18N: 405960E 4069349N

View Direction: 317° 16 feet 2530 feet 90 degrees Viewpoint Elevation: Distance to Route: Horizontal Field of View:

2nd April 2021 11:17 Nikon D800 Date of Photography: Camera: Lens: Camera Height:

Nikkor 50mm 1.4

5 feet



Figure 161: Viewpoint SP24 - HF Route 5

On Hammer Stone Court north of 134-0072

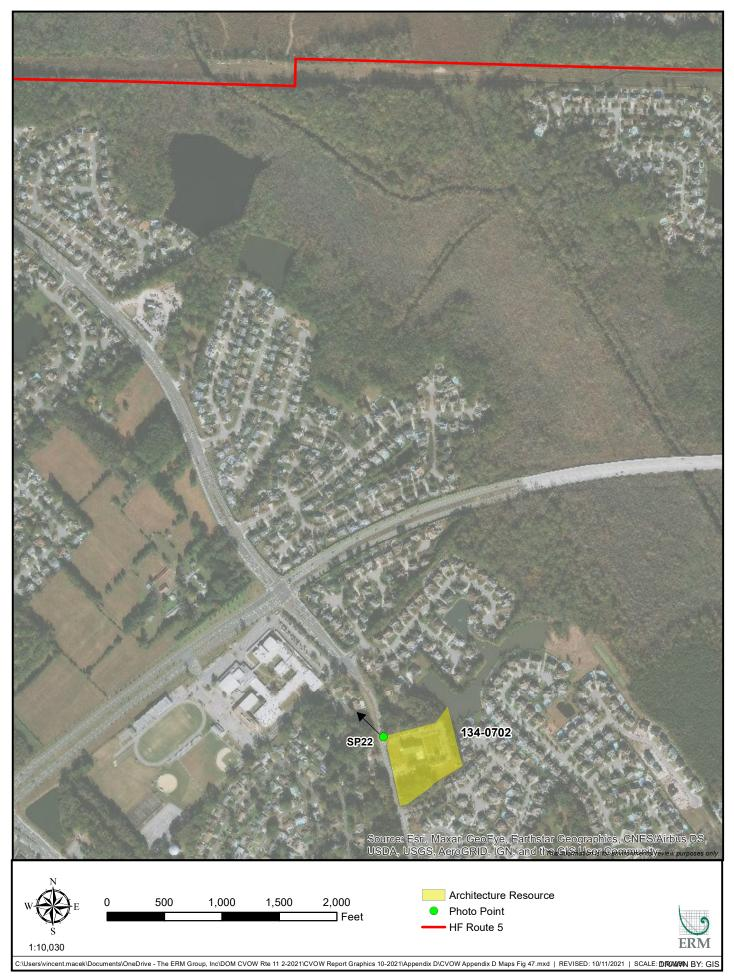



Figure 162: Aerial photograph depicting land use and photo view for 134-0702.



Attachment 6: Photosimulations



Viewpoint Location UTM Zone 18N: 406130E 4068784N View Direction: 317° Viewpoint Elevation: 13 feet 4690 feet 90 degrees Distance to Route: Horizontal Field of View:


Date of Photography: Camera: Lens: Camera Height:

2nd April 2021 2:16pm Nikon D800 Nikkor 50mm 1.4 5 feet



Figure 163: Viewpoint SP22 - HF Route 5

On Holland Road west of 134-0702



Attachment 6: Photosimulations

Transmission Line over Photo Image - No elements of the proposed route will be visible from this location due to foreground screening



View Direction: 317°

View Direction:317°Viewpoint Elevation:13 feetDistance to Route:4690 feetHorizontal Field of View:90 degrees

Date of Photography: 2nd April 2021 2:16pm
Camera: Nikon D800
Lens: Nikkor 50mm 1.4
Camera Height: 5 feet



Figure 164: Viewpoint SP22 - HF Route 5

On Holland Road west of 134-0702





Figure 165: Aerial photograph depicting land use and photo view for 131-0044.



Attachment 6: Photosimulations



Viewpoint Location UTM Zone 18N: 401735E 4064096N View Direction: 336 degrees Viewpoint Elevation: 10 feet Distance to Route:

Horizontal Field of View:

2915 feet 90 degrees

6th April 2021 13:42 Nikon D800 Date of Photography: Camera: Lens: Nikkor 50mm 1.4 Camera Height: 5 feet

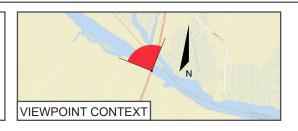



Figure 166: Viewpoint SP19 - HF Hybrid Route On Mt. Pleasant Road/North Landing Road bridge- 131-0044 and 131-5333



Attachment 6: Photosimulations

Photomontage showing proposed route - HF Hybrid Route



Viewpoint Location UTM Zone 18N: 401735E 4064096N
View Direction: 336 degrees
Viewpoint Elevation: 10 feet
Distance to Route: 2915 feet
Horizontal Field of View: 90 degrees

Date of Photography: 6th April 2021 13:42
Camera: Nikon D800
Lens: Nikkor 50mm 1.4
Camera Height: 5 feet

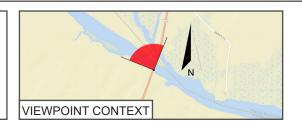


Figure 167: Viewpoint SP19 - HF Hybrid Route On Mt. Pleasant Road/North Landing Road bridge- 131-0044 and 131-5333

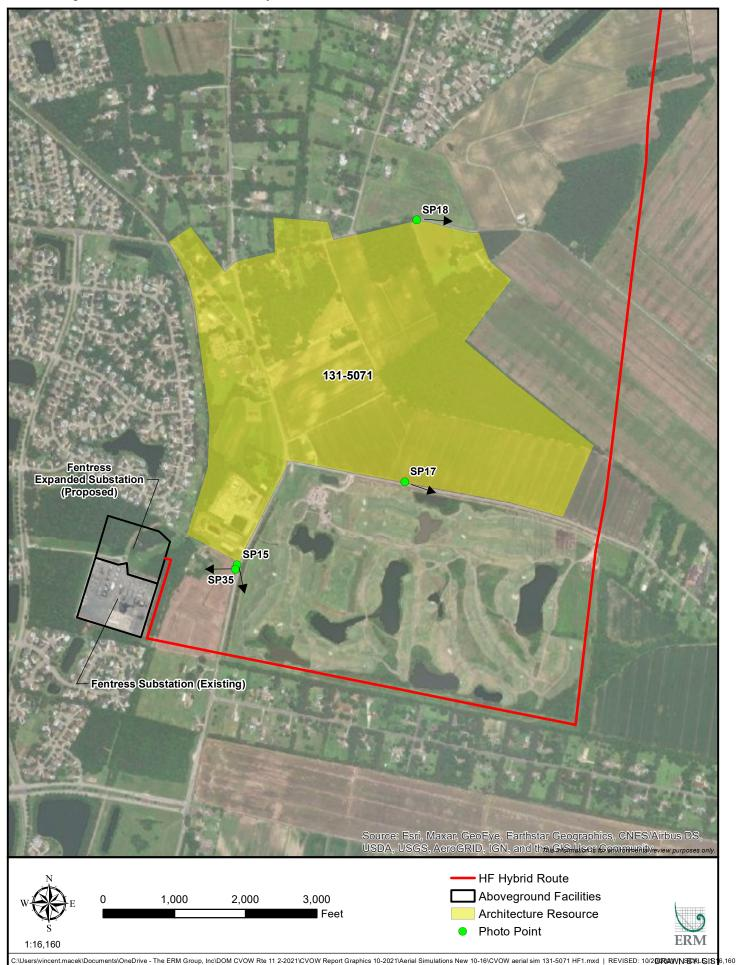



Figure 168: Aerial photograph depicting land use and photo view for 131-5071.



Attachment 6: Photosimulations



Viewpoint Location UTM Zone 18N: 394102E 4061222N
View Direction: 90 degrees
Viewpoint Elevation: 20 feet
Distance to Route: 3962 feet
Horizontal Field of View: 90 degrees

Date of Photography: 6th April 2021 10:53
Camera: Nikon D800
Lens: Nikkor 50mm 1.4
Camera Height: 5 feet

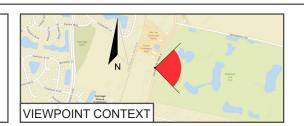



Figure 169: Viewpoint SP15a - HF Hybrid Route

On Centerville Turnpike east of 131-5071



Attachment 6: Photosimulations

Photomontage showing proposed route - HF Hybrid Route



Viewpoint Location UTM Zone 18N: 394102E 4061222N
View Direction: 90 degrees
Viewpoint Elevation: 20 feet
Distance to Route: 3962 feet
Horizontal Field of View: 90 degrees

6th April 2021 10:53 Nikon D800 Date of Photography: Camera: Lens: Nikkor 50mm 1.4 5 feet Camera Height:

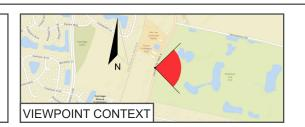



Figure 170: Viewpoint SP15a - HF Hybrid Route

On Centerville Turnpike east of 131-5071



Attachment 6: Photosimulations



Viewpoint Location UTM Zone 18N: 394102E 4061222N View Direction: 195 degrees Viewpoint Elevation: 20 feet 856 feet 90 degrees Distance to Route:

Horizontal Field of View:

6th April 2021 10:53 Nikon D800 Date of Photography: Camera: Lens: Nikkor 50mm 1.4 Camera Height: 5 feet

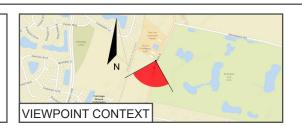



Figure 171: Viewpoint SP15b - HF Hybrid Route

On Centerville Turnpike south of 131-5071



Attachment 6: Photosimulations

Photomontage showing proposed route - HF Hybrid Route



Viewpoint Location UTM Zone 18N: 394102E 4061222N View Direction: 195 degrees Viewpoint Elevation: 20 feet 856 feet 90 degrees Distance to Route:

Horizontal Field of View:

Date of Photography: Camera: Lens: Camera Height:

6th April 2021 10:53 Nikon D800 Nikkor 50mm 1.4 5 feet

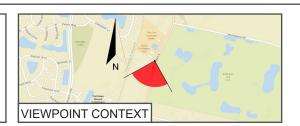



Figure 172: Viewpoint SP15b - HF Hybrid Route

On Centerville Turnpike south of 131-5071



Attachment 6: Photosimulations



Viewpoint Location UTM Zone 18N: 394378E 4061514N
View Direction: 140 degrees
Viewpoint Elevation: 13 feet

Viewpoint Elevation: 13 feet
Distance to Route: 2255 feet
Horizontal Field of View: 90 degrees

Date of Photography: 6th April 2021 11:44
Camera: Nikon D800
Lens: Nikkor 50mm 1.4
Camera Height: 5 feet

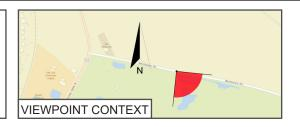



Figure 173: Viewpoint SP17 - HF Hybrid Route

On Whittamore Road south of 131-5071



Attachment 6: Photosimulations



Viewpoint Location UTM Zone 18N: 394378E 4061514N
View Direction: 140 degrees
Viewpoint Elevation: 13 feet
Distance to Route: 2255 feet
Horizontal Field of View: 90 degrees

Date of Photography: 6th April 2021 11:44
Camera: Nikon D800
Lens: Nikkor 50mm 1.4
Camera Height: 5 feet

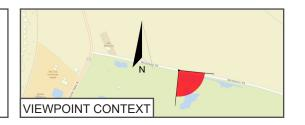


Figure 174: Viewpoint SP17 - HF Hybrid Route

On Whittamore Road south of 131-5071



Attachment 6: Photosimulations



Viewpoint Location UTM Zone 18N: 394749E 4062435N View Direction: 66 degrees Viewpoint Elevation: 23 feet 2409 feet 90 degrees Distance to Route: Horizontal Field of View:

6th April 2021 14:08 Nikon D800 Date of Photography: Camera: Lens: Nikkor 50mm 1.4 Camera Height: 5 feet

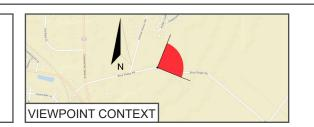


Figure 175: Viewpoint SP18 - HF Hybrid Route

On Blue Ridge Road east of 131-5071



Attachment 6: Photosimulations



Viewpoint Location UTM Zone 18N: 394749E 4062435N View Direction: 66 degrees Viewpoint Elevation: 23 feet 2409 feet 90 degrees Distance to Route:

Horizontal Field of View:

6th April 2021 14:08 Nikon D800 Date of Photography: Camera: Lens: Nikkor 50mm 1.4 5 feet Camera Height:




Figure 176: Viewpoint SP18 - HF Hybrid Route

On Blue Ridge Road east of 131-5071



Attachment 6: Photosimulations



Viewpoint Location UTM Zone 18N: 394107E 4061242N
View Direction: 266 degrees
Viewpoint Elevation: 19 feet
Distance to Route: 685 feet
Horizontal Field of View: 90 degrees

Date of Photography: Camera: Lens: Camera Height: 27th August 2021 2:30pm Nikon D800 Nikkor 50mm 1.4 5 feet

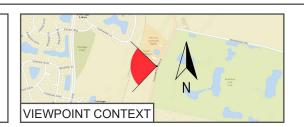


Figure 177: Viewpoint SP35 - HF Hybrid Route

On Centerville Turnpike south of 131-5071



Attachment 6: Photosimulations



Viewpoint Location UTM Zone 18N: 394107E 4061242N
View Direction: 266 degrees
Viewpoint Elevation: 19 feet
Distance to Route: 685 feet
Horizontal Field of View: 90 degrees

Date of Photography: 27th August 2021 2:30pm
Camera: Nikon D800
Lens: Nikkor 50mm 1.4
Camera Height: 5 feet

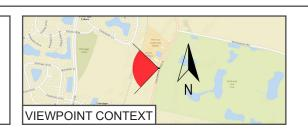


Figure 178: Viewpoint SP35 - HF Hybrid Route

On Centerville Turnpike south of 131-5071



Figure 179: Aerial photograph depicting land use and photo view for 131-5333.



Attachment 6: Photosimulations



Viewpoint Location UTM Zone 18N: 401735E 4064096N View Direction: 336 degrees Viewpoint Elevation: 10 feet Distance to Route:

2915 feet 90 degrees Horizontal Field of View:

6th April 2021 13:42 Nikon D800 Date of Photography: Camera: Lens: Nikkor 50mm 1.4 Camera Height: 5 feet

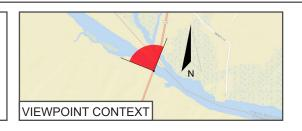



Figure 180: Viewpoint SP19 - HF Hybrid Route On Mt. Pleasant Road/North Landing Road bridge- 131-0044 and 131-5333



Attachment 6: Photosimulations



Viewpoint Location UTM Zone 18N: 401735E 4064096N
View Direction: 336 degrees
Viewpoint Elevation: 10 feet
Distance to Route: 2915 feet
Horizontal Field of View: 90 degrees

Date of Photography: 6th April 2021 13:42
Camera: Nikon D800
Lens: Nikkor 50mm 1.4
Camera Height: 5 feet

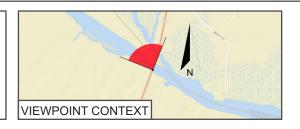


Figure 181: Viewpoint SP19 - HF Hybrid Route On Mt. Pleasant Road/North Landing Road bridge- 131-0044 and 131-5333



Figure 182: Aerial photograph depicting land use and photo view for 134-0038.



Attachment 6: Photosimulations



Viewpoint Location UTM Zone 18N: 408678E 4070209N View Direction: 242 degrees Viewpoint Elevation: 16 feet

Viewpoint Elevation:16 feetDistance to Route:3490 feetHorizontal Field of View:90 degrees

Date of Photography: 2nd April 2021 10:03
Camera: Nikon D800
Lens: Nikkor 50mm 1.4
Camera Height: 5 feet

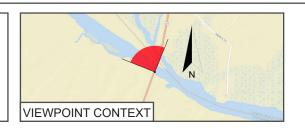



Figure 183: Viewpoint SP23a - HF Hybrid Route

On London Bridge Road southwest of 134-0038



Attachment 6: Photosimulations



Viewpoint Location UTM Zone 18N: 408678E 4070209N
View Direction: 242 degrees
Viewpoint Elevation: 16 feet
Distance to Route: 3490 feet
Horizontal Field of View: 90 degrees

Date of Photography: 2nd April 2021 10:03
Camera: Nikon D800
Lens: Nikkor 50mm 1.4
Camera Height: 5 feet





Figure 184: Viewpoint SP23a - HF Hybrid Route

On London Bridge Road southwest of 134-0038



Attachment 6: Photosimulations

Existing View



Viewpoint Location:408678E 4070209NView Direction:317 degreesViewpoint Elevation:16 feetDistance to Route:3490 feetHorizontal Field of View:90 degrees

Date of Photography: 2nd April 2021 10:03
Camera: Nikon D800
Lens: Nikkor 50mm 1.4
Camera Height: 5 feet

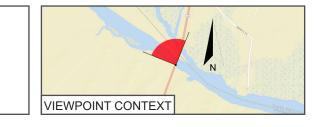



Figure 185:
Viewpoint SP23b - HF Hybrid Route
On sidewalk next to London Bridge Road
(Looking Northwest) - 134-0038



Attachment 6: Photosimulations

Yellow line shows approximate position of proposed underground cable route (a dashed line means its location is behind foreground features)



Viewpoint Location UTM Zone 18N: 408678E 4070209N

View Direction:317°Viewpoint Elevation:16 feetDistance to Route:3490 feetHorizontal Field of View:90 degrees

Date of Photography: 2nd April 2021 10:03
Camera: Nikon D800
Lens: Nikkor 50mm 1.4
Camera Height: 5 feet

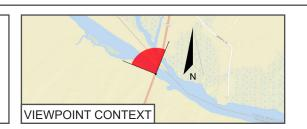


Figure 186:
Viewpoint SP23b - HF Hybrid Route
On sidewalk next to London Bridge Road
(Looking Northwest)

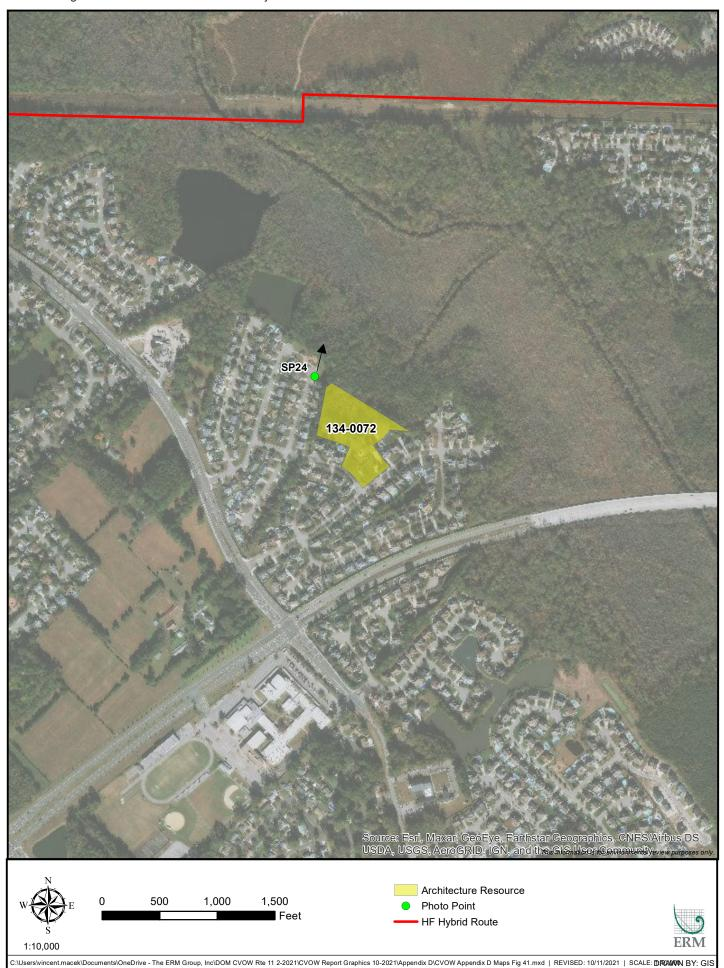


Figure 187: Aerial photograph depicting land use and photo view for 134-0072.



Attachment 6: Photosimulations



Viewpoint Location UTM Zone 18N: 405960E 4069349N View Direction: 5 degrees

View Direction:5 degreesViewpoint Elevation:16 feetDistance to Route:1587 feetHorizontal Field of View:90 degrees

Date of Photography: 2nd April 2021 11:17am
Camera: Nikon D800
Lens: Nikkor 50mm 1.4
Camera Height: 5 feet

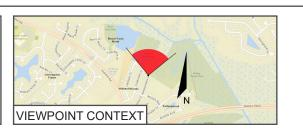



Figure 188: Viewpoint SP24 - HF Hybrid Route

On Hammer Stone Court north of 134-0072



Attachment 6: Photosimulations

Yellow line shows approximate position of proposed underground cable route (a dashed line means its location is behind foreground features)



Viewpoint Location UTM Zone 18N: 405960E 4069349N View Direction:

5 degrees 16 feet 1587 feet 90 degrees Viewpoint Elevation: Distance to Route: Horizontal Field of View:

Date of Photography: Camera: Lens: Camera Height:

2nd April 2021 11:17am Nikon D800 Nikkor 50mm 1.4 5 feet

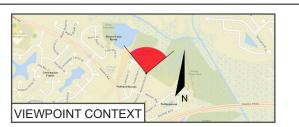


Figure 189: Viewpoint SP24 - HF Hybrid Route

On Hammer Stone Court north of 134-0072

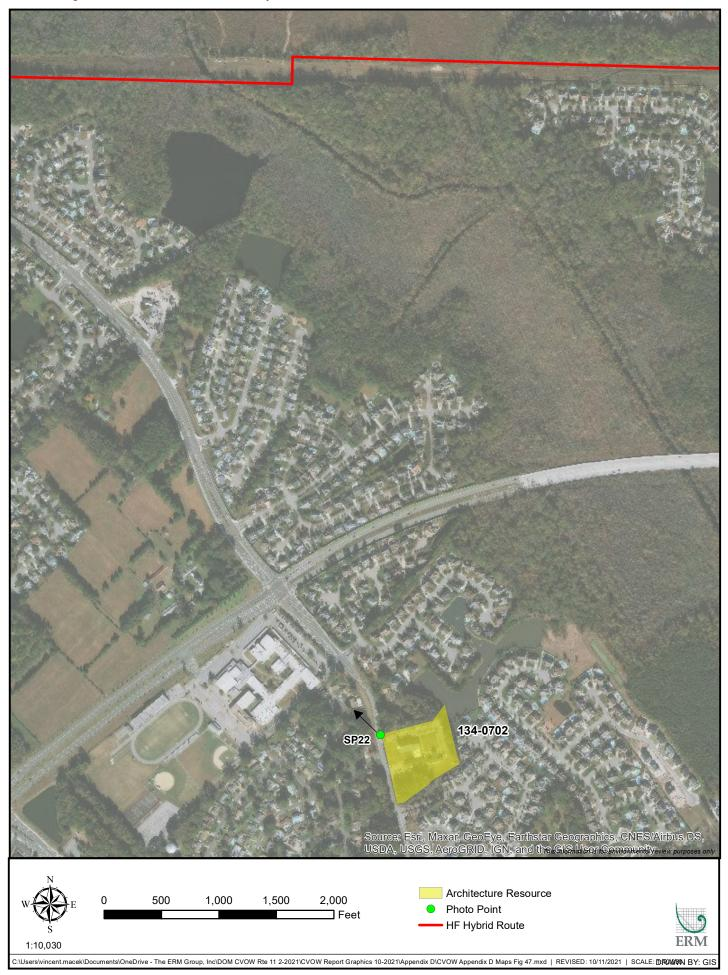



Figure 190: Aerial photograph depicting land use and photo view for 134-0702.



Attachment 6: Photosimulations



Viewpoint Location UTM Zone 18N: 406130E 4068784N View Direction: 317 degrees Viewpoint Elevation: 13 feet 4690 feet 90 degrees Distance to Route:

Horizontal Field of View:

Date of Photography: Camera: Lens: Camera Height:

2nd April 2021 2:16pm Nikon D800 Nikkor 50mm 1.4 5 feet

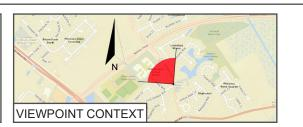



Figure 191: Viewpoint SP22 - HF Hybrid Route

On Holland Road west of 134-0702



Attachment 6: Photosimulations

Transmission Line-over-Photo Image - No elements of the proposed route will be visible from this location due to foreground screening



Viewpoint Location UTM Zone 18N: 406130E 4068784N
View Direction: 317 degrees
Viewpoint Elevation: 13 feet
Distance to Route: 4690 feet
Horizontal Field of View: 90 degrees

Date of Photography: 2nd April 2021 2:16pm
Camera: Nikon D800
Lens: Nikkor 50mm 1.4
Camera Height: 5 feet

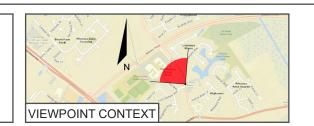


Figure 192: Viewpoint SP22 - HF Hybrid Route

On Holland Road west of 134-0702

ERM has over 160 offices across the following countries and territories worldwide

Argentina New Zealand Australia Norway Belgium Panama Brazil Peru Canada Poland Chile Portugal China Puerto Rico Colombia Romania France Russia Germany Singapore Hong Kong South Africa India South Korea Indonesia Spain Ireland Sweden Italy Switzerland Japan Taiwan Kazakhstan Thailand UAE Kenya Malaysia UK Mexico US The Netherlands Vietnam

ERM

3300 Breckinridge Boulevard Suite 300

Duluth, Georgia, USA 30096

T: 678-781-1370

www.erm.com

