MMS

U.S. Department of the Interior
Minerals Management Service
Gulf of Mexico OCS Region


# **Leasing Activities Information**

### CENTRAL GULF OF MEXICO LEASE SALE 190 March 17, 2004

#### UNLEASED SPLIT BLOCKS and AVAILABLE UNLEASED ACREAGE OF BLOCKS WITH ALIQUOTS AND IRREGULAR PORTIONS UNDER LEASE OR DEFERRED

For Oil and Gas Leases in the Gulf of Mexico

-MMS-



CENTRAL GULF OF MEXICO LEASE SALE 190 March 17, 2004

#### UNLEASED SPLIT BLOCKS and AVAILABLE UNLEASED ACREAGE OF BLOCKS WITH ALIQUOTS AND IRREGULAR PORTIONS UNDER LEASE OR DEFERRED

#### INSTRUCTION TO BIDDERS

This package identifies the unleased Federal acreage along the offshore Louisiana, Mississippi, and Alabama Federal boundary and available unleased acreages of blocks with portions under lease or deferred. If a block is bid upon, all available unleased acreage within that block must be bid upon.

Method of bidding – As described in the final Notice of Lease Sale 190.

Split and irregular blocks leased as a result of the sale will be legally described by using X and Y coordinates. Any specific questions pertaining to the unleased split blocks, or those with portions under lease, should be referred to Charles Hill (504) 736-2795.

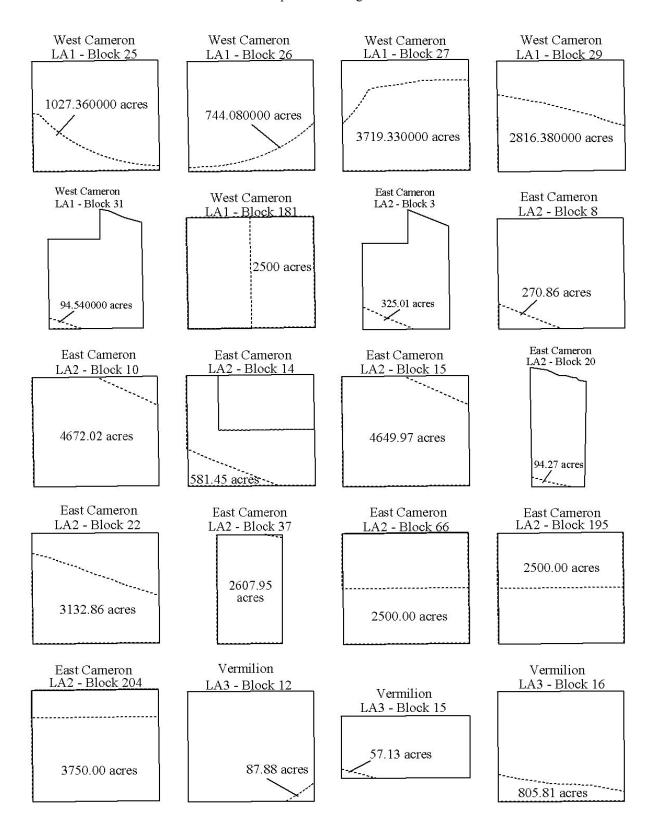
CENTRAL GULF OF MEXICO LEASE SALE 190 Blocks list by map area and block number sequence

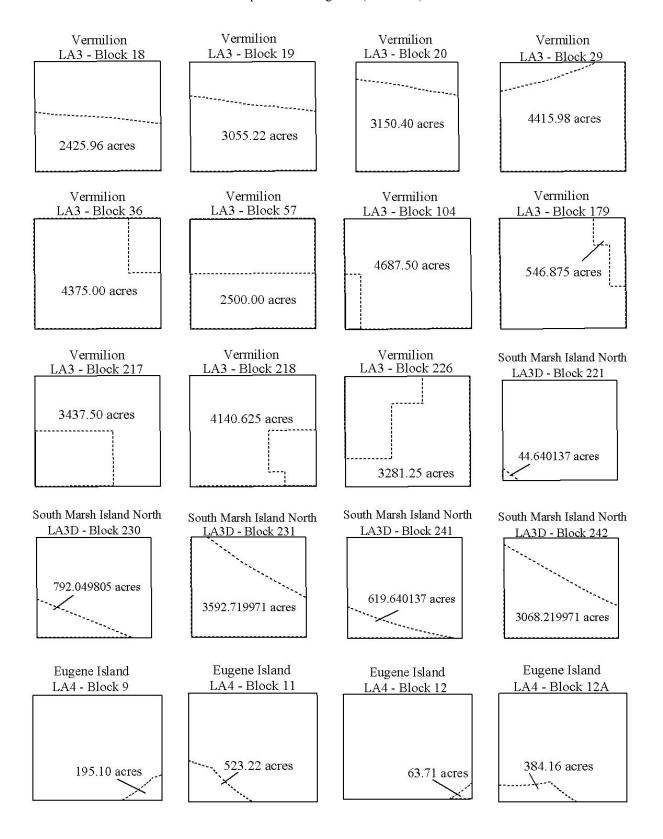
LA1 WEST CAMERON	LA4 EUGENE ISLAND	LA6C BAY MARCHAND
25	9	5
26	11	J.
27	12	
29	12A	LA7 GRAND ISLE
31	18	
181	20 21	15
	23	24 25
LA2 EAST CAMERON	25	29
<u> </u>	34	30
3	35	
8	93	
10	116	LA8 WEST DELTA
14 15	208	16
15 20	215	16 18
22		25
37	LA4A EUGENE ISLAND	34
66	<u>SOUTH</u>	67
195		68
204	301	81
		108
LA3 VERMILION	LA5 SHIP SHOAL	
		LA8A WEST DELTA SOUTH
12	2	
15	8	111
16	9	
18 19	10 13	LA9 SOUTH PASS
20	14	LAJ SOUTHTASS
29	16	17
36	24	29
57	25	35
104	26	39
179	49	52
217 218	64 71	57
226	87	
220	37	LA9A SOUTH PASS S&E
I AAD COUEH MADCH	I A C COUTH TIMB A LIED	
LA3D SOUTH MARSH ISLAND NORTH	LA6 SOUTH TIMBALIER	66 78
ISLAND NUKI II	9	70
221	10	
230	27	
231		
241		
242		

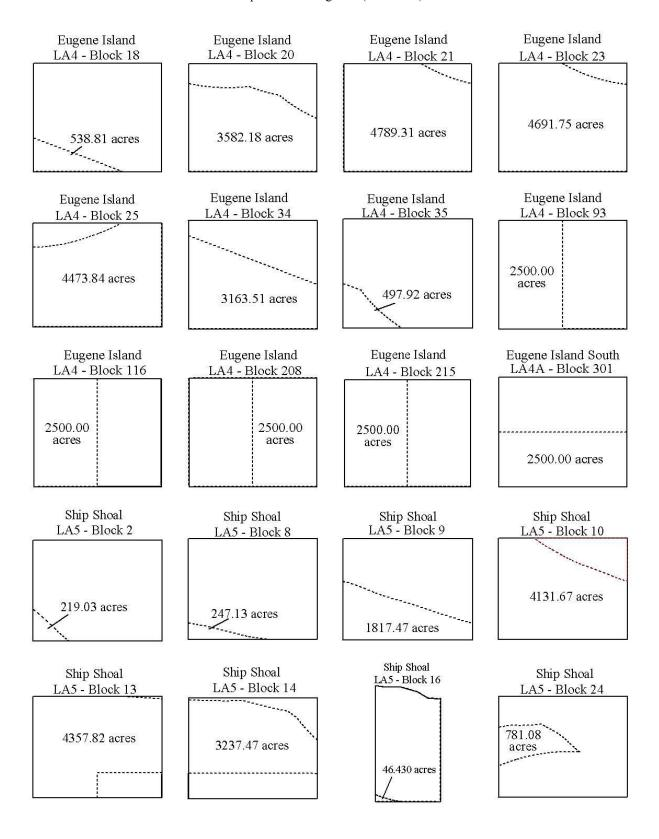
## CENTRAL GULF OF MEXICO LEASE SALE 190 Blocks list by map area and block number sequence

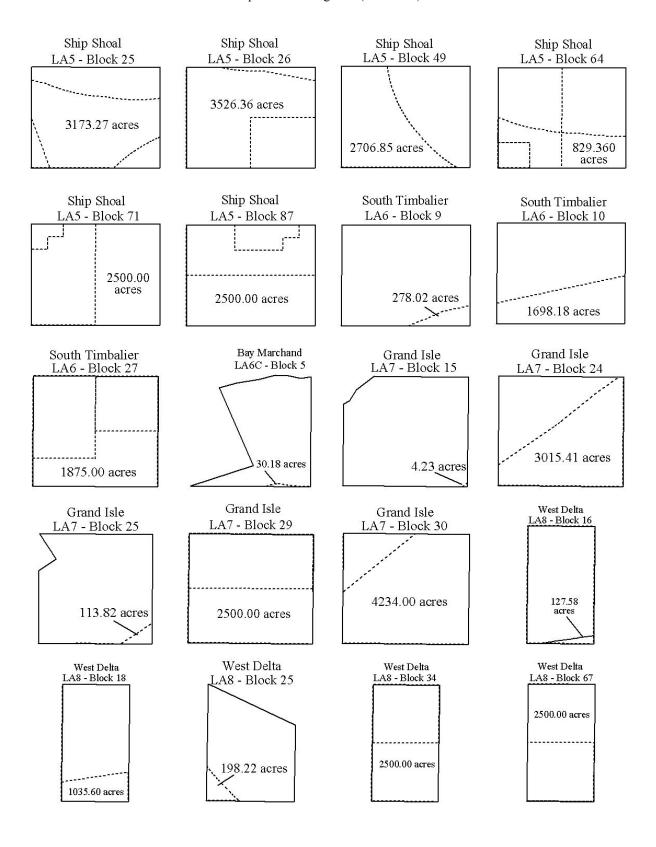
LA10 MAIN PASS	NG15-09 AMERY TERRACE (continued)	NG16-07 LUND SOUTH (continued)
6	(**************************************	(•••••••)
7	206	185
17	210	186
55	211	187
57	212	188
58	213	232
91	214	233
92	215	234
127	216	235
152	217	236
132	218	237
	219	238
LA10B BRETON SOUND	235	239
LATUB BRETON SOUND	236	240
24	237	241
39	238	242
42	239	242
43	240	244
44	240	245
44	241	246
	242 243	247
LA11 CHANDELEUR	273	248
LAIT CHANDELEUK	274	249
1	275	293
5	276	294
8	277	295
15	278	273
16	279	NH16-04 MOBILE
10	309	MITO OF MODILE
	310	765
LA12 SABINE PASS	311	766
EIII SIIBII (E IIISS	312	767
5	313	809
	314	811
	315	812
NG15-09 AMERY TERRACE	316	813
	317	814
162		815
163		816
164	NG16-07 LUND SOUTH	817
165		818
166	177	826
199	178	829
200	179	853
201	180	897
202	181	898
203	182	942
204	183	943
205	184	987

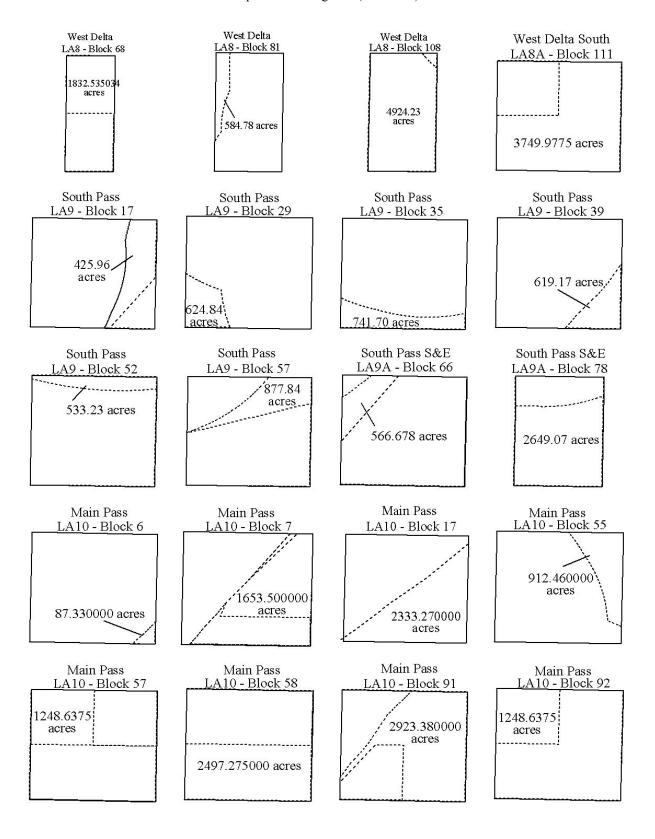
Split Block Diagrams

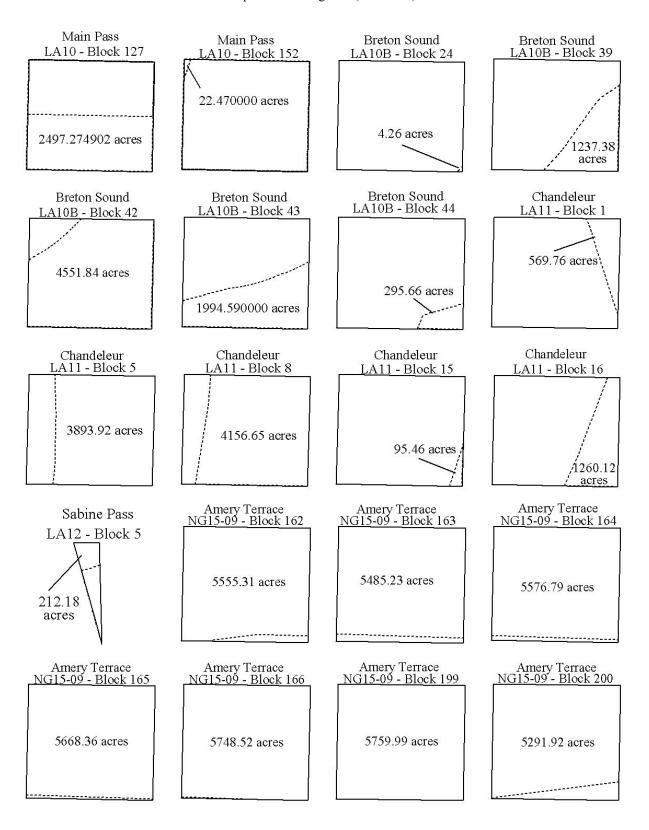


















## CENTRAL GULF OF MEXICO LEASE SALE 190 Split Block Diagrams (continued)

Amery Terrace NG15-09 - Block 317	Lund South NG16-07 - Block <u>177</u>	Lund South NG16-07 - Block 178	Lund South NG16-07 - Block 179
349.47 acres	1742.48 acres	2096.85 acres	2451.21 acres
		3 3	
Lund South NG16-07 - Block 180	Lund South NG16-07 - Block 181	Lund South NG16-07 - Block 182	Lund South NG1 <u>6-07 - Block 183</u>
2805.56 acres	3159.89 acres	3514.21 acres	3868.52 acres
I do d	Lund South	I 1 C 4	Lund South
Lund South NG16-07 - Block 184	NG16-07 - Block 185	Lund South NG16-07 - Block 186	NG16-07 - Block 187
	1		
4222.82 acres	4577.11 acres	4931.39 acres	5285.66 acres
Lund South NG16-07 - Block 188	Lund South NG16-07 - <u>Block 232</u>	Lund South NG16-07 - Block 233	Lund South NG16-07 - Block 234
NG 19-07 - Block 188		NG10-07 - BIOCK 233	
5625.22	4.59 acres	234.17 acres	588.41 acres
5635.33 acres			
Lund South	Lund South	Lund South	Lund South
Lund South NG16-07 - Block 235	NG16-07 - Block 236	NG16-07 - Block 237	Lund South NG16-07 - Block 238
	1296.86 acres	1651.07 acres	2005.27 acres
942.64 acres			0000-5-5

## CENTRAL GULF OF MEXICO LEASE SALE 190 Split Block Diagrams (continued)

Lund South NG16-07 - Block 239	Lund South NG16-07 - Block 240	Lund South NG16-07 - Block 241	Lund South NG16-07 - Block 242
2359.47 acres	2713.65 acres	3067.83 acres	3422.00 acres
Lund South	Lund South	Lund South	Lund South
NG16-07 - Block 243	NG16-07 - Block 244	NG16-07 - Block 245	NG16-07 - Block 246
3776.16 acres	4130.31 acres	4484.46 acres	4838.60 acres
Lund South NG16-07 - Block 247	Lund South NG16-07 - Block 248	Lund South NG16-07 - Block 249	Lund South NG16-07 - Block 293
5192.73 acres	5546.86 acres	5758.16 acres	142.82 acres
Lund South NG16-07 - Block 294	Lund South NG16-07 - Block 295 852.74 acres	Mobile NH16-04 - Block 765	Mobile NH16-04 - Block 766
495.09 acres			200 6566
		62.910243 acres	233.6566 acres
Mobile NH16-04 - Block 767	Mobile NH16-04 - Block 809	Mobile NH16-04 - Block 811	Mobile NH16-04 - Block 812
	3911.488497 acres	5491.8552 acres	5155.946324 acres
11.369142 acres			

