


Leasing Activities Information

CENTRAL GULF OF MEXICO LEASE SALE 206 March 19, 2008

UNLEASED SPLIT BLOCKS and AVAILABLE UNLEASED ACREAGE OF BLOCKS WITH ALIQUOTS AND IRREGULAR PORTIONS UNDER LEASE OR DEFERRED

For Oil and Gas Leases in the Gulf of Mexico

-MMS-



CENTRAL GULF OF MEXICO LEASE SALE 206 March 19, 2008

UNLEASED SPLIT BLOCKS and AVAILABLE UNLEASED ACREAGE OF BLOCKS WITH ALIQUOTS AND IRREGULAR PORTIONS UNDER LEASE OR DEFERRED

INSTRUCTION TO BIDDERS

This package identifies the unleased Federal acreage along the offshore Louisiana, Mississippi, and Alabama Federal boundary and available unleased acreages of blocks with portions under lease or deferred. If a block is bid upon, all available unleased acreage within that block must be bid upon.

Method of bidding – As described in the final Notice of Lease Sale 206.

Split and irregular blocks leased as a result of the sale will be legally described by using X and Y coordinates. Any specific questions pertaining to the unleased split blocks, or those with portions under lease, should be referred to Ms. Pat Bryars (504) 736-2763.

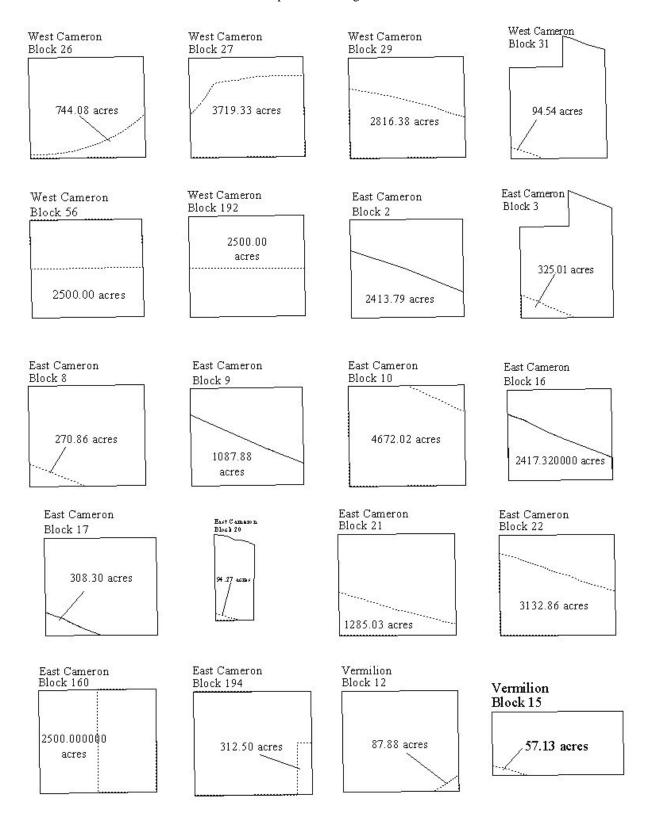
CENTRAL GULF OF MEXICO LEASE SALE 206Blocks list by map area and block number sequence

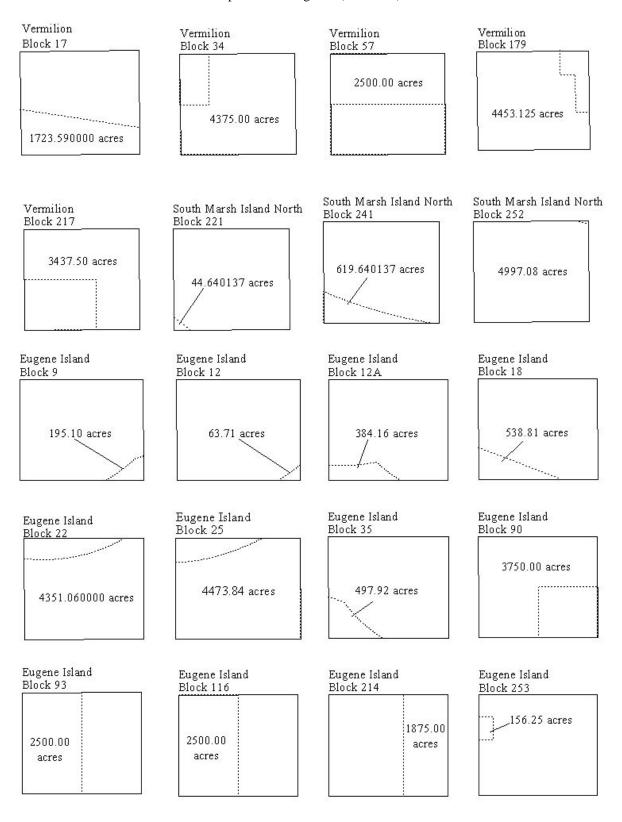
LA1 West Cameron	LA4 Eugene Island	LA6C Bay Marchand
26	9	4
27	12	5
29	12A	-
31	18	LA7 Grand Isle
56	22	211, Grand 1910
192	25	15
172	35	25
LA2 East Cameron	90	44
	93	52
2	116	82
3	214	
8	253	LA8 West Delta
9		
10	LA4A Eugene Island South	16
16	8	17
17	301	22
20		25
21	LA5 Ship Shoal	57
22	•	81
160	2	
194	8	LA8A West Delta South
	9	
LA3 Vermilion	10	111
	13	112
12	16	
15	24	LA9 South Pass
17	49	
34	117	17
57	118	29
179	225	31
217		34
	LA5A Ship Shoal South	35
LA3D South Marsh Island		36
North	291	39
		42
221		57
241	LA6 South Timbalier	
252		LA9A South Pass S&E
	9	
	10	66
	16	78
	17	
	18	
	19	
	20	


LA10 Main Pass	NG15-08 Sigsbee	NG15-09 Amery Terrace
	Escarpment (continued)	(continued)
6		
18	294	243
43	295	277
44	296	278
55	297	279
57	298	309
58	342	310
68	343	311
92	344	312
100	345	313
127	346	314
152	347	315
	348	316
LA10B Breton Sound	349	370460 5 7 30 11
		NG16-07 Lund South
24	NG45 00 4	155
44	NG15-09 Amery Terrace	177
53	1.60	178
55	162	179
I A 11 Ch J-1	163	180
LA11 Chandeleur	199	181
8	200 201	182
o 15	202	183 184
16	202	185
27	203	186
21	205	187
LA12 Sabine Pass	206	188
LA12 Sabille 1 ass	210	232
3	211	233
5	212	234
6	213	235
Ü	214	236
NG15-08 Sigsbee	215	237
Escarpment	216	238
25 cm p.mono	217	239
151	218	240
195	219	241
196	235	242
240	236	243
241	237	244
285	238	245
286	239	246
287	240	247
291	241	248
292	242	249
293		293
		294
		295

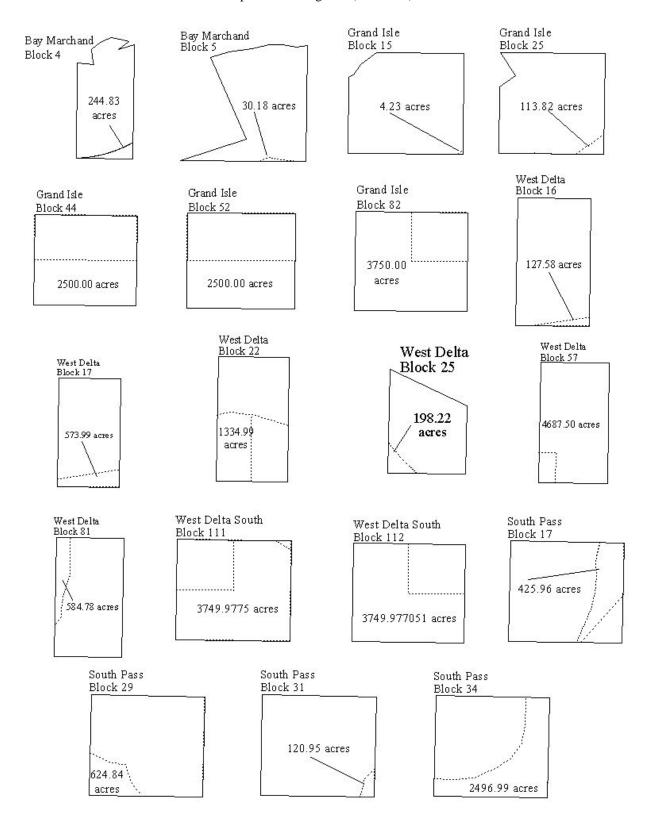
NH16-04 Mobile	NH16-11 De Soto Canyon
NH16-04 Mobile 765 766 767 809 813 814 816 817 818 819 853 862 897 898	NH16-11 De Soto Canyon 138 140 237 281 325 326 370 414 458

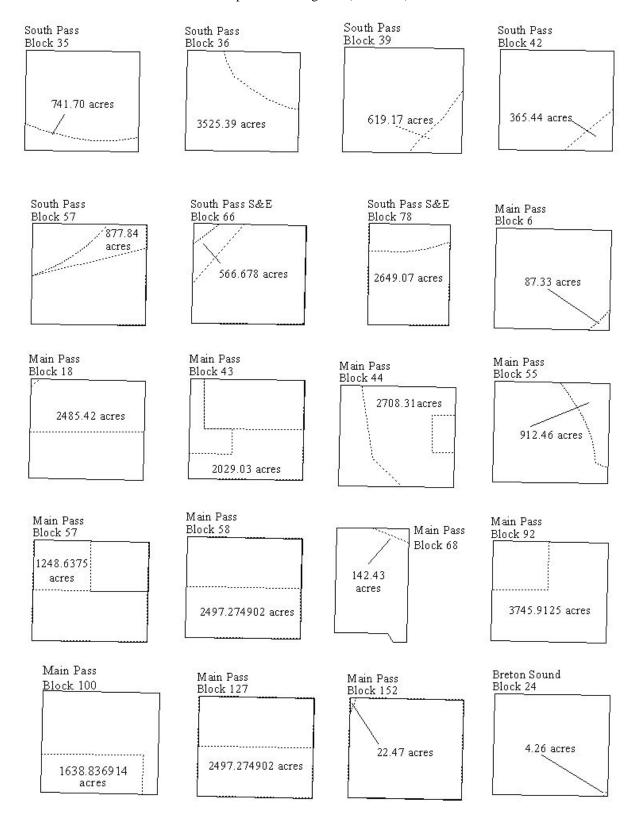
Split Block Diagrams
















Sigsbee Escarpment Block 293	Sigsbee Escarpment Block 294	Sigsbee Escarpment Block 295	Sigsbee Escarpment Block 296
4357.39 acres	4635.31 acres	4914.14 acres	5192.97 acres
Sigsbee Escarpment Block 297	Sigsbee Escarpment Block 298	Sigsbee Escarpment Block 342 30.33 acres	Sigsbee Escarpment Block 343
5471.80 acres	5720.30 acres		269.46 acres
Sigsbee Escarpment Block 344 548.30 acres	Sigsbee Escarpment Block 345827.55 acres	Sigsbee Escarpment Block 346 1110.94 acres	Sigsbee Escarpment Block 347 1395.38 acres
Sigsbee Escarpment Block 348	Sigsbee Escarpment Block 349	Amery Terrace Block 162	Amery Terrace Block 163
1675.92 acres	1949.05 acres	5555.31 acres	5485.23 acres
Amery Terrace Block 199	Amery Terrace Block 200	Amery Terrace Block 201	Amery Terrace Block 202
5759.99 acres	5291.92 acres	4365.79 acres	3439.62 acres





CENTRAL GULF OF MEXICO LEASE SALE 206 Split Block Diagrams (continued)

Lund South Block 183	Lund South Block 184	Lund South Block 185	Lund South Block 186
3868.52 acres	4222.82 acres	4577.11 acres	4931.39 acres
Lund South Block 187	Lund South Block 188	Lund South Block 232	Lund South Block 233
5285.66 acres	5635.33 acres	4.59 acres	234.17 acres
Lund South Block 234	Lund South Block 235 942.64 acres	Lund South Block 236	Lund South Block 237
588.41 acres		1270.00 autes	1651.07 acres
Lund South Block 238	Lund South Block 239	Lund South Block 240	Lund South Block 241
2005.27 acres	2359.47 acres	2713.65 acres	3067.83 acres
Lund South Block 242	Lund South Block 243	Lund South Block 244	Lund South Block 245
3422.00 acres	3776.16 acres	4130.31 acres	4484.46 acres

