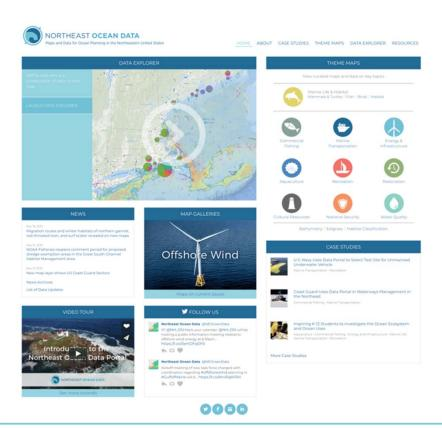
Northeast Regional Ocean Council Northeast Ocean Data Portal

Nick Napoli December 12, 2019 Gulf of Maine Intergovernmental Renewable Energy Task Force







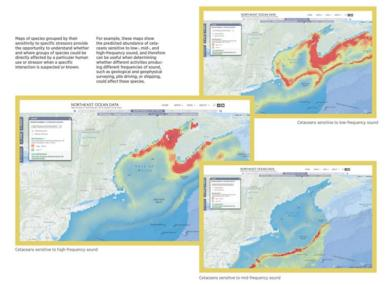
Northeast Regional Ocean Council

- Formed by the New England governors in 2005
- Voluntary forum for states, federal agencies and other regional partners to coordinate on issues
 - Healthy Ocean and Coastal Ecosystems Committee
 - Coastal Hazards
 Committee
 - Ocean Planning Committee

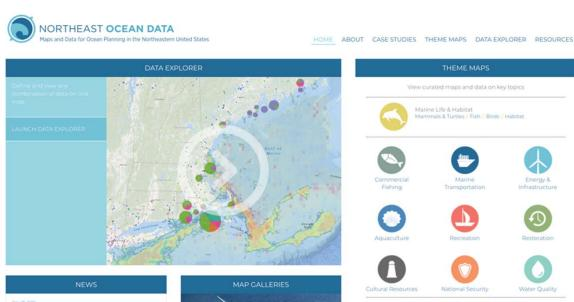


NROC Ocean Planning Committee

- Began sharing information and coordinating on ocean planning in mid-2000s
- Established the Northeast Ocean Data Portal with regional partners in 2009
- Supported the development of the 2016 Northeast Ocean
 Plan by the Northeast
 Regional Planning Body (under Obama-era EO)















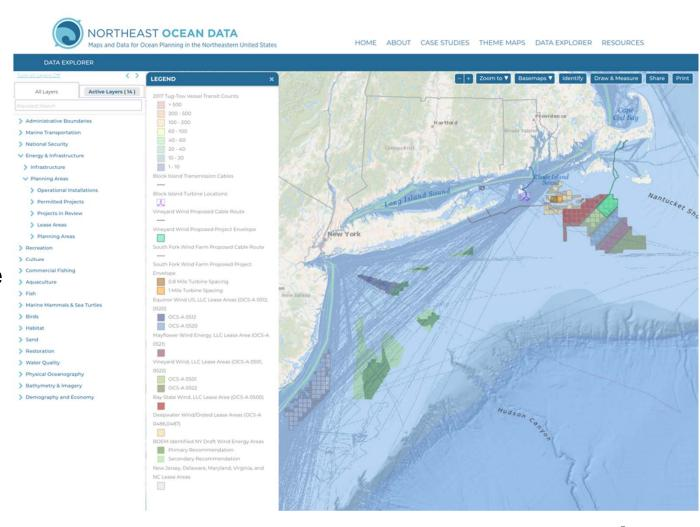
0000



- Source of over 5,000 map products showing the footprint of activities and resources
- Products derived from federal, state, tribal, research/academic, and stakeholder sources
- Informed and vetted by regional experts, agencies, and stakeholders
- Multiple ways to obtain data and information

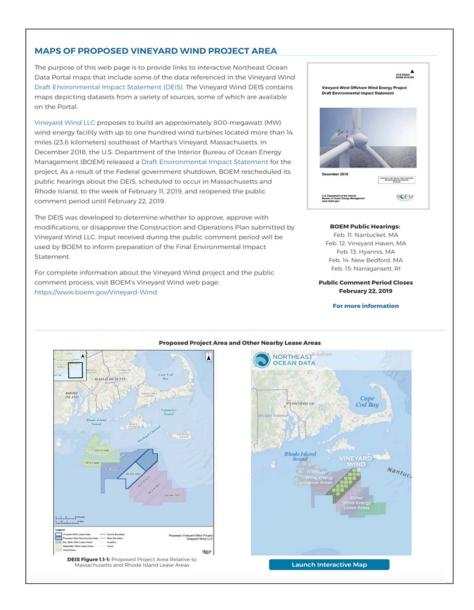
Energy Data Organization and Example Overlay

- Energy planning areas and projects at different stages
- Proposed project envelopes and cable routes once a COP is submitted and deemed complete by BOEM
- Ability to overlay data (and access other

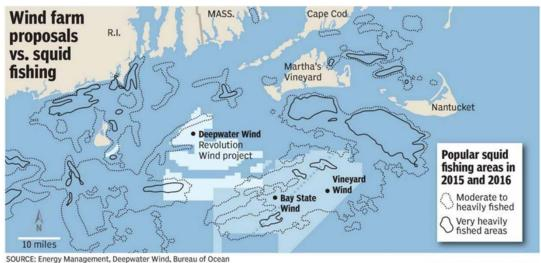


Example Project Page

- Available when Draft EIS (DEIS) is released
- Contains relevant data and maps from DEIS
- Includes other information and access to BOEM materials

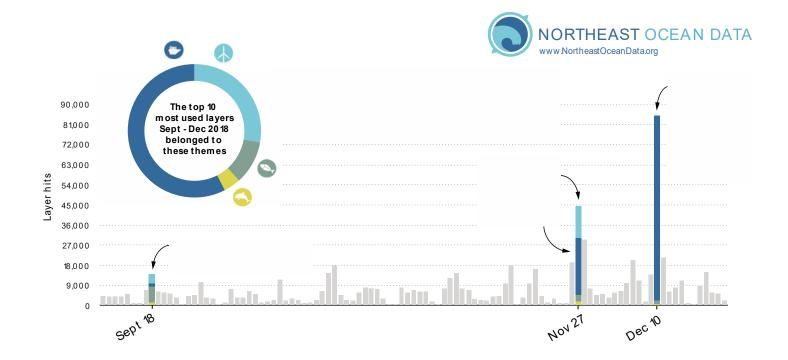


Portal Use



SOURCE: Energy Management, Deepwater Wind, Bureau of Ocean Energy Management, Northeast Ocean Data

PROVIDENCE JOURNAL GRAPHIC



Contacts

Nick Napoli nicknapoli01@gmail.com (518) 524-4685

Emily Shumchenia Emily.shumchenia@gmail.com (401) 226-4294

Northeast Ocean Data Portal website

www.northeastoceandata.org

Follow Northeast Ocean Data Portal on Twitter



@NEOceanData